

Contract No. HY/2011/03

Hong Kong-Zhuhai-Macao Bridge Hong Kong Link Road Section between Scenic Hill and Hong Kong Boundary Crossing **Facilities**

Monthly EM&A Report No.150 (March 2025)

14 April 2025

Revision 1

Main Contractor



中國建築工程(春港) 介限公司 中国連ポー体(日本)の1000 CHINA STATE CONSTRUCTION ENGINEERING (HONG KONG) LTD. Designer





Contents

Executive Summary

1	Introduction	7
1.1	Basic Project Information	7
1.2	Project Organisation	8
1.3	Construction Programme	8
1.4	Construction Works Undertaken During the Reporting Month	9
2	Air Quality Monitoring	10
2.1	Monitoring Requirements	
2.2	Monitoring Equipment	
2.3	Monitoring Locations	10
2.4	Monitoring Parameters, Frequency and Duration	11
2.5	Monitoring Methodology	11
2.6	Monitoring Schedule for the Reporting Month	13
2.7	Monitoring Results	13
3	Noise Monitoring	15
3.1	Monitoring Requirements	15
3.2	Monitoring Equipment	15
3.3	Monitoring Locations	15
3.4	Monitoring Parameters, Frequency and Duration	15
3.5	Monitoring Methodology	16
3.6	Monitoring Schedule for the Reporting Month	16
3.7	Monitoring Results	17
4	Water Quality Monitoring	
4.1	Monitoring Requirements	
4.2	Monitoring Equipment	
4.3	Monitoring Parameters, Frequency and Duration	19
4.4	Monitoring Locations	20
4.5	Monitoring Methodology	
4.6	Monitoring Schedule for the Reporting Month	22
4.7	Monitoring Results	
5	Dolphin Monitoring	23
5.1	Monitoring Requirements	23
5.2	Monitoring Methodology	23
5.3	Monitoring Results	25
5.4	Conclusion	
5.5	References	



6	Mudflat Monitoring
6.1	Sedimentation Rate Monitoring
6.2	Water Quality Monitoring
6.3	Mudflat Ecology Monitoring Methodology 29
6.4	Event and Action Plan for Mudflat Monitoring
6.5	Mudflat Ecology Monitoring Results and Conclusion
6.6	Reference 44
7	Environmental Site Inspection and Audit
7.1	Site Inspection
7.2	Advice on the Solid and Liquid Waste Management Status
7.3	Environmental Licenses and Permits 46
7.4	Implementation Status of Environmental Mitigation Measures
7.5	Summary of Exceedances of the Environmental Quality Performance Limit . 47
7.6	Summary of Complaints, Notification of Summons and Successful Prosecution
8	Future Key Issues
8.1	Construction Programme for the Coming Months
8.2	Environmental Monitoring Schedule for the Coming Month
9	Conclusions
9.1	Conclusions

Figures

Figure 1.1	Location of the Site

- Figure 2.1 Environmental Monitoring Stations
- Figure 2.2 Transect Line Layout in Northwest and Northeast Lantau Survey Areas
- Figure 6.1 Mudflat Survey Areas

Appendices

- Appendix A Environmental Management Structure
- Appendix B Construction Programme
- Appendix C Calibration Certificates
- Appendix D Monitoring Schedule
- Appendix E Monitoring Data and Graphical Plots
- Appendix F Event and Action Plan
- Appendix G Wind Data
- Appendix H Dolphin Monitoring Results
- Appendix I Mudflat Monitoring Results
- Appendix J Waste Flow Table
- Appendix K Cumulative Statistics on Complaints
- Appendix L Environmental Licenses and Permits
- Appendix M Implementation Schedule of Environmental Mitigation Measures
- Appendix N Record of "Notification of Summons and Prosecutions"
- Appendix O Location of Works Area



Executive Summary

The Hong Kong-Zhuhai-Macao Bridge (HZMB) Hong Kong Link Road (HKLR) serves to connect the HZMB Main Bridge at the Hong Kong Special Administrative Region (HKSAR) Boundary and the HZMB Hong Kong Boundary Crossing Facilities (HKBCF) located at the north eastern waters of the Hong Kong International Airport (HKIA).

The HKLR project has been separated into two contracts. They are Contract No. HY/2011/03 Hong Kong-Zhuhai-Macao Bridge Hong Kong Link Road-Section between Scenic Hill and Hong Kong Boundary Crossing Facilities (hereafter referred to as the Contract) and Contract No. HY/2011/09 Hong Kong-Zhuhai-Macao Bridge Hong Kong Link Road-Section between HKSAR Boundary and Scenic Hill.

China State Construction Engineering (Hong Kong) Ltd. was awarded by Highways Department as the Contractor to undertake the construction works of Contract No. HY/2011/03. The main works of the Contract include land tunnel at Scenic Hill, tunnel underneath Airport Road and Airport Express Line, reclamation and tunnel to the east coast of the Airport Island, at-grade road connecting to the HKBCF and highway works of the HKBCF within the Airport Island and in the vicinity of the HKLR reclamation. The Contract is part of the HKLR Project and HKBCF Project, these projects are considered to be "Designated Projects", under Schedule 2 of the Environmental Impact Assessment (EIA) Ordinance (Cap 499) and Environmental Impact Assessment (EIA) Reports (Register No. AEIAR-144/2009 and AEIAR-145/2009) were prepared for the Project. The current Environmental Permit (EP) EP-352/2009/D for HKLR and EP-353/2009/K for HKBCF were issued on 22 December 2014 and 11 April 2016, respectively. These documents are available through the EIA Ordinance Register. The construction phase of Contract was commenced on 17 October 2012.

BMT Hong Kong Limited was appointed by the Contractor to implement the Environmental Monitoring & Audit (EM&A) programme for the Contract in accordance with the Updated EM&A Manual for HKLR (Version 1.0) and provided environmental team services to the Contract until 31 July 2020.

Meinhardt Infrastructure and Environment Limited has been appointed by the Contractor to implement the Environmental Monitoring & Audit (EM&A) programme for the Contract in accordance with the Updated EM&A Manual for HKLR (Version 1.0) and provide environmental team services to the Contract with effective from 1 August 2020.

Ramboll Hong Kong Limited was employed by HyD as the Independent Environmental Checker (IEC) and Environmental Project Office (ENPO) for the Project.

ANewR Consulting Limited has been employed by HyD as the Independent Environmental Checker (IEC) and Environmental Project Offer (ENPO) for the Project with effective from 1 October 2022.

This is the 150th Monthly EM&A report for the Contract which summarizes the monitoring results and audit findings of the EM&A programme during the reporting period from 1 to 31 March 2024.

Environmental Monitoring and Audit Progress

The monthly EM&A programme was undertaken in accordance with the Updated EM&A Manual for HKLR (Version 1.0). A summary of the monitoring activities during this reporting month is listed below:

1-hr TSP Monitoring at AMS5	3, 7, 13, 19, 25 and 31 March 2025
1-hr TSP Monitoring at AMS6	3, 7, 13, 19, 25 and 31 March 2025
24-hr TSP Monitoring at AMS5	6, 12, 18, 24 and 28 March 2025
24-hr TSP Monitoring at AMS6	6, 12, 18, 24 and 28 March 2025
Noise Monitoring	3, 13, 19, 25 and 31 March 2025
Water Quality Monitoring	3, 5, 7, 10, 12, 14, 17, 19, 21, 24, 26, 28 and 31 March 2025
Chinese White Dolphin Monitoring	11, 12, 14 and 18 March 2025



Site Inspection	5, 12, 19 and 28 March 2025
Mudflat Monitoring (Ecology)	3 and 4 March 2025
Mudflat Monitoring (Sedimentation Rate)	28 March 2025

The existing air quality monitoring location AMS6 - Dragonair / CNAC (Group) Building (HKIA) was handed over to Airport Authority Hong Kong on 31 March 2021. 1-hr and 24-hr TSP monitoring at AMS6 was temporarily suspended starting from 1 April 2021 and resumed on 7 August 2024.

Breaches of Action and Limit Levels

A summary of environmental exceedances for this reporting month is as follows:

Environmental Monitoring	Parameters	Action Level (AL)	Limit Level (LL)
Air Quality	1-hr TSP	0	0
Air Quality	24-hr TSP	0	0
Noise	L _{eq (30 min)}	0	0
	Suspended solids level (SS)	0	0
Water Quality	Turbidity level	0	0
	Dissolved oxygen level (DO)	0	0

Complaint Log

There was no complaint received in relation to the environmental impacts during this reporting month.

Notifications of Summons and Prosecutions

There were no notifications of summons or prosecutions received during this reporting month.

Reporting Changes

This report has been developed in compliance with the reporting requirements for the subsequent EM&A reports as required by the Updated EM&A Manual for HKLR (Version 1.0).

The proposal for the change of Action Level and Limit Level for suspended solid and turbidity was approved by EPD on 25 March 2013.

The revised Event and Action Plan for dolphin monitoring was approved by EPD on 6 May 2013.

The original monitoring station at IS(Mf)9 (Coordinate: 813273E, 818850N) was observed inside the perimeter silt curtain of Contract HY/2010/02 on 1 July 2013, as such the original impact water quality monitoring location at IS(Mf)9 was temporarily shifted outside the silt curtain. As advised by the Contractor of HY/2010/02 in August 2013, the perimeter silt curtain was shifted to facilitate safe anchorage zone of construction barges/vessels until end of 2013 subject to construction progress. Therefore, water quality monitoring station IS(Mf)9 was shifted to 813226E and 818708N since 1 July 2013. According to the water quality monitoring team's observation on 24 March 2014, the original monitoring location of IS(Mf)9 was no longer enclosed by the perimeter silt curtain of Contract HY/2010/02. Thus, the impact water quality monitoring works at the original monitoring location of IS(Mf)9 has been resumed since 24 March 2014.

Transect lines 1, 2, 7, 8, 9 and 11 for dolphin monitoring have been revised due to the obstruction of the permanent structures associated with the construction works of HKLR and the southern viaduct of TM-CLKL, as well as provision of adequate buffer distance from the Airport Restricted Areas. The EPD issued a memo and confirmed that they had no objection on the revised transect lines on 19 August 2015.



The water quality monitoring stations at IS10 (Coordinate: 812577E, 820670N) and SR5 (811489E, 820455N) are located inside Hong Kong International Airport (HKIA) Approach Restricted Areas. The previously granted Vessel's Entry Permit for accessing stations IS10 and SR5 were expired on 31 December 2016. During the permit renewing process, the water quality monitoring location was shifted to IS10(N) (Coordinate: 813060E, 820540N) and SR5(N) (Coordinate: 811430E, 820978N) on 2, 4 and 6 January 2017 temporarily. The permit has been granted by Marine Department on 6 January 2017. Thus, the impact water quality monitoring works at original monitoring location of IS10 and SR5 has been resumed since 9 January 2017.

Transect lines 2, 3, 4, 5, 6 and 7 for dolphin monitoring have been revised and transect line 24 has been added due to the presence of a work zone to the north of the airport platform with intense construction activities in association with the construction of the third runway expansion for the Hong Kong International Airport. The EPD issued a memo and confirmed that they had no objection on the revised transect lines on 28 July 2017. The alternative dolphin transect lines are adopted starting from August's dolphin monitoring.

A new water quality monitoring team has been employed for carrying out water quality monitoring work for the Contract starting from 23 August 2017. Due to marine work of the Expansion of Hong Kong International Airport into a Three-Runway System (3RS Project), original locations of water quality monitoring stations CS2, SR5 and IS10 are enclosed by works boundary of 3RS Project. Alternative impact water quality monitoring stations, naming as CS2(A), SR5(N) and IS10(N) was approved on 28 July 2017 and were adopted starting from 23 August 2017 to replace the original locations of water quality monitoring for the Contract.

The role and responsibilities as the ET Leader of the Contract was temporarily taken up by Mr Willie Wong instead of Ms Claudine Lee from 25 September 2017 to 31 December 2017.

Water quality monitoring station SR10A(N) (Coordinate: 823644E, 823484N) was unreachable on 4 October 2017 during flood tide as fishing activities were observed. As such, the water monitoring at station SR10A(N) was conducted at Coordinate: 823484E, 823593N during flood tide on 4 October 2017 temporarily.

The topographical condition of the water monitoring stations SR3 (Coordinate: 810525E, 816456N), SR4 (Coordinate: 814760E, 817867N), SR10A (Coordinate: 823741E, 823495N) and SR10B (Coordinate: 823686E, 823213N) cannot be accessed safely for undertaking water quality monitoring. The water quality monitoring has been temporarily conducted at alternative stations, namely SR3(N) (Coordinate: 810689E, 816591N), SR4(N) (Coordinate: 814705E, 817859N) and SR10A(N) (Coordinate: 823644E, 823484N) since 1 September 2017. The water quality monitoring at station SR10B was temporarily conducted at Coordinate: 823683E, 823187N on 1, 4, 6, 8 September 2017 and has been temporarily fine-tuned to alternative station SR10B(N2) (Coordinate: 823689E, 823159N) since 11 September 2017. Proposal for permanently relocating the aforementioned stations was approved by EPD on 8 January 2018.

The works area WA5 was handed over to other party on 22 June 2013.

According to latest information received in July 2018, the works area WA7 was handed over to other party on 28 February 2018 instead of 31 January 2018.

Original WQM stations IS8 and SR4(N) are located within the active work area of TCNTE project and the access to the WQM stations IS8 (Coordinate: E814251, N818412) and SR4(N) (Coordinate: E814705, N817859) are blocked by the silt curtains of the Tung Chung New Town Extension (TCNTE) project. Alternative monitoring stations IS8(N) (Coordinate: E814413, N818570) and SR4(N2) (Coordinate: E814688, N817996) are proposed to replace the original monitoring stations IS8 and SR4(N). Proposal for permanently relocating the aforementioned stations was approved by EPD on 20 August 2019. The water quality monitoring has been conducted at stations IS8(N) and SR4(N2) on 21 August 2019.

There were no marine works conducted by Contract No. HY/2011/03 since July 2019. A proposal for temporary suspension of marine related environmental monitoring (water quality monitoring and dolphin monitoring for the Contract No. HY/2011/03) was justified by the ET leader and verified by IEC in mid of September 2019 and it was approved by EPD on 24 September 2019. Water quality monitoring and dolphin monitoring for the Contract will not be conducted starting from 1 October 2019 until marine works (i.e. toe loading removal works) be resumed. As discussed with Contract No. HY/2012/08, they will take



up the responsibility from Contract No. HY/2011/03 for the dolphin monitoring works starting from 1 October 2019.

According to information received in January 2020, the works area WA3 and WA4 were handed over to Highways Department on 23 December 2019 and 14 March 2019 respectively.

The role and responsibilities as the IEC of the Contract has been taken up by Mr Manson Yeung instead of Mr Ray Yan since 18 May 2020.

Mr. Leslie Leung was Environmental Team Leader of the Contract for July 2020. The role and responsibilities as the Environmental Team Leader of the Contract has been taken up by Ms. Claudine Lee with effective from 1 August 2020.

The existing air quality monitoring location AMS6 - Dragonair / CNAC (Group) Building (HKIA) was handed over to Airport Authority Hong Kong on 31 March 2021. 1-hr and 24-hr TSP monitoring at AMS6 was temporarily suspended starting from 1 April 2021. A new alternative air quality monitoring location is still under processing.

The role and responsibilities as the IEC of the Contract has been taken up by Mr Brian Tam instead of Mr Manson Yeung since 12 April 2021.

The role and responsibilities as the IEC of the Contract has been taken up by Mr Adi Lee instead of Mr Brian Tam since 3 May 2022.

The role and responsibilities as the IEC of the Contract has been taken up by Mr Brian Tam instead of Mr Adi Lee since 25 July 2022.

The role and responsibilities as the ENPO Leader of the Contract has been taken up by Mr Louis Kwan from ANewR Consulting Limited instead of Mr H.Y. Hui from Ramboll Hong Kong Limited since 1 October 2022.

The role and responsibilities as the IEC of the Contract has been taken up by Mr James Choi from ANewR Consulting Limited instead of Mr Brian Tam from Ramboll Hong Kong Limited since 1 October 2022.

The access to the WQM station SR4(N2) (Coordinate: E814688, N817996) is blocked by the silt curtains of the Tung Chung New Town Extension (TCNTE) project. Water quality monitoring was temporarily conducted at alternative stations, namely SR4(N3) (Coordinate: E814779, N818032) on 1 March 2023. Proposal for permanently relocating the SR4(N2) was approved by EPD on 3 March 2023. The water quality monitoring has been conducted at stations SR4(N3) since 3 March 2023.

Future Key Issues

The future key issues include potential noise, air quality, water quality and ecological impacts and waste management arising from the following construction activities to be undertaken in the upcoming month:

• Removal of Temporary Toe Loading Platform at Portion X.



Introduction

1.1 Basic Project Information

- 1.1.1 The Hong Kong-Zhuhai-Macao Bridge (HZMB) Hong Kong Link Road (HKLR) serves to connect the HZMB Main Bridge at the Hong Kong Special Administrative Region (HKSAR) Boundary and the HZMB Hong Kong Boundary Crossing Facilities (HKBCF) located at the north eastern waters of the Hong Kong International Airport (HKIA).
- 1.1.2 The HKLR project has been separated into two contracts. They are Contract No. HY/2011/03 Hong Kong-Zhuhai-Macao Bridge Hong Kong Link Road-Section between Scenic Hill and Hong Kong Boundary Crossing Facilities (hereafter referred to as the Contract) and Contract No. HY/2011/09 Hong Kong-Zhuhai-Macao Bridge Hong Kong Link Road-Section between HKSAR Boundary and Scenic Hill.
- 1.1.3 China State Construction Engineering (Hong Kong) Ltd. was awarded by Highways Department (Heed) as the Contract or undertake the construction works of Contract No. HY/2011/03. The Contract is part of the HKLR Project and HKBCF Project, these projects are considered to be "Designated Projects", under Schedule 2 of the Environmental Impact Assessment (EIA) Ordinance (Cap 499) and Environmental Impact Assessment (EIA) Reports (Register No. AEIAR-144/2009 and AEIAR-145/2009) were prepared for the Project. The current Environmental Permit (EP) EP-352/2009/D for HKLR and EP-353/2009/K for HKBCF were issued on 22 December 2014 and 11 April 2016, respectively. These documents are available through the EIA Ordinance Register. The construction phase of Contract was commenced on 17 October 2012. The works area WA5 and WA7 were handed over to other party on 22 June 2013 and 28 February 2018 respectively. The works area WA3 and WA4 were handed over to Highways Department on 23 December 2019 and 14 March 2019 respectively. Figure 1.1 shows the project site boundary. The works areas are shown in Appendix O.
- 1.1.4 The Contract includes the following key aspects:
 - New reclamation along the east coast of the approximately 23 hectares.
 - Tunnel of Scenic Hill (Tunnel SHT) from Scenic Hill to the new reclamation, of approximately 1km in length with three (3) lanes for the east bound carriageway heading to the HKBCF and four (4) lanes for the westbound carriageway heading to the HZMB Main Bridge.
 - An abutment of the viaduct portion of the HKLR at the west portal of Tunnel SHT and associated road works at the west portal of Tunnel SHT.
 - An at grade road on the new reclamation along the east coast of the HKIA to connect with the HKBCF, of approximately 1.6 km along dual 3-lane carriageway with hard shoulder for each bound.
 - Road links between the HKBCF and the HKIA including new roads and the modification of existing roads at the HKIA, involving viaducts, at grade roads and a Tunnel HAT.
 - A highway operation and maintenance area (HMA) located on the new reclamation, south of the Dragonair Headquarters Building, including the construction of buildings, connection roads and other associated facilities.
 - Associated civil, structural, building, geotechnical, marine, environmental protection, landscaping, drainage and sewerage, tunnel and highway electrical and mechanical works, together with the installation of street lightings, traffic aids and sign gantries, water mains and fire hydrants, provision of facilities for installation of traffic control and surveillance system (TCSS), reprovisioning works of affected existing facilities, implementation of transplanting, compensatory planting and protection of existing trees, and implementation of an environmental monitoring and audit (EM&A) program.
- 1.1.5 This is the 150th Monthly EM&A report for the Contract which summarizes the monitoring results and audit findings of the EM&A programme during the reporting period from 1 to 31 March 2025.





- 1.1.6 BMT Hong Kong Limited was appointed by the Contractor to implement the EM&A programme for the Contract in accordance with the Updated EM&A Manual for HKLR (Version 1.0) and provided environmental team services to the Contract until 31 July 2020.
- 1.1.7 Meinhardt Infrastructure and Environment Limited has been appointed by the Contractor to implement the Environmental Monitoring & Audit (EM&A) programme for the Contract in accordance with the Updated EM&A Manual for HKLR (Version 1.0) and provide environmental team services to the Contract with effective from 1 August 2020. Ramboll Hong Kong Limited was employed by HyD as the Independent Environmental Checker (IEC) and Environmental Project Office (ENPO) for the Project until 30 September 2022. ANewR Consulting Limited has been appointed by HyD as the Independent Environmental Checker (IEC) and Environmental Project Office (ENPO) for the Project since 1 October 2022. The project organization with regard to the environmental works is as follows.

1.2 Project Organisation

1.2.1 The project organization structure and lines of communication with respect to the on-site environmental management structure is shown in **Appendix A**. The key personnel contact names and numbers are summarized in **Table 1.1**.

Party	Position	Name	Telephone	Fax
<u>Supervising Officer's</u> <u>Representative</u> (Ove Arup & Partners Hong Kong Limited)	(Senior Resident Engineer, SRE)	Eddie Tsang	3968 4802	2109 1882
Environmental Project Office / Independent Environmental Checker	Environmental Project Office Leader	Louis Kwan	9275 0975	3007 8448
(ANewR Consulting Limited)	Independent Environmental Checker	James Choi	6122 5213	3007 8448
Contractor	Project Manager	S. Y. Tse	3968 7002	2109 2588
(China State Construction Engineering (Hong Kong) Ltd.)	Environmental Officer	Federick Wong	3968 7117	2109 2588
Environmental Team (Meinhardt Infrastructure and Environment Limited)	Environmental Team Leader	Claudine Lee	2859 5409	2559 0738
724 hours complaint hotline			5699 5730	

Table 1.1 Contact Information of Key Personnel

1.3 Construction Programme

1.3.1 A copy of the Contractor's construction programme is provided in **Appendix B**.





1.4 **Construction Works Undertaken During the Reporting Month**

1.4.1 A summary of the construction activities undertaken during this reporting month is shown in Table 1.2.

Table 1.2 Construction Activities During Reporting Month

Description of Activities	Site Area	
Removal of Temporary Toe Loading Platform	Portion X	





2 Air Quality Monitoring

2.1 Monitoring Requirements

2.1.1 In accordance with the Contract Specific EM&A Manual, baseline 1-hour and 24-hour TSP levels at two air quality monitoring stations were established. Impact 1-hour TSP monitoring was conducted for at least three times every 6 days, while impact 24-hour TSP monitoring was carried out for at least once every 6 days. The Action and Limit Level for 1-hr TSP and 24-hr TSP are provided in **Table 2.1** and **Table 2.2**, respectively.

Monitoring Station	Action Level, μg/m³	Limit Level, µg/m³
AMS 5 – Ma Wan Chung Village (Tung Chung)	352	500
AMS 6 – Dragonair / CNAC (Group) Building (HKIA)	360	500

Table 2.1	Action	and	l imit		for 1-hou	TSD
	ACTION	anu		LEVEIS		

Table 2.2Action and Limit Levels for 24-hour TSP

Monitoring Station	Action Level, µg/m³	Limit Level, µg/m³
AMS 5 – Ma Wan Chung Village (Tung Chung)	164	260
AMS 6 – Dragonair / CNAC (Group) Building (HKIA)	173	260

2.2 Monitoring Equipment

2.2.1 24-hour TSP air quality monitoring was performed using High Volume Sampler (HVS) located at each designated monitoring station. The HVS meets all the requirements of the Contract Specific EM&A Manual. Portable direct reading dust meters were used to carry out the 1-hour TSP monitoring. Brand and model of the equipment is given in **Table 2.3**.

Table 2.3	Air Quality	Monitoring	Equipment
-----------	-------------	------------	-----------

Equipment	Brand and Model
Portable direct reading dust meter (1-hour TSP)	Sibata Digital Dust Indicator (Model No. LD-5R)
High Volume Sampler (24-hour TSP)	Tisch Environmental Mass Flow Controlled Total Suspended Particulate (TSP) High Volume Air Sampler (Model No. TE- 5170)

2.3 Monitoring Locations

- 2.3.1 Monitoring locations AMS5 and AMS6 were set up at the proposed locations in accordance with Contract Specific EM&A Manual.
- 2.3.2 Figure 2.1 shows the locations of monitoring stations. Table 2.4 describes the details of the monitoring stations. The existing air quality monitoring location AMS6 Dragonair / CNAC (Group) Building (HKIA) was handed over to Airport Authority Hong Kong on 31 March 2021. 1 hr and 24 hr air quality monitoring at AMS6 was temporarily suspended starting from 1 April 2021 and resumed on 7 August 2024.





Table 2.4 Locations of Impact Air Quality Monitoring Stations

Monitoring Station	Location
AMS5	Ma Wan Chung Village (Tung Chung)
AMS6	Dragonair / CNAC (Group) Building (HKIA)

2.4 Monitoring Parameters, Frequency and Duration

2.4.1 **Table 2.5** summarizes the monitoring parameters, frequency and duration of impact TSP monitoring.

Table 2.5 Air Quality Monitoring Parameters, Frequency and Duration

Parameter	Frequency and Duration
1-hour TSP	Three times every 6 days while the highest dust impact was expected
24-hour TSP	Once every 6 days

2.5 Monitoring Methodology

2.5.1 24-hour TSP Monitoring

- (a) The HVS was installed in the vicinity of the air sensitive receivers. The following criteria were considered in the installation of the HVS.
 - (i) A horizontal platform with appropriate support to secure the sampler against gusty wind was provided.
 - (ii) The distance between the HVS and any obstacles, such as buildings, was at least twice the height that the obstacle protrudes above the HVS.
 - (iii) A minimum of 2 meters separation from walls, parapets and penthouse for rooftop sampler was provided.
 - (iv) No furnace or incinerator flues are nearby.
 - (v) Airflow around the sampler was unrestricted.
 - (vi) Permission was obtained to set up the samplers and access to the monitoring stations.
 - (vii) A secured supply of electricity was obtained to operate the samplers.
 - (viii) The sampler was located more than 20 meters from any dripline.
 - (ix) Any wire fence and gate, required to protect the sampler, did not obstruct the monitoring process.
 - (x) Flow control accuracy was kept within ±2.5% deviation over 24-hour sampling period.
- (b) Preparation of Filter Papers
 - (i) Glass fibre filters, G810 were labelled and sufficient filters that were clean and without pinholes were selected.
 - (ii) All filters were equilibrated in the conditioning environment for 24 hours before weighing. The conditioning environment temperature was around 25 °C and not variable by more than ±3 °C; the relative humidity (RH) was < 50% and not variable by more than ±5%. A convenient working RH was 40%.



- (iii) All filter papers were prepared and analysed by ALS Technichem (HK) Pty Ltd., which is a HOKLAS accredited laboratory and has comprehensive quality assurance and quality control programmes.
- (c) Field Monitoring
 - (i) The power supply was checked to ensure the HVS works properly.
 - (ii) The filter holder and the area surrounding the filter were cleaned.
 - (iii) The filter holder was removed by loosening the four bolts and a new filter, with stamped number upward, on a supporting screen was aligned carefully.
 - (iv) The filter was properly aligned on the screen so that the gasket formed an airtight seal on the outer edges of the filter.
 - (v) The swing bolts were fastened to hold the filter holder down to the frame. The pressure applied was sufficient to avoid air leakage at the edges.
 - (vi) Then the shelter lid was closed and was secured with the aluminium strip.
 - (vii) The HVS was warmed-up for about 5 minutes to establish run-temperature conditions.
 - (viii) A new flow rate record sheet was set into the flow recorder.
 - (ix) On site temperature and atmospheric pressure readings were taken and the flow rate of the HVS was checked and adjusted at around 1.1 m³/min, and complied with the range specified in the Updated EM&A Manual for HKLR (Version 1.0) (i.e. 0.6-1.7 m³/min).
 - (x) The programmable digital timer was set for a sampling period of 24 hours, and the starting time, weather condition and the filter number were recorded.
 - (xi) The initial elapsed time was recorded.
 - (xii) At the end of sampling, on site temperature and atmospheric pressure readings were taken and the final flow rate of the HVS was checked and recorded.
 - (xiii) The final elapsed time was recorded.
 - (xiv) The sampled filter was removed carefully and folded in half length so that only surfaces with collected particulate matter were in contact.
 - (xv) It was then placed in a clean plastic envelope and sealed.
 - (xvi) All monitoring information was recorded on a standard data sheet.
 - (xvii) Filters were then sent to ALS Technichem (HK) Pty Ltd. for analysis.
- (d) Maintenance and Calibration
 - (i) The HVS and its accessories were maintained in good working condition, such as replacing motor brushes routinely and checking electrical wiring to ensure a continuous power supply.
 - (ii) 5-point calibration of the HVS was conducted using TE-5025A Calibration Kit prior to the commencement of baseline monitoring. Bi-monthly 5-point calibration of the HVS will be carried out during impact monitoring.
 - (iii) Calibration certificate of the HVSs are provided in **Appendix C**.
- 2.5.2 1-hour TSP Monitoring
 - (a) Measuring Procedures

The measuring procedures of the 1-hour dust meter were in accordance with the Manufacturer's Instruction Manual as follows:-

(i) Turn the power on.



- (ii) Close the air collecting opening cover.
- (iii) Push the "TIME SETTING" switch to [BG].
- (iv) Push "START/STOP" switch to perform background measurement for 6 seconds.
- (v) Turn the knob at SENSI ADJ position to insert the light scattering plate.
- (vi) Leave the equipment for 1 minute upon "SPAN CHECK" is indicated in the display.
- (vii) Push "START/STOP" switch to perform automatic sensitivity adjustment. This measurement takes 1 minute.
- (viii) Pull out the knob and return it to MEASURE position.
- (ix) Push the "TIME SETTING" switch the time set in the display to 3 hours.
- (x) Lower down the air collection opening cover.
- (xi) Push "START/STOP" switch to start measurement.
- (b) Maintenance and Calibration
 - (i) The 1-hour TSP meter was calibrated at 1-year intervals against a Tisch Environmental Mass Flow Controlled Total Suspended Particulate (TSP) High Volume Air Sampler. Calibration certificates of the Laser Dust Monitors are provided in **Appendix C**.

2.6 Monitoring Schedule for the Reporting Month

2.6.1 The schedule for air quality monitoring in March 2025 is provided in **Appendix D**.

2.7 Monitoring Results

2.7.1 The monitoring results for 1-hour TSP and 24-hour TSP are summarized in **Tables 2.6** and **2.7** respectively. Detailed impact air quality monitoring results and relevant graphical plots are presented in **Appendix E**. The existing air quality monitoring location AMS6 - Dragonair / CNAC (Group) Building (HKIA) was handed over to Airport Authority Hong Kong on 31 March 2021. 1-hr and 24-hr TSP monitoring at AMS6 was temporarily suspended starting from 1 April 2021 and resumed on 7 August 2024.

Monitoring Station	Average (μg/m³)	Range (μg/m³)	Action Level (μg/m³)	Limit Level (µg/m³)
AMS5	<mark>100</mark>	<mark>67-122</mark>	352	500
AMS6	<mark>79</mark>	<mark>49-110</mark>	360	500

Table 2.6 Summary of 1-hour TSP Monitoring Results During the Reporting Month

Table 2.7 Summary of 24-hour TSP Monitoring Results During the Reporting Month

Monitoring Station	Average (μg/m³)	Range (μg/m³)	Action Level (µg/m³)	Limit Level (µg/m³)
AMS5	<mark>33</mark>	<mark>18-53</mark>	164	260





AMS6 40	<mark>25-71</mark>	173	260
---------	--------------------	-----	-----

- 2.7.2 No Action and Limit Level exceedances of 1-hr TSP and 24-hr TSP were recorded at station AMS5 and AMS6 during the reporting month. The event action plan is annexed in **Appendix F**.
- 2.7.3 On-site wind meter was irreparably damaged and the wind data could not be retrieved since August 2019. As the wind data could not be monitored, the wind data during this reporting month were reference to the wind data obtained from Hong Kong Observatory's Chek Lap Kok weather station. The wind data obtained from Chek Lap Kok weather station are shown in **Appendix G**.





3 Noise Monitoring

3.1 Monitoring Requirements

3.1.1 In accordance with the Contract Specific EM&A Manual, impact noise monitoring was conducted for at least once per week during the construction phase of the Project. The Action and Limit level of the noise monitoring is provided in **Table 3.1**.

Table 3.1	Action and L	imit Levels f	for Noise during	Construction	Period
	Action and E		or noise aaring	0011011 4011011	1 01104

Monitoring Station	Time Period	Action Level	Limit Level
NMS5 – Ma Wan Chung Village (Ma Wan Chung Resident Association) (Tung Chung)	0700-1900 hours on normal weekdays	When one documented complaint is received	75 dB(A)

3.2 Monitoring Equipment

3.2.1 Noise monitoring was performed using sound level meters at each designated monitoring station. The sound level meters deployed comply with the International Electrotechnical Commission Publications (IEC) 651:1979 (Type 1) and 804:1985 (Type 1) specifications. Acoustic calibrator was deployed to check the sound level meters at a known sound pressure level. Brand and model of the equipment are given in **Table 3.2**.

Table 3.2	Noise	Monitoring	Equipment
-----------	-------	------------	-----------

Equipment	Brand and Model
Integrated Sound Level Meter	RION NL-52
Acoustic Calibrator	RION NC-74

3.3 Monitoring Locations

- 3.3.1 Monitoring location NMS5 was set up at the proposed locations in accordance with Contract Specific EM&A Manual.
- 3.3.2 **Figure 2.1** shows the locations of monitoring stations. **Table 3.3** describes the details of the monitoring stations.

Table 3.3 Locations of Impact Noise Monitoring Stations

Monitoring Station	Location
NMS5	Ma Wan Chung Village (Ma Wan Chung Resident Association) (Tung Chung)

3.4 Monitoring Parameters, Frequency and Duration

3.4.1 **Table 3.4** summarizes the monitoring parameters, frequency and duration of impact noise monitoring.



Table 3.4 Noise Monitoring Parameters, Frequency and Duration

Parameter	Frequency and Duration
30-mins measurement at each monitoring station between 0700 and 1900 on normal weekdays (Monday to Saturday). L _{eq} , L ₁₀ and L ₉₀ would be recorded.	At least once per week

3.5 Monitoring Methodology

3.5.1 Monitoring Procedure

- (a) The sound level meter was set on a tripod at a height of 1.2 m above the podium for free-field measurements at NMS5. A correction of +3 dB(A) shall be made to the free field measurements.
- (b) The battery condition was checked to ensure the correct functioning of the meter.
- (c) Parameters such as frequency weighting, the time weighting and the measurement time were set as follows:-
 - (i) frequency weighting: A
 - (ii) time weighting: Fast
 - (iii) time measurement: L_{eq(30-minutes)} during non-restricted hours i.e. 07:00 1900 on normal weekdays
- (d) Prior to and after each noise measurement, the meter was calibrated using the acoustic calibrator for 94.0 dB(A) at 1000 Hz. If the difference in the calibration level before and after measurement was more than 1.0 dB(A), the measurement would be considered invalid and repeat of noise measurement would be required after recalibration or repair of the equipment.
- (e) During the monitoring period, the L_{eq} , L_{10} and L_{90} were recorded. In addition, site conditions and noise sources were recorded on a standard record sheet.
- (f) Noise measurement was paused during periods of high intrusive noise (e.g. dog barking, helicopter noise) if possible. Observations were recorded when intrusive noise was unavoidable.
- (g) Noise monitoring was cancelled in the presence of fog, rain, wind with a steady speed exceeding 5m/s, or wind with gusts exceeding 10m/s. The wind speed shall be checked with a portable wind speed meter capable of measuring the wind speed in m/s.
- 3.5.2 Maintenance and Calibration
 - (a) The microphone head of the sound level meter was cleaned with soft cloth at regular intervals.
 - (b) The meter and calibrator were sent to the supplier or HOKLAS laboratory to check and calibrate at yearly intervals.
 - (c) Calibration certificates of the sound level meters and acoustic calibrators are provided in **Appendix C**.

3.6 Monitoring Schedule for the Reporting Month

3.6.1 The schedule for construction noise monitoring in March 2025 is provided in **Appendix D**.





3.7 Monitoring Results

3.7.1 The monitoring results for construction noise are summarized in **Table 3.5** and the monitoring results and relevant graphical plots are provided in **Appendix E.**

 Table 3.5
 Summary of Construction Noise Monitoring Results During the Reporting Month

Monitoring	Average L _{eq (30 mins)} ,	Range of L _{eq (30 mins)} ,	Limit Level L _{eq (30 mins)} ,	
Station	dB(A)	dB(A)	dB(A)	
NMS5	<mark>66</mark>	<mark>62-69</mark>	75	

*A correction factor of +3dB(A) from free field to facade measurement was included.

- 3.7.2 There were no Action and Limit Level exceedances for noise during daytime on normal weekdays of the reporting month
- 3.7.3 Other noise sources during the noise monitoring included aircraft noise and human activities nearby.
- 3.7.4 The event action plan is annexed in **Appendix F.**





4 Water Quality Monitoring

4.1 Monitoring Requirements

- 4.1.1 Impact water quality monitoring was carried out to ensure that any deterioration of water quality is detected, and that timely action is taken to rectify the situation. For impact water quality monitoring, measurements were taken in accordance with the Contract Specific EM&A Manual. **Table 4.1** shows the established Action/Limit Levels for the environmental monitoring works. The ET proposed to amend the Acton Level and Limit Level for turbidity and suspended solid and EPD approved ET's proposal on 25 March 2013. Therefore, Action Level and Limit Level for the Contract have been changed since 25 March 2013.
- 4.1.2 The original and revised Action Level and Limit Level for turbidity and suspended solid are shown in **Table 4.1**. The event action plan is annexed in **Appendix F.**

Parameter (unit)	Water Depth	Action Level	Limit Level	
Dissolved Oxygen (mg/L) (surface,	Surface and Middle	5.0	4.2 except 5 for Fish Culture Zone	
middle and bottom)	Bottom	4.7	3.6	
Turbidity (NTU)	Turbidity (NTU) Depth average ups turk		47.0 or 130% of turbidity at the upstream control station at the same tide of same day;	
		The action level has been amended to "27.5 and 120% of upstream control station's turbidity at the same tide of the same day" since 25 March 2013.	The limit level has been amended to "47.0 and 130% of turbidity at the upstream control station at the same tide of same day" since 25 March 2013.	
Suspended Solid (SS) (mg/L)	Depth average	23.5 or 120% of upstream control station's SS at the same tide of the same day; The action level has been amended to "23.5 and 120% of upstream control station's SS at the same tide of the same day" since 25 March 2013.	34.4 or 130% of SS at the upstream control station at the same tide of same day and 10mg/L for Water Services Department Seawater Intakes; The limit level has been amended to "34.4 and 130% of SS at the upstream control station at the same tide of same day and 10mg/L for Water Services Department Seawater Intakes" since 25 March 2013	

Table 4.1 Action and Limit Levels for Water Quality

Notes:

- (1) Depth-averaged is calculated by taking the arithmetic means of reading of all three depths.
- (2) For DO, non-compliance of the water quality limit occurs when monitoring result is lower that the limit.
- (3) For SS & turbidity non-compliance of the water quality limits occur when monitoring result is higher



than the limits.

(4) The change to the Action and limit Levels for Water Quality Monitoring for the EM&A works was approved by EPD on 25 March 2013.

4.2 Monitoring Equipment

4.2.1 **Table 4.2** summarizes the equipment used in the impact water quality monitoring programme.

Equipment	Brand and Model
DO and Temperature Meter, Salinity Meter, Turbidimeter and pH Meter	YSI Model 6820 (V2) YSI Pro Quatro
Positioning Equipment	Garmin GPS72H
Water Depth Detector	Lowrance x-4
Water Sampler	Kahlsio Water Sampler (Vertical) 2.2 L with messenger

Table 4.2 Water Quality Monitoring Equipment

4.3 Monitoring Parameters, Frequency and Duration

4.3.1 **Table 4.3** summarizes the monitoring parameters, frequency and monitoring depths of impact water quality monitoring as required in the Contract Specific EM&A Manual.

Tuble He impact tracer quarky memoring ratalistics and requesty							
Monitoring Stations	Parameter, unit	Frequency	No. of depth				
Impact Stations: IS5, IS(Mf)6, IS7, IS8(N), IS(Mf)9 & IS10(N)	 Depth, m Temperature, °C Salinity, ppt 	Three times per week	3 (1 m below water surface, mid-depth and 1 m above sea bed,				
Control/Far Field Stations: CS2(A) & CS(Mf)5,	 Sainity, ppt Dissolved Oxygen (DO), mg/L DO Saturation, % Turbidity, NTU 	during mid- ebb and mid- flood tides (within ± 1.75 hour of the	except where the water depth is less than 6 m, in which case the mid- depth station may be omitted. Should the				
Sensitive Receiver Stations: SR3(N), SR4(N2), SR5(N), SR10A(N) & SR10B(N2)	 pH Suspended Solids (SS), mg/L 	predicted time)	water depth be less than 3 m, only the mid- depth station will be monitored).				

Table 4.3 Impact Water Quality Monitoring Parameters and Frequency

Remark:

1) Original WQM stations IS8 and SR4(N) are located within the active work area of TCNTE project and the access to the WQM stations IS8 (Coordinate: E814251, N818412) and SR4(N) (Coordinate: E814705, N817859) are blocked by the silt curtains of the Tung Chung New Town Extension (TCNTE) project. Alternative monitoring stations IS8(N) (Coordinate: E814413, N818570) and SR4(N2) (Coordinate: E814688, N817996) were proposed to replace the original monitoring stations IS8 and SR4(N). Proposal for permanently relocating the aforementioned stations was approved by EPD on 20 August 2019. The water quality monitoring has been conducted at stations IS8(N) and SR4(N2) since 21 August 2019.

2) The water quality monitoring programme was temporarily suspended during the reporting month since no marine works were scheduled or conducted, therefore no water quality monitoring was conducted.





4.4 Monitoring Locations

- 4.4.1 In accordance with the Contract Specific EM&A Manual, thirteen stations (6 Impact Stations, 5 Sensitive Receiver Stations and 2 Control Stations) were designated for impact water quality monitoring. The six Impact Stations (IS) were chosen on the basis of their proximity to the reclamation and thus the greatest potential for water quality impacts, the five Sensitive Receiver Stations (SR) were chosen as they are close to the key sensitive receives and the two Control Stations (CS) were chosen to facilitate comparison of the water quality of the IS stations with less influence by the Project/ ambient water quality conditions.
- 4.4.2 A new water quality monitoring team has been employed for carrying out water quality monitoring work for the Contract starting from 23 August 2017. Due to marine work of the Expansion of Hong Kong International Airport into a Three-Runway System (3RS Project), original locations of water quality monitoring stations CS2, SR5 and IS10 are enclosed by works boundary of 3RS Project. Alternative impact water quality monitoring stations, naming as CS2(A), SR5(N) and IS10(N) was approved on 28 July 2017 and were adopted starting from 23 August 2017 to replace the original locations of water quality monitoring for the Contract.
- 4.4.3 The topographical condition of the water monitoring stations SR3(N) (Coordinate: 810525E, 816456N), SR4(N) (Coordinate: 814760E, 817867N), SR10A(N) (Coordinate: 823741E, 823495N) and SR10B(N2) (Coordinate: 823686E, 823213N) cannot be accessed safely for undertaking water quality monitoring. The water quality monitoring has been temporarily conducted at alternative stations, namely SR3(N) (Coordinate: 82364E, 810591N), SR4(N) (Coordinate: 814705E, 817859N) and SR10A(N) (Coordinate: 823644E, 823484N) since 1 September 2017. The water quality monitoring at station SR10B was temporarily conducted at Coordinate: 823683E, 823187N on 1, 4, 6, 8 September 2017 and has been temporarily fine-tuned to alternative station SR10B(N2) (Coordinate: 823689E, 823159N) since 11 September 2017. Proposal for permanently relocating the aforementioned stations was approved by EPD on 8 January 2018.
- 4.4.4 Original WQM stations IS8 and SR4(N) are located within the active work area of TCNTE project and the access to the WQM stations IS8 (Coordinate: E814251, N818412) and SR4(N) (Coordinate: E814705, N817859) are blocked by the silt curtains of the Tung Chung New Town Extension (TCNTE) project. Alternative monitoring stations IS8(N) (Coordinate: E814413, N818570) and SR4(N2) (Coordinate: E814688, N817996) were proposed to replace the original monitoring stations IS8 and SR4(N). Proposal for permanently relocating the aforementioned stations was approved by EPD on 20 August 2019. The water quality monitoring has been conducted at stations IS8(N) and SR4(N2) since 21 August 2019.
- 4.4.5 The access to the WQM station SR4(N2) (Coordinate: E814688, N817996) is blocked by the silt curtains of the Tung Chung New Town Extension (TCNTE) project. Water quality monitoring was temporarily conducted at alternative stations, namely SR4(N3) (Coordinate: E814779, N818032) on 1 March 2023. Proposal for permanently relocating the SR4(N2) was approved by EPD on 3 March 2023. The water quality monitoring has been conducted at stations SR4(N3) since 3 March 2023.
- 4.4.6 The locations of water quality monitoring stations are summarized in **Table 4.4** and shown in **Figure 2.1**.

Monitoring Stations	Description	Coordinates		
	Description	Easting	Northing	
IS5	Impact Station (Close to HKLR construction site)	811579	817106	
IS(Mf)6	Impact Station (Close to HKLR construction site)	812101	817873	
IS7	Impact Station (Close to HKBCF construction site)		818777	

Table 4.4 Impact Water Quality Monitoring Stations



/∎∖	路 政 署 HIGHWAYS DEPARTMENT
	港 珠 澳 大 橋 香 港 工 程 管 理 處 Hong Kong - Zhuhai - Macao Bridge Hong Kong Project Management Office

Monitoring Stations	Description	Coordinates		
	Description	Easting	Northing	
IS8(N)	Impact Station (Close to HKBCF construction site)	814413	818570	
IS(Mf)9	Impact Station (Close to HKBCF construction site)	813273	818850	
IS10(N)	Impact Station (Close to HKBCF construction site)	812942	820881	
SR3(N)	Sensitive receivers (San Tau SSSI)	810689	816591	
SR4(N3)*	Sensitive receivers (Tai Ho Inlet)	814779	818032	
SR5(N)	Sensitive Receivers (Artificial Reef in NE Airport)	812569	821475	
SR10A(N)	Sensitive receivers (Ma Wan Fish Culture Zone)	823644	823484	
SR10B(N2)	Sensitive receivers (Ma Wan Fish Culture Zone)	823689	823159	
CS2(A)	Control Station (Mid-Ebb)	805232	818606	
CS(Mf)5	Control Station (Mid-Flood)	817990	821129	

Remark:

* The access to the WQM station SR4(N2) (Coordinate: E814688, N817996) is blocked by the silt curtains of the Tung Chung New Town Extension (TCNTE) project. Water quality monitoring was temporarily conducted at alternative stations, namely SR4(N3) (Coordinate: E814779, N818032) on 1 March 2023. Proposal for permanently relocating the SR4(N2) was approved by EPD on 3 March 2023. The water quality monitoring has been conducted at stations SR4(N3) since 3 March 2023.

4.5 Monitoring Methodology

- 4.5.1 Instrumentation
 - (a) The in-situ water quality parameters including dissolved oxygen, temperature, salinity and turbidity, pH were measured by multi-parameter meters.
- 4.5.2 Operating/Analytical Procedures
 - (a) Digital Differential Global Positioning Systems (DGPS) were used to ensure that the correct location was selected prior to sample collection.
 - (b) Portable, battery-operated echo sounders were used for the determination of water depth at each designated monitoring station.
 - (c) All in-situ measurements were taken at 3 water depths, 1 m below water surface, middepth and 1 m above sea bed, except where the water depth was less than 6 m, in which case the mid-depth station was omitted. Should the water depth be less than 3 m, only the mid-depth station was monitored.
 - (d) At each measurement/sampling depth, two consecutive in-situ monitoring (DO concentration and saturation, temperature, turbidity, pH, salinity) and water sample for SS. The probes were retrieved out of the water after the first measurement and then re-deployed for the second measurement. Where the difference in the value between the first and second readings of DO or turbidity parameters was more than 25% of the value of the first reading, the reading was discarded and further readings were taken.
 - (e) Duplicate samples from each independent sampling event were collected for SS measurement. Water samples were collected using the water samplers and the samples were stored in high-density polythene bottles. Water samples collected were well-mixed in the water sampler prior to pre-rinsing and transferring to sample bottles. Sample bottles were pre-rinsed with the same water samples. The sample bottles were then be packed in cool-boxes (cooled at 4°C without being frozen), and delivered to ALS Technichem (HK) Pty Ltd. for the analysis of suspended solids concentrations. The laboratory determination work would be started within 24 hours after collection of



the water samples. ALS Technichem (HK) Pty Ltd. is a HOKLAS accredited laboratory and has comprehensive quality assurance and quality control programmes.

(f) The analysis method and detection limit for SS is shown in **Table 4.5**.

Table 4.5 Laboratory Analysis for Suspended Solids

Parameters Instrumentation		Analytical Method	Detection Limit	
Suspended Solid (SS)	Weighting	APHA 2540-D	0.5mg/L	

(g) Other relevant data were recorded, including monitoring location / position, time, water depth, tidal stages, weather conditions and any special phenomena or work underway at the construction site in the field log sheet for information.

4.5.3 Maintenance and Calibrations

(a) All in situ monitoring instruments would be calibrated by ALS Technichem (HK) Pty Ltd. before use and at 3-monthly intervals throughout all stages of the water quality monitoring programme.

4.6 Monitoring Schedule for the Reporting Month

4.6.1 The schedule for impact water quality monitoring in March 2025 is provided in **Appendix D**.

4.7 Monitoring Results

- 4.7.1 Impact water quality monitoring was conducted at all designated monitoring stations in March 2025 during the reporting month. Impact water quality monitoring results and relevant graphical plots are provided in **Appendix E**.
- 4.7.2 Water quality impact sources during water quality monitoring were nearby construction activities by other parties and nearby operating vessels by other parties.
- 4.7.3 For marine water quality monitoring, no Action Level and Limit Level exceedances of dissolved oxygen level, turbidity level and suspended solid level were recorded during the reporting month.
- 4.7.4 The event action plan is annexed in **Appendix F**.





5 Dolphin Monitoring

5.1 Monitoring Requirements

- 5.1.1 Impact dolphin monitoring is required to be conducted by a qualified dolphin specialist team to evaluate whether there have been any effects on the dolphins.
- 5.1.2 The Action Level and Limit Level for dolphin monitoring are shown in **Table 5.1**.

Table 5.1 Action and Limit Levels for Dolphin	Monitoring
---	------------

	North Lantau Social Cluster					
	NEL NWL					
Action Level	STG < 4.2 & ANI < 15.5	STG < 6.9 & ANI < 31.3				
Limit Level	(STG < 2.4 & ANI < 8.9) and (STG < 3.9 & ANI < 17.9)					

Remarks:

1. STG means quarterly encounter rate of number of dolphin sightings.

- 2. ANI means quarterly encounter rate of total number of dolphins.
- 3. For North Lantau Social Cluster, AL will be trigger if either NEL or NWL fall below the criteria; LL will be triggered if both NEL and NWL fall below the criteria.
- 5.1.3 The revised Event and Action Plan for dolphin Monitoring was approved by EPD in 6 May 2013. The revised Event and Action Plan is annexed in **Appendix F.**

5.2 Monitoring Methodology

Vessel-based Line-transect Survey

5.2.1 According to the requirement of the updated EM&A manual, dolphin monitoring programme should cover all transect lines in NEL and NWL survey areas (see **Figure 2.2**) twice per month throughout the entire construction period. The co-ordinates of all transect lines are shown in **Table 5.2**. The coordinates of several starting and ending points have been revised due to the presence of a work zone to the north of the airport platform with intense construction activities in association with the construction of the third runway expansion for the Hong Kong International Airport. The EPD issued a memo and confirmed that they had no objection on the revised transect lines on 28 July 2017, and the revised coordinates are in red and marked with an asterisk in **Table 5.2**.

	Line No.	Easting	Northing			Line No.	Easting	Northing
1	Start Point	804671	815456		13	Start Point	816506	819480
1	End Point	804671	831404		13	End Point	816506	824859
2	Start Point	805476	820800*		14	Start Point	817537	820220
2	End Point	805476	826654		14	End Point	817537	824613
3	Start Point	806464	821150*		15	Start Point	818568	820735
3	End Point	806464	822911		15	End Point	818568	824433
4	Start Point	807518	821500*		16	Start Point	819532	821420
4	End Point	807518	829230		16	End Point	819532	824209
5	Start Point	808504	821850*		17	Start Point	820451	822125
5	End Point	808504	828602		17	End Point	820451	823671

Table 5.2 Co-ordinates of Transect Lines





	Line No.	Easting	Northing	Line No.		Easting	Northing
6	Start Point	809490	822150*	18	Start Point	821504	822371
6	End Point	809490	825352	18	End Point	821504	823761
7	Start Point	810499	822000*	19	Start Point	822513	823268
7	End Point	810499	824613	19	End Point	822513	824321
8	Start Point	811508	821123	20	Start Point	823477	823402
8	End Point	811508	824254	20	End Point	823477	824613
9	Start Point	812516	821303	21	Start Point	805476	827081
9	End Point	812516	824254	21	End Point	805476	830562
10	Start Point	813525	821176	22	Start Point	806464	824033
10	End Point	813525	824657	22	End Point	806464	829598
11	Start Point	814556	818853	23	Start Point	814559	821739
11	End Point	814556	820992	23	End Point	814559	824768
12	Start Point	815542	818807	24*	Start Point	805476*	815900*
12	End Point	815542	824882	24*	End Point	805476*	819100*

Note:

Co-ordinates in red and marked with asterisk are revised co-ordinates of transect line.

- 5.2.2 The survey team used standard line-transect methods (Buckland et al. 2001) to conduct the systematic vessel surveys, and followed the same technique of data collection that has been adopted over the last 22 years of marine mammal monitoring surveys in Hong Kong developed by HKCRP (see Hung 2021). For each monitoring vessel survey, a 15-m inboard vessel with an open upper deck (about 4.5 m above water surface) was used to make observations from the flying bridge area.
- 5.2.3 Two experienced observers (a data recorder and a primary observer) made up the on-effort survey team, and the survey vessel transited different transect lines at a constant speed of 13-15 km per hour. The data recorder searched with unaided eyes and filled out the datasheets, while the primary observer searched for dolphins and porpoises continuously through 7 x 50 *Fujinon* marine binoculars. Both observers searched the sea ahead of the vessel, between 270° and 90° (in relation to the bow, which is defined as 0°). One to two additional experienced observers were available on the boat to work in shift (i.e. rotate every 30 minutes) in order to minimize fatigue of the survey team members. All observers were experienced in small cetacean survey techniques and identifying local cetacean species.
- 5.2.4 During on-effort survey periods, the survey team recorded effort data including time, position (latitude and longitude), weather conditions (Beaufort sea state and visibility), and distance traveled in each series (a continuous period of search effort) with the assistance of a handheld GPS (*Garmin eTrex Legend*).
- 5.2.5 Data including time, position and vessel speed were also automatically and continuously logged by handheld GPS throughout the entire survey for subsequent review.
- 5.2.6 When dolphins were sighted, the survey team would end the survey effort, and immediately record the initial sighting distance and angle of the dolphin group from the survey vessel, as well as the sighting time and position. Then the research vessel was diverted from its course to approach the animals for species identification, group size estimation, assessment of group composition, and behavioural observations. The perpendicular distance (PSD) of the dolphin group to the transect line was later calculated from the initial sighting distance and angle.
- 5.2.7 Survey effort being conducted along the parallel transect lines that were perpendicular to the coastlines (as indicated in **Figure 2.2**) was labeled as "primary" survey effort, while the survey



effort conducted along the connecting lines between parallel lines was labeled as "secondary" survey effort. According to HKCRP long-term dolphin monitoring data, encounter rates of Chinese white dolphins deduced from effort and sighting data collected along primary and secondary lines were similar in NEL and NWL survey areas. Therefore, both primary and secondary survey effort were presented as on-effort survey effort in this report.

5.2.8 Encounter rates of Chinese white dolphins (number of on-effort sightings per 100 km of survey effort and number of dolphins from all on-effort sightings per 100 km of survey effort) were calculated in NEL and NWL survey areas in relation to the amount of survey effort conducted during each month of monitoring survey. Only data collected under Beaufort 3 or below condition would be used for encounter rate analysis. Dolphin encounter rates were calculated using primary survey effort alone, as well as the combined survey effort from both primary and secondary lines.

Photo-identification Work

- 5.2.9 When a group of Chinese White Dolphins were sighted during the line-transect survey, the survey team would end effort and approach the group slowly from the side and behind to take photographs of them. Every attempt was made to photograph every dolphin in the group, and even photograph both sides of the dolphins, since the colouration and markings on both sides may not be symmetrical.
- 5.2.10 A professional digital camera (*Canon* EOS 7D model), equipped with long telephoto lenses (100-400 mm zoom), were available on board for researchers to take sharp, close-up photographs of dolphins as they surfaced. The images were shot at the highest available resolution and stored on Compact Flash memory cards for downloading onto a computer.
- 5.2.11 All digital images taken in the field were first examined, and those containing potentially identifiable individuals were sorted out. These photographs would then be examined in greater detail and were carefully compared to the existing Chinese White Dolphin photo-identification catalogue maintained by HKCRP since 1995.
- 5.2.12 Chinese White Dolphins can be identified by their natural markings, such as nicks, cuts, scars and deformities on their dorsal fin and body, and their unique spotting patterns were also used as secondary identifying features (Jefferson 2000).
- 5.2.13 All photographs of each individual were then compiled and arranged in chronological order, with data including the date and location first identified (initial sighting), re-sightings, associated dolphins, distinctive features, and age classes entered into a computer database.

5.3 Monitoring Results

Vessel-based Line-transect Survey

- 5.3.1 During the month of March 2025, two sets of systematic line-transect vessel surveys were conducted on the 11th, 12th, 14th and 18th to cover all transect lines in NWL and NEL survey areas twice. The survey routes of each survey day are presented in **Figures 2-5 of Appendix H**.
- 5.3.2 From these surveys, a total of 267.00 km of survey effort was collected, with 100% of the total survey effort being conducted under favourable weather conditions (i.e. Beaufort Sea State 3 or below with good visibility) (Annex I of Appendix H).
- 5.3.3 Among the two survey areas, 96.80 km and 170.20 km of survey effort were collected from NEL and NWL survey areas respectively. Moreover, the total survey effort conducted on primary lines was 193.88 km, while the effort on secondary lines was 73.12 km.
- 5.3.4 During the two sets of monitoring surveys in March 2025, no Chinese White Dolphin was sighted at all.





5.3.5 For the March's surveys, encounter rates of Chinese White Dolphins deduced from the survey effort and on-effort sighting data made under favourable conditions (Beaufort 3 or below) are shown in **Tables 5.3 and 5.4**.

Table 5.3 Dolphin encounter rates deduced from the two sets of surveys (two surveys in each set) in March 2025 in Northeast (NEL) and Northwest Lautau (NWL)

		Encounter rate (STG) (no. of on-effort dolphin sightings per 100 km of survey effort)	Encounter rate (ANI) (no. of dolphins from all on-effort sightings per 100 km of survey effort)
	Set 1: March 11 th / 12 th	0.0	0.0
NEL	Set 2: March 14 th / 18 th	0.0	0.0
NWL	Set 1: March 11 th / 12 th	0.0	0.0
	Set 2: March 14 th / 18 th	0.0	0.0

Table 5.4 Overall dolphin encounter rates (sighting per 100 km of survey effort) from all surveys conducted in March 2025 on primary lines only as well as both primary lines and secondary lines in Northeast and Northwest Lantau

	Encounter rate (STG)(no. of on-effort dolphin sightings per 100 km of survey effort)PrimaryBoth Primary and Secondary Lines		Encounter rate (ANI) (no. of dolphins from all on-effort sightings per 100 km of survey effort)		
			Primary Lines Only	Both Primary and Secondary Lines	
Northeast Lantau	0.0 0.0		0.0	0.0	
Northwest Lantau	0.0 0.0		0.0	0.0	

5.4 Conclusion

- 5.4.1 During this month of dolphin monitoring, no adverse impact from the activities of this construction project on Chinese White Dolphins was noticeable from general observations.
- 5.4.2 Due to monthly variation in dolphin occurrence within the study area, it would be more appropriate to draw conclusion on whether any impacts on dolphins have been detected related to the construction activities of this project in the quarterly EM&A report, where comparison on distribution, group size and encounter rates of dolphins between the quarterly impact monitoring period and the 3-month baseline monitoring period will be made.

5.5 References

- Buckland, S. T., Anderson, D. R., Burnham, K. P., Laake, J. L., Borchers, D. L., and Thomas,
 L. 2001. Introduction to distance sampling: estimating abundance of biological populations.
 Oxford University Press, London.
- Hung, S. K. 2021. Monitoring of Marine Mammals in Hong Kong waters: final report (2020-21). An unpublished report submitted to the Agriculture, Fisheries and Conservation Department, 154 pp.
- Jefferson, T. A. 2000. Population biology of the Indo-Pacific hump-backed dolphin in Hong Kong waters. Wildlife Monographs 144:1-65.





6 Mudflat Monitoring

6.1 Sedimentation Rate Monitoring

<u>Methodology</u>

- 6.1.1 To avoid disturbance to the mudflat and nuisance to navigation, no fixed marker/monitoring rod was installed at the monitoring stations. A high precision Global Navigation Satellite System (GNSS) real time location fixing system (or equivalent technology) was used to locate the station in the precision of 1mm, which is reasonable under flat mudflat topography with uneven mudflat surface only at micro level. This method has been used on Agricultural Fisheries and Conservation Department's (AFCD) project, namely Baseline Ecological Monitoring Programme for the Mai Po Inner Deep Bay Ramsar Site for measurement of seabed levels.
- Measurements were taken directly on the mudflat surface. The Real Time Kinematic GNSS 6.1.2 (RTK GNSS) surveying technology was used to measure mudflat surface levels and 3D coordinates of a survey point. The RTK GNSS survey was calibrated against a reference station in the field before and after each survey. The reference station is a survey control point established by the Lands Department of the HKSAR Government or traditional land surveying methods using professional surveying instruments such as total station, level and/or geodetic The coordinates system was in HK1980 GRID system. For this contract, the GNSS. reference control station was surveyed and established by traditional land surveying methods using professional surveying instruments such as total station, level and RTK GNSS. The accuracy was down to mm level so that the reference control station has relatively higher accuracy. As the reference control station has higher accuracy, it was set as true evaluation relative to the RTK GNSS measurement. All position and height correction were adjusted and corrected to the reference control station. Reference station survey result and professional land surveying calibration is shown as Table 6.1:

Reference Station	Easting (m)	Northing (m)	Baseline reference elevation (mPD) (A)	Round 1 Survey (mPD) (B)	Calibration Adjustment (B-A)
T1	811248.660mE	816393.173mN	3.840	3.817	-0.023
T2	810806.297mE	815691.822mN	4.625	4.653	+0.028
Т3	810778.098mE	815689.918mN	4.651	4.660	+0.009
T4	810274.783mE	816689.068mN	2.637	2.709	+0.072

Table 6.1 Reference Station Survey result and GNSS RTK calibration result of Round 1

6.1.3 The precision of the measured mudflat surface level reading (vertical precision setting) was within 10 mm (standard deviation) after averaging the valid survey records of the XYZ HK1980 GRID coordinates. Each survey record at each station was computed by averaging at least three measurements that are within the above specified precision setting. Both digital data logging and written records were collected in the field. Field data on station fixing and mudflat surface measurement were recorded.

Monitoring Locations

6.1.4 Four monitoring stations were established based on the site conditions for the sedimentation monitoring and are shown in **Figure 6.1**.

Monitoring Results

6.1.5 The baseline sedimentation rate monitoring was in September 2012 and impact sedimentation rate monitoring was undertaken on 28 March 2025. The mudflat surface levels at the four established monitoring stations and the corresponding XYZ HK1980 GRID coordinates are presented in **Table 6.2 and Table 6.3**.





	Baseline Monitoring (September 2012)			Impact Monitoring (March 2025)		
Monitoring Station	Easting (m)	Northing (m)	Surface Level (mPD)	Easting (m)	Northing (m)	Surface Level (mPD)
S1	810291.160	816678.727	0.950	810291.150	816678.678	1.082
S2	810958.272	815831.531	0.864	810958.288	815831.534	0.959
S3	810716.585	815953.308	1.341	810716.575	815953.306	1.456
S4	811221.433	816151.381	0.931	811221.450	816151.390	1.121

Table 6.2 Measured Mudflat Surface Level Results

Table 6.3 Comparison of current measurement to the baseline measurement

r	Comparison of Measurement				
Monitoring Station	Easting (m)	Northing (m)	Surface Level (mPD)	Remarks and Recommendation	
S1	-0.010	-0.049	0.132	Level continuously increased, need attention	
S2	0.016	0.003	0.095	Level continuously increased, need attention	
S3	-0.010	-0.002	0.115	Level continuously increased, need attention	
S4	0.017	0.009	0.190	Level continuously increased, need attention	

6.1.6 This measurement result was generally and relatively higher than the baseline measurement at S1, S2, S3 and S4. The mudflat level is continuously increased.

6.2 Water Quality Monitoring

- 6.2.1 The mudflat monitoring covered water quality monitoring data. Reference was made to the water quality monitoring data of the representative water quality monitoring station (i.e. SR3(N)) as in the EM&A Manual. The water quality monitoring location (SR3(N)) is shown in **Figure 2.1**.
- 6.2.2 Water quality monitoring in San Tau (monitoring station SR3(N)) was conducted in March 2025 as part of mudflat monitoring. The monitoring parameters included dissolved oxygen (DO), turbidity and suspended solids (SS). The water monitoring results for station SR3(N) were extracted and summarised below:





	Mid Ebb Tide			Mid Flood Tide		
	DO (mg/L)	Turbidity (NTU)	SS (mg/L)	DO (mg/L)	Turbidity (NTU)	SS (mg/L)
3 Mar 2025	6.7	2.8	12.1	6.3	2.8	16.9
5 Mar 2025	6.6	2.8	4.0	6.2	2.6	4.2
7 Mar 2025	5.8	3.4	3.3	5.9	3.5	3.3
10 Mar 2025	6.2	2.3	3.1	6.6	2.4	5.2
12 Mar 2025	6.8	2.7	2.9	6.6	2.3	2.7
14 Mar 2025	6.6	2.7	3.7	6.2	2.4	3.3
17 Mar 2025	6.9	3.1	5.2	6.5	2.7	4.9
19 Mar 2025	6.3	3.2	2.8	6.1	2.9	2.7
21 Mar 2025	6.6	3.1	5.1	6.3	2.8	5.2
24 Mar 2025	6.5	3.1	2.2	6.1	2.9	1.9
26 Mar 2025	6.1	3.3	3.8	6.0	3.3	3.1
28 Mar 2025	6.0	3.4	3.3	6.2	3.3	3.3
31 Mar 2025	6.1	3.3	2.4	6.0	3.2	2.6
Average	6.4	3.0	4.1	6.2	2.8	4.5

Table 6.4 Water Quality Monitoring Results (Depth Average) at Station SR3(N)

6.3 Mudflat Ecology Monitoring Methodology

Study Site – Tung Chung Bay and San Tau

- 6.3.1 To collect baseline information of mudflats in the study site, the study site was divided into three sampling zones (labeled as TC1, TC2, TC3) in Tung Chung Bay and one zone in San Tau (labeled as ST) (**Figure 2.1**). The horizontal shoreline of sampling zones TC1, TC2, TC3 and ST were about 250 m, 300 m, 300 m and 250 m, respectively, refer to photo records **Figure 2.2**. Survey of horseshoe crabs, seagrass beds and intertidal communities were conducted in every sampling zone. The present survey was conducted in March 2025 (totally 3 sampling days, i.e., 2nd, 3rd and 4th of March, when day-time low tidal levels are suitable for survey and sampling.)
- 6.3.2 Since the field survey of June 2016, trash including big trash (**Figure 2.3**) were often found in sampling zones. It raised concern about the solid waste dumping and current-driven waste issues in Tung Chung Wan. Respective measures (e.g., manual clean-up) should be implemented by responsible governmental agency units.

Horseshoe Crabs

6.3.3 Active search method was adopted for horseshoe crab monitoring by two experienced surveyors in every sampling zone. During the search period, any accessible and potential area would be investigated for any horseshoe crab individuals within 2-3 hour of low tide period (tidal level below 1.2 m above Chart Datum (C.D.)). Once a horseshoe crab individual was found, the species was identified referencing to Li (2008). The prosomal width, inhabiting substratum and respective GPS coordinate were recorded. A photographic record was taken for future investigation. Any grouping behavior of individuals, if found, was recorded.





6.3.4 In June 2017, a big horseshoe crab was tangled by a trash gill net in ST mudflat (**Figure 2.3 of Appendix I**). It was released to sea once after photo recording. The horseshoe crab of such size should be inhabiting sub-tidal environment while it forages on intertidal shore occasionally during high tide period. If it is tangled by the trash net for few days, it may die due to starvation or overheat during low tide period. These trash gill nets are definitely 'fatal trap' for the horseshoe crabs and other marine life. Manual clean-up should be implemented as soon as possible by responsible governmental agency units.

Seagrass Beds

6.3.5 Active search method was adopted for seagrass bed monitoring by two experienced surveyors in every sampling zone. During the search period, any accessible and potential area would be investigated for any seagrass beds within 2-3 hours of low tide period. Once seagrass bed was found, the species, estimated area, estimated coverage percentage and respective GPS coordinates were recorded.

Intertidal Soft Shore Communities

Field Sampling

- 6.3.6 The intertidal soft shore community surveys were conducted in low tide period. In every sampling zone, three 100m horizontal transect lines were laid at high tidal level (H: 2.0m above C.D.), mid tidal level (M: 1.5m above C.D.) and low tidal level (L: 1.0m above C.D.). Along every horizontal transect line, ten random quadrats (0.5 m x 0.5m) were placed.
- 6.3.7 Inside a quadrat, any visible epifauna was collected and was in-situ identified to the lowest practical taxonomical resolution. Whenever possible a hand core sample (10 cm internal diameter × 20 cm depth) of sediments was collected in the quadrat. The core sample was gently washed through a sieve of mesh size 2.0 mm in-situ. Any visible infauna was collected and identified. Finally, the top 5 cm surface sediment was dug for visible infauna in the quadrat regardless of hand core sample was taken.
- 6.3.8 All collected fauna were released after recording except some tiny individuals that were too small to be identified on site. These tiny individuals were taken to laboratory for identification under dissecting microscope.
- 6.3.9 The taxonomic classification was conducted in accordance to the following references: Polychaetes: Fauchald (1977), Yang and Sun (1988); Arthropods: Dai and Yang (1991), Dong (1991); Mollusks: Chan and Caley (2003), Qi (2004), AFCD (2018).

Data Analysis

6.3.10 Data collected from direct counting and core sampling was pooled in every quadrat for data analysis. Shannon-Weaver Diversity Index (H') and Pielou's Species Evenness (J) were calculated for every quadrat using the formulae below,

H'= - Σ (Ni / N) ln (Ni / N)(Shannon and Weaver, 1963) J = H' / In S (Pielou, 1966)

where S is the total number of species in the sample, N is the total number of individuals, and Ni is the number of individuals of the i^{th} species.

6.4 Event and Action Plan for Mudflat Monitoring

6.4.1 In the event of the impact monitoring results indicating that the density or the distribution pattern of intertidal fauna and seagrass is found to be significant different to the baseline condition (taking into account natural fluctuation in the occurrence and distribution pattern such as due to seasonal change), appropriate actions should be taken and additional mitigation measures should be implemented as necessary. Data should then be re-assessed and the need for any further monitoring should be established. The action plan, as given in **Table 6.5** should be undertaken within a period of 1 month after a significant difference has been determined.





Event	ET Leader	IEC	SO	Contractor
Density or the distribution pattern of horseshoe crab, seagrass or intertidal soft shore communities recorded in the impact or post- construction monitoring are significantly lower than or different from those recorded in the baseline monitoring.	Review historical data to ensure differences are as a result of natural variation or previously observed seasonal differences; Identify source(s) of impact; Inform the IEC, SO and Contractor; Check monitoring data; Discuss additional monitoring and any other measures, with the IEC and Contractor.	Discuss monitoring with the ET and the Contractor; Review proposals for additional monitoring and any other measures submitted by the Contractor and advise the SO accordingly.	Discuss with the IEC additional monitoring requirements and any other measures proposed by the ET; Make agreement on the measures to be implemented.	Inform the SO and in writing; Discuss with the ET and the IEC and propose measures to the IEC and the ER; Implement the agreed measures.

 Table 6.5
 Event and Action Plan for Mudflat Monitoring

Notes:

ET – Environmental Team

IEC – Independent Environmental Checker

SO – Supervising Officer

6.5 Mudflat Ecology Monitoring Results and Conclusion

Horseshoe Crabs

- 6.5.1 Four juvenile horseshoe crabs and no adult were recorded in present surveys. Photo records of previously and currently observed horseshoe crabs are shown in Figure 3.1 and Figure 3.4 of Appendix I. The present survey results regarding horseshoe crabs are presented in Table 3.1. The complete survey records are presented in Annex II of Appendix I.
- 6.5.2 In the survey of March 2015, there was one important finding that a mating pair of Carcinoscorpius rotundicauda was found in ST (prosomal width: male 155.1mm, female 138.2mm). It indicated the importance of ST as a breeding ground of horseshoe crab. In June 2017, mating pairs of Carcinoscorpius rotundicauda were found in TC2 (male 175.27 mm, female 143.51 mm) and TC3 (male 182.08 mm, female 145.63 mm) (Figure 3.2). In December 2017 and June 2018, one mating pair was of Carcinoscorpius rotundicauda was found in TC3 (December 2017: male 127.80 mm, female 144.61 mm; June 2018: male 139 mm, female 149 mm). In June 2019, two mating pairs of Tachypleus tridentatus with large body sizes (male 150mm and Female 200mm; Male 180mm and Female 220mm) were found in TC3. Another mating pair of Tachypleus tridentatus was found in ST (male 140mm and Female 180mm). In March 2020, a pair of Tachypleus tridentatus with large body sizes (male 123mm and Female 137mm was recorded in TC1. Figure 3.2 of Appendix I shows the photographic records of the mating pair found. The recorded mating pairs were found nearly burrowing in soft mud at low tidal level (0.5-1.0 m above C.D.). The smaller male was holding the opisthosoma (abdomen carapace) of larger female from behind. A mating pair was found in TC1 in March 2020, it indicated that breeding of horseshoe crab could be possible along the coast of Tung Chung Wan rather than ST only, if suitable substratum was available. Based on the frequency of





encounter, the shoreline between TC3 and ST should be more suitable mating ground. Moreover, suitable breeding period was believed in wet season (March - September) because tiny individuals (i.e. newly hatched) were usually recorded in June and September every year (Figure 3.3 of Appendix I). One mating pair was found in June 2022. 3 adult individuals (prosomal width >100mm) of Carcinoscorpius rotundicauda were recorded in September 2022 survey, with one alive, one dead in TC3 and one dead in TC2. In June 2022, 7 large individuals (prosomal width >100mm) of Carcinoscorpius rotundicauda were recorded (prosomal width ranged 131.4mm - 140.3mm) in TC3. In December 2018, one large individual of Carcinoscorpius rotundicauda was found in TC3 (prosomal width 148.9 mm). In March 2019, 3 large individuals (prosomal width ranged 220 - 310mm) of Carcinoscorpius rotundicauda were observed in TC2. In June 2019, there were 3 and 7 large individuals of Tachypleus tridentatus recorded in ST (prosomal width ranged 140 - 180mm) and TC3 (prosomal width ranged 150 -220mm), respectively. In March 2020, a mating pair of Tachypleus tridentatus was recorded in TC1 with prosomal width 123 mm and 137mm. Based on their sizes, it indicated that individuals of prosomal width larger than 100 mm would progress its nursery stage from intertidal habitat to sub-tidal habitat of Tung Chung Wan. The photo records of the large horseshoe crab are shown in Figure 3.4 of Appendix I. A dead specimen of adult horseshoe crab was seen at TC3 in March 2025 (Figure 3.4 of Appendix I (Cont'd)). These large individuals might move onto the intertidal shore occasionally during high tide for foraging and breeding. Because they should be inhabiting sub-tidal habitat most of the time. Their records were excluded from the data analysis to avoid mixing up with juvenile population living on intertidal habitat.

- 6.5.3 Some marked individuals were found in the previous surveys of September 2013, March 2014, and September 2014. All of them were released through a conservation programme in charged by Prof. Paul Shin (Department of Biology and Chemistry, The City University of Hong Kong (City U). It was a re-introduction trial of artificial bred horseshoe crab juvenile at selected sites. So that the horseshoe crab's population might be restored in the natural habitat. Through a personal conversation with Prof. Shin, about 100 individuals were released in the sampling zone ST on 20 June 2013. All of them were marked with color tape and internal chips detected by specific chip sensor. There should be a second round of release between June and September 2014 since new marked individuals were found in the survey of September 2014.
- 6.5.4 The artificial bred individuals, if found, would be excluded from the results of the present monitoring programme to reflect the changes of natural population. However, the mark on their prosoma might have been detached during molting after a certain period of release. The artificially released individuals were no longer distinguishable from the natural population without the specific chip sensor. The survey data collected would possibly cover both natural population and artificially bred individuals.

Population difference among the sampling zones

- 6.5.5 **Figures 3.5** and **3.6 of Appendix I** show the changes of number of individuals, meaning prosomal width and search record of horseshoe crabs *Carcinoscorpius rotundicauda* and *Tachypleus tridentatus* respectively in each sampling zone throughout the monitoring period.
- 6.5.6 To consider the entire monitoring period for TC3 and ST, medium to high search records (i.e. number of individuals) of both species (*Carcinoscorpius rotundicauda* and *Tachypleus tridentatus*) were usually found in wet season (June and September). The search record of ST was higher from September 2012 to June 2014 while it was replaced by TC3 from September 2014 to June 2015. The search records were similar between two sampling zones from September 2015 to June 2016. In September 2016, the search record of *Carcinoscorpius rotundicauda* in ST was much higher than TC3. From March to June 2017, the search records of both species were similar again between two sampling zones. It showed a natural variation of horseshoe crab population in these two zones due to weather condition and tidal effect. No obvious difference of horseshoe crab population was noted between TC3 and ST. In September 2017, the search records of both horseshoe crab species decreased except the *Carcinoscorpius rotundicauda* in TC3. The survey results were different from previous findings that there were usually higher search records in September. One possible reason was that the serial cyclone hit decreased horseshoe crab activity (totally 4 cyclone records between June





and September 2017, to be discussed in 'Seagrass survey' section). From December 2017 to September 2018, the search records of both species increased again to low-moderate level in ST and TC3. From December 2018 to September 2019, the search records of Carcinoscorpius rotundicauda change from very low to low while the change of Tachypleus tridentatus was similar during this period. Relatively higher population fluctuation of Carcinoscorpius rotundicauda was observed in TC3. From March 2020 to September 2020, the search records of both species, Carcinoscorpius rotundicauda and Tachypleus tridentatus, were increased to moderate level in ST. However, the search records of both species, Carcinoscorpius rotundicauda and Tachypleus tridentatus, were decreased from very low to none in TC3 in this period. From March 2021 to September 2021, the search records of both species, Carcinoscorpius rotundicauda and Tachypleus tridentatus, were kept at low-moderate level in both ST and TC3. It is like the previous findings of June. It shows another growing phenomenon of horseshoe crabs, and it may be due to the weather variation of the start of wet season. The survey results were different from previous findings that there were usually higher search records in September. One possible reason was that September of 2021 was one of the hottest months in Hong Kong in record. As such, hot and shiny weather decreased horseshoe crab activity. In December 2021, no juvenile was recorded like previous in December due to the season. In March 2022, only juveniles recorded in both ST and TC3, no adult specimen was observed. In June 2022, total of 13 individuals of Carcinoscorpius rotundicauda and Tachypleus tridentatus were found, with 6 juveniles, 6 adults and 1 died recorded. In September 2022, total of 7 individuals of were found, with 4 juveniles, 3 adults (1 alive and 2 died) recorded. In March 2023, a total of 12 individuals of juveniles Carcinoscorpius rotundicauda and Tachypleus tridentatus were found and recorded. In June 2023, a total of 27 individuals of juveniles Tachypleus tridentatus were found and recorded. In September 2023, a total of 2 individuals of juveniles Tachypleus tridentatus were found and recorded. In December 2023, no horseshoe crab was found. In March and September 2024, Tachypleus tridentatus were found for each month. In December 2024, 2 individuals of juveniles Carcinoscorpius rotundicauda were found. Four individuals of juveniles Tachypleus tridentatus were recorded in March 2025.

- 6.5.7 For TC1, the search record was at a low to moderate level throughout the monitoring period. The change of *Carcinoscorpius rotundicauda* was relatively more variable than that of *Tachypleus tridentatus*. Relatively, the search record was very low in TC2. There were occasional records of 1 to 4 individuals between March and September throughout the monitoring period. The maximum record was 6 individuals only in June 2016.
- 6.5.8 About the body size, larger individuals of Carcinoscorpius rotundicauda were usually found in ST and TC1 relative to that in TC3 from September 2012 to June 2017. But the body size was higher in TC3 and ST followed by TC1 from September 2017 to March 2020. From June 2020 to December 2020, there was no individuals of Carcinoscorpius rotundicauda recorded in TC3 but in ST. The body size of Carcinoscorpius rotundicauda in ST was recorded gradually increased (from mean prosomal width 23.6mm to 49.6mm) since March 2020 to September 2020. From December 2020 to March 2021, the body size of Carcinoscorpius rotundicauda in ST was recorded decreased (from mean prosomal width 49.6mm to 43.3mm). In March 2021, the body size of Carcinoscorpius rotundicauda in TC3 (mean prosomal width 46.2mm) was recorded larger than that in ST (mean prosomal width 43.3mm). From September 2021 to June 2022, the body size of Carcinoscorpius rotundicauda in ST was recorded increased (from mean prosomal width 39.8mm to 54.42mm). For Tachypleus tridentatus, larger individuals were usually found in ST and TC3 followed by TC1 throughout the monitoring period. In June 2019, all found horseshoe crabs were large individuals and mating pairs. It is believed that the sizes of horseshoe crabs would decrease and gradually rise afterward due to the stable growth of juveniles after the spawning season. From March 2019 to September 2021, Tachypleus tridentatus were only recorded in TC3 and ST. The body size in TC3 increased from September 2019 to December 2019 then decreased in March 2020 and no recorded species in TC3 for three consecutive quarters from June 2020 to December 2020. From March 2020 to Sep 2021, the body size of Tachypleus tridentatus in TC3 increased (from mean prosomal width 34.00mm to 38.8mm). It showed a natural variation of horseshoe crab population in TC3. Apart from natural mortality, migration from nursery soft shore to subtidal habitat was another possible cause. The body size in ST was gradually growth since December 2019 to September 2020





then slightly dropped in December 2020. In June 2022, *T. tridentatus* were only recorded in ST, the body size in ST decreased from mean prosomal width 77.59mm to 54.02mm in March 2022. In September 2022 *T. tridentatus* were only recorded in TC3. The mean prosomal was 61.09mm. In March 2023, 7 *T. tridentatus* were recorded in ST and TC3. The mean prosomal was 62.68mm. In March 2024, 2 *T. tridentatus* were recorded in ST with a mean prosomal width 70.55mm. No horseshoe crab was recorded in all sites in June 2024, and 2 *T. tridentatus* were recorded in ST with a mean prosomal width 40.00mm. In December 2024 2 *Carcinoscorpius rotundicauda* recorded with a mean prosomal width 43.00mm. In March 2025, 3 *T. tridentatus* were recorded at TC3.

6.5.9 In general, it was obvious that the shoreline along TC3 and ST (western shore of Tung Chung Wan) was an important nursery ground for horseshoe crab especially newly hatched individuals due to larger area of suitable substratum (fine sand or soft mud) and less human disturbance (far from urban district). Relatively, other sampling zones were not a suitable nursery ground, especially TC2. Possible factors were less area of suitable substratum (especially TC1) and higher human disturbance (TC1 and TC2: close to urban district and easily accessible). In TC2, large daily salinity fluctuation was a possible factor since it was flushed by two rivers under tidal inundation. The individuals inhabiting TC1 and TC2 were confined in small foraging area due to limited area of suitable substratum. Although there were mating pairs seldomly found in TC1 and TC2, the hatching rate and survival rate of newly hatched individuals were believed to be very low.

Seasonal variation of horseshoe crab population

- 6.5.10 Throughout the monitoring period, the search records of horseshoe crabs were fluctuated and at moderate - very low level in June (Figure 3.5 and 3.6). Low - Very low search record was found in June 2013, totally 82 individuals of Tachypleus tridentatus and 0 ind. of Carcinoscorpius rotundicauda were found in TC1, TC3 and ST. Compare with the search record of June 2013, the numbers of Tachypleus tridentatus were gradually decreased in June 2014 and 2015 (55 ind. in 2014 and 18 ind. in 2015); the number of Carcinoscorpius rotundicauda raise to 88 and 66 ind. in June 2014 and 2015 respectively. In June 2016, the search record increased about 3 times compared with June 2015. In total, 182 individuals of Carcinoscorpius rotundicauda and 47 individuals of Tachypleus tridentatus were noted, respectively. Then, the search record was like June 2016. The number of recorded Carcinoscorpius rotundicauda (133 ind.) slightly dropped in June 2017. However, that of Tachypleus tridentatus rapidly increased (125 ind.). In June 2018, the search record was low to moderate while the numbers of Tachypleus tridentatus dropped sharply (39 ind.). In June 2019, 10 individuals of Tachypleus tridentatus were observed in TC3 and ST. All of them, however, were large individuals (prosomal width >100mm), their records are excluded from the data analysis to avoid mixing up with the juvenile population living on intertidal habitat. Until September 2020, the number of Carcinoscorpius rotundicauda and Tachypleus tridentatus gradually increased to 39 ind. and 28 ind., respectively. In December 2020, the number of Carcinoscorpius rotundicauda and Tachypleus tridentatus greatly decreased to 3 ind. and 7 ind., respectively. In March 2022, the number of Carcinoscorpius rotundicauda and Tachypleus tridentatus gradually decreased to 7 ind. and 2 ind., respectively in comparing with the March of previous record. The drop of abundance may be related to the unusual cold weather in the beginning of March 2022.
- 6.5.11 The search record of horseshoe crab declined obviously in all sampling zones during dry season especially December (**Figures 3.5 and 3.6 of Appendix I**) throughout the monitoring period. Very low low search record was found in December from 2012 to 2015 (0-4 ind. of *Carcinoscorpius rotundicauda* and 0 12 ind. of *Tachypleus tridentatus*). The horseshoe crabs were inactive and burrowed in the sediments during cold weather (<15 °C). Similar results of low search record in dry season were reported in a previous territory-wide survey of horseshoe crab. For example, the search records in Tung Chung Wan were 0.17 ind. hr⁻¹ person⁻¹ and 0.00 ind. hr⁻¹ person⁻¹ in wet season and dry season respectively (details see Li, 2008). Compared with the search record of December from 2012 to 2015, which of December 2016 were much higher relatively. There were totally 70 individuals of *Carcinoscorpius rotundicauda* and 24 individuals of *Tachypleus tridentatus* in TC3 and ST. Since the survey was carried in earlier

December with warm and sunny weather (~22 °C during dawn according to Hong Kong Observatory database, Chek Lap Kok station on 5 December 2016), the horseshoe crab was more active (i.e. move onto intertidal shore during high tide for foraging and breeding) and easier to be found. In contrast, there was no search record in TC1 and TC2 because the survey was conducted in mid-December with colder and cloudy weather (~20°C during dawn on 19 December). The horseshoe crab activity decreases gradually with the colder climate. In December of 2017, 2018 and 2019, very low search records were found again as mentioned above. No record of horseshoe crab was recorded in December 2022 and 2023.

- 6.5.12 From September 2012 to December 2013, *Carcinoscorpius rotundicauda* was a fewer common species relative to *Tachypleus tridentatus*. Only 4 individuals were ever recorded in ST in December 2012. This species had ever been believed of very low density in ST hence the encounter rate was very low. In March 2014, it was found in all sampling zones with higher abundance in ST. Based on its average size (mean prosomal width 39.28 49.81 mm), it indicated that breeding and spawning of this species had occurred about 3 years ago along the coastline of Tung Chun Wan. However, these individuals were still small while their walking trails were inconspicuous. Hence there was no search record in the previous sampling months. Since March 2014, more individuals were recorded due to larger size and higher activity (i.e. more conspicuous walking trail).
- 6.5.13 For Tachypleus tridentatus, sharp increase of number of individuals was recorded in ST during the wet season of 2013 (from March to September). According to a personal conversation with Prof. Shin (City U), his monitoring team recorded a similar increase in horseshoe crab population during wet season. It was believed that the suitable ambient temperature increased its conspicuousness. However, a similar pattern was not recorded in the following wet seasons. The number of individuals increased in March and June 2014 and followed by a rapid decline in September 2014. Then the number of individuals fluctuated slightly in TC3 and ST until March 2017. Apart from natural mortality, migration from nursery soft shore to subtidal habitat was another possible cause. Since the mean prosomal width of Tachypleus tridentatus continued to grow and reached about 50 mm since March 2014. Then it varied slightly between 35-65 mm from September 2014 to March 2017. Most of the individuals might have reached a suitable size (e.g. prosomal width 50 – 60 mm) strong enough to forage in sub-tidal habitat. In June 2017, the number of individuals increased sharply again in TC3 and ST. Although a mating pair of Tachypleus tridentatus was not found in previous surveys, there should be new round of spawning in the wet season of 2016. The individuals might have grown to a more conspicuous size in 2017 accounting for higher search record. In September 2017, moderate numbers of individual were found in TC3 and ST indicating a stable population size. From September 2018 to March 2020, the population size was low while natural mortality was the possible cause. From June 2020 to September 2020, the population size of Tachypleus tridentatus increased to moderate level in ST while the mean proposal width of them continued to grow and reach about 55mm. The population size of Tachypleus tridentatus slightly decreased in ST from March 2021 to March 2022 and the mean proposal width of them increased to about 77.59mm
- 6.5.14 In recent years, the *Carcinoscorpius rotundicauda* was a more common horseshoe crab species in Tung Chung Wan. It was recorded in the four sampling zones while most of the population located in TC3 and ST. Due to potential breeding last year, the number of *Tachypleus tridentatus* increased in ST. Since TC3 and ST were regarded as important nursery ground for both horseshoe crab species, box plots of prosomal width of two horseshoe crab species were constructed to investigate the changes of population in details<u>Box plot of horseshoe crab populations in TC3</u>
- 6.5.15 **Figure 3.7 of Appendix I** shows the changes of prosomal width of *Carcinoscorpius rotundicauda* and *Tachypleus tridentatus* in TC3. As mentioned above, *Carcinoscorpius rotundicauda* was rarely found between September 2012 and December 2013 hence the data were lacking. In March 2014, the major size (50% of individual records between upper (top box) and lower quartile (bottom box)) ranged 40 60 mm while only few individuals were found. From March 2014 to September 2018, the median prosomal width (middle line of whole box) and major size (whole box) decreased after March of every year. It was due to more small individuals found in June indicating new rounds of spawning. Also, there were slight increasing



trends of body size from June to March of next year since 2015. It indicated a stable growth of individuals. Focused on larger juveniles (upper whisker), the size range was quite variable (prosomal width 60 – 90 mm) along the sampling months. Juveniles reaching this size might gradually migrate to sub-tidal habitats. In March 2022, 2 *Carcinoscorpius rotundicauda* with body size (prosomal width 52.21-54.63mm) were found in TC3. The findings were relatively lower than the previous record in March. This can be due to the natural variation caused by multi-environmental factors.

6.5.16 For *Tachypleus tridentatus*, the major size ranged 20-50 mm while the number of individuals fluctuated from September 2012 to June 2014. Then a slight but consistent growing trend was observed from September 2014 to June 2015. The prosomal width increased from 25 - 35 mm to 35 - 65 mm. As mentioned, the large individuals might have reached a suitable size for migrating from the nursery soft shore to subtidal habitat. It accounted for the decline in TC3. From March to September 2016, a slight increasing trend of major size was noticed again. From December 2016 to June 2017, a similar increasing trend of major size was noted with much higher number of individuals. It reflected a new round of spawning. In September 2017, the major size decreased while the trend was different from the previous two years. Such decline might be the cause of serial cyclone hit between June and September 2017 (to be discussed in the 'Seagrass survey' section). From December 2017 to September 2018, increasing trend was noted again. It indicated a stable growth of individuals. From September 2018 to that of next year, the average prosomal widths decreased from 60mm to 36mm. It indicated new rounds of spawning occurred during September to November 2018. In December 2019, an individual with larger body size (prosomal width 65mm) was found in TC3 which reflected the stable growth of individuals. In March 2020, the average prosomal width (middle line of the whole box) of Tachypleus tridentatus in TC3 was 33.97mm which is smaller than that in December 2019. It was in normal fluctuation. From June 2020 to December 2020, no horseshoe crab was recorded in TC3. In Sep 2021, only one Tachypleus tridentatus with body size (prosomal width 38.78mm) was found in TC3. The decrease in the species population was related to hot weather in September, which may affect their activity. Across the whole monitoring period, the larger juveniles (upper whisker) usually reached 60 - 80 mm in prosomal width, even 90 mm occasionally. The juveniles reaching this size might gradually migrate to sub-tidal habitats.

Box plot of horseshoe crab populations in ST

- 6.5.17 **Figure 3.8 of Appendix I** shows the changes of prosomal width of *Carcinoscorpius rotundicauda* and *Tachypleus tridentatus* in ST. As mentioned above, *Carcinoscorpius rotundicauda* was rarely found between September 2012 and December 2013 hence the data were lacking. From March 2014 to September 2018, the size of major population decreased, and more small individuals (i.e. lower whisker) were recorded after June of every year. It indicated a new round of spawning. Also, there were similar increasing trends of body size from September to June of next year between 2014 and 2017. It indicated a stable growth of individuals. The larger juveniles (i.e. upper whisker usually ranged 60 80 mm in prosomal width except one individual (prosomal width 107.04 mm) found in March 2017. It reflected that juveniles reaching this size would gradually migrate to sub-tidal habitats.
- 6.5.18 For *Tachypleus tridentatus*, a consistent growing trend was observed for the major population from December 2012 to December 2014 regardless of change of search record. The prosomal width increased from 15 30 mm to 60 70 mm. As mentioned, the large juveniles might have reached a suitable size for migrating from the nursery soft shore to subtidal habitat. From March to September 2015, the size of major population decreased slightly to a prosomal width 40 60 mm. At the same time, the number of individuals decreased gradually. It further indicated some large juveniles might have migrated to sub-tidal habitat, leaving the smaller individuals on shore. There was an overall growth trend. In December 2015, two big individuals (prosomal width 89.27 mm and 98.89 mm) were recorded only while it could not represent the major population. In March 2016, the prosomal width of major population ranged 50 70 mm. But it dropped clearly to 30 40 mm in September 2016 followed by an increase to 40 50 mm in December 2016, 40 70 mm in March 2017 and 50 60mm in June 2017. Based on the overall higher number of small individuals from June 2016 to September 2017, it indicated another round of spawning.

From September 2017 to June 2018, the major size range increased slightly from 40 - 50 mm to 45 - 60 mm indicating a continuous growth. In September 2018, the decrease of major size was noted again that might reflect new round of spawning. Throughout the monitoring period, the larger juveniles ranged 60-80 mm in prosomal width. Juveniles reaching this size would gradually migrate to sub-tidal habitats.

- 6.5.19 As a summary for horseshoe crab populations in TC3 and ST, there were spawning ground of *Carcinoscorpius rotundicauda* from 2014 to 2018 while the spawning time should be in spring. The population size was consistent in these two sampling zones. For *Tachypleus tridentatus*, small individuals were rarely found in both zones from 2014 to 2015. It was believed no occurrence of successful spawning. The existing individuals (that recorded since 2012) grew to a mature size and migrated to sub-tidal habitat. Hence the number of individuals decreased gradually. From 2016 to 2018, new rounds of spawning were recorded in ST while the population size increased to a moderate level.
- 6.5.20 In March 2019 to June 2019 and Dec 2021, no horseshoe crab juveniles (prosomal width <100mm) were recorded in TC3 and ST. All recorded horseshoe crabs were large individuals (prosomal width >100mm) or mating pairs which were all excluded from the data analysis. From September 2019 to September 2020, the population size of both horseshoe crab species in ST gradually increased to moderate level while their body sizes were mostly in small to medium range (~23 55mm). It indicated the natural stable growth of the horseshoe crab juveniles. In December 2020, the population size of both horseshoe crab species in ST dropped to low level while their body sizes were mostly in small to medium range (~28 56mm). It showed the natural mortality and seasonal variation of horseshoe crabs. In June 2022, the population size of both horseshoe crab species in ST was kept as low-moderate level while their body sizes were mostly in small to medium range (~51–78mm). In September 2023, the population size of both horseshoe crab species in TC3 and ST was kept as low-moderate level while their body sizes were mostly in small to medium range (~56–62mm). In September 2023, the population size of both horseshoe crab species in TC3 and ST was kept as low-moderate level while their body sizes were mostly in small to medium range (~56–62mm). In September 2023, the population size of both horseshoe crab species in TC3 and ST was kept as low-moderate level while their body sizes were mostly in small to medium range (~44-79mm).

Impact of the HKLR project

6.5.21 It was the 51st survey of the EM&A programme during the construction period. Based on the monitoring results, no detectable impact on horseshoe crab was revealed due to HKLR project. The population change was mainly determined by seasonal variation, no abnormal phenomenon of horseshoe crab individual, such as large number of dead individuals on the shore had been reported.

Discussion

6.5.22 There are 4 juvenile horseshoe crabs recorded in March 2025. The population of horseshoe crabs recorded in recent years has been in a decreasing trend since 2021, referring to Figure 3.5. It is noted that the inter-tidal habitat for the juvenile horseshoe crabs within the monitoring sites is become smaller in area due to increased seagrass colonization as indicated by seagrass monitoring results, i.e. seagrasses cover area increased in recent years (refer to Figure 3.11). The juvenile horseshoe crabs prefer open soft mud/sand habitat as they can easily burrow in the mud/sand to hide themselves when the habitat exposed during low tide. When the mud/sand habitat was colonized by seagrasses, the roots of seagrasses made it difficult for horseshoe crab to burrow and hide. In this situation, horseshoe crabs may avoid habitat or being easily predated by predators such as birds. All seagrasses is observed in March 2025 regenerated at a small area along mangal edge. Attention will be given to subsequent monitoring, if it will affect the breeding activities of the horseshoe crabs.

Seagrass Beds

6.5.23 All seagrasses were observed disappeared within monitoring areas of Tung Chung and San Tau during the last quarterly ecological monitoring in December 2024. However, one of the two seagrass species, i.e., *Zostera japonica* is re-generated during the survey in March 2025. It is likely that the underground roots of this seagrass maintained alive when the above ground plant



part died during last season, i.e., December 2024. *Zostera japonica* was found only in ST. At close vicinity to mangrove, one small sized 25 square meter) of Zostera japonica beds were observed at tidal zone 2.0m above C.D in ST. The widely distributed seagrass, *Halophila ovalis* in recent years totally disappeared in December 2024 and did not observe re-generation in March 2025. **Table 3.2 of Appendix I** summarizes the results of the present seagrass beds survey, and the photograph records of the seagrass bed are shown in **Figure 3.9**. The complete record throughout the monitoring period is presented in **Annex III of Appendix I**.

- 6.5.24 Since the commencement of the EM&A monitoring programme, two species of seagrass and *Zostera japonica* were recorded in TC3 and ST (**Figure 3.10 of Appendix I**). In general, *Halophila ovalis* was occasionally found in TC3 in few small to medium patches. But it was commonly found in ST in medium to large seagrass bed. Moreover, it had sometimes grown extensively and had covered significant mudflat area at 0.5 2.0 m above C.D. between TC3 and ST. Another seagrass species *Zostera japonica* was found in ST only. It has restricted distribution in a few locations with small vegetation coverage, and it partially co-existed with *Halophila ovalis* near the edge of the mangrove strand at 2.0 m above C.D.
- 6.5.25 According to the previous results, majority of seagrass bed was confined in ST, while it increasingly established at TC3 in recent years, and the temporal change of both seagrass species was investigated in detail:

Temporal variation of seagrass beds in ST

- 6.5.26 Figure 3.11 of Appendix I shows the changes of estimated total area of seagrass beds in ST along the sampling months. For Zostera japonica, it was not recorded in the 1st and 2nd surveys of monitoring programme. Seasonal recruitment of few, small patches (total seagrass area: 10 m²) was found in March 2013 that grew within the large patch of seagrass Halophila ovalis. Then, the patch size increased and merged gradually with the warmer climate from March to June 2013 (15 m²). However, the patch size decreased and remained similar from September 2013 (4 m²) to March 2014 (3 m²). In June 2014, the patch size increased obviously again (41 m^2) with warmer climate followed by a decrease between September 2014 (2 m^2) and December 2014 (5 m²). From March to June 2015, the patch size increased sharply again (90 m²). It might be due to the disappearance of the originally dominant seagrass Halophila ovalis resulting in less competition for substratum and nutrients. From September 2015 to June 2016, it was found coexisting with seagrass Halophila ovalis with steady increasing patch size (from 44 m² to 115 m²) and variable coverage. In September 2016, the patch size decreased again to (38 m²) followed by an increase to a horizontal strand (105.4 m²) in June 2017. And it did no longer co-existed with Halophila ovalis. Between September 2014 and June 2017, an increasing trend was noticed from September to June of next year followed by a rapid decline in September of next year. It was possibly the cause of heat stress, typhoon and stronger grazing pressure during the wet season. However, such increasing trend was not found from September 2017 to March 2021, while no patch of Zostera japonica was found. From June 2021, the species was recorded again with a coverage of 45m² in area. The recorded area of the seagrass bed in September 2021 survey was slightly decreased to 15m². The Z. japonica was consistently present at the monitoring site still September 2024, it disappeared in December 2024 and regenerated in the present survey.
- 6.5.27 For *Halophila ovalis*, it was recorded as 3 4 media to large patches (area 18.9- 251.7 m²; vegetation coverage 50 80%) beside the mangrove vegetation at tidal level 2 m above C.D. in September 2012. The total seagrass bed area grew steadily from 332.3 m² in September 2012 to 727.4 m² in December 2013. Flowers were observed in the largest patch during its flowering period. In March 2014, 31 small to medium patches were newly recorded (variable area 1 72 m² per patch, vegetation coverage 40-80% per patch) in lower tidal zone between 1.0 and 1.5 m above C.D. The total seagrass area increased further to 1350 m². In June 2014, these small and medium patches grew and extended to each other. These patches were no longer distinguishable and were covering a significant mudflat area of ST. It was generally grouped into 4 large patches (1116 2443 m²) of seagrass beds characterized of patchy distribution, variable vegetable coverage (40-80%) and smaller leaves. The total seagrass bed area increased sharply to 7629 m². In September 2014, the total seagrass area declined sharply





to 1111m². There were only 3-4 small to large patches $(6 - 253 \text{ m}^2)$ at high tidal level and 1 large patch at low tidal level (786 m²). Typhoons or strong water current was a possible cause (Fong, 1998). In September 2014, there were two tropical cyclone records in Hong Kong (7th – 8thSeptember: no cyclone name, maximum signal number 1; 14th – 17th September: Kalmaegi, maximum signal number 8SE) before the seagrass survey dated 21st September 2014. The strong water current caused by the cyclone Kalmaegi especially might have damaged the seagrass beds. In addition, natural heat stress and grazing force were other possible causes reducing seagrass beds area. Besides, very small patches of *Halophila ovalis* could be found in other mud flat areas in addition to the recorded patches. But it was hardly distinguished due to very low coverage (10 – 20%) and small leaves.

6.5.28 In December 2014, all the seagrass patches of *Halophila ovalis* disappeared in ST. **Figure 3.12 of Appendix I** shows the difference of the original seagrass beds area nearby the mangrove vegetation at high tidal level between June 2014 and December 2014. Such rapid loss would not be a seasonal phenomenon because the seagrass beds at higher tidal level (2.0 m above C.D.) were present and normal in December 2012 and 2013. According to Fong (1998), similar incident had occurred in ST in the past. The original seagrass area had declined significantly during the commencement of the construction and reclamation works for the international airport at Chek Lap Kok in 1992. The seagrass almost disappeared in 1995 and recovered gradually after the completion of reclamation works. Moreover, incident of rapid loss of seagrass area was also recorded in another intertidal mudflat in Lai Chi Wo in 1998 with unknown reason. Hence, *Halophila ovalis* was regarded as a short- lived and *r*- strategy seagrass that could colonize areas in short period but disappears quickly under unfavorable conditions (Fong, 1998).

Unfavourable conditions to seagrass Halophila ovalis

- 6.5.29 Typhoon or strong water current was suggested as one unfavorable condition to *Halophila ovalis* (Fong, 1998). As mentioned above, there were two tropical cyclone records in Hong Kong in September 2014. The strong water current caused by the cyclones might have caused damage to the seagrass beds.
- 6.5.30 Prolonged light deprivation due to turbid water would be another unfavorable condition. Previous studies reported that *Halophila ovalis* had little tolerance to light deprivation. During experimental darkness, seagrass biomass declined rapidly after 3-6 days, and seagrass died completely after 30 days. The rapid death might be due to shortage of available carbohydrate under limited photosynthesis or accumulation of phytotoxic end products of anaerobic respiration (details see Longstaff *et al.*, 1999). Hence the seagrass bed of this species was susceptible to temporary light deprivation events such as flooding river runoff (Longstaff and Dennison, 1999).
- 6.5.31 To investigate any deterioration of water quality (e.g. more turbid) in ST, the water quality measurement results at two closest monitoring stations SR3 and IS5 of the EM&A programme were obtained from the water quality monitoring team. Based on the results from June to December 2014, the overall water quality was in normal fluctuation except there was one exceedance of suspended solids (SS) at both stations in September. On 10th September 2014, the SS concentrations measured during mid-ebb tide at stations SR3 (27.5 mg/L) and IS5 (34.5 mg/L) exceeded the Action Level (≤ 23.5 mg/L and 120% of upstream control station's reading) and Limit Level (\leq 34.4 mg/L and 130% of upstream control station's reading) respectively. The turbidity readings at SR3 and IS5 reached 24.8 – 25.3 NTU and 22.3 – 22.5 NTU, respectively. The temporary turbid water should not be caused by the runoff from upstream rivers. Because there was no rain or slight rain from 1st to 10th September 2014 (daily total rainfall at the Hong Kong International Airport: 0 – 2.1 mm; extracted from the climatological data of Hong Kong Observatory). The effect of upstream runoff on water quality should be neglectable in that period. Moreover, the exceedance of water quality was considered unlikely to be related to the contract works of HKLR according to the 'Notifications of Environmental Quality Limits Exceedances' provided by the respective environmental team. The respective construction of seawall and stone column works, which possibly caused turbid water, was carried out within silt curtain as recommended in the EIA report. Moreover, there was no leakage of turbid water, abnormity or

malpractice recorded during water sampling. In general, the exceedance of suspended solids concentration was attributed to other external factors, rather than the contract work.

6.5.32 Based on the weather condition and water quality results in ST, the co-occurrence of cyclone hit and turbid waters in September 2014 might have combined the adverse effects on *Halophila ovalis* that leaded to disappearance of this short-lived and *r*-strategy seagrass species. Fortunately, *Halophila ovalis* was a fast-growing species (Vermaat *et al.*, 1995). Previous studies showed that the seagrass bed could be recovered to the original sizes in 2 months through vegetative propagation after experimental clearance (Supanwanid, 1996). Moreover, it was reported to recover rapidly in less than 20 days after dugong herbivory (Nakaoka and Aioi, 1999). As mentioned, the disappeared seagrass in ST in 1995 could recover gradually after the completion of reclamation works for international airport (Fong, 1998). The recovery of seagrass beds of *Halophila ovalis* in the mudflat of ST was observed in the continuous monitoring years.

Recolonisation of seagrass beds

6.5.33 Figure 3.12 of Appendix I shows the recolonization of seagrass bed in ST from December 2014 to September 2024. From March to June 2015, 2 – 3 small patches of Halophila ovalis were newly found co-inhabiting with another seagrass species Zostera japonica. But the total patch area of Halophila ovalis was still very low compared with previous records. The recolonization rate was low while cold weather and insufficient sunlight were possible factors between December 2014 and March 2015. Moreover, it would need to compete with seagrass Zostera japonica for substratum and nutrient, because Zostera japonica had extended and covered the original seagrass bed of Halophila ovalis at certain degree. From June 2015 to March 2016, the total seagrass area of *Halophila ovalis* had increased rapidly from 6.8 m² to 230.63 m². It had recolonized its original patch locations and covered its competitor Zostera japonica. In June 2016, the total seagrass area increased sharply to 4707.3m². Like the previous records of March to June 2014, the original patch area of Halophila ovalis increased further to a horizontally long strand. Another large seagrass beds colonized the lower tidal zone (1.0 – 1.5 m above C.D.). In September 2016, this patch extended much and covered significant soft mud area of ST, resulting in sharp increase of total area (24245 m²). It indicated the second extensive colonization of this r-selected seagrass. In December 2016, this extensive seagrass patch decreased in size and had been separated into few, undistinguishable patches. Moreover, the horizontal strand nearby the mangrove vegetation decreased in size. The total seagrass bed decreased to 12550 m². From March to June 2017, the seagrass bed area remained generally stable (12438-17046.5 m²) but the vegetation coverage fluctuated (20 – 50% in March 2017 to 80 – 100% in June 2017). The whole recolonization process took about 2.5 years.

Second disappearance of seagrass bed

- 6.5.34 In September 2017, the whole seagrass bed of *Halophila ovalis* disappeared again along the shore of TC3 and ST (**Figure 3.12 of Appendix I**). Like the first disappearance of seagrass beds that occurred between September and December 2014, strong water current (e.g. cyclone) or deteriorated water qualities (e.g. high turbidity) was the possible cause.
- 6.5.35 Between the survey periods of June and September 2017, there were four tropical cyclone records in Hong Kong (Merbok in 12- 13th, June; Roke in 23rd, Jul.; Hato in22 23rd, Aug.; Pakhar in 26 27th, Aug.) (Online database of Hong Kong Observatory) All of them reached signal 8 or above, especially Hato with highest signal 10.
- 6.5.36 According to the water quality monitoring results (July to August 2017) of the two closest monitoring stations SR3 and IS5 of the respective EM&A programme, the overall water quality was in normal fluctuation. There was an exceedance of suspended solids (SS) at SR3 on 12 July 2017. The SS concentration reached 24.7 mg/L during mid-ebb tide, which exceeded the Action Level (≤ 23.5 mg/L). But it was far below the Limit Level (≤ 34.4 mg/L). Since such exceedance was slight and temporary, its effect to seagrass bed should be minimal.
- 6.5.37 Overall, the disappearance of seagrass beds in ST has believed the cause of serial cyclone hit in July and August 2017. Based on previous findings, the seagrass beds of both species were expected to recolonize in the mudflat if the vicinal water quality was normal. The whole recolonization process (from few, small patches to extensive strand) would gradually last at





least 2 years. From December 2017 to March 2018, there was still no recolonization of few, small patches of seagrass at the usual location (Figure 3.12). It was different from the previous round (March 2015 - June 2017). Until June 2018, the new seagrass patches with smallmedium size were found at the usual location (seaward side of mangrove plantation at 2.0 m C.D.) again, indicating the recolonization. However, the seagrass bed area decreased sharply to 22.5 m² in September 2018. Again, it was believed that the decrease was due to the hit of the super cyclone in September 2018 (Mangkhuton 16th September, highest signal 10). From December 2018 to June 2019, the seagrass bed area increased from 404 m² to 1229 m² while the vegetation coverage is also increased (December 2018: 5-85%; March 2019: 50 - 100%) and June 2019: 60 – 100%). Relatively, the whole recolonization process would occur slower than the previous round (more than 2 years). From September 2019 to March 2021, the seagrass bed area in ST slightly decreased from 1200 m² to 942.05 m², which were in normal fluctuation. From March 2021 to December 2021, the seagrass bed area in ST decreased from 942.05 m² to 680m², which were in normal fluctuation. In March 2022, the seagrass bed area in ST increased significantly to approximately 2040 m², which believed to be related to more rain in current dry season. It was observed that the brown filamental algae bloom occurred at ST site in March 2022. Distribution of the algae was overlapped with seagrass beds, mainly the species Halophila ovalis and the algae was grown over the top of the seagrass. In some areas, the brown filamental algae fully covered the seagrass bed, referring to Figure 3.9. The seagrass was still alive when checked during the field survey. Whether the algae bloom will kill seagrass in longer period time is unknown. The seagrass distribution and health condition should be checked in the coming June monitoring. The algae bloom of the brown filamental algae at the seagrass bed disappeared as observed in June 2022, referring to Figure 3.9. Seagrass in December 2022 and September 2022 have decreased compared to June 2022 due to normal seasonal change. Seagrass in March 2023 have increased compared to the previous guarter due to normal seasonal change. Seagrass in June 2023 have further increased around 20% compared to the previous period. Seagrass in September and December 2023 have decreased compared to previous quarter due to normal seasonal change. In March 2024, seagrass increased compared to the previous quarter. In September 2024, seagrass coverage increased compared to the previous quarter.

Third disappearance of seagrass bed

6.5.38 All seagrass beds were observed disappeared at the monitoring sites during the December monitoring event in 2024. There were two typhoon/cyclone events that occurred during November 2024 which was an unusual local weather condition, and it may cause the disappearance of the seagrasses.

Impact of the HKLR project

6.5.39 It was the 51st survey of the EM&A Programme during the construction period. Throughout the monitoring period, the disappearance of seagrass beds in three occasions was believed to be the cause of cyclone hits rather than impact of HKLR project. The seagrass bed was recolonized since there had been a gradual increase in size and number from December 2018 to September 2024 after the hit of the super cyclone in September 2018. The seagrass bed area decreased from March 2021 to December 2021, which was in normal fluctuation. It is observed that the seagrass *Halophila ovalis* covered a larger area than before. Total seagrass bed area significantly increased from March 2022 to June 2022 and slightly reduced in September 2022. Seagrass in September and December 2023 have decreased compared to previous quarter and increased in March, June, and September 2024. The third time seagrass bed disappearance was observed during quarterly monitoring in December 2024 and one of the two seagrass species regenerated in March 2025 in ST.

Intertidal Soft Shore Communities

<u>Substratum</u>

6.5.40 **Table 3.3** and **Figure 3.13 of Appendix I** show the substratum types along the horizontal transect at every tidal level in all sampling zones. The relative distribution of substratum types was estimated by categorizing the substratum types (Gravels & Boulders / Sands / Soft mud)





of the ten random quadrats along the horizontal transect. The distribution of substratum types varied among tidal levels and sampling zones:

- In TC1, high percentages of 'Gravels and Boulders' (80%) were recorded at a high tidal level. At mid tidal level, 'Gravels and Boulders' were comprised of 10%, following by 'Sands' (85%) and 'Soft mud' (5%). At low tidal level, 'Soft mud' was the main substratum type (90%), followed by 'Sands' (10%).
- In TC2, the high percentages of 'Gravels and Boulders' (85%) were recorded at high tidal level, following by 'Sands' (10%). At mid tidal levels, Gravels and Boulders' was approximately 10%), following by 'Sands' (85%) and 'Soft mud' (5%). At low tidal level, 'Soft mud' covered 95%, 'Gravels and Boulders' and 'Sands ' covered the remaining 5% of the transect.
- In TC3, the higher percentage of 'Gravels and Boulders' was recorded at high tidal level (90%), following by 'Sands' and Soft mud covered remaining 10%. At mid tidal level, 'Gravels and Boulders' contributed 10% to the substratum, following by 'Sands' (10%) and 'Soft mud' 80%). At low tidal level, 'Soft mud' covered 95% of the transect, and 'Sands' and 'Gravels' covered 5% of the seabed.
- In ST, 'Gravels and Boulders' was the main substratum type (90%) at high tidal level, followed by 'Sands' and 'Soft mud' (10%). At mid tidal levels, Gravels and 'Boulders' were the minor substratum type (10%), following by 'Sands' (85%) and 'Soft mud' (5%). At low tidal level, 'Soft mud' was the main substratum type (90%), 'Sands' covered 8% of the transect, 'Gravels and Boulders' covered 2% of the transect.
- 6.5.41 There was neither consistent vertical nor horizontal zonation pattern of substratum type in all sampling zones. Such heterogeneous variation should be caused by different hydrology (e.g. wave in different direction and intensity) received by the four sampling zones.

Soft shore communities

- 6.5.42 **Table 3.4 of Appendix I** lists the total abundance, density and number of taxa of every phylum in this survey. A total of 7,401 individuals were recorded. Mollusca was the most abundant phylum (total abundance 6,485 ind., density 216 ind. m⁻², relative abundance 87.6%). The second and third were Arthropoda 519 ind., 17 ind. m⁻², 7%) which was followed by Sipuncula (173 ind., 6 ind. m⁻², 2.3%) and Annelida (98 ind., 3 ind. m⁻², 1.3%), respectively. The fifth was Cnidania with total abundance 65 ind., density 2 ind.m⁻² and relative abundance 0.9%. The sixth was Nemertea with total abundance 46 ind., density 2 ind.m⁻² and relative abundance 0.6%. Platyhelminthes was very low in abundances (density 1 ind. m⁻², relative abundance 0.2%). Moreover, the most diverse phylum was Mollusca (32 taxa) followed by Arthropoda (6 taxa). Annelida (3 taxa) and Sipuncula (2 taxa). There was 1 taxon for Nemertea, Cnidaria and Platyhelminthes.
- 6.5.43 The taxonomic resolution and complete list of recorded fauna are shown in Appendix IV and V respectively. As reported in June 2018, taxonomic revision of three potamidid snail species was conducted according to the latest identification key published by Agriculture, Fisheries and Conservation Department (details see AFCD, 2018), the species names of following gastropod species were revised:
 - Cerithidea cingulata was revised as Pirenella asiatica





- Cerithidea djadjariensis was revised as Pirenella incisa
- Cerithidea rhizophorarum was revised as Cerithidea moerchii

Moreover, taxonomic revision was conducted on another snail species while the specie name was revised:

- Batillaria bornii was revised as Clypeomorus bifasciata
- 6.5.44 In March 2021, an increased number of sea slugs and their eggs were observed in all sampling zones. It may due to the breeding season of sea slug and the increased of algae on the intertidal.
- 6.5.45 Table 3.5 shows the number of individuals, relative abundance and density of each phylum in every sampling zone. The total abundance (1,772 1,959 ind.) varied among the four sampling zones while the phyla distributions were similar. In general, Mollusca was the most dominant phylum (no. of individuals: 1,496 1,755 ind.; relative abundance 84.4% 89.6%; density 199-234 ind. m⁻²). Other phyla were much lower in number of individuals. Arthropoda (85 to 208 ind.; 4.3% 11.7%; 11 28 ind. m⁻²) was common phyla relatively. Other phyla, including Annelida (0–40 individuals; 0.0%–2.1%; 0–5 ind. m⁻²), Sipuncula (23–65 individuals; 1.3%–3.5%; 3–9 ind. m⁻²), Nemertea (0–27 individuals; 0.0%–1.4%; 0–4 ind. m⁻²), Cnidaria (0–32 individuals; 0.0%–1.8%; 0–4 ind. m⁻²), and Platyhelminthes (0–15 individuals; 0.0%–0.8%; 0–2 ind. m⁻²), were very low in abundance in all sampling zones.

Dominant species in every sampling zone

- 6.5.46 Table 3.6 of Appendix I lists the abundant species in every sampling zone. In the present survey, most of the listed abundant species were of low to moderate densities (42 95 ind. m⁻²). Few of the listed species were of high or very high density (>100 ind. m⁻²), which were regarded as dominant species. Other listed species of lower density (<42 ind. m⁻²) were regarded as common species.
- 6.5.47 In TC1, the substratum was mainly 'Gravels and Boulders' at high and mid tidal levels. At high tidal level, the rock oyster *Saccostrea cucullata* (mean density 106 ind. m⁻²; relative abundance 39%) was the dominant species found at high density, and the gastropod *Monodonta labio* (56 ind. m⁻²; relative abundance 21%) was of low to moderate density. At mid tidal level, the rock oyster *Saccostrea cucullata* (79 ind. m⁻², 32%) was the dominant species with low to moderate density. The gastropod *Monodonta labio* (48 ind. m⁻², 19%) was at low to moderate densities, followed by *Batillaria zonalis* (32 ind. m⁻², 13%) at low density. At low tidal level (main substratum type 'Soft mud'), *Batillaria multiformis* (41 ind. m⁻², 21%) was the dominant species with low to moderate density, while *Nodilittorina radiata* (38 ind. m⁻², 19%) and *Barbatia virescens* (36 ind. m⁻², 18%) were of lower density, regarded as common species.
- 6.5.48 In TC2, the substratum types were mainly 'Gravels and Boulders' at a high tidal level. The rock oyster *Saccostrea cucullata* (97 ind. m⁻², 35%) was the dominant species found at high density. The gastropod *Monodonta labio* (57 ind. m⁻², 21%) was dominant at low to moderate density, and *Batillaria multiformis* (40 ind. m⁻², 14%) was at lower density. At mid tidal level (main substratum types 'Soft mud' and 'Gravels and Boulders'), the rock oyster *Saccostrea cucullata* (76 ind. m⁻², 33%), gastropods *Monodonta labio* (40 ind. m⁻², 16%), and *Batillaria zonalis* (34 ind. m⁻², 14%) were dominant at low density. Substratum types 'Soft Mud' were mainly distributed at low tidal level, where *Barbatia virescens* (44 ind. m⁻², 23%) was dominant at low densities, and *Batillaria multiformis* (31 ind. m⁻², 16%) were of lower densities, regarded as common species.
- 6.5.49 In TC3, the substratum type was mainly 'Gravels and Boulders' at high tidal level. The rock oyster *Saccostrea cucullata* (112 ind. m⁻², 40%) was the dominant species at high density, and the gastropod *Monodonta labio* (58 ind. m⁻², 21%) was of low to moderate density. At mid tidal level (main substratum types 'Gravels and Boulders'), the rock oyster *Saccostrea cucullata* (102 ind. m⁻², 39%) was the dominant species at low to moderate density. The gastropod *Monodonta labio* (51 ind. m⁻², 19%) was at low density level. At low tidal level, the major substratum type was 'Soft mud'. *Barbatia virescens* (58 ind. m⁻², 25%) was at low to moderate density,





while *Lunella granulata* (33 ind. m^{-2} , 14%) and *Batillaria multiformis* (34 ind. m^{-2} , 14%) were dominant at low densities.

- 6.5.50 In ST, the major substratum type was 'Gravels and Boulders' at high tidal level. At high tidal level, the rock oyster *Saccostrea cucullata* (96 ind. m⁻², 32%) was at low to moderate densities. The gastropod *Monodonta labio* (52 ind. m⁻², 17%) was at low to moderate densities. At mid tidal level (main substratum types 'Gravels and Boulders'), the gastropod *Monodonta labio* (45 ind. m⁻², 18%) was at low to moderate densities, and the rock oyster *Saccostrea cucullata* (84 ind. m⁻², 34%) was the dominant species at high densities. At low tidal level (major substratum: 'Soft mud'), *Batillaria zonalis* (55 ind. m⁻², 27%) was at low to moderate densities, and *Lunella granulata* (38 ind. m⁻², 18%) was at low density.
- 6.5.51 In general, there was no consistent zonation pattern of species distribution across all sampling zones and tidal levels. The species distribution was determined by the type of substratum primarily. In general, rock oyster *Saccostrea cucullata* (752 ind.), gastropods *Monodonta labio* (400 ind.) and *Batillaria multiformis* (146 ind.) were the most common species on gravel and boulders substratum. *Batillaria zonalis* (126 ind.) was the most common species on sands and soft mud substrata.

Biodiversity and abundance of soft shore communities

- 6.5.52 **Table 3.7 of Appendix I** shows the mean values of species number, density, and biodiversity index *H*'and species evenness *J* of soft shore communities at every tidal level and in every sampling zone. As mentioned above, the differences among sampling zones and tidal levels were determined by the major type of substratum primarily.
- 6.5.53 Among the sampling zones, the mean species number varied from 15 to 17 spp. 0.25 m⁻² across the four sampling zones. The mean densities of ST (258 ind. m⁻²) and TC3 (243 ind. m⁻²) were higher than those of TC1 (227 ind. m⁻²) and TC2 (226 ind. m⁻²). The higher densities in ST and TC3 are attributed to the relatively high number of individuals in each quadrat. The mean H' for TC2 was 2.20, while the mean H' for TC1, TC3, and ST were 2.17. The mean J for TC1 was 0.83, slightly higher than TC2 (0.80), followed by TC3 and ST (0.77). This can be attributed to the relatively uneven distribution of taxa across the sampling zones.
- 6.5.54 In the present survey, no clear trend of mean species number, mean density, *H*' and *J* observed among the tidal level.
- 6.5.55 **Figures 3.14-3.17 of Appendix I** show the temporal changes of mean species number, mean density, *H*' and *J* at every tidal level and in every sampling zone along the sampling months. In general, all the biological parameters fluctuated seasonally throughout the monitoring period. Lower mean species number and density were recorded in dry season (December) but the mean *H*' and *J* fluctuated within a limited range.
- 6.5.56 From June to December 2017, there were steady decreasing trends of mean species number and density in TC2, TC3 and ST regardless of tidal levels. It might be an unfavorable change reflecting environmental stress. The heat stress and serial cyclone hit were believed to be the causes during the wet season of 2017. From March 2018 to December 2024 (present survey), generally increases of mean species number and density were observed in all sampling zones. It indicated the recovery of intertidal community.

Impact of the HKLR project

6.5.57 It was the 51st survey of the EM&A programme during the construction period. Based on the results, impacts of the HKLR project were not detected on intertidal soft shore community. Abnormal phenomena (e.g. rapid, consistent or non-seasonal decline of fauna densities and species number) were not recorded.



6.6 Reference

- 6.6.1 AFCD, 2018. Potamidid Snails in Hong Kong Mangrove. Agriculture, Fisheries and Conservation Department Newsletter Hong Kong Biodiversity Issue #25, 2-11
- 6.6.2 Chan, K.K., Caley, K.J., 2003. Sandy Shores, Hong Kong Field Guides 4. The Department of Ecology & Biodiversity, The University of Hong Kong. pp 117.
- 6.6.3 Dai, A.Y., Yang, S.L., 1991. Crabs of the China Seas. China Ocean Press. Beijing.
- 6.6.4 Dong, Y.M., 1991. Fauna of ZheJiang Crustacea. Zhejiang Science and Technology Publishing House. ZheJiang.
- 6.6.5 EPD, 1997. Technical Memorandum on Environmental Impact Assessment Process (1st edition). Environmental Protection Department, HKSAR Government.
- 6.6.6 Fauchald, K., 1977. The polychaete worms. Definitions and keys to the orders, families and genera. Natural History Museum of Los Angeles County, Science Series 28. Los Angeles, U.S.A..
- 6.6.7 Fong, C.W., 1998. Distribution of Hong Kong seagrasses. In: Porcupine! No. 18. The School of Biological Sciences, The University of Hong Kong, in collaboration with Kadoorie Farm & Botanic Garden Fauna Conservation Department, p10-12.
- 6.6.8 Li, H.Y., 2008. The Conservation of Horseshoe Crabs in Hong Kong. MPhil Thesis, City University of Hong Kong, pp 277.
- 6.6.9 Longstaff, B.J., Dennison, W.C., 1999. Seagrass survival during pulsed turbidity events: the effects of light deprivation on the seagrasses Halodule pinifolia and *Halophila ovalis*. Aquatic Botany 65 (1-4), 105-121.
- 6.6.10 Longstaff, B.J., Loneragan, N.R., O'Donohue, M.J., Dennison, W.C., 1999. Effects of light deprivation on the survival and recovery of the seagrass *Halophila ovalis* (R. Br.) Hook. Journal of Experimental Marine Biology and Ecology 234 (1), 1-27.
- 6.6.11 Nakaoka, M., Aioi, K., 1999. Growth of seagrass *Halophila ovalis* at dugong trails compared to existing within-patch variation in a Thailand intertidal flat. Marine Ecology Progress Series 184, 97-103.
- 6.6.12 Pielou, E.C., 1966. Shannon's formula as a measure of species diversity: its use and misuse. American Naturalist 100, 463-465.
- 6.6.13 Qi, Z.Y., 2004. Seashells of China. China Ocean Press. Beijing, China.
- 6.6.14 Qin, H., Chiu, H., Morton, B., 1998. Nursery beaches for Horseshoe Crabs in Hong Kong. In: Porcupine! No. 18. The School of Biological Sciences, The University of Hong Kong, in collaboration with Kadoorie Farm & Botanic Garden Fauna Conservation Department, p9-10.
- 6.6.15 Shannon, C.E., Weaver, W., 1963. The Mathematical Theory of Communication. Urbana: University of Illinois Press, USA.
- 6.6.16 Shin, P.K.S., Li, H.Y., Cheung, S.G., 2009. Horseshoe Crabs in Hong Kong: Current Population Status and Human Exploitation. Biology and Conservation of Horseshoe Crabs (part 2), 347-360.
- 6.6.17 Supanwanid, C., 1996. Recovery of the seagrass *Halophila ovalis* after grazing by dugong. In: Kuo, J., Philips, R.C., Walker, D.I., Kirkman, H. (eds), Seagrass biology: Proc Int workshop, Rottenest Island, Western Australia. Faculty of Science, The University of Western Australia, Nedlands, 315-318.
- 6.6.18 Vermaat, J.E., Agawin, N.S.R., Duarte, C.M., Fortes, M.D., Marba. N., Uri, J.S., 1995. Meadow maintenance, growth and productivity of a mixed Philippine seagrass bed. Marine Ecology Progress Series 124, 215-225.





6.6.19 Yang, D.J, Sun, R.P., 1988. Polychaetous annelids commonly seen from the Chinese waters (Chinese version). China Agriculture Press, China

7 Environmental Site Inspection and Audit

7.1 Site Inspection

- 7.1.1 Site Inspections were carried out on a weekly basis to monitor the implementation of proper environmental pollution control and mitigation measures for the Project. During the reporting month, four site inspections were carried out on 5, 12, 19 and 28 March 2025.
- 7.1.2 A summary of observations found during the site inspections and the follow up actions taken by the Contractor/ recommendation are described in **Table 7.1**.

Date of Audit	Observations	Actions Taken by Contractor / Recommendation	Date of Observations Closed
5 March 2025	No particular environmental issue was recorded during the site inspection.	N.A.	N.A.
12 March 2025	No particular environmental issue was recorded during the site inspection.	N.A.	N.A.
19 March 2025	No particular environmental issue was recorded during the site inspection.	N.A.	N.A.
28 March 2025	No particular environmental issue was recorded during the site inspection.	N.A.	N.A.

7.2 Advice on the Solid and Liquid Waste Management Status

- 7.2.1 The Contractor registered as a chemical waste producer for the Contract. Sufficient numbers of receptacles were available for general refuse collection and sorting.
- 7.2.2 Monthly summary of waste flow table is detailed in **Appendix J**.
- 7.2.3 The Contractor was reminded that chemical waste containers should be properly treated and stored temporarily in designated chemical waste storage area on site in accordance with the Code of Practice on the Packaging, Labelling and Storage of Chemical Wastes.

7.3 Environmental Licenses and Permits

7.3.1 The valid environmental licenses and permits during the reporting month are summarized in **Appendix L**.



7.4 Implementation Status of Environmental Mitigation Measures

- 7.4.1 A summary of the Implementation Schedule of Environmental Mitigation Measures (EMIS) is presented in **Appendix M**. Most of the necessary mitigation measures were implemented properly.
- 7.4.2 Regular marine travel route for marine vessels were implemented properly in accordance to the submitted plan and relevant records were kept properly.
- 7.4.3 Dolphin Watching Plan was implemented during the reporting month. No dolphins inside the silt curtain were observed. The relevant records were kept properly.

7.5 Summary of Exceedances of the Environmental Quality Performance Limit

- 7.5.1 For air quality, no Action and Limit Level exceedances of 1-hr TSP and 24-hr TSP were recorded at station AMS5 and AMS6 during the reporting month.
- 7.5.2 For construction noise, no Action and Limit Level exceedances were recorded at station NMS5 during the reporting month.
- 7.5.3 For marine water quality monitoring, no Action Level and Limit Level exceedances of dissolved oxygen level, turbidity level and suspended solid level were recorded during the reporting month.
- 7.6 Summary of Complaints, Notification of Summons and Successful Prosecution
- 7.6.1 There was no complaint received in relation to the environmental impacts during this reporting month.
- 7.6.2 The details of cumulative statistics of Environmental Complaints are provided in **Appendix K**.
- 7.6.3 No notification of summons and prosecution was received during the reporting period. Statistics on notifications of summons and successful prosecutions are summarized in **Appendix N**.





8 Future Key Issues

8.1 Construction Programme for the Coming Months

8.1.1 As informed by the Contractor, the major construction activities for April 2025 are summarized in **Table 8.1**.

Table 8.1	Construction	Activities	for	April	2025
-----------	--------------	-------------------	-----	-------	------

Site Area	Description of Activities
Portion X	Removal of Temporary Toe Loading Platform

8.2 Environmental Monitoring Schedule for the Coming Month

8.2.1 The tentative schedule for environmental monitoring for April 2025 is provided in **Appendix D**.





9 Conclusions

9.1 Conclusions

9.1.1 The construction phase and EM&A programme of the Contract commenced on 17 October 2012. This is the 150th Monthly EM&A report for the Contract which summarizes the monitoring results and audit findings of the EM&A programme during the reporting period from 1 to 31 March 2025.

Air Quality

9.1.2 For air quality, no Action Level and Limit Level exceedances of 1-hr TSP and 24-hr TSP were recorded at station AMS5 and AMS6 during the reporting month.

Noise

9.1.3 For construction noise, no Action and Limit Level exceedances were recorded at station NMS5 during the reporting month.

Water Quality

9.1.4 For marine water quality monitoring, no Action Level and Limit Level exceedances of dissolved oxygen level, turbidity level and suspended solid level were recorded during the reporting month.

Dolphin

- 9.1.5 During this month of dolphin monitoring, no adverse impact from the activities of this construction project on Chinese White Dolphins was noticeable from general observations.
- 9.1.6 Due to monthly variation in dolphin occurrence within the study area, it would be more appropriate to draw conclusion on whether any impacts on dolphins have been detected related to the construction activities of this project in the quarterly EM&A report, where comparison on distribution, group size and encounter rates of dolphins between the quarterly impact monitoring period (December 2024 February 2025) and the 3-month baseline monitoring period will be made.

Mudflat

9.1.7 This measurement result was generally and relatively higher than the baseline measurement at S1, S2, S3 and S4. The mudflat level is continuously increased. The March 2025 survey results indicate that impacts of the HKLR project were not detected on intertidal soft shore community. Based on the monitoring results, no detectable impact on horseshoe crab was revealed due to HKLR project. The population change was mainly determined by seasonal variation, no abnormal phenomenon of horseshoe crab individual, such as large number of dead individuals on the shore had been reported. Throughout the monitoring period, the disappearance of seagrass beds in three occasions was believed to be the cause of cyclone hits rather than impact of HKLR project. The seagrass bed was recolonized since there had been a gradual increase in size and number from December 2018 to September 2024 after the hit of the super cyclone in September 2018. The seagrass bed area decreased from March 2021 to December 2021, which was in normal fluctuation. It is observed that the seagrass Halophila ovalis covered a larger area than before. Total seagrass bed area significantly increased from March 2022 to June 2022 and slightly reduced in September 2022. Seagrass in September and December 2023 have decreased compared to previous guarter and increased in March, June, and September 2024. The third time seagrass bed disappearance was observed during quarterly monitoring in March 2025. The re-colonization of seagrass at the monitoring sites will be reported in subsequent mudflat monitoring. Based on the results, impacts of the HKLR project were not detected on intertidal soft shore community. Abnormal phenomena (e.g. rapid, consistent or non-seasonal decline of fauna densities and species number) were not recorded.





Environmental Site Inspection and Audit

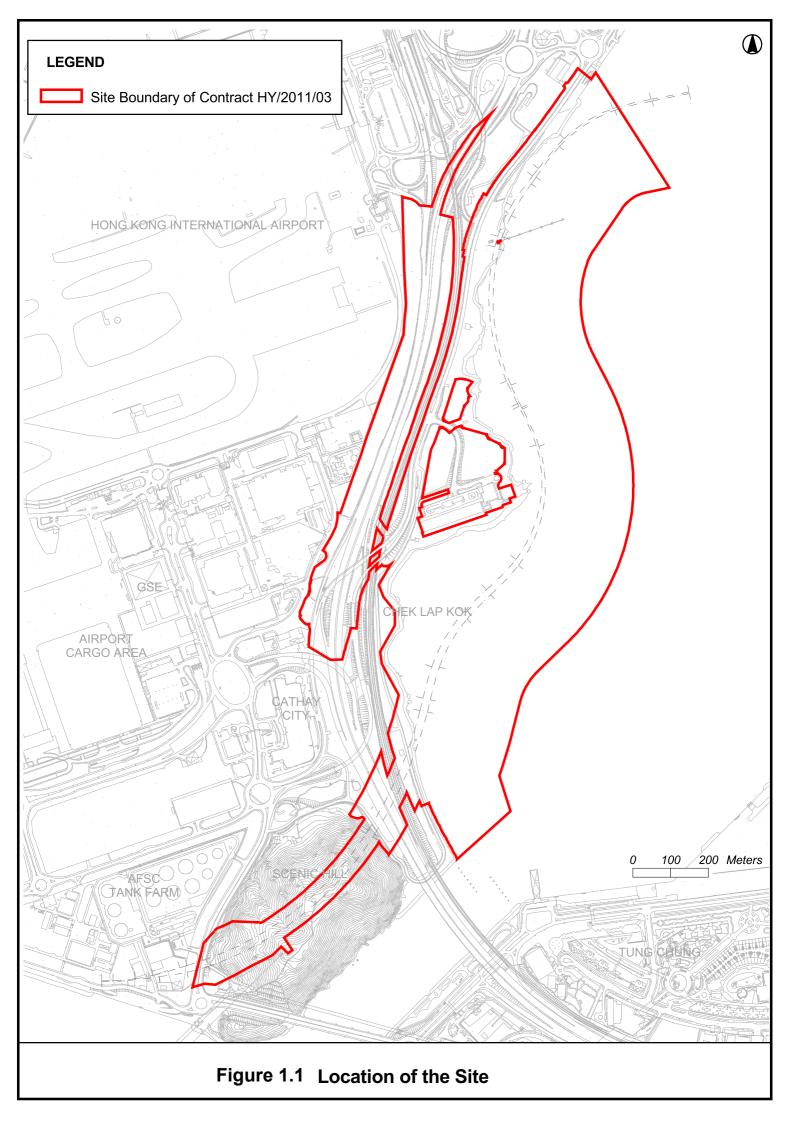
- 9.1.8 Environmental site inspections were carried out on 5, 12, 19 and 28 March 2025. Most of the necessary mitigation measures were implemented properly.
- 9.1.9 There was no complaint received in relation to the environmental impact during the reporting period.
- 9.1.10 No notification of summons and prosecution was received during the reporting period.

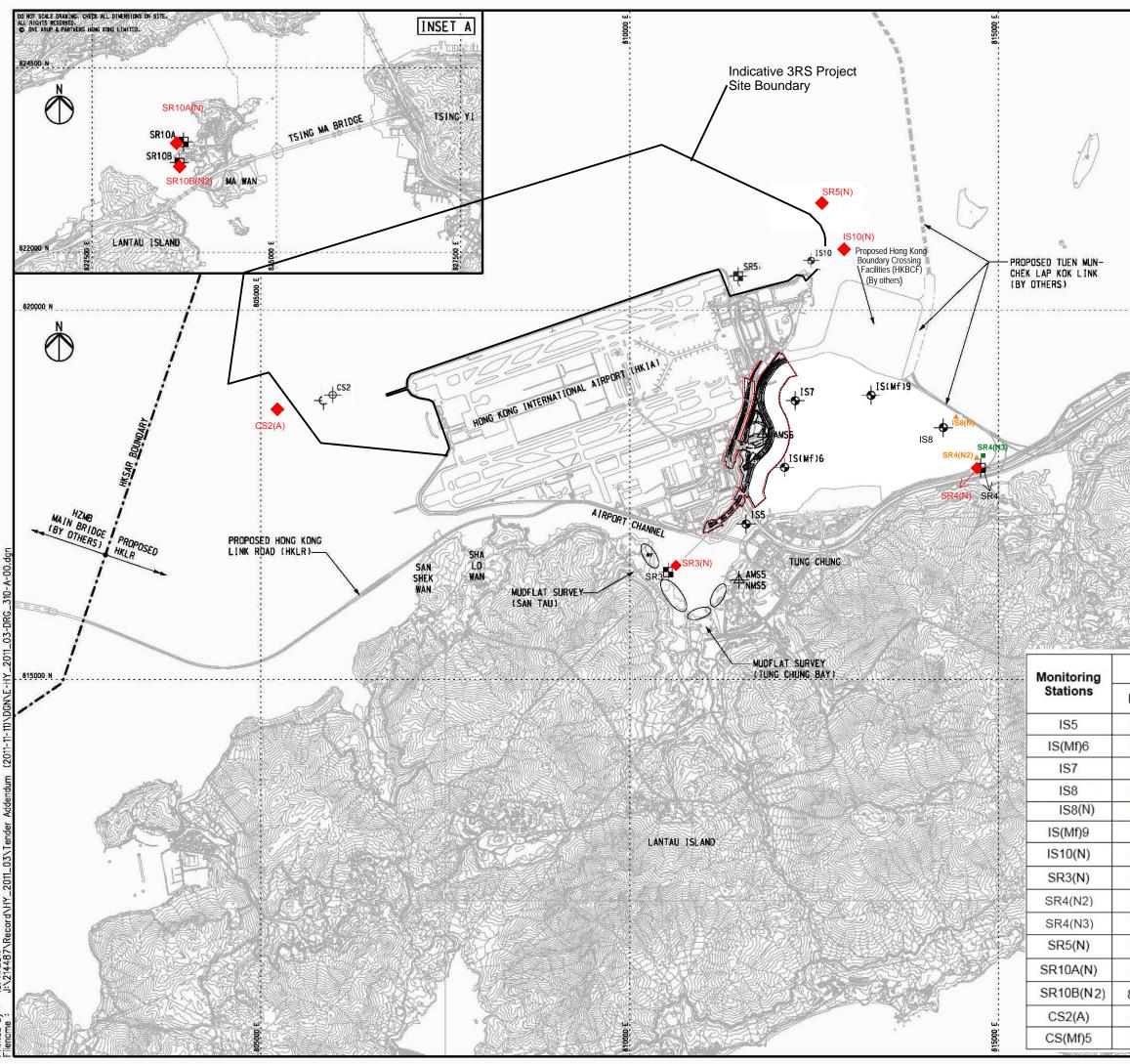




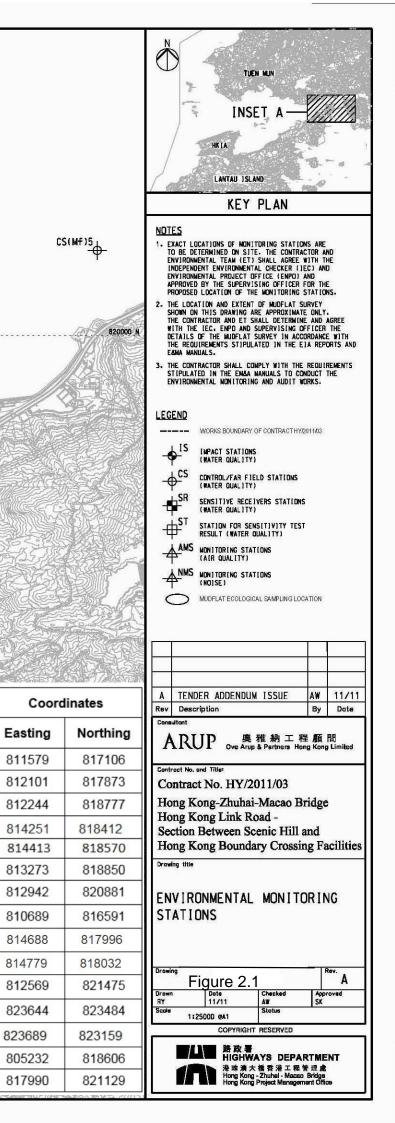
FIGURES







Printed by : 10/11/2011



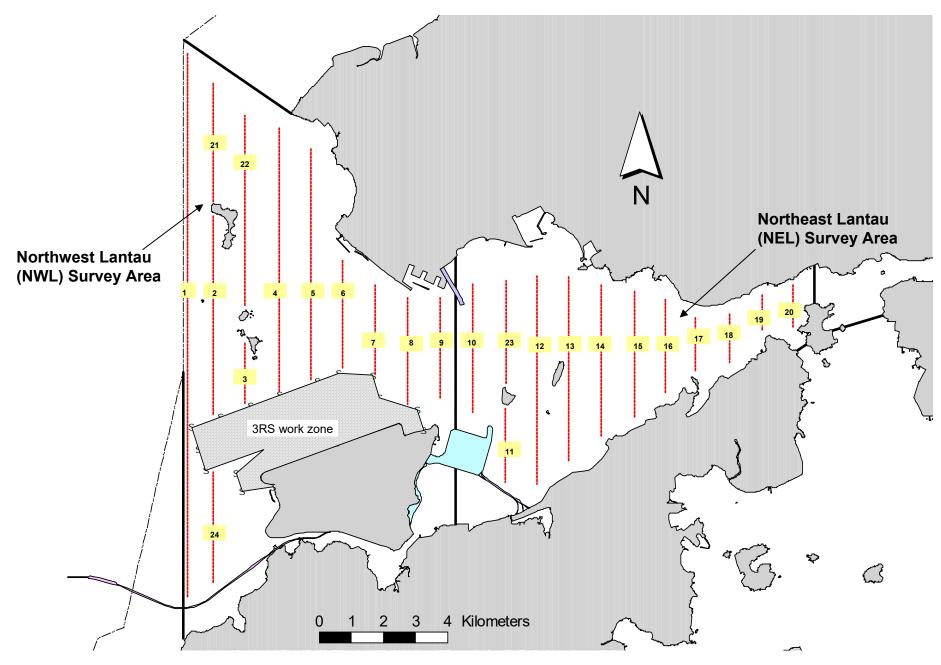
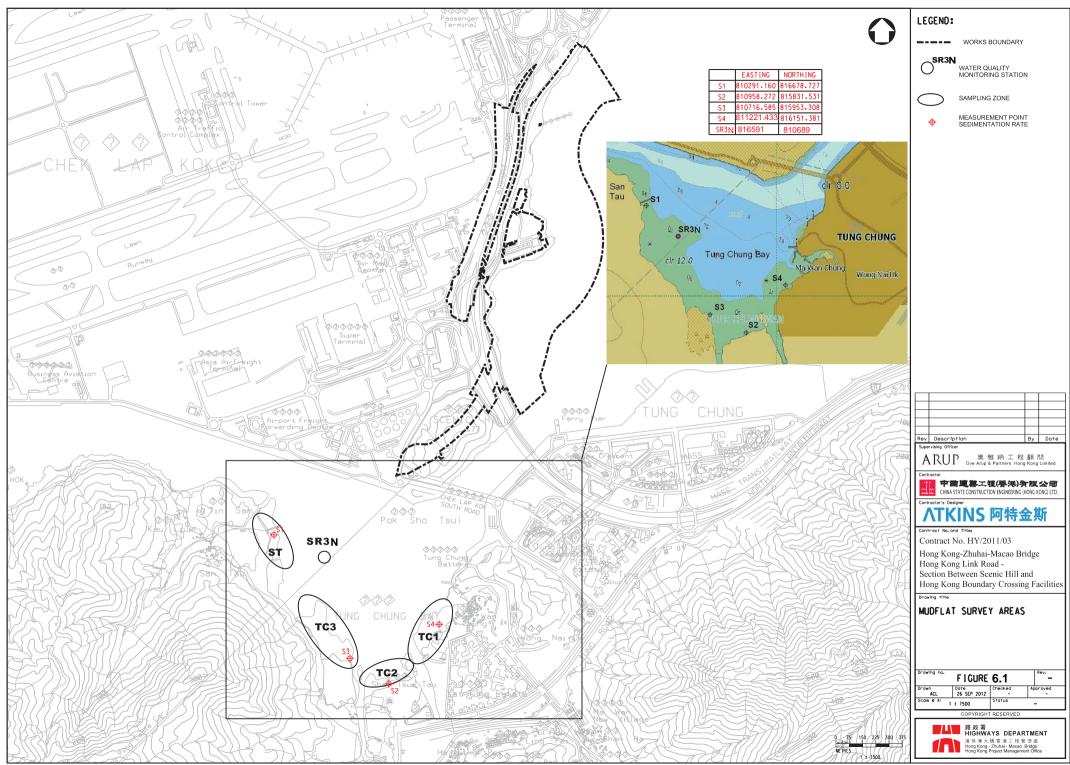


Figure 2.2. Transect Line Layout in Northwest and Northeast Lantau Survey Areas



P:/CNHKA/Environment/Est1/ENV/PROJECT/ACL_Projects/4809 - HKLR ET Role/EP & EM&A Deliverables/Mudflat Survey/Figure/SK-600445_Reg/MQKINS ALL RIGHTS RESERVED

DR2XI a

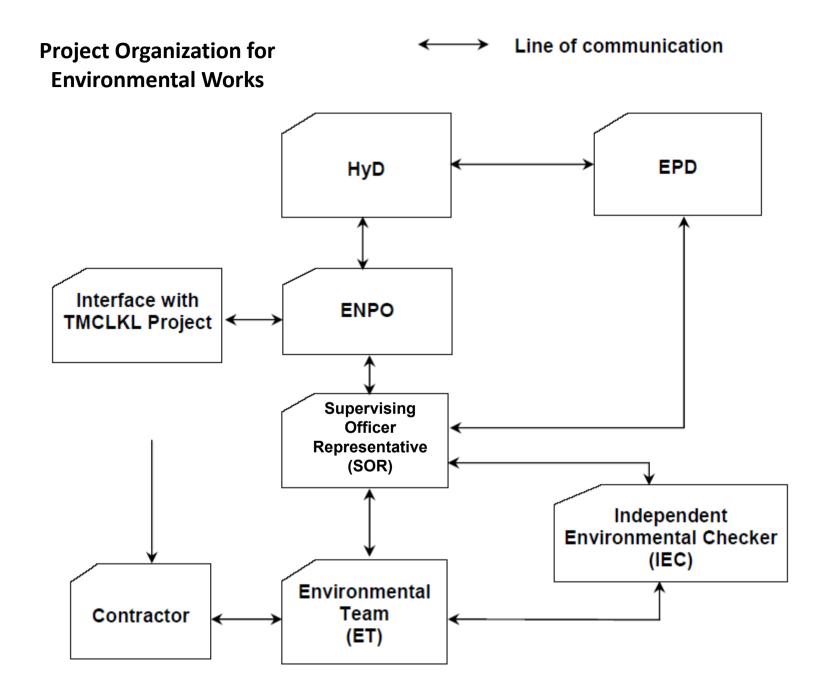


APPENDIX A

Environmental Management Structure









APPENDIX B

Construction Programme





Hong Kong-Zhuhai-Macao Bridge Hong Kong Link Road - Section Between Scenic Hill and Hong Kong Boundary Crossing Facilities

Construction Programme Mar - Jun 2025

Departmen		Mar-25		Apr-25		May-25			Jun-25								
Description		W1	W2	W3	W4	W1	W2	W3	W4	W1	W2	W3	W4	W1	W2	W3	W4
Reinstatement Works																	



APPENDIX C

Calibration Certificates





Certificate No.	411654	· · · · · · · · · · · · · · · · · · ·	Page	1 of 3 Pages
Customer :	Enovative Environmental Servic	e Limited		
Address :	Room 23, 6/F, Block C, Goldfiel	d Industrial Centre,	1 Siu Wo Road, S	hatin, N.T.
Order No. :	Q44338		Date of receipt	: 8-Nov-24
Item Tested				
Description :	Sound Level Meter			
Manufacturer :	RION		I.D.	: N15-RION-008
Model :	NL-52		Serial No.	: 01143485
Test Conditi	ons			
Date of Test :	18-Nov-24		Supply Voltage	:
Ambient Temp	erature : (23 ± 3)°C		Relative Humid	ity: (50 ± 25) %
Test Specifi	cations	ан салана са На салана сал		
Calibration cheo	ck.			
The UUT has a	n indication that it conforms to IE	C 61672-1:2013 Cla	ass 1	
Ref. Document/	Procedure: Z01, IEC 61672-1:20)13.		
Test Results	3			
The results are	shown in the attached page(s).			
Main Test equip	oment used:			
Equipment No.	Description	Cert. No.		Traceable to
S240	Sound Level Calibrator	405380		NIM-PRC & SCL-HKSAR
S017	Multi-Function Generator	C211339		SCL-HKSAR
will not include allo overloading, mis-ha	n this Calibration Certificate only relate to wance for the equipment long term drift, andling, or the capability of any other lab hage resulting from the use of the equipm	variations with environm oratory to repeat the mea	ental changes, vibratio	on and shock during transportation,
	t used for calibration are traceable to Inte ply to the above Unit-Under-Test only	ernational System of Unit	ts (SI), or by reference	e to a natural constant.
				\square
Calibrate	. SA	A	around by	(LA
Calibrated by	Elva Chong	Ар	proved by :	Kin Wong
This Certificate is issued Hong Kong Calibration L	by:	Date	e: 18-Nov-24	-

Unit 8B, 24/F., Well Fung Industrial Centre, No. 58-76, Ta Chuen Ping Street, Kwai Chung, NT, Hong Kong. Tel: 2425 8801 Fax: 2425 8646

The copyright of this certificate is owned by Hong Kong Calibration Ltd.. It may not be reproduced except in full.



Certificate No. 411654

Page 2 of 3 Pages

Results :

Acoustical signal test

1. Indication at the Calibration Check Frequency (1kHz)

UUT	Setting	Applied Value (dB)	UUT Reading (dB)
Weight.	Response		After Adjust.*
А	F	94.0	93.8
	S		93.8
С	F		93.8
Z			93.8

*Adjustment using the customer's sound calibrator was performed immediately before test.

Tolerance : $\pm 1.0 \text{ dB}$ Uncertainty : $\pm 0.1 \text{ dB}$

2. Self-generated noise (Microphone Installed, most sensitive range): 16.6 dBA (Mfr's Spec. ≤ 17 dBA)

Electrical signal tests

3. Frequency weightings (A,F)

Freq	uency	Attenuation (dB)	IEC 61672-1 Class 1 Spec.
31.5	Hz	-39.5	- 39.4 dB, ± 1.5 dB
63	Hz	-26.1	- 26.2 dB, ± 1.0 dB
125	Hz	-16.1	- 16.1 dB, ± 1.0 dB
250	Hz	-8.6	- 8.6 dB, ± 1.0 dB
500	Hz	-3.2	- $3.2 \text{ dB}, \pm 1.0 \text{ dB}$
1	kHz	0.0 (Ref)	$0 dB, \pm 0.7 dB$
2	kHz	+1.2	$+$ 1.2 dB, \pm 1.0 dB
4	kHz	+1.3	$+ 1.0 \text{ dB}, \pm 1.0 \text{ dB}$
8	kHz	-1.0	- 1.1 dB, + 1.5 dB ~ -2.5 dB
16	kHz	-2.5	- 6.6 dB, + 2.5 dB ~ - 16.0 dB

Uncertainty : $\pm 0.1 \text{ dB}$



Certificate No. 411654

Page 3 of 3 Pages

4. Frequency & Time weightings

4.1 Frequency Weighting (1kHz)

UUTS	Setting			
Time Weight.	Freq. Weight.	Anticipated Value	UUT	IEC 61672-1
		(dB)	Reading (dB)	Class 1 Spec.
F	Α	94.0	94.0 (Ref.)	
	С		94.0	± 0.2 dB
	Z		94.0	

Uncertainty : $\pm 0.1 \text{ dB}$

4.2 Time Weighting (1kHz)

UUTS	Setting			
Time Weight.	Freq. Weight.	Anticipated Value	UUT	IEC 61672-1
		(dB)	Reading (dB)	Class 1 Spec.
F	А	94.0	94.0 (Ref.)	
S			94.0	± 0.1 dB
eq			94.0	

Uncertainty : $\pm 0.1 \text{ dB}$

5. Level Linearity on the Reference Level Range (8 kHz, A, F)

Anticipated	UUT Reading	IEC 61672-1
Value (dB)	(dB)	Class 1 Spec.
124.0	123.9	$\pm 0.8 \text{ dB}$
114.0	113.9	
104.0	104.0	
94.0	94.0 (Ref.)	_
84.0	84.0	
74.0	74.0	
64.0	64.0	
54.0	54.0	
44.0	44.1	

Uncertainty : $\pm 0.1 \text{ dB}$

6. Level Linearity including the level range control (1 kHz, A, F)

N.A. (UUT is single range)

Remarks : 1. UUT : Unit-Under-Test

- 2. The uncertainty claimed is for a confidence probability of not less than 95%.
- 3. Atmospheric Pressure: 1 007 hPa.
- 4. Microphone model: UC-59, S/N: 04030.
- 5. Preamplifier model: NH-25, S/N: 21113.

----- END -----



Certificate No. 411655	Page 1 of 4 Pages
Customer : Enovative Environmental Service Limited	
Address : Room 23, 6/F, Block C, Goldfield Industrial Centre,	1 Siu Wo Road, Shatin, N.T.
Order No.: Q44338	Date of receipt : 8-Nov-24
Item Tested	
Description : Sound Level Meter	
Manufacturer : RION	I.D. :
Model : NL-52	Serial No. : 00175560
Test Conditions	
Date of Test: 18-Nov-24	Supply Voltage :
Ambient Temperature : $(23 \pm 3)^{\circ}C$	Relative Humidity : (50 ± 25) %
Test Specifications	
Calibration check.	
The UUT has an indication that it conforms to IEC 61672-1:2013/200	02 Class 1
Ref. Document/Procedure: Z01, IEC 61672-1:2013, IEC 61260-1:20	
Test Results The results are shown in the attached page(s).	
Main Test equipment used:	
Equipment No. Description Cert. No.	Traceable to
S240 Sound Level Calibrator 405380	NIM-PRC & SCL-HKSAR
S017 Multi-Function Generator C211339	SCL-HKSAR
The values given in this Calibration Certificate only relate to the values measured at will not include allowance for the equipment long term drift, variations with environme overloading, mis-handling, or the capability of any other laboratory to repeat the mea for any loss or damage resulting from the use of the equipment.	ental changes, vibration and shock during transportation,
The test equipment used for calibration are traceable to International System of Units The test results apply to the above Unit-Under-Test only	s (SI), or by reference to a natural constant.
Calibrated by : App Elva Chong Date: This Certificate is issued by: Date: Hong Kong Calibration Ltd. Unit 8B, 24/F., Well Fung Industrial Centre, No. 58-76, Ta Chuen Ping Street, Kwai Chung, NT, Hong Kong.	Kin Wong

The copyright of this certificate is owned by Hong Kong Calibration Ltd.. It may not be reproduced except in full.



Certificate No. 411655

Page 2 of 4 Pages

Results :

Acoustical signal test

1. Indication at the Calibration Check Frequency (1kHz)

UUT Setting		Applied Value (dB)	UUT Reading (dB)
Weight.	Response		After Adjust.*
A	F	94.0	94.0
1997 - 1997 - 1997 - 1997 - 1997 - 1997 - 1997 - 1997 - 1997 - 1997 - 1997 - 1997 - 1997 - 1997 - 1997 - 1997 -	S		94.0
С	F		94.0
Z			94.0

*Adjustment using the customer's sound calibrator was performed immediately before test.

Tolerance : \pm 1.0 dB Uncertainty : \pm 0.1 dB

2. Self-generated noise (Microphone Installed, most sensitive range): 23.1 dBA (Mfr's Spec. ≤ 17 dBA)

Electrical signal tests

3. Frequency weightings (A,F)

Freq	uency	Attenuation (dB)	IEC 61672-1 Class 1 Spec.
31.5	Hz	-39.5	- 39.4 dB, ± 1.5 dB
63	Hz	-26.2	$-26.2 \text{ dB}, \pm 1.0 \text{ dB}$
125.	Hz	-16.2	- 16.1 dB, ± 1.0 dB
250	Hz	-8.7	- $8.6 \text{ dB}, \pm 1.0 \text{ dB}$
500	Hz	-3.2	- $3.2 \text{ dB}, \pm 1.0 \text{ dB}$
1	kHz	0.0 (Ref)	$0 dB, \pm 0.7 dB$
2	kHz	+1.2	$+$ 1.2 dB, \pm 1.0 dB
4	kHz	+1.3	$+ 1.0 \text{ dB}, \pm 1.0 \text{ dB}$
8	kHz	-1.0	- 1.1 dB, + 1.5 dB ~ -2.5 dB
16	kHz	-2.5	- 6.6 dB, + 2.5 dB ~ - 16.0 dB

Uncertainty : $\pm 0.1 \text{ dB}$



Certificate No. 411655

Page 3 of 4 Pages

4. Frequency & Time weightings

4.1 Frequency Weighting (1kHz)

UUT Setting				
Time Weight.	Freq. Weight.	Anticipated Value	UUT	IEC 61672-1
		(dB)	Reading (dB)	Class 1 Spec.
F	A	94.0	94.0 (Ref.)	
	C		94.0	± 0.2 dB
	Z		94.0	2

Uncertainty : $\pm 0.1 \text{ dB}$

4.2 Time Weighting (1kHz)

UUT Setting				
Time Weight.	Freq. Weight.	Anticipated Value	UUT	IEC 61672-1
		(dB)	Reading (dB)	Class 1 Spec.
F	А	94.0	94.0 (Ref.)	
S			94.0	± 0.1 dB
eq			94.0	

Uncertainty : $\pm 0.1 \text{ dB}$

5. Level Linearity on the Reference Level Range (8 kHz, A, F)

Anticipated	UUT Reading	IEC 61672-1
Value (dB)	(dB)	Class 1 Spec.
124.0	123.9	± 0.8 dB
114.0	114.0	
104.0	104.0	
94.0	94.0 (Ref.)	
84.0	84.0	
74.0	74.0	
64.0	64.0	
54.0	54.0	
44.0	44.1	

Uncertainty : $\pm 0.1 \text{ dB}$

6. Level Linearity including the level range control (1 kHz, A, F) N.A. (UUT is single range)



Certificate No. 411655

Page 4 of 4 Pages

7. Filter Characteristics

7.1	1/1 -	Octave	Filter

Frequency	Attenuation (dB)	Tolerance (dB) (Ref.: IEC 61260-1 Class 1 Spec.)
125 Hz	-76.7	< - 60
250 Hz	-71.4	< - 40.5
500 Hz	-39.9	< - 16.6
707 Hz	-3.3	$+0.4 \sim -5.3$
1 kHz (Ref)		
1.414 kHz	-3.3	$+0.4 \sim -5.3$
2 kHz	-40.9	< - 16.6
4 kHz	-85.7	< - 40.5
8 kHz	-86.3	<- 60

Uncertainty : $\pm 0.25 \text{ dB}$

7.2 1/3 – Octave Filter

Frequency	Attenuation (dB)	Tolerance (dB) (Ref.: IEC 61260-1 Class 1 Spec.)
326 Hz	-65.3	< - 60
530 Hz	-47.3	<- 40.5
772 Hz	-22.5	< - 16.6
891 Hz	-3.6	$+0.4 \sim -5.3$
1 kHz (Ref)		
1.122 kHz	-3.8	$+0.4 \sim -5.3$
1.296 kHz	-22.8	< - 16.6
1.887 kHz	-47.7	< - 40.5
3.070 kHz	-92.6	<- 60

Uncertainty : $\pm 0.25 \text{ dB}$

Remarks : 1. UUT : Unit-Under-Test

- 2. The uncertainty claimed is for a confidence probability of not less than 95%.
- 3. Atmospheric Pressure: 1 007 hPa.
- 4. Microphone model: UC-59, S/N: 10989.
- 5. Preamplifier model: NH-25, S/N: 65662.

----- END ------



Certificate No.	411656		Page	e 1 of 2 Pages
Customer :	Enovative Environmental Ser	rvice Limited		
Address :	Room 23, 6/F, Block C, Gold	field Industrial Cent	tre, 1 Siu Wo Road,	Shatin, N.T.
Order No. :	Q44338		Date of receip	ot : 8-Nov-24
Item Tested				
Description	Sound Calibrator			
Manufacturer			I.D.	: -
Model :	NC-74		Serial No.	: 34857296
Test Condit	ions	2 8 1 1 1 1 1 1 1 1 1 1 1 1 1 1 1 1 1 1		
Date of Test :	18-Nov-24		Supply Voltag	ae :
Ambient Temp	erature: (23 ± 3)°C			idity : (50 ± 25) %
Test Specifi	cations			
Calibration che	ck.			
	n indication that it conforms to	IEC 60942.2003 C	lass 1	
	/Procedure : F21, Z02, IEC 60			
Test Result	5	7		
	within the IEC 60942 Class 1			
The results are	shown in the attached page(s	5).		
Main Test equip	oment used.			
Equipment No.		Cert. No.		Traceable to
S014	Spectrum Analyzer	405219		NIM-PRC & SCL-HKSAR
S240	Sound Level Calibrator	405380		NIM-PRC & SCL-HKSAR
S041	Universal Counter	402289		SCL-HKSAR
S206	Sound Level Meter	405379		SCL-HKSAR
The values given in will not include allo	this Calibration Certificate only relative	e to the values measure rift variations with enviro	d at the time of the test	and any uncertainties quoted ation and shock during transportation,
overloading, mis-ha	andling, or the capability of any other	laboratory to repeat the	measurement. Hong Ke	ong Calibration Ltd. shall not be liable
for any loss or dam	age resulting from the use of the equ	lipment.		
	t used for calibration are traceable to		Units (SI), or by referen	ce to a natural constant.
The test results ap	ply to the above Unit-Under-Test only	1		
	111			
Calibrated by	·		Approved by	C/L
Calibrated by	Elva Chong		Approved by :	Kin Wong
This Certificate is issued	ů,	Г	Date: 18-Nov-24	i in trong
Hong Kong Calibration Lt	d.			
Unit 8B, 24/F., Well Fung Tel: 2425 8801 Fax: 242	Industrial Centre, No. 58-76, Ta Chuen Ping Stre 25 8646	eet, Kwai Chung, NT, Hong Kong.	•	· · · · · ·



Certificate No. 411656

Page 2 of 2 Pages

Results :

1. Generated Sound Pressure Level

UUT Nominal Value (dB)	Measured Value (dB)	IEC 60942 Class 1 Spec.
94.0	94.0	± 0.4 dB

Uncertainty : $\pm 0.2 \text{ dB}$

 Short-term Level Fluctuation : 0.0 dB IEC 60942 Class 1 Spec. : ± 0.1 dB Uncertainty : ± 0.05 dB

3. Frequency

UUT Nominal Value (kHz)	Measured Value (kHz)	IEC 60942 Class 1 Spec.
1	1.002	± 1 %

Uncertainty : \pm 3.6 x 10 ⁻⁶

4. Total Distortion + Noise : < 1.4 % IEC 60942 Class 1 Spec. : < 3.0 % Uncertainty : ± 2.3 % of reading

Remark : 1. UUT : Unit-Under-Test

- 2. The uncertainty claimed is for a confidence probability of not less than 95%.
- 3. Atmospheric Pressure : 1 007 hPa.

ENVIROTECH SERVICES CO.

<u>High-Volume TSP Sampler</u> <u>5-Point Calibration Record</u>

Location Calibrated by Date	: :	AMS5(Ma Wan Chung Village) P.F.Yeung 04/02/2025
<u>Sampler</u> Model Serial Number	:	TE-5170 S/N3640

Calibration Orifice and Standa	rd Calibratio	on Relationship
Serial Number	:	2454
Next Calibration Date	:	02 December 2025
Slope (m)	:	2.08315
Intercept (b)	:	-0.04938
Correlation Coefficient(r)	:	0.99985
<u>Standard Condition</u> Pstd (hpa) Tstd (K)	:	1013 298.18
Calibration Condition Pa (hpa)	:	1022
Ta(K)	:	289

Resistance Plate dH [green liquid		dH [green liquid]	Z	X=Qstd	IC	Y
		(inch water)		(cubic meter/min)		
1	18 holes	11.4	3.444	1.677	54	55.08
2	13 holes	9.2	3.094	1.509	49	49.98
3	10 holes	6.5	2.601	1.272	43	43.86
4	7 holes	4.2	2.091	1.027	35	35.70
5	5 holes	2.6	1.645	0.813	28	28.56

Notes:Z=SQRT{dH(Pa/Pstd)(Tstd/Ta)}, X=Z/m-b, Y(Corrected Flow)=IC*{SQRT(Pa/Pstd)(Tstd/Ta)}

Sampler Calibration Relationship

Slope(m):30.496 Intercept(b):4.223

Correlation Coefficient(r): 0.9988

Checked by: Magnum Fan

Date: 06/02/2025

TSP High Volume Sampler Calibration

SITE	8
Location: AMS6 Dragon Air Building	Date: February 24, 2025
Sampler: TE-5170	Tech: Sam Wong

			CONDITIONS		
Barometric Pressure	(in Hg):	40.35	Corrected Pressure	(mm Hg):	1025
Temperature	(deg F):	66	Temperature	(deg K):	292
Average Press.	(in Hg):	40.35	Corrected Average	(mm Hg):	1025
Average Temp.	(deg F):	66	Average Temp.	(deg K):	292

CALIBRATION	ORIFICE	
Make: Tisch Environmental, Inc	Slope:	2.12695
Model: TE-5025A	Intercept:	-0.05604
Serial # 4285	Date Certified:	August 19, 2025

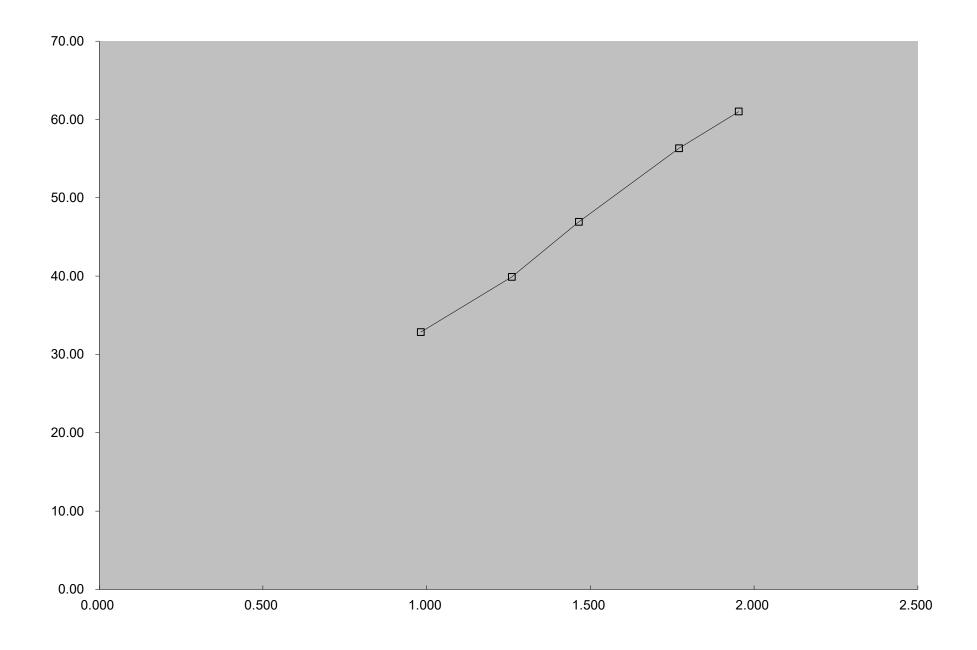
CALIBRATION						
Plate or	H2O	Qstd	I	IC	LINEAR	
Test #	(in)	(m3/min)	(chart)	(corrected)	REGRESSION	
1	12.20	1.953	52.0	61.01	Slope: 29	.6488
2	10.00	1.771	48.0	56.32	Intercept: 3.3	3412
3	6.80	1.465	40.0	46.93	Corr. Coeff: 0.9	9979
4	5.00	1.260	34.0	39.89		
5	3.00	0.982	28.0	32.85		
					<pre># of Observations:</pre>	5

CALCULATIONS

```
Qstd = 1/m[Sqrt(H2O(Pa/Pstd)(Tstd/Ta))-b]
IC = I[Sqrt(Pa/Pstd)(Tstd/Ta)]
```

Qstd = standard flow ratem = sampler slopeIC = corrected chart responseb = sampler interceptm = calibrator slopeI = chart responseb = calibrator interceptTav = daily average temperatureTa = actual temperature (deg K)Pav = daily average pressurePa = actual pressure (mm Hg)Tstd = 298 deg KTstd = 760 mm HgFactor for multiple file

For subsequent calculation of sampler flow: 1/m((I)[Sqrt(298/Tav)(Pav/760)]-b)



		C e n t	al	7			DI	ALIBRATION JE DATE: nber 2, 2025
	Ce	rtifi	cate				ntion	
			Calibration	Certificatio	on Informat	ion		
Cal. Date:	December	2, 2024	Rootsi	meter S/N:	438320	Та:	293	°К
Operator:	Jim Tisch					Pa:	757.4	mm Hg
Calibration	Model #:	TE-5025A	Calib	orator S/N:	2454			
Cumpration								
		Vol. Init	Vol. Final	ΔVol.	∆Time	ΔΡ	ΔН	
	Run	(m3)	(m3)	(m3)	(min)	(mm Hg)	(in H2O)	
	1	1	2	1	1.4200	3.2	2.00	
	2	3	4	1	1.0170	6.4	4.00	
	3	5	6	1	0.9090	7.9 8.8	5.00 5.50	
	4	7	8 10	1	0.8700	8.8	8.00	
		9	10		0.7140	12.0	0.00	
			E	Data Tabula	tion			
	Vstd	Qstd	$\sqrt{\Delta H \left(\frac{Pa}{Pstd}\right)}$)(<u>Tstd</u>)		Qa	$\sqrt{\Delta H(Ta/Pa)}$	
	(m3)	(x-axis)	(y-ax	•	Va	(x-axis)	(y-axis)	
	1.0093	0.7108	1.423		0.9958	0.7013	0.8796	
	1.0051	0.9883	2.013	36	0.9916	0.9750	1.2439	
	1.0031	1.1035	2.252		0.9896	1.0886	1.3907	
	1.0018	1.1515	2.363		0.9884	1.1361	1.4586	
	0.9965	1.3956	2.847		0.9831	1.3769	1.7592 1.30443	
	OCTO	m= b=	2.083		04		-0.03050	
	QSTD	r=	0.999		QA	r=	0.99985	
	II							,
		A)/-1//D- AD		Calculatio		ΔVol((Pa-Δ)/Pa)	
		Δνοι((Pa-ΔP Vstd/ΔTime)/Pstd)(Tstd/Ta	a)		Va/ATime	-)/Fd)	
	QStu-	VStu/Amme	For subsequ	ont flow ra	te calculation			
	Qstd=	1/m ((_\	L Dr. V Tetal	-)-b)		1/m((√ΔF	I(Ta/Pa))-b)	
	L	<u>\\ V</u>		///		\\'		
7-1-1		Conditions		0		DECA	LIBRATION]
Tstd: Pstd:		<u>°K</u> mm Hg				NECA	LIBRATION	
1 3.0.	tantan in	Key			Personal Contraction of the second se		nnual recalibratio	
	or manome	ter reading (201021 (NS223 (21 0)		Regulations Part !	Concernance and Concernance an
		eter reading					, Reference Meth	
		perature (°K)			THE CASE OF CONTRACT PRESS CONTRACT	2011 CARL CALLS - 104 CALLSON CALLSON - CALLSO	ended Particulat	
b: intercept		ressure (mm	<u>пв)</u>		th	e Atmosphe	ere, 9.2.17, page	30
m: slope					L			

Tisch Environmental, Inc. 145 South Miami Avenue

Village of Cleves, OH 45002

<u>www.tisch-env.com</u> TOLL FREE: (877)263-7610 FAX: (513)467-9009

12	50	3ŀ			And the second		D	ALIBRATION UE DATE: Ist 19, 2025
hanned the second		Constant Constant					Augu	136 13, 202.
nvir		ent	aı					
	Ce	rtifa	cate .				ition	
			Calibration	Certificatio	on Informat	ion		
Cal. Date:	August 19,	2024	Rootsi	meter S/N:	438320	Ta:	296	°K
Operator:	Jim Tisch					Pa:	754.9	mm Hg
Calibration	Model #:	TE-5025A	Calib	prator S/N:	4285			
								l
		Vol. Init	Vol. Final	ΔVol.	ΔTime	ΔΡ	ΔΗ	
	Run	(m3)	(m3)	(m3)	(min)	(mm Hg)	(in H2O)	
	1	1	2	1	1.4390	3.2	2.00	
	2	3	4	1	1.0260 0.9160	6.4	4.00	
	4		8	1	0.9160	8.0 8.8	5.00 5.50	
	5	9	10	1	0.7240	12.8	8.00	
			I			1210	0.00	
	<u> </u>		C	Data Tabula	tion			
	Vstd	Qstd	$\sqrt{\Delta H \left(\frac{Pa}{Pstd}\right)}$)(Tstd) Ta)		Qa	$\sqrt{\Delta H(Ta/Pa)}$	
	(m3)	(x-axis)	(y-axi	is)	Va	(x-axis)	(y-axis)	
	0.9957	0.6920	1.414		0.9958	0.6920	0.8856	
	0.9915	0.9664	2.000		0.9915	0.9664	1.2524	
	0.9894	1.0801	2.236		0.9894	1.0801	1.4002	
	0.9883	1.1244	2.345		0.9883	1.1244 1.3578	1.4685 1.7711	
	0.9850	m=	2.320	1	0.9850		1.33186	
	QSTD	b=	-0.056		QA	b=	-0.03509	
	40.0	r=	0.999	94		r=	0.99994	
				Calculation				
	Vstd=		/Pstd)(Tstd/Ta			ΔVol((Pa-ΔF	P)/Pa)	
		Vstd/ATime	,	/		Va/ATime	,,,	
			For subsequ	ent flow rat				
		// [7	Pa / Tstd	1 1 /		//		
	Qstd=	1/m ((1/ΔH(Pstd Ta))-b)	Qa=	1/m((√∆H	(Ta/Pa))-b)	
	Standard	Conditions		<u>, , </u>			, ,	
Tstd:	298.15			Г		RECAI	IBRATION	
Pstd:	760	mm Hg		ŀ				
A 1 1 141		ley	110.03				nual recalibratio	
		er reading (in eter reading					Regulations Part 5	· · · · · · · · · · · · · · · · · · ·
		perature (°K)					Reference Meth	
							ended Particulate re, 9.2.17, page 3	
	arometric pressure (mm Hg)							

Tisch Environmental, Inc. 145 South Miami Avenue

Village of Cleves, OH 45002

www.tisch-env.com TOLL FREE: (877)263-7610 FAX: (513)467-9009



REPORT OF EQUIPMENT CALIBRATION

INSTRUMENT DESCRIPTION

It is certified that the item under calibration has been calibrated by corresponding calibrated High Volume Sampler and the filter paper is weighted by HOKLAS laboratory.

Instrument:Handheld TSP meterBrand Name:TSIModel No.:AM520Serial No.:5202345003Date of Calibration:04 October, 2024Date of Next Calibration :04 October, 2025

ISSUING ORGANISATION

Address

Enovative Environmental Service LimitedPhone:852-2242 1020Flat 23, 6/F, Block C, Goldfield Industrial CentreFax:852-3691 92401 Sui Wo RoadEmail:info@eno.com.hkShatin, N.T.Hong KongInfo@eno.com.hk

homas

Mr Wong Siu Ho, Thomas Manager

Page 1 of 2

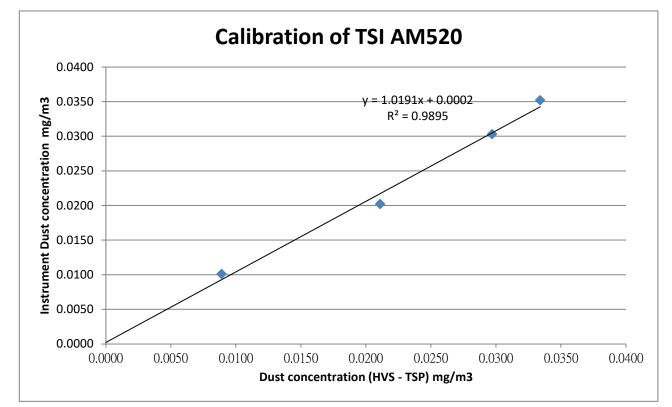


Brand Name:	TSI
Model No.:	AM520
Serial No.:	5202345003
HVS No.:	A12-TSP-102
Date of Calibration:	04 October, 2024
Date of next Calibration:	04 October, 2025

Calibration Record

HVS - TSP (mg/m3)	0.0334	0.0297	0.0089	0.0211
TSI AM520 (mg/m3)	0.0352	0.0303	0.0101	0.0202

K Factor :	1.0191
Correlation Coefficient :	0.9895



*** Filter paper being used in the calibration : 209681, 209682, 209683, 209684 Those filter papers are weighted by HOKLAS laboratory (ALS Technichem (HK) Pty Ltd.)

homas

Mr Wong Siu Ho, Thomas Manager



REPORT OF EQUIPMENT CALIBRATION

INSTRUMENT DESCRIPTION

It is certified that the item under calibration has been calibrated by corresponding calibrated High Volume Sampler and the filter paper is weighted by HOKLAS laboratory.

Instrument:Handheld TSP meterBrand Name:TSIModel No.:AM520Serial No.:5201735004Date of Calibration:04 October, 2024Date of Next Calibration :04 October, 2025

ISSUING ORGANISATION

Address

Enovative Environmental Service LimitedPhone:852-2242 1020Flat 23, 6/F, Block C, Goldfield Industrial CentreFax:852-3691 92401 Sui Wo RoadEmail:info@eno.com.hkShatin, N.T.Hong KongInfo@eno.com.hk

homas

Mr Wong Siu Ho, Thomas Manager

Page 1 of 2

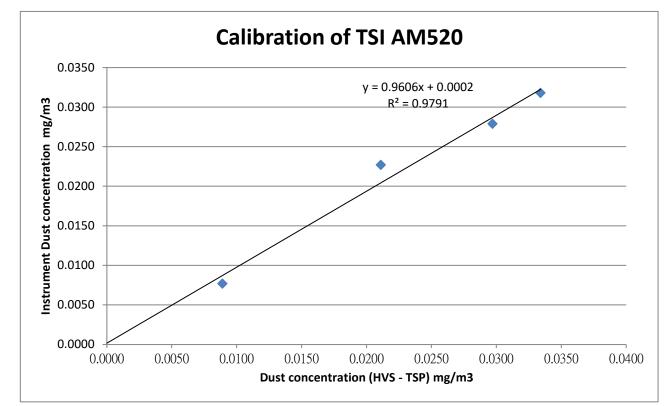


Brand Name:	TSI
Model No.:	AM520
Serial No.:	5201735004
HVS No.:	A12-TSP-102
Date of Calibration:	04 October, 2024
Date of next Calibration:	04 October, 2025

Calibration Record

HVS - TSP (mg/m3)	0.0334	0.0297	0.0089	0.0211
TSI AM520 (mg/m3)	0.0318	0.0279	0.0077	0.0227

K Factor :	0.9606
Correlation Coefficient :	0.9791



*** Filter paper being used in the calibration : 209681, 209682, 209683, 209684 Those filter papers are weighted by HOKLAS laboratory (ALS Technichem (HK) Pty Ltd.)

homas

Mr Wong Siu Ho, Thomas Manager



REPORT OF EQUIPMENT CALIBRATION

INSTRUMENT DESCRIPTION

It is certified that the item under calibration has been calibrated by corresponding calibrated High Volume Sampler and the filter paper is weighted by HOKLAS laboratory.

Instrument:Handheld TSP meterBrand Name:TSIModel No.:AM520Serial No.:5201735006Date of Calibration:04 October, 2024Date of Next Calibration :04 October, 2025

ISSUING ORGANISATION

Address

Enovative Environmental Service LimitedPhone:852-2242 1020Flat 23, 6/F, Block C, Goldfield Industrial CentreFax:852-3691 92401 Sui Wo RoadEmail:info@eno.com.hkShatin, N.T.Hong KongInfo@eno.com.hk

homas

Mr Wong Siu Ho, Thomas Manager

Page 1 of 2

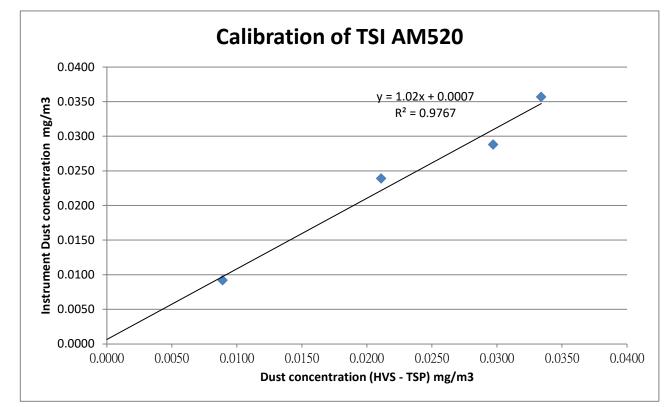


Brand Name:	TSI
Model No.:	AM520
Serial No.:	5201735006
HVS No.:	A12-TSP-102
Date of Calibration:	04 October, 2024
Date of next Calibration:	04 October, 2025

Calibration Record

HVS - TSP (mg/m3)	0.0334	0.0297	0.0089	0.0211
TSI AM520 (mg/m3)	0.0357	0.0288	0.0092	0.0239

K Factor :	1.02
Correlation Coefficient :	0.9767



*** Filter paper being used in the calibration : 209681, 209682, 209683, 209684 Those filter papers are weighted by HOKLAS laboratory (ALS Technichem (HK) Pty Ltd.)

homas

Mr Wong Siu Ho, Thomas Manager



WORK ORDER:	HK2502246		
SUB-BATCH: DATE OF ISSUE: CLIENT:	0 16-Jan-2025 AECOM ASIA COMPANY LIMITE	D	
Equipment Type: Brand Name/ Model No.: Serial No./ Equipment No.: Date of Calibration:	Multifunctional Meter [YSI]/ [6820 V2] [00H1019]/ [W.026.09] 14-January-2025	Date of Next Calibration:	14-April-2025

PARAMETERS:

Conductivity Method Ref: APHA (23rd edition), 2510B

Expected Reading (µS/cm)	Displayed Reading (µS/cm)	Tolerance (%)
146.9	145	-1.3
6667	6754	+1.3
12890	13430	+4.2
58670	58602	-0.1
	Tolerance Limit (%)	±10.0

Dissolved Oxygen

Method Ref: APHA (23rd edition), 4500O: G

Expected Reading (mg/L)	Displayed Reading (mg/L)	Tolerance (mg/L)
2.58	2.70	+0.12
5.15	5.12	-0.03
7.28	7.40	+0.12
	Tolerance Limit (mg/L)	±0.20

pH Value

Method Ref: APHA (23rd edition), 4500H: B

Expected Reading (pH unit)	Displayed Reading (pH unit)	Tolerance (pH unit)		
4.0	3.91	-0.09		
7.0	6.94	-0.06		
10.0	9.92	-0.08		
	Tolerance Limit (pH unit)	±0.20		

Remark: "Displayed Reading" presents the figures shown on item under calibration / checking regardless of equipment precision or significant figures.

Ms. Lin Wai Yu, Iris Assistant Manager - Inorganics



WORK ORDER:	HK2502246		
SUB-BATCH: DATE OF ISSUE: CLIENT:	0 16-Jan-2025 AECOM ASIA COMPANY LIMITE	D	
Equipment Type: Brand Name/ Model No.: Serial No./ Equipment No.: Date of Calibration:	Multifunctional Meter [YSI]/ [6820 V2] [00H1019]/ [W.026.09] 14-January-2025	Date of Next Calibration:	14-April-2025
	,		

PARAMETERS:

Turbidity

Method Ref: APHA (23rd edition), 2130B

Expected Reading (NTU)	Displayed Reading (NTU)	Tolerance (%)
0	0.1	
4	3.9	-2.5
10	10.6	+6.0
20	19.2	-4.0
50	47.6	-4.8
100	96.8	-3.2
	Tolerance Limit (%)	±10.0

Salinity

Method Ref: APHA (23rd edition), 2520B

Expected Reading (ppt)	Displayed Reading (ppt)	Tolerance (%)
0	0.02	
10	10.15	+1.5
20	20.70	+3.5
30	30.79	+2.6
	Tolerance Limit (%)	±10.0

Remark: "Displayed Reading" presents the figures shown on item under calibration / checking regardless of equipment precision or significant figures.

Ms. Lin Wai Yu, Iris Assistant Manager - Inorganics

LS)

WORK ORDER:	HK2502246		
SUB-BATCH: DATE OF ISSUE: CLIENT:	0 16-Jan-2025 AECOM ASIA COMPANY LIMITE	Ð	
Equipment Type: Brand Name/ Model No.: Serial No./ Equipment No.: Date of Calibration:	Multifunctional Meter [YSI]/ [6820 V2] [00H1019]/ [W.026.09] 14-January-2025	Date of Next Calibration:	14-April-2025

PARAMETERS:

Temperature

Method Ref: Section 6 of International Accreditation New Zealand Technical Guide No. 3 Second edition March 2008: Working Thermometer Calibration Procedure.

Expected Reading (°C)	Displayed Reading (°C)	Tolerance (°C)
8.5	8.74	+0.2
20.5	20.41	-0.1
39.5	39.67	+0.2
	Tolerance Limit (°C)	±2.0

Remark: "Displayed Reading" presents the figures shown on item under calibration / checking regardless of equipment precision or significant figures.

Ms. Lin Wai Yu, Iris Assistant Manager - Inorganics



ALS Technichem (HK) Pty Ltd 11/F., Chung Shun Knitting Centre, 1 - 3 Wing Yip Street, Kwai Chung, N.T., Hong Kong **T:** +852 2610 1044 **F:** +852 2610 2021 www.alsglobal.com

REPORT OF EQUIPMENT PERFORMANCE CHECK/CALIBRATION

CONTACT: CLIENT:	MR WS CHAN AECOM ASIA COMPANY LIMITED	WORK ORDER:	HK2507719
ADDRESS:	1501-10, 15/F, TOWER 1,	SUB-BATCH:	0
	GRAND CENTRAL PLAZA,	LABORATORY:	HONG KONG
	138 SHATIN RURAL COMMITTEE ROAD,	DATE RECEIVED:	25-Feb-2025
	SHATIN, NEW TERRITORIES, HONG KONG	DATE OF ISSUE:	04-Mar-2025

GENERAL COMMENTS

The performance of the equipment stated in this report is checked with independent reference material and results compared against a calibrated secondary source.

The "Tolerance Limit" quoted is the acceptance criteria applicable for similar equipment used by the laboratory or quoted from relevant international standards.

The "Next Calibration Date" is recommended according to best practice principle as practised by the laboratory or quoted from relevant international standards.

The validity of equipment/ meter performance only applies to the result(s) stated in the report.

This report superseded any previous report(s) with same work order number.

EQUIPMENT INFORMATION

Equipment information (Brand	d name, Model No., Serial No. and Equipment No.) is provided by client.
Equipment Type:	Multifunctional Meter
Service Nature:	Performance Check
Scope:	Conductivity, Dissolved Oxygen, pH Value, Turbidity, Salinity and Temperature
Brand Name/ Model No.:	[YSI]/ [ProDSS]
Serial No./ Equipment No.:	[22J104777/22H104506]/ [W.026.37]
Date of Calibration:	25-February-2025
Service Nature: Scope: Brand Name/ Model No.: Serial No./ Equipment No.:	Performance Check Conductivity, Dissolved Oxygen, pH Value, Turbidity, Salinity and Temperature [YSI]/ [ProDSS] [22J104777/22H104506]/ [W.026.37]

Ms. Lin Wai Yu, Iris Assistant Manager - Inorganics

This report shall not be reproduced except in full without the written approval of the laboratory.



WORK ORDER:	HK2507719		
SUB-BATCH: DATE OF ISSUE: CLIENT:	0 04-Mar-2025 AECOM ASIA COMPANY LIMITE	D	
Equipment Type: Brand Name/ Model No.: Serial No./ Equipment No.:	Multifunctional Meter [YSI]/ [ProDSS] [22J104777/22H104506]/ [W.02	6.37]	
Date of Calibration:	25-February-2025	Date of Next Calibration:	25-May-2025

PARAMETERS:

Conductivity

Method Ref: APHA (23rd edition), 2510B

Expected Reading (µS/cm)	Displayed Reading (µS/cm)	Tolerance (%)
146.9	148.9	+1.4
6667	6401	-4.0
12890	12349	-4.2
58670	56860	-3.1
	Tolerance Limit (%)	±10.0

Dissolved Oxygen

Method Ref: APHA (23rd edition), 4500O: G

Expected Reading (mg/L)	Displayed Reading (mg/L)	Tolerance (mg/L)
1.84	1.87	+0.03
5.81	5.91	+0.10
7.62	7.73	+0.11
	Tolerance Limit (mg/L)	±0.20

pH Value

Method Ref: APHA (23rd edition), 4500H: B

Expected Reading (pH unit)	Displayed Reading (pH unit)	Tolerance (pH unit)
4.0	4.11	+0.11
7.0	7.14	+0.14
10.0	9.97	-0.03
	Tolerance Limit (pH unit)	±0.20

Remark: "Displayed Reading" presents the figures shown on item under calibration / checking regardless of equipment precision or significant figures.

Ms. Lin Wai Yu, Iris Assistant Manager - Inorganics



WORK ORDER: HK2507719 **SUB-BATCH:** 0 DATE OF ISSUE: 04-Mar-2025 **CLIENT:** AECOM ASIA COMPANY LIMITED Multifunctional Meter Equipment Type: Brand Name/ [YSI]/[ProDSS] Model No.: Serial No./ [22J104777/22H104506]/[W.026.37] Equipment No.: Date of Calibration: 25-February-2025 Date of Next Calibration: 25-May-2025

PARAMETERS:

Turbidity

Method Ref: APHA (23rd edition), 2130B

Expected Reading (NTU)	Displayed Reading (NTU)	Tolerance (%)
0	-0.09	
4	3.80	-5.0
10	10.27	+2.7
20	19.77	-1.2
50	50.38	+0.8
100	97.56	-2.4
	Tolerance Limit (%)	±10.0

Salinity

Method Ref: APHA (23rd edition), 2520B

Expected Reading (ppt)	Displayed Reading (ppt)	Tolerance (%)
0	0.08	
10	10.22	+2.2
20	20.70	+3.5
30	30.49	+1.6
	Tolerance Limit (%)	±10.0

Remark: "Displayed Reading" presents the figures shown on item under calibration / checking regardless of equipment precision or significant figures.

Ms. Lin Wai Yu, Iris Assistant Manager - Inorganics



WORK ORDER:	HK2507719		
SUB-BATCH: DATE OF ISSUE: CLIENT:	0 04-Mar-2025 AECOM ASIA COMPANY LIMITE	ED	
Equipment Type: Brand Name/ Model No.: Serial No./ Equipment No.:	Multifunctional Meter [YSI]/ [ProDSS] [22J104777/22H104506]/ [W.02	26.37]	
Equipment No.: Date of Calibration:	25-February-2025	Date of Next Calibration:	25-May-2025

PARAMETERS:

Temperature

Method Ref: Section 6 of International Accreditation New Zealand Technical Guide No. 3 Second edition March 2008: Working Thermometer Calibration Procedure.

Expected Reading (°C)	<pre>kpected Reading (°C)</pre> Displayed Reading (°C)				
8.8	8.9	+0.1			
19.3	18.7	-0.6			
39.0	38.7	-0.3			
	Tolerance Limit (°C)	±2.0			

Remark: "Displayed Reading" presents the figures shown on item under calibration / checking regardless of equipment precision or significant figures.

Ms. Lin Wai Yu, Iris Assistant Manager - Inorganics



APPENDIX D

Monitoring Schedule





Monitoring Schedule for March 2025

	Monday	Tuesday	Wednesday	Thursday	Friday	Saturday	Sunday
Date	-					1-Mar	2-Mar
Data	0 Mar	4 М	5 Mar.	0.14-1	7-Mar	0.14-1	Mudflat Monitoring - Ecology 9-Mar
Date	3-Mar	4-Mar	5-Mar	6-Mar	7-mar	8-Mar	9-mar
	AMS5, AMS6 - 1hr Dust, NMS5-			AMS5, AMS6 - 24hr Dust	AMS5. AMS6 - 1hr Dust		
	Noise			Alviss, Alviso - 2411 Dust	Awiss, Awiso - Thi Dust		
	Mudflat Monitoring - Ecology	Marifflat Maritania a Eastana	Weter Orielite Merciterie		Wester Overlite Marsharing		
Date	Water Quality Monitoring 10-Mar	Mudflat Monitoring - Ecology 11-Mar	Water Quality Monitoring 12-Mar	13-Mar	Water Quality Monitoring 14-Mar	15-Mar	16-Mar
Date	i o-iniai	i i-mai	12-Mai	13-1414	14-10101	15-mai	i o-iviai
			AMS5, AMS6 - 24hr Dust	AMS5, AMS6 - 1hr Dust, NMS5-			
				Noise			
		1st Dolphin Monitoring	1st Dolphin Monitoring		2nd Dolphin Monitoring		
Date	Water Quality Monitoring 17-Mar	18-Mar	Water Quality Monitoring 19-Mar	20-Mar	Water Quality Monitoring 21-Mar	22-Mar	23-Mar
Date	i / -iviai	To-Mai	13-Mai	20-141	21-11101	22-Ivia1	25-Wai
		AMS5, AMS6 - 24hr Dust	AMS5, AMS6 - 1hr Dust, NMS5-Noise				
		2nd Dolphin Monitoring					
	Water Quality Monitoring		Water Quality Monitoring		Water Quality Monitoring		
Date	24-Mar	25-Mar	26-Mar	27-Mar	28-Mar	29-Mar	30-Mar
	AMS5, AMS6 - 24hr Dust	AMS5, AMS6 - 1hr Dust, NMS5-			AMS5, AMS6 - 24hr Dust		
	Amos, Amos - 24m Bust	Noise					
	Water Quality Monitoring		Water Quality Monitoring		Mudflat Monitoring - Sedimentation Water Quality Monitoring		
Date	31-Mar		Water Quality Monitoring		water Quality Monitoring		
Date	5 1-Mai						
	AMS5, AMS6 - 1hr Dust, NMS5-						
	Noise						
	Water Quality Manitaring						
	Water Quality Monitoring						

Monitoring Schedule for April 2025

	Monday	Tuesday	Wednesday	Thursday	Friday	Saturday	Sunday
Date		1-Apr	2-Apr	3-Apr	4-Apr	5-Apr	6-Apr
			AMS5 - 24hr Dust	AMS5, AMS6 - 1hr Dust			
Date	7-Apr	8-Apr	9-Apr	10-Apr	11-Apr	12-Apr	13-Apr
		AMS5 - 24hr Dust	AMS5, AMS6 - 1hr Dust, NMS5-Noise		AMS5, AMS6 - 24hr Dust		
	Water Quality Monitoring		Water Quality Monitoring		Water Quality Monitoring		
Date	14-Apr	15-Apr	16-Apr	17-Apr	18-Apr	19-Apr	20-Apr
	AMS5, AMS6 - 1hr Dust, <mark>NMS5-</mark> Noise		AMS5, AMS6 - 24hr Dust	AMS5, AMS6 - 1hr Dust			
	Water Quality Monitoring		Water Quality Monitoring		Water Quality Monitoring		
Date	21-Apr	22-Apr	23-Apr	24-Apr	25-Apr	26-Apr	27-Apr
		AMS5, AMS6 - 24hr Dust	AMS5, AMS6 - 1hr Dust, NMS5-Noise				
	Water Quality Monitoring		Water Quality Monitoring		Water Quality Monitoring		
Date	28-Apr	29-Apr	30-Apr				
	AMS5, AMS6 - 24hr Dust	AMS5, AMS6 - 1hr Dust, NMS5- Noise					
	Water Quality Monitoring		Water Quality Monitoring				

The schedule is subject to change due to unforeseeable circumstances (e.g. adverse weather, etc.).



APPENDIX E

Monitoring Data and Graphical Plots



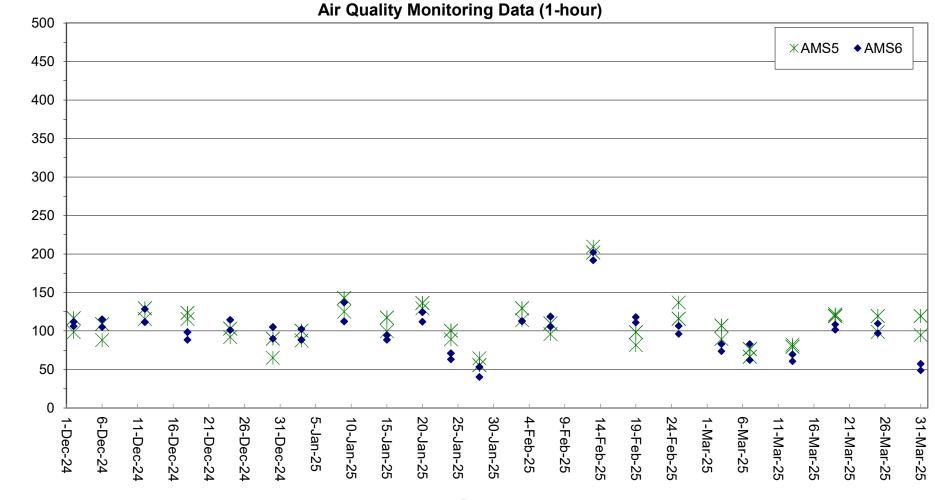


Air Quality Monitoring Data

Project	Works	Date (yyyy-mm-dd)	Station	Time	Parameter	Results	Unit
HKLR	HY/2011/03	2025-03-03	AMS5	08:50	1-hr TSP	90	μg/m ³
HKLR	HY/2011/03	2025-03-03	AMS5	09:50	1-hr TSP	107	μg/m ³
HKLR	HY/2011/03	2025-03-03	AMS5	10:50	1-hr TSP	107	μg/m ³
HKLR	HY/2011/03	2025-03-07	AMS5	08:15	1-hr TSP	67	μg/m ³
HKLR	HY/2011/03	2025-03-07	AMS5	09:15	1-hr TSP	77	µg/m ³
HKLR	HY/2011/03	2025-03-07	AMS5	10:15	1-hr TSP	77	μg/m ³
HKLR	HY/2011/03	2025-03-13	AMS5	09:00	1-hr TSP	82	µg/m³
HKLR	HY/2011/03	2025-03-13	AMS5	10:00	1-hr TSP	80	µg/m³
HKLR	HY/2011/03	2025-03-13	AMS5	11:00	1-hr TSP	80	µg/m³
HKLR	HY/2011/03	2025-03-19	AMS5	13:00	1-hr TSP	122	μg/m³
HKLR	HY/2011/03	2025-03-19	AMS5	14:00	1-hr TSP	120	µg/m³
HKLR	HY/2011/03	2025-03-19	AMS5	15:00	1-hr TSP	120	μg/m³
HKLR	HY/2011/03	2025-03-25	AMS5	08:50	1-hr TSP	99	µg/m³
HKLR	HY/2011/03	2025-03-25	AMS5	09:50	1-hr TSP	120	µg/m³
HKLR	HY/2011/03	2025-03-25	AMS5	10:50	1-hr TSP	120	μg/m³
HKLR	HY/2011/03	2025-03-31	AMS5	13:20	1-hr TSP	95	µg/m³
HKLR	HY/2011/03	2025-03-31	AMS5	14:20	1-hr TSP	120	µg/m³
HKLR	HY/2011/03	2025-03-31	AMS5	15:20	1-hr TSP	120	µg/m³
HKLR	HY/2011/03	2025-03-03	AMS6	13:05	1-hr TSP	74	µg/m³
HKLR	HY/2011/03	2025-03-03	AMS6	14:05	1-hr TSP	83	µg/m³
HKLR	HY/2011/03	2025-03-03	AMS6	15:05	1-hr TSP	83	µg/m³
HKLR	HY/2011/03	2025-03-07	AMS6	13:35	1-hr TSP	83	μg/m ³
HKLR	HY/2011/03	2025-03-07	AMS6	14:35	1-hr TSP	62	µg/m³
HKLR	HY/2011/03	2025-03-07	AMS6	15:35	1-hr TSP	62	µg/m³
HKLR	HY/2011/03	2025-03-13	AMS6	08:45	1-hr TSP	61	µg/m³
HKLR	HY/2011/03	2025-03-13	AMS6	09:45	1-hr TSP	70	µg/m³
HKLR	HY/2011/03	2025-03-13	AMS6	10:45	1-hr TSP	70	µg/m³
HKLR	HY/2011/03	2025-03-19	AMS6	08:45	1-hr TSP	109	µg/m³
HKLR	HY/2011/03	2025-03-19	AMS6	09:45	1-hr TSP	102	µg/m ³
HKLR	HY/2011/03	2025-03-19	AMS6	10:45	1-hr TSP	102	μg/m ³
HKLR	HY/2011/03	2025-03-25	AMS6	13:25	1-hr TSP	110	$\mu g/m^3$
HKLR	HY/2011/03	2025-03-25	AMS6	14:25	1-hr TSP	97	$\mu g/m^3$
HKLR	HY/2011/03	2025-03-25	AMS6	15:25	1-hr TSP	97	$\mu g/m^3$
HKLR	HY/2011/03	2025-03-31	AMS6	08:15	1-hr TSP	49	$\mu g/m^3$
HKLR	HY/2011/03	2025-03-31	AMS6	09:15	1-hr TSP	57	$\mu g/m^3$
HKLR	HY/2011/03	2025-03-31	AMS6	10:15	1-hr TSP	57	$\mu g/m^3$
HKLR	HY/2011/03	2025-03-06	AMS5	08:00	24-hr TSP 24-hr TSP	18	$\mu g/m^3$
HKLR	HY/2011/03	2025-03-12	AMS5	08:00	24-hr TSP 24-hr TSP	32	$\mu g/m^3$
HKLR	HY/2011/03	2025-03-18	AMS5	08:00	24-hr TSP 24-hr TSP	40 52	$\mu g/m^3$
HKLR HKLR	HY/2011/03 HY/2011/03	2025-03-24	AMS5 AMS5	08:00	24-III TSP 24-hr TSP	53	μg/m ³ μg/m ³
	HY/2011/03 HY/2011/03	2025-03-28		08:00	24-III TSP 24-hr TSP	24	
HKLR HKLR	HY/2011/03 HY/2011/03	2025-03-06	AMS6	08:00	24-III TSP 24-hr TSP	25	μg/m ³ μg/m ³
HKLR	HY/2011/03	2025-03-12 2025-03-18	AMS6 AMS6	08:00 08:00	24-III TSP 24-hr TSP	37 38	μg/m μg/m ³
HKLR	HY/2011/03	2025-03-18	AMS6	08:00	24-III TSP 24-hr TSP	- 38 - 71	μg/m μg/m ³
HKLR	HY/2011/03	2025-03-24	AMS6	08:00	24-III TSP 24-hr TSP	30	μg/m μg/m ³
HKLK Remarks:	111/2011/03	2023-03-28	AIVISO	08.00	27-111 IJF	50	μg/11

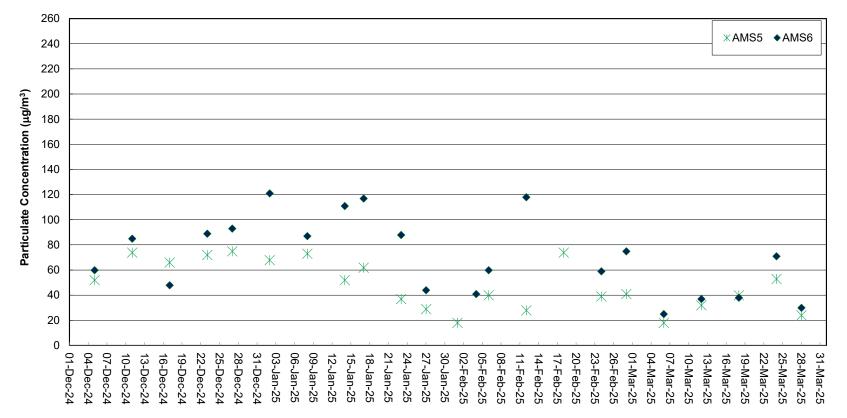
Remarks:

1) The existing air quality monitoring location AMS6 - Dragonair / CNAC (Group) Building (HKIA) was handed over to Airport Authority Hong Kong on 31 March 2021. 1hr and 24 hr air quality monitoring at AMS6 was temporarily suspended starting from 1 April 2021.



Date

Particulate Concentration ($\mu g/m^3$)



Air Quality Monitoring Data (24-hour)

Remarks:

Remarks: **Date**1) The existing air quality monitoring location AMS6 - Dragonair / CNAC (Group) Building (HKIA) was handed over to Airport Authority Hong Kong on 31 March 2021.

24-hr TSP monitoring at AMS6 was temporarily suspended starting from 1 April 2021 to 31 July 2024 and restarted from 7 August 2024.

2) Due to unstable electricity supply, the 24-hr TSP monitoring at AMS5 and AMS6 on 1 October have been rescheduled to 2 October 2024.

3) 24-hr TSP at AMS6 after 28 October 2024 has been suspended, and has been resumed on 7 November 2024.

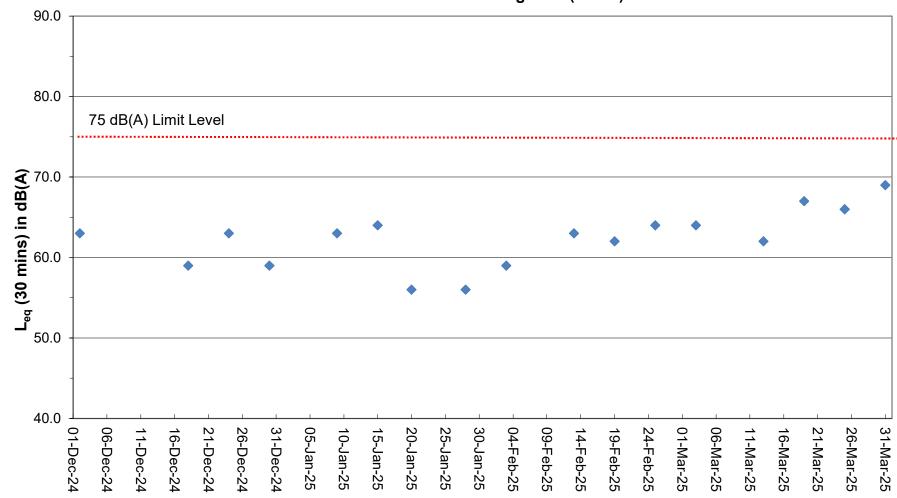
4) 24-hr TSP at AMS6 on 1 February 2025 has been rescheduled to 4 February 2025 due to equpiment malfunction.

5) 24-hr TSP at AMS6 on 18 February 2025 has been cancelled due to equpiment malfunction.

Project	Works	Date (yyyy-mm-dd)	Station	Start Time	Wind Speed, m/s	1st	set 5mins	2nd	set 5mins	3rd s	et 5mins	4th s	et 5mins	5th s	set 5mins	6th :	set 5mins	Over	all (30mins)*	Unit
						Leq:	58.0	Leq:	56.9	Leq:	58.0	Leq:	56.6	Leq:	63.4	Leq:	65.9	Leq:	64	
HKLR	HY/2011/03	2025-03-03	NMS5	09:15	<5	L10:	60.0	L10:	59.0	L10:	60.2	L10:	58.7	L10:	63.7	L10:	67.8	L10:	66	dB(A)
						L90:	54.8	L90:	53.9	L90:	54.9	L90:	53.9	L90:	55.1	L90:	59.5	L90:	59	
						Leq:	59.4	Leq:	57.7	Leq:	57.0	Leq:	59.2	Leq:	58.2	Leq:	59.5	Leq:	62	
HKLR	HY/2011/03	2025-03-13	NMS5	09:00	<5	L10:	61.6	L10:	59.8	L10:	58.8	L10:	61.6	L10:	60.0	L10:	61.6	L10:	64	dB(A)
						L90:	55.1	L90:	54.4	L90:	52.9	L90:	55.9	L90:	55.5	L90:	56.1	L90:	58	
						Leq:	59.4	Leq:	62.4	Leq:	63.3	Leq:	67.3	Leq:	61.6	Leq:	63.9	Leq:	67	
HKLR	HY/2011/03	2025-03-19	NMS5	13:10	<5	L10:	62.8	L10:	64.4	L10:	65.7	L10:	67.5	L10:	62.4	L10:	66.5	L10:	68	dB(A)
						L90:	55.8	L90:	55.4	L90:	60.1	L90:	61.3	L90:	61.3	L90:	61.3	L90:	63	
						Leq:	65.0	Leq:	64.5	Leq:	63.2	Leq:	61.8	Leq:	61.7	Leq:	61.8	Leq:	66	
HKLR	HY/2011/03	2025-03-25	NMS5	09:05	<5	L10:	64.3	L10:	68.0	L10:	65.7	L10:	63.6	L10:	63.4	L10:	62.6	L10:	68	dB(A)
						L90:	60.1	L90:	60.3	L90:	60.0	L90:	60.0	L90:	60.2	L90:	60.2	L90:	63	
						Leq:	69.6	Leq:	62.7	Leq:	68.5	Leq:	64.7	Leq:	64.2	Leq:	64.4	Leq:	69	
HKLR	HY/2011/03	2025-03-31	NMS5	13:25	<5	L10:	72.9	L10:	65.1	L10:	71.7	L10:	68.4	L10:	68.1	L10:	69.2	L10:	73	dB(A)
						L90:	57.3	L90:	56.7	L90:	57.0	L90:	57.1	L90:	56.5	L90:	55.9	L90:	60	

Remark:

(1)* A free field correction of +3 dB(A) was applied to the measured noise level.



Continuous Noise Monitoring Data (NMS5)

Remarks:

(1) A free field correction of +3 dB(A) was applied to the measured noise level.

HKIR HY/2011/03 2025-03-03 Mid-Ebb Fine IS5 14/20.49 1.0 Surface 1 1.8.6 8.06 32.12 HKIR HY/2011/03 2025-03-03 Mid-Ebb Fine IS5 14/21.25 1.0 Surface 1 1.8.16 8.06 32.12 HKIR HY/2011/03 2025-03-03 Mid-Ebb Fine IS5 14/21.25 1.0 Surface 1 2 18.19 8.07 32.11 HKIR HY/2011/03 2025-03-03 Mid-Ebb Fine IS5 14/21.22 4.3 Middle 2 1 18.02 8.04 32.97	92.90 6.6 93.00 6.6	2.6 11.0
		2.5 10.9
HKLR HY/2011/03 2025-03-03 Mid-Ebb Fine IS5 14:20:37 4.3 Middle 2 2 18.00 8.03 33.02	91.60 6.5 91.10 6.5	2.9 8.5 2.9 9.2
HKLR HY/2011/03 2025-03-03 Mid-Ebb Fine IS5 14:20:28 7.5 Bottom 3 1 17.99 8.03 33.18	90.30 6.5	3.0 13.9
HKR HY/2011/03 2025:03-03 Mid-Ebb Fine IS5 142:102 7.5 Bottom 3 2 18.01 8.03 33.15 HKR HY/2011/03 2025:03-03 Mid-Ebb Fine IS5 142:102 7.5 Bottom 3 2 18.01 8.03 33.15 HKR HY/2011/03 2025:03-03 Mid-Ebb Fine IS/Mif-6 14:29:06 1.0 Surface 1 18.21 8.07 32.17	91.20 6.5 95.50 6.8	3.1 13.0 2.7 11.7
HKIR HY/2011/03 2025:03:03 Mid-Ebb Fine ISMM6 14/28:84 1.0 Surface 1 2 18.20 8.08 32.14 HKIR HY/2011/03 2025:03:03 Mid-Ebb Fine ISMM6 14/28:87 2.2 Bottom 3 1 18.19 8.07 32.24	94.60 6.7 94.00 6.7	2.7 12.4 3.2 10.1
HKLR HY/2011/03 2025-03-03 Mid-Ebb Fine IS(Mf)6 14:28:38 2.2 Bottom 3 2 18:14 8.08 32:29	93.00 6.6	3.2 12.0
HKIR HY/2011/03 2025:03-03 Mid-Ebb Fine IS7 14:37:51 1.0 Surface 1 1 18:22 8.08 32:17 HKIR HY/2011/03 2025:03-03 Mid-Ebb Fine IS7 14:37:34 1.0 Surface 1 1 18:22 8.08 32:17 HKIR HY/2011/03 2025:03-03 Mid-Ebb Fine IS7 14:37:34 1.0 Surface 1 2 18:09 8.08 32:19	95.20 6.8 94.70 6.8	2.3 11.9 2.5 10.9
HKLR HY/2011/03 2025-03-03 Mid-Ebb Fine 157 14:37:25 2.3 Bottom 3 1 18.16 8.08 32.31 HKLR HY/2011/03 2025-03-03 Mid-Ebb Fine 157 14:37:41 2.3 Bottom 3 2 18.18 8.08 32.27	94.10 6.7 94.30 6.7	2.7 13.3 2.6 14.2
HKLR HY/2011/03 2025-03-03 Mid-Ebb Fine IS8(N) 15:10:41 1.0 Surface 1 1 18.19 8.06 32.15	92.50 6.6	2.0 14.2
HKR HY/2011/03 2025-03-03 Mid-Ebb Fine IS8(N) 15:11:00 1.0 Surface 1 2 18:21 8.07 32:13 HKR HY/2011/03 2025:03-03 Mid-Ebb Fine IS8(N) 15:11:05 2.9 Bottom 3 1 18:18 8.06 32:28	93.00 6.6 92.40 6.6	2.6 13.6 3.0 12.3
HKLR HY/2011/03 2025-03-03 Mid-Ebb Fine IS8(N) 15:10:32 2.9 Bottom 3 2 18.11 8.05 32.38	91.90 6.6	3.1 11.9
HKLR HY/2011/03 2025-03-03 Mid-Ebb Fine IS(Mf)9 14:47:18 1.0 Surface 1 2 18.22 8.08 32.18	94.80 6.8 94.20 6.7	2.5 11.8 2.6 11.8
HKIR HY/2011/03 2025:03-03 Mid-Ebb Fine IS/M/19 14:47:10 2.5 Bottom 3 1 18:20 8.08 32:30 HKIR HY/2011/03 2025:03-03 Mid-Ebb Fine IS/M/19 14:47:10 2.5 Bottom 3 1 18:20 8.08 32:30 HKIR HY/2011/03 2025:03-03 Mid-Ebb Fine IS/M/19 14:47:10 2.5 Bottom 3 2 18:16 8.07 32:31	94.20 6.7 93.90 6.7	2.8 11.4 2.8 12.2
HKLR HY/2011/03 2025-03-03 Mid-Ebb Fine IS10(N) 15:19:08 1.0 Surface 1 1 18.09 8.08 31.77	88.20 6.1	2.0 11.6
HKLR HY/2011/03 2025-03-03 Mid-Ebb Fine IS10(N) 15:18:22 1.0 Surface 1 2 18.08 8.08 31.78 HKLR HY/2011/03 2025-03-03 Mid-Ebb Fine IS10(N) 15:18:07 5.3 Middle 2 1 17.90 8.05 32.81	87.80 6.1 86.70 6.0	2.1 10.0 2.4 11.3
HKIR HY/2011/03 2025:03-03 Mid-Ebb Fine IS10(N) 15:18:35 5.3 Middle 2 2 17.89 8.05 32.85 HKIR HY/2011/03 2025:03-03 Mid-Ebb Fine IS10(N) 15:18:35 5.3 Middle 2 2 17.89 8.05 32.85 HKIR HY/2011/03 2025:03-03 Mid-Ebb Fine IS10(N) 15:17:57 9.6 Bottom 3 1 17.89 8.05 32.85	86.90 6.0 87.00 6.0	2.3 10.2 2.5 12.4
HKLR HY/2011/03 2025-03-03 Mid-Ebb Fine IS10(N) 15:18:43 9.6 Bottom 3 2 17.89 8.05 32.94	86.70 6.0	2.6 11.0
HKR HY/2011/03 2025/3-0-3 Mid-Ebb Fine SR3(N) 14/04-44 1.0 Surface 1 1 18.21 8.07 32.07 HKR HY/2011/03 2025/3-0-3 Mid-Ebb Fine SR3(N) 14/04-44 1.0 Surface 1 1 18.21 8.07 32.07 HKR HY/2011/03 2025/3-0-3 Mid-Ebb Fine SR3(N) 14/05-02 1.0 Surface 1 2 18.21 8.07 32.08	94.20 6.7 95.10 6.8	2.7 12.4 2.8 12.3
HKIR HY/2011/03 2025:03:03 Mid-Ebb Fine SR3(N) 14:04:51 2.3 Bottom 3 1 18:19 8.07 32:14 HKIR HY/2011/03 2025:03:03 Mid-Ebb Fine SR3(N) 14:04:51 2.3 Bottom 3 1 18:19 8.07 32:14 HKIR HY/2011/03 2025:03:03 Mid-Ebb Fine SR3(N) 14:04:54 2.3 Bottom 3 1 18:19 8.07 32:14	93.70 6.7 92.80 6.6	2.8 12.0 2.9 11.6
HKLR HY/2011/03 2025-03-03 Mid-Ebb Fine SR4(N3) 15:02:40 1.0 Surface 1 1 18:19 8.08 32:14	92.80 6.6	2.5 10.4
HKIR HY/2011/03 2025-03-03 Mid-Ebb Fine SR4(N3) 15:02:24 1.0 Surface 1 2 18.0 8.06 32:14 HKIR HY/2011/03 2025-03-03 Mid-Ebb Fine SR4(N3) 15:02:24 2.8 Bottom 3 1 18.17 8.06 32:14	92.30 6.6 92.00 6.6	2.6 8.9 2.8 13.6
HILB HY/2011/03 2025-03-03 Mil-Ebb Fine SR4(N) 15:02:15 2.8 Bottom 3 2 17:92 8:05 32:32 HKIR HY/2011/03 2025-03-03 Mil-Ebb Fine SR4(N) 15:02:15 2.8 Bottom 3 2 17:92 8:05 32:32 HKIR HY/2011/03 2025-03-03 Mil-Ebb Fine SR5(N) 15:09:38 1.0 Surface 1 1 18:09 8:08 31:72	91.30 6.5 89.00 6.2	2.8 14.2 2.0 11.6
HKLR HY/2011/03 2025-03-03 Mid-Ebb Fine SR5(N) 15:08:59 1.0 Surface 1 2 18:06 8:08 31:77	88.60 6.2	2.0 10.6
HKIR HY/2011/03 2025-03-03 Mid-Ebb Fine SR5(N) 15:09:26 4.7 Middle 2 1 17:92 8.06 32:66 HKIR HY/2011/03 2025-03-03 Mid-Ebb Fine SR5(N) 15:09:26 4.7 Middle 2 1 17:92 8.06 32:66 HKIR HY/2011/03 2025-03-03 Mid-Ebb Fine SR5(N) 15:08:47 4.7 Middle 2 2 17:91 8.06 32:64	87.10 6.1 87.20 6.1	2.3 13.4 2.3 15.3
HKLR HY/2011/03 2025-03-03 Mid-Ebb Fine SR5(N) 15:09:13 8.3 Bottom 3 1 17.90 8.05 32.98	87.40 6.1	2.7 10.6
HKLR HY/2011/03 2025-03-03 Mid-Ebb Fine SR5(N) 15:08:35 8.3 Bottom 3 2 17.88 8.07 32.97 HKLR HY/2011/03 2025-03-03 Mid-Ebb Fine SR10A(N) 16:13:27 1.0 Surface 1 1 18.04 8.08 32.70	87.40 6.1 89.30 6.2	2.7 9.3 2.0 10.9
HKLR HY/2011/03 2025-03-03 Mid-Ebb Fine SR10A(N) 16:12:40 1.0 Surface 1 2 18.06 8.09 32.66 HKLR HY/2011/03 2025-03-03 Mid-Ebb Fine SR10A(N) 16:12:22 6.6 Middle 2 1 17.83 8.07 33.70	89.10 6.2 86.90 6.0	2.0 9.9 2.3 11.5
HKLR HY/2011/03 2025-03-03 Mid-Ebb Fine SR10A(N) 16:13:08 6.6 Middle 2 2 17.85 8.07 33.66	86.30 6.0	2.2 12.4
HKIR HY/2011/03 2025:03-03 Mid-Ebb Fine SR104(N) 16:12:10 12.2 Bottom 3 1 17.84 8.09 33.78 HKIR HY/2011/03 2025:03-03 Mid-Ebb Fine SR104(N) 16:12:57 12.2 Bottom 3 1 17.84 8.09 33.78 HKIR HY/2011/03 2025:03-03 Mid-Ebb Fine SR104(N) 16:12:57 12.2 Bottom 3 2 17.87 8.07 33.76	87.00 6.0 86.80 6.0	2.6 11.3 2.5 10.7
HKLR HY/2011/03 2025-03-03 Mid-Ebb Fine SR10B(N2) 16:24:34 1.0 Surface 1 1 18.05 8.08 32.74 HKLR HY/2011/03 2025-03-03 Mid-Ebb Fine SR10B(N2) 16:25:13 1.0 Surface 1 2 18.05 8.08 32.74	87.90 6.1 88.00 6.1	1.8 10.2 1.9 12.8
HKLR HY/2011/03 2025-03-03 Mid-Ebb Fine SR10B(N2) 16:24:21 3.7 Middle 2 1 17.92 8.07 33.30	86.90 6.0	2.0 11.6
HKR HY/2011/03 2025:0-0.3 Mid-Ebb Fine SR108(N2) 16:25:01 3.7 Middle 2 2 17:92 8.07 33:26 HKR HY/2011/03 2025:03-03 Mid-Ebb Fine SR108(N2) 16:24:11 6:3 Bottom 3 1 17:90 8.07 33:53	86.90 6.0 87.00 6.0	2.1 12.4 2.4 11.1
HKLR HY/2011/03 2025-03-03 Mid-Ebb Fine SR10B(N2) 16:24:47 6.3 Bottom 3 2 17:92 8.07 33.49	87.00 6.0	2.4 12.5
HKR HY/2011/03 2025/03/03 Mid-Ebb Fine C52(A) 1/416/33 1.0 Surface 1 1 18.00 8.09 31.87 HKR HY/2011/03 2025/03/03 Mid-Ebb Fine C52(A) 1/416/35 1.0 Surface 1 2 18.00 8.09 31.87	92.00 6.4 91.60 6.4	1.9 13.2 1.8 13.4
HKR HY/2011/03 2025/30-33 Mid-Ebb Fine CS2(A) 14/16/23 3.4 Middle 2 1 17.89 8.07 32.66 HKR HY/2011/03 2025/30-30 Mid-Ebb Fine CS2(A) 14/15/51 3.4 Middle 2 1 17.89 8.07 32.66 HKR HY/2011/03 2025/30-30 Mid-Ebb Fine CS2(A) 14/15/51 3.4 Middle 2 1 7.89 8.07 32.66 <td< td=""><td>89.30 6.2 89.70 6.3</td><td>2.2 13.4 2.3 14.2</td></td<>	89.30 6.2 89.70 6.3	2.2 13.4 2.3 14.2
HKLR HY/2011/03 2025-03-03 Mid-Ebb Fine CS2(A) 14:15:40 5.7 Bottom 3 1 17:86 8.09 32:91	89.30 6.2	2.6 11.4
HKR HY/2011/03 2025/30-33 Mid-Ebb Fine CS2(A) 14:16:14 5.7 B0ttom 3 2 17.89 8.07 32.88 HKR HY/2011/03 2025/30-30 Mid-Ebb Fine CS[M]7 15:53:49 1.0 Surface 1 18:18 8:10 32.32	89.40 6.2 89.30 6.4	2.6 11.5 2.3 9.2
HKLR HY/2011/03 2025-03-03 Mid-Ebb Fine CS(MI)5 15:54:29 1.0 Surface 1 2 18.18 8.11 32:34 HKLR HY/2011/03 2025-03-03 Mid-Ebb Fine CS(MI)5 15:54:15 6.3 Middle 2 1 17.80 8.02 33.65	89.60 6.4 86.70 6.2	2.2 10.3 2.6 7.7
HKLR HY/2011/03 2025-03-03 Mid-Ebb Fine CS(Mf)5 15:53:35 6.3 Middle 2 2 17.80 8.03 33.65	86.80 6.2	2.5 6.9
HKIR HY/2011/03 2025/30-33 Mid-Ebb Fine CS[M]5 15:54/30 1.16 Bottom 3 1 17.78 8.04 33.49 HKIR HY/2011/03 2025/30-30 Mid-Ebb Fine CS[M]5 15:53/21 11.6 Bottom 3 1 17.78 8.04 33.49 HKIR HY/2011/03 2025/30-30 Mid-Ebb Fine CS[M]5 15:53/21 11.6 Bottom 3 2 17.75 8.02 33.32	85.50 6.1 85.30 6.1	2.8 10.0 2.7 13.8
HKR HY/2011/03 2025-03-03 Mid-Flood Fine 155 09:40:48 1.0 Surface 1 1 18.06 8.08 32.25 HKR HY/2011/03 2025-03-03 Mid-Flood Fine 155 09:40:43 1.0 Surface 1 2 18.08 8.09 32.25	89.90 6.3 90.80 6.4	2.6 10.6 2.5 8.8
HKLR HY/2011/03 2025-03-03 Mid-Flood Fine IS5 09:39:50 4.3 Middle 2 1 17.82 8.03 33.30	87.20 6.1	2.9 11.2
HKIR HY/2011/03 2025-03-03 Mid-Flood Fine 155 09:40:35 4.3 Middle 2 2 17.81 8.02 33.28 HKIR HY/2011/03 2025-03-03 Mid-Flood Fine 155 09:40:37 7.5 Bottom 3 1 17.77 8.02 33.28	87.40 6.1 86.00 6.0	2.9 10.8 3.1 15.7
HKLR HY/2011/03 2025-03-03 Mid-Flood Fine IS5 09:39:39 7.5 Bottom 3 2 17.80 8.02 33.51 HKLR HY/2011/03 2025-03-03 Mid-Flood Fine IS[MT]6 09:30:42 1.0 Surface 1 1 18.11 8.09 32.17	86.00 6.0 92.10 6.5	3.1 15.0 2.4 20.8
HKLR HY/2011/03 2025-03-03 Mid-Flood Fine IS(Mf)6 09:30:26 1.0 Surface 1 2 18.09 8.09 32.17	91.80 6.4	2.4 18.4
HKIR HY/2011/03 2025-03-03 Mid-Flood Fine IS(Mf)6 09-30:16 2.2 Bottom 3 1 18.05 8.07 32.39 HKIR HY/2011/03 2025-03-03 Mid-Flood Fine IS(Mf)6 09-30:33 2.2 Bottom 3 1 18.05 8.07 32.39 HKIR HY/2011/03 2025-03-03 Mid-Flood Fine IS(Mf)6 09-30:33 2.2 Bottom 3 2 18.07 8.07 32.35	91.60 6.4 91.50 6.4	2.7 12.3 2.7 10.5
HKLR HY/2011/03 2025-03-03 Mid-Flood Fine 157 09:20:56 1.0 Surface 1 1 18.11 8.07 32.16 HKLR HY/2011/03 2025-03-03 Mid-Flood Fine 157 09:20:39 1.0 Surface 1 1 18.11 8.07 32.16	91.60 6.4 91.30 6.4	2.4 9.3 2.4 14.3
HKLR HY/2011/03 2025-03-03 Mid-Flood Fine IS7 09:20:47 2.3 Bottom 3 1 18:07 8.07 32:33	91.20 6.4	2.7 12.4
HKIR HY/2011/03 2025-03-03 Mid-Flood Fine IS7 09:20:31 2.3 Bottom 3 2 18.05 8.06 32.36 HKIR HY/2011/03 2025-03-03 Mid-Flood Fine 158(N) 08:47.41 1.0 Surface 1 1 18.07 8.06 32.16	91.20 6.4 91.50 6.4	2.7 10.4 2.4 10.6
HKLR HY/2011/03 2025-03-03 Mid-Flood Fine IS8(N) 08:46:51 1.0 Surface 1 2 18.08 8.06 32.09	91.00 6.4	2.5 10.7
HKLR HY/2011/03 2025-03-03 Mid-Flood Fine IS8(N) 08:46:40 3.0 Bottom 3 2 17.98 8.05 32.55	90.50 6.4 90.00 6.3	2.6 13.1 2.8 16.6
HKIR HY/2011/03 2025-03-03 Mid-Flood Fine IS[MI]9 09:12:11 1.0 Surface 1 1 18.12 8.08 32.11 HKIR HY/2011/03 2025-03-03 Mid-Flood Fine IS[MI]9 09:12:55 1.0 Surface 1 1 18.12 8.08 32.11	91.60 6.4 91.20 6.4	2.3 16.2 2.4 14.6
HKLR HY/2011/03 2025-03-03 Mid-Flood Fine IS(Mf)9 09:12:02 2.5 Bottom 3 1 18.08 8.06 32:36	90.80 6.4	2.8 15.9
HKIR HY/2011/03 2025-03-03 Mid-Flood Fine IS(Mf)9 09:11:45 2.5 Bottom 3 2 18.03 8.06 32.39 HKIR HY/2011/03 2025-03-03 Mid-Flood Fine IS10(N) 09:23:06 1.0 Surface 1 1 17.98 8.09 32.16	90.40 6.3 89.20 6.2	2.7 14.3 1.9 9.8
HKIR HY/2011/03 2025-03-03 Mid-Flood Fine IS10(N) 09:23:47 1.0 Surface 1 2 18.00 8.09 32.14 HKIR HY/2011/03 2025-03-03 Mid-Flood Fine IS10(N) 09:23:31 5.3 Middle 2 1 17.83 8.07 33.19	89.40 6.2 86.90 6.1	2.0 10.1 2.3 12.2
HKLR HY/2011/03 2025-03-03 Mid-Flood Fine IS10(N) 09:22:50 5.3 Middle 2 2 17.83 8.07 33.18	87.00 6.1	2.3 12.5
HKIR HY/2011/03 2025-03-03 Mid-Flood Fine IS10(N) 09:23:22 9.6 Bottom 3 1 17.84 8.06 33.25 HKIR HY/2011/03 2025-03-03 Mid-Flood Fine IS10(N) 09:22:41 9.6 Bottom 3 2 17.82 8.07 33.28	86.90 6.0 86.80 6.0	2.7 14.5 2.6 13.0
HKIR HY/2011/03 2025-03-03 Mid-Flood Fine SR3(N) 09:53:58 1.0 Surface 1 1 18.11 8.08 32:21 HKIR HY/2011/03 2025-03-03 Mid-Flood Fine SR3(N) 09:53:41 1.0 Surface 1 1 18.11 8.08 32:21	91.10 6.4 90.30 6.3	2.5 20.4 2.6 13.2
HKLR HY/2011/03 2025-03-03 Mid-Flood Fine SR3(N) 09:53:49 2.4 Bottom 3 1 18.08 8.08 32:37	90.20 6.3	2.9 16.3
HK/R HY/2011/03 2025-03-03 Mid-Flood Fine SR3(N) 09:53:32 2.4 Bottom 3 2 18.03 8.07 32.42 HK/R HY/2011/03 2025-03-03 Mid-Flood Fine SR4(N3) 08:57:13 1.0 Surface 1 1 18.06 8.05 32.12	89.40 6.3 90.70 6.4	3.0 17.7 2.3 17.3
HKLR HY/2011/03 2025-03-03 Mid-Flood Fine SR4(N3) 08:57:32 1.0 Surface 1 2 18.09 8.05 32.12	90.40 6.4 89.90 6.3	2.3 18.3 2.5 12.7
HKLR HY/2011/03 2025-03-03 Mid-Flood Fine SR4(N3) 08:57:02 2.9 Bottom 3 2 17:98 8:03 32:51	90.40 6.4	2.5 13.2
HKB HY/2011/03 2025-03-03 Mid-Flood Fine SR5(N) 09:32:13 1 Surface 1 1 17.96 8.09 32:18 HKB HY/2011/03 2025-03-03 Mid-Flood Fine SR5(N) 09:31:28 1 Surface 1 2 17.98 8.09 32:18	88.00 6.1 88.00 6.1	1.9 11.2 1.9 10.7
HKLR HY/2011/03 2025-03-03 Mid-Flood Fine SR5(N) 09:31:58 4.7 Middle 2 1 17.86 8.08 33.06	86.70 6.0	2.2 10.9
HKLR HY/2011/03 2025-03-03 Mid-Flood Fine SR5(N) 09:31:03 8.3 Bottom 3 1 17.82 8.06 33.27	86.70 6.0 86.90 6.0	2.5 10.4
HKLR HY/2011/03 2025-03-03 Mid-Flood Fine SR5(N) 09-31:46 8.3 Bottom 3 2 17.84 8.06 33.25 HKLR HY/2011/03 2025-03-03 Mid-Flood Fine SR10A(N) 08:2643 1 Surface 1 1 15.07 8.09 32.41	87.00 6.0 87.50 6.1	2.6 11.5 1.8 10.1
HKLR HY/2011/03 2025-03-03 Mid-Flood Fine SR10A(N) 08:26:00 1 Surface 1 2 18:09 8.08 32:41	87.50 6.1	1.9 10.7
HKR HY/2011/03 2025-03-03 Mid-Flood Fine SR10A(N) 08:25:26 6.6 Middle 2 1 17.86 8.05 33.53 HKR HY/2011/03 2022-03-03 Mid-Flood Fine SR10A(N) 08:25:26 6.6 Middle 2 1 17.86 8.05 33.53	86.00 6.0 85.60 5.9	2.1 11.2 2.1 10.5
HKIR HY/2011/03 2025-03-03 Mid-Flood Fine SR10A(N) 08:25:32 12.2 Bottom 3 1 17.87 8.05 33.63 HKIR HY/2011/03 2025-03-03 Mid-Flood Fine SR10A(N) 08:26:16 12.2 Bottom 3 2 17.89 8.05 33.64	85.90 5.9 85.80 5.9	2.6 10.8 2.6 11.8
HKLR HY/2011/03 2025-03-03 Mid-Flood Fine SR10B(N2) 08:14:52 1.0 Surface 1 18:08 8:08 32:36	91.90 6.4	1.9 10.5
HKR HY/2011/03 2025-03-03 Mid-Flood Fine St00(N2) 08:14:11 1.0 Surface 1 2 18.09 8.06 32:35 HKR HY/2011/03 2025-03-03 Mid-Flood Fine St00(N2) 08:13:55 3.7 Middle 2 1 17.93 8.04 33:18	91.90 6.4 88.90 6.2	1.9 9.8 2.2 8.7
HILR HY/2011/03 2025-03-03 Mid-Flood Fine S10B(N2) 08:14:38 3.7 Middle 2 2 17.95 8.06 33.13 HKIR HY/2011/03 2025-03-03 Mid-Flood Fine S10B(N2) 08:14:38 3.7 Middle 2 2 17.95 8.06 33.13 HKIR HY/2011/03 2025-03-03 Mid-Flood Fine SR10B(N2) 08:14:25 6.4 Bottom 3 1 17.93 8.05 33.45	88.20 6.1 87.20 6.0	2.2 12.1 2.5 12.0
	87.20 6.0 87.20 6.1	2.5 10.4
HKLR HY/2011/03 2025-03-03 Mid-Flood Fine SR10B(N2) 08:13:42 6.4 Bottom 3 2 17.77 8.03 33.52		2.2 10.2
HKR HY/2011/03 2025-03-03 Mid-Flood Fine SS108(N2) 08:13:42 6.4 Bottom 3 2 17.77 8.03 33.52 HKR HY/2011/03 2025-03-03 Mid-Flood Fine CS2(A) 10:28:01 1 Surface 1 17.95 8.10 32.21 HKR HY/2011/03 2025-03-03 Mid-Flood Fine CS2(A) 10:27:21 1 Surface 1 2 17.95 8.11 32.16	89.10 6.2 89.10 6.2	2.2 10.3 2.1 11.7
HKLR HY/2011/03 2025-03-03 Mid-Flood Fine CS2(A) 10:28:01 1 Surface 1 17.95 8.10 32.21		

| HKLR HY/20 HKLR HY/20 </th <th>//2011/03
//2011/03
//2011/03
//2011/03
//2011/03
//2011/03
//2011/03
//2011/03
//2011/03
//2011/03
//2011/03
//2011/03
//2011/03
//2011/03
//2011/03
//2011/03
//2011/03
//2011/03
//2011/03
//2011/03
//2011/03
//2011/03
//2011/03
//2011/03
//2011/03
//2011/03
//2011/03
//2011/03
//2011/03
//2011/03
//2011/03
//2011/03
//2011/03
//2011/03
//2011/03
//2011/03
//2011/03
//2011/03
//2011/03
//2011/03
//2011/03
//2011/03
//2011/03
//2011/03
//2011/03
//2011/03
//2011/03
//2011/03
//2011/03
//2011/03
//2011/03
//2011/03
//2011/03
//2011/03
//2011/03
//2011/03
//2011/03
//2011/03
//2011/03
//2011/03
//2011/03
//2011/03
//2011/03
//2011/03
//2011/03
//2011/03
//2011/03
//2011/03
//2011/03
//2011/03
//2011/03</th> <th>Date (wyy-mm-cb)
2025-03-03
2025-03-03
2025-03-03
2025-03-03
2025-03-03
2025-03-03
2025-03-03
2025-03-03
2025-03-03
2025-03-03
2025-03-05
2025-03-05
2025-03-05
2025-03-05
2025-03-05
2025-03-05
2025-03-05
2025-03-05
2025-03-05
2025-03-05
2025-03-05
2025-03-05
2025-03-05
2025-03-05
2025-03-05
2025-03-05
2025-03-05
2025-03-05
2025-03-05
2025-03-05
2025-03-05
2025-03-05
2025-03-05
2025-03-05
2025-03-05
2025-03-05
2025-03-05
2025-03-05
2025-03-05
2025-03-05
2025-03-05
2025-03-05
2025-03-05
2025-03-05
2025-03-05
2025-03-05
2025-03-05
2025-03-05
2025-03-05
2025-03-05
2025-03-05
2025-03-05
2025-03-05
2025-03-05
2025-03-05
2025-03-05
2025-03-05
2025-03-05
2025-03-05
2025-03-05
2025-03-05
2025-03-05
2025-03-05
2025-03-05
2025-03-05
2025-03-05
2025-03-05
2025-03-05
2025-03-05
2025-03-05
2025-03-05
2025-03-05
2025-03-05
2025-03-05
2025-03-05
2025-03-05
2025-03-05
2025-03-05
2025-03-05
2025-03-05
2025-03-05
2025-03-05
2025-03-05
2025-03-05
2025-03-05
2025-03-05
2025-03-05
2025-03-05
2025-03-05
2025-03-05
2025-03-05
2025-03-05
2025-03-05
2025-03-05
2025-03-05
2025-03-05
2025-03-05
2025-03-05
2025-03-05
2025-03-05
2025-03-05
2025-03-05
2025-03-05
2025-03-05
2025-03-05
2025-03-05
2025-03-05
2025-03-05
2025-03-05
2025-03-05
2025-03-05
2025-03-05
2025-03-05
2025-03-05
2025-03-05
2025-03-05
2025-03-05
2025-03-05
2025-03-05
2025-03-05
2025-03-05
2025-03-05
2025-03-05
2025-03-05
2025-03-05
2025-03-05
2025-03-05
2025-03-05
2025-03-05
2025-03-05
2025-03-05
2025-03-05
2025-03-05
2025-03-05
2025-03-05
2025-03-05
2025-03-05
2025-03-05
2025-03-05
2025-03-05
2025-03-05
2025-03-05
2025-03-05
2025-03-05
2025-03-05
2025-03-05
2025-03-05
2025-03-05
2025-03-05
2025-03-05
2025-03-05
2025-03-05
2025-03-05
2025-03-05
2025-03-05
2025-03-05
2025-03-05
2025-03-05
2025-03-05
2025-03-05
2025-03-05
2025-03-05
2025-03-05
2025-03-05
2025-03-05
2025-03-05
2025-03-05
2025-03-05
2025-03-05
2025-03-05
2025-03-05
2025-03-05
2025-03-05
2025-03-05
2025-03-05
2025-03-05
2025-03-05
2025-03-05
2025-03-05
2025-03-05
2025-03-05
2025-03-05
2025-03-05
2025-03-05
2025-</th> <th>Mid-Flood
Mid-Flood
Mid-Flood
Mid-Flood
Mid-Flood
Mid-Flood
Mid-Flood
Mid-Flood
Mid-Flood
Mid-Flood
Mid-Ebb
Mid-Ebb
Mid-Ebb
Mid-Ebb
Mid-Ebb
Mid-Ebb
Mid-Ebb
Mid-Ebb
Mid-Ebb
Mid-Ebb
Mid-Ebb
Mid-Ebb
Mid-Ebb
Mid-Ebb
Mid-Ebb
Mid-Ebb
Mid-Ebb
Mid-Ebb
Mid-Ebb
Mid-Ebb
Mid-Ebb
Mid-Ebb
Mid-Ebb
Mid-Ebb
Mid-Ebb
Mid-Ebb
Mid-Ebb
Mid-Ebb
Mid-Ebb
Mid-Ebb
Mid-Ebb
Mid-Ebb
Mid-Ebb
Mid-Ebb
Mid-Ebb
Mid-Ebb
Mid-Ebb
Mid-Ebb
Mid-Ebb
Mid-Ebb
Mid-Ebb
Mid-Ebb
Mid-Ebb
Mid-Ebb
Mid-Ebb
Mid-Ebb
Mid-Ebb
Mid-Ebb
Mid-Ebb
Mid-Ebb
Mid-Ebb
Mid-Ebb
Mid-Ebb
Mid-Ebb
Mid-Ebb
Mid-Ebb
Mid-Ebb
Mid-Ebb
Mid-Ebb
Mid-Ebb
Mid-Ebb
Mid-Ebb
Mid-Ebb
Mid-Ebb
Mid-Ebb
Mid-Ebb
Mid-Ebb
Mid-Ebb
Mid-Ebb
Mid-Ebb
Mid-Ebb
Mid-Ebb
Mid-Ebb
Mid-Ebb
Mid-Ebb
Mid-Ebb
Mid-Ebb
Mid-Ebb
Mid-Ebb
Mid-Ebb
Mid-Ebb
Mid-Ebb
Mid-Ebb
Mid-Ebb
Mid-Ebb
Mid-Ebb
Mid-Ebb
Mid-Ebb
Mid-Ebb
Mid-Ebb
Mid-Ebb
Mid-Ebb
Mid-Ebb
Mid-Ebb
Mid-Ebb
Mid-Ebb
Mid-Ebb
Mid-Ebb
Mid-Ebb
Mid-Ebb
Mid-Ebb
Mid-Ebb
Mid-Ebb
Mid-Ebb
Mid-Ebb
Mid-Ebb
Mid-Ebb
Mid-Ebb
Mid-Ebb
Mid-Ebb
Mid-Ebb
Mid-Ebb
Mid-Ebb
Mid-Ebb
Mid-Ebb
Mid-Ebb
Mid-Ebb
Mid-Ebb
Mid-Ebb
Mid-Ebb
Mid-Ebb
Mid-Ebb
Mid-Ebb
Mid-Ebb
Mid-Ebb
Mid-Ebb
Mid-Ebb
Mid-Ebb
Mid-Ebb
Mid-Ebb
Mid-Ebb
Mid-Ebb
Mid-Ebb
Mid-Ebb
Mid-Ebb
Mid-Ebb
Mid-Ebb
Mid-Ebb
Mid-Ebb
Mid-Ebb
Mid-Ebb
Mid-Ebb
Mid-Ebb
Mid-Ebb
Mid-Ebb
Mid-Ebb
Mid-Ebb
Mid-Ebb
Mid-Ebb
Mid-Ebb
Mid-Ebb
Mid-Ebb
Mid-Ebb
Mid-Ebb
Mid-Ebb
Mid-Ebb
Mid-Ebb
Mid-Ebb
Mid-Ebb
Mid-Ebb
Mid-Ebb
Mid-Ebb
Mid-Ebb
Mid-Ebb
Mid-Ebb
Mid-Ebb
Mid-Ebb
Mid-Ebb
Mid-Ebb
Mid-Ebb
Mid-Ebb
Mid-Ebb
Mid-Ebb
Mid-Ebb
Mid-Ebb
Mid-Ebb
Mid-Ebb
Mid-Ebb
Mid-Ebb
Mid-Ebb
Mid-Ebb
Mid-Ebb
Mid-Ebb
Mid-Ebb
Mid-Ebb
Mid-Ebb
Mid-Ebb
Mid-Ebb
Mid-Ebb
Mid-Ebb
Mid-Ebb
Mid-Ebb
Mid-Ebb
Mid-Ebb
Mid-Ebb
Mid-Ebb
Mid-Ebb
Mid-Ebb
Mid-Ebb
Mid-Ebb
Mid-Ebb
Mid-Ebb</th> <th>Weather Condition Fine F</th> <th>CS2(A) CS(M)5 SS ISS ISS ISS ISS ISS ISS ISS(N) ISR(N) ISR(N)</th> <th>$\begin{array}{l} 10:26.57\\ 08:02:56\\ 08:03:43\\ 08:03:26\\ 08:03:26\\ 08:03:26\\ 08:03:24\\ 08:03:24\\ 08:03:24\\ 08:03:24\\ 08:03:24\\ 08:03:24\\ 08:03:24\\ 15:58:25\\$</th> <th>Depth,
m
5.7
5.7
1.0
6.2
11.4
11.4
1.0
6.2
11.4
1.0
4.4
4.4
4.4
4.4
4.4
4.4
4.4
4.4
1.0
1.0
1.0
4.4
4.7
7.7
7.7
7.7
7.7
7.7
1.0
1.0
2.2
2.2
1.0
1.0
2.3
2.3
1.0
1.0
2.2
2.5
2.5
1.0
1.0
2.5
2.5
2.5
1.0
1.0
2.2
2.5
2.5
1.0
1.0
2.2
2.5
2.5
2.5
2.9
4.1
1.0
1.0
2.2
2.5
2.5
1.0
1.0
1.0
2.2
2.5
2.5
1.0
1.0
1.0
2.2
2.5
1.0
1.0
1.0
2.2
2.5
1.0
1.0
1.0
1.0
2.2
2.5
1.0
1.0
1.0
2.2
2.5
1.0
1.0
1.0
2.2
2.5
1.0
1.0
1.0
2.2
2.5
1.0
1.0
1.0
2.2
2.5
1.0
1.0
1.0
2.2
2.5
1.0
1.0
1.0
2.2
2.5
1.0
1.0
1.0
2.2
2.5
1.0
1.0
1.0
2.2
2.5
1.0
1.0
2.2
2.5
1.0
1.0
2.2
2.5
1.0
1.0
2.2
2.5
1.0
1.0
2.2
2.5
1.0
1.0
2.2
2.5
1.0
1.0
2.2
2.5
1.0
1.0
2.2
2.5
1.0
1.0
2.2
2.5
1.0
1.0
2.2
2.5
2.5
1.0
1.0
2.2
2.5
2.5
1.0
1.0
2.2
2.5
2.5
1.0
1.0
2.2
2.5
2.5
1.0
1.0
2.2
2.5
2.5
1.0
1.0
2.2
2.5
2.5
1.0
1.0
2.2
2.5
2.5
1.0
1.0
2.2
2.5
2.5
2.5
1.0
1.0
2.2
2.5
2.5
2.5
2.5
2.5
2.5
2.5
2.5
2.5</th> <th>Level Level Code Bottom 3 3 Surface 1 3 Surface 1 3 Middle 2 8 Bottom 3 3 Surface 1 3 Surface 1 3 Surface 1 3 Middle 2 3 Bottom 3 3 Surface 1 3 Bottom 3 3</th> <th>2
1
2
1
2
1
2
1
2
1
2
1
2
1
2
1
2
2
1
1
2
2
1
1
2
2
1
1
2
2
1
1
2
2
1
1
2
2
1
1
2
2
1
1
2
2
1
1
2
2
1
1
2
2
1
1
2
2
1
1
2
2
1
1
2
2
1
1
2
2
1
1
2
2
1
1
2
2
1
1
2
2
1
1
2
2
1
1
2
2
1
1
2
2
1
1
2
2
1
1
2
2
1
1
2
2
1
1
2
2
1
1
2
2
1
1
2
2
1
1
2
2
1
1
2
2
1
1
2
2
1
1
2
2
1
1
2
2
1
1
2
2
1
1
2
2
1
1
2
2
1
1
2
2
1
1
2
2
1
1
2
2
1
1
2
2
1
1
2
2
1
1
2
2
1
1
2
2
1
1
2
2
1
1
2
2
1
1
2
2
1
1
2
2
1
1
2
2
1
1
2
2
1
1
2
2
1
1
2
2
1
1
2
2
1
1
2
2
1
1
2
2
1
1
2
2
1
1
2
2
1
1
2
2
1
1
2
2
1
1
2
2
1
1
2
2
1
1
2
2
1
1
2
2
1
1
2
2
1
1
2
2
1
1
2
2
1
1
2
2
1
1
2
2
1
1
2
2
1
1
2
2
1
1
2
2
1
1
2
2
1
1
2
2
1
1
2
2
1
1
2
2
1
1
2
2
1
1
2
2
1
1
2
2
1
1
2
2
1
1
2
2
1
1
2
2
1
1
2
2
1
1
2
2
1
1
2
2
1
1
2
2
1
1
2
2
1
1
2
2
1
2
1
2
2
1
2
2
1
2
2
1
2
2
1
2
2
1
2
2
2
1
2
2
2
1
2
2
2
2
2
2
2
2
2
2
2
2
2</th> <th>Temperature, "C
17.82
18.05
18.07
17.77
17.77
17.77
18.23
18.26
18.04
18.05
18.04
18.05
18.04
18.05
18.24
18.25
18.25
18.25
18.21
18.26
18.27
18.26
18.27
18.26
18.29
18.27
18.23
18.20
18.29
18.27
18.20
18.29
18.27
17.93
17.93
17.93
17.93
18.29
18.27
18.24
18.29
18.27
18.24
18.29
18.27
18.24
18.29
18.27
18.24
18.29
18.27
18.24
18.29
18.27
18.24
18.29
18.27
18.24
18.29
18.27
18.24
18.29
18.27
18.24
18.29
18.27
18.24
18.29
18.27
18.24
18.29
18.27
18.29
18.27
17.93
17.93
18.29
18.27
18.24
18.29
18.27
18.29
18.27
18.29
18.27
18.29
18.27
18.29
18.27
18.29
18.27
17.93
18.29
18.27
18.29
18.27
17.93
18.29
18.27
17.93
18.29
18.27
17.93
18.29
18.27
17.93
18.29
18.27
17.93
18.27
17.93
18.27
17.93
18.27
17.93
18.27
17.93
18.27
17.93
18.27
17.93
18.27
17.93
18.27
17.93
18.27
17.93
18.27
17.93
18.27
17.93
18.27
17.93
18.27
17.93
18.27
17.93
18.27
17.93
18.27
17.93
18.27
17.93
18.27
17.93
18.27
17.93
18.27
17.93
18.27
17.93
18.29
18.27
17.93
18.27
17.93
18.29
18.27
17.93
18.27
17.93
18.27
17.93
18.29
18.27
17.93
18.29
18.27
17.93
18.29
18.29
18.27
17.93
18.29
18.29
18.27
17.93
18.29
18.27
17.93
18.29
18.27
17.93
18.29
18.27
17.93
18.29
18.27
17.93
18.29
18.27
18.29
18.27
18.29
18.27
17.93
18.29
18.27
18.29
18.27
18.29
18.27
18.29
18.27
18.29
18.27
18.29
18.27
18.29
18.27
18.29
18.27
18.29
18.27
18.29
18.27
18.29
18.27
18.29
18.27
18.29
18.27
18.29
18.27
18.29
18.27
18.29
18.27
18.29
18.27
18.29
18.27
18.29
18.27
18.29
18.27
18.29
18.27
18.24
18.29
18.27
18.24
18.29
18.27
18.24
18.29
18.27
18.24
18.29
18.27
18.24
18.24
18.29
18.27
18.24
18.24
18.24
18.24
18.24
18.24
18.24
18.27
18.27
18.24
18.27
18.27
18.24
18.27
18.27
18.27
18.27
18.27
18.27
18.27
18.27
18.27
18.27
18.27
18.27
18.27
18.27
18.27
18.27
18.27
18.27
18.27
18.27
18.27
18.27
18.27
18.27
18.27
18.27
18.27
18.27
18.27
18.27
18.27
18.27
18.27
18.27
18.27
18.27
18.27
18.27
18.27
18.27
18.27
18.27
18.27
18.27
18.27
18.27
18.27
18.27
18.27
18.27
18.27
18.27
18.27
18.27
18.27
18.27
18.27
18.27
18.27
18.27
18.27
18.27
18.27
18.27
19.27
19.27
19.27
19.27
19.27
19.27
19.27
19</th> <th>PH
8.09
8.09
8.09
8.07
8.06
8.06
8.06
8.05
8.06
8.05
8.09
8.06
8.06
8.06
8.06
8.06
8.06
8.06
8.06</th> <th>Selinity,
pp1
33.13
32.17
33.51
33.48
33.73
33.48
33.71
32.11
32.11
32.11
32.11
32.11
32.11
32.11
32.11
32.11
32.11
32.11
32.12
32.12
32.12
32.12
32.12
32.12
32.12
32.12
32.12
32.12
32.12
32.12
32.12
32.12
32.12
32.12
32.12
32.12
32.12
32.12
32.12
32.12
32.12
32.12
32.12
32.12
32.12
32.12
32.12
32.12
32.12
32.12
32.12
32.12
32.12
32.12
32.12
32.12
32.12
32.12
32.12
32.12
32.12
32.12
32.12
32.12
32.12
32.12
32.12
32.12
32.12
32.12
32.12
32.12
32.12
32.12
32.12
32.12
32.12
32.12
32.12
32.12
32.12
32.12
32.12
32.12
32.12
32.12
32.12
32.12
32.12
32.12
32.12
32.12
32.12
32.12
32.12
32.12
32.12
32.12
32.12
32.12
32.12
32.12
32.12
32.12
32.12
32.12
32.12
32.12
32.12
32.12
32.12
32.12
32.12
32.12
32.12
32.12
32.12
32.12
32.12
32.12
32.12
32.12
32.12
32.12
32.12
32.12
32.12
32.12
32.12
32.12
32.12
32.12
32.12
32.12
32.12
32.12
32.12
32.12
32.12
32.12
32.12
32.12
32.12
32.12
32.12
32.12
32.12
32.12
32.12
32.12
32.12
32.12
32.12
32.12
32.12
32.12
32.12
32.12
32.12
32.12
32.12
32.12
32.12
32.12
32.12
32.12
32.12
32.12
32.12
32.12
32.12
32.12
32.12
32.12
32.12
32.12
32.12
32.12
32.12
32.12
32.12
32.12
32.12
32.12
32.12
32.12
32.12
32.12
32.12
32.12
32.12
32.12
32.12
32.12
32.12
32.12
32.12
32.12
32.12
32.12
32.12
32.12
32.12
32.12
32.12
32.12
32.12
32.12
32.12
32.12
32.12
32.12
32.12
32.12
32.12
32.12
32.12
32.12
32.12
32.12
32.12
32.12
32.12
32.12
32.12
32.12
32.12
32.12
32.12
32.12
32.12
32.12
32.12
32.12
32.12
32.12
32.12
32.24
32.25
32.25
32.25
32.25
32.25
32.25
32.25
32.25
32.25
32.25
32.25
32.25
32.25
32.25
32.25
32.25
32.25
32.25
32.25
32.25
32.25
32.25
32.25
32.25
32.25
32.25
32.25
32.25
32.25
32.25
32.25
32.25
32.25
32.25
32.25
32.25
32.25
32.25
32.25
32.25
32.25
32.25
32.25
32.25
32.25
32.25
32.25
32.25
32.25
32.25
32.25
32.25
32.25
32.25
32.25
32.25
32.25
32.25
32.25
32.25
32.25
32.25
32.25
32.25
32.25
32.25
32.25
32.25
32.25
32.25
32.25
32.25
32.25
32.25
32.25
32.25
32.25
32.25
32.25
32.25
32.25
32.25
32.25
32.25
32.25
32.25
32.25
32.25
32.25
32.25
32.25
32.25
32.25
32.25
32.25
32.25
32.25
32.25
32.25
32.25
32.2</th> <th>$\begin{array}{c} 87.80\\ 90.40\\ 90.90\\ 87.90\\ 88.40\\ 91.90\\ 90.50\\ 90$</th> <th>$\begin{array}{c} 6.1\\ 6.4\\ 6.4\\ 6.4\\ 6.2\\ 6.0\\ 6.1\\ 6.5\\ 6.5\\ 6.5\\ 6.5\\ 6.5\\ 6.4\\ 6.4\\ 6.4\\ 6.4\\ 6.4\\ 6.4\\ 6.4\\ 6.7\\ 6.7\\ 6.6\\ 6.5\\ 6.7\\ 6.6\\ 6.5\\ 6.5\\ 6.5\\ 6.5\\ 6.5\\ 6.5\\ 6.5$</th> <th>Turbality, NTU
2.7
2.2
2.1
2.4
2.4
2.5
2.5
2.5
2.5
2.5
2.8
3.0
3.0
2.5
2.8
3.0
3.0
2.5
2.8
3.0
3.0
2.5
2.9
3.0
2.2
2.4
2.6
2.5
2.9
3.0
2.2
2.4
2.6
2.5
2.7
2.2
2.4
2.6
2.5
2.5
2.5
2.5
2.5
2.5
2.5
2.5
2.5
2.5</th> <th>$\begin{array}{c} 12.5\\ 12.5\\ 16.4\\ 16.4\\ 18.8\\ 14.9\\ 13.1\\ 14.3\\ 14.3\\ 14.3\\ 14.3\\ 14.3\\ 14.3\\ 14.3\\ 14.3\\ 14.3\\ 14.3\\ 14.3\\ 14.3\\ 14.3\\ 14.3\\ 14.3\\ 14.3\\ 14.5\\ 15.1\\ 15.1\\ 15.1\\ 14.5\\$</th> | //2011/03
//2011/03
//2011/03
//2011/03
//2011/03
//2011/03
//2011/03
//2011/03
//2011/03
//2011/03
//2011/03
//2011/03
//2011/03
//2011/03
//2011/03
//2011/03
//2011/03
//2011/03
//2011/03
//2011/03
//2011/03
//2011/03
//2011/03
//2011/03
//2011/03
//2011/03
//2011/03
//2011/03
//2011/03
//2011/03
//2011/03
//2011/03
//2011/03
//2011/03
//2011/03
//2011/03
//2011/03
//2011/03
//2011/03
//2011/03
//2011/03
//2011/03
//2011/03
//2011/03
//2011/03
//2011/03
//2011/03
//2011/03
//2011/03
//2011/03
//2011/03
//2011/03
//2011/03
//2011/03
//2011/03
//2011/03
//2011/03
//2011/03
//2011/03
//2011/03
//2011/03
//2011/03
//2011/03
//2011/03
//2011/03
//2011/03
//2011/03
//2011/03
//2011/03
//2011/03
//2011/03
 | Date (wyy-mm-cb)
2025-03-03
2025-03-03
2025-03-03
2025-03-03
2025-03-03
2025-03-03
2025-03-03
2025-03-03
2025-03-03
2025-03-03
2025-03-05
2025-03-05
2025-03-05
2025-03-05
2025-03-05
2025-03-05
2025-03-05
2025-03-05
2025-03-05
2025-03-05
2025-03-05
2025-03-05
2025-03-05
2025-03-05
2025-03-05
2025-03-05
2025-03-05
2025-03-05
2025-03-05
2025-03-05
2025-03-05
2025-03-05
2025-03-05
2025-03-05
2025-03-05
2025-03-05
2025-03-05
2025-03-05
2025-03-05
2025-03-05
2025-03-05
2025-03-05
2025-03-05
2025-03-05
2025-03-05
2025-03-05
2025-03-05
2025-03-05
2025-03-05
2025-03-05
2025-03-05
2025-03-05
2025-03-05
2025-03-05
2025-03-05
2025-03-05
2025-03-05
2025-03-05
2025-03-05
2025-03-05
2025-03-05
2025-03-05
2025-03-05
2025-03-05
2025-03-05
2025-03-05
2025-03-05
2025-03-05
2025-03-05
2025-03-05
2025-03-05
2025-03-05
2025-03-05
2025-03-05
2025-03-05
2025-03-05
2025-03-05
2025-03-05
2025-03-05
2025-03-05
2025-03-05
2025-03-05
2025-03-05
2025-03-05
2025-03-05
2025-03-05
2025-03-05
2025-03-05
2025-03-05
2025-03-05
2025-03-05
2025-03-05
2025-03-05
2025-03-05
2025-03-05
2025-03-05
2025-03-05
2025-03-05
2025-03-05
2025-03-05
2025-03-05
2025-03-05
2025-03-05
2025-03-05
2025-03-05
2025-03-05
2025-03-05
2025-03-05
2025-03-05
2025-03-05
2025-03-05
2025-03-05
2025-03-05
2025-03-05
2025-03-05
2025-03-05
2025-03-05
2025-03-05
2025-03-05
2025-03-05
2025-03-05
2025-03-05
2025-03-05
2025-03-05
2025-03-05
2025-03-05
2025-03-05
2025-03-05
2025-03-05
2025-03-05
2025-03-05
2025-03-05
2025-03-05
2025-03-05
2025-03-05
2025-03-05
2025-03-05
2025-03-05
2025-03-05
2025-03-05
2025-03-05
2025-03-05
2025-03-05
2025-03-05
2025-03-05
2025-03-05
2025-03-05
2025-03-05
2025-03-05
2025-03-05
2025-03-05
2025-03-05
2025-03-05
2025-03-05
2025-03-05
2025-03-05
2025-03-05
2025-03-05
2025-03-05
2025-03-05
2025-03-05
2025-03-05
2025-03-05
2025-03-05
2025-03-05
2025-03-05
2025-03-05
2025-03-05
2025-03-05
2025-03-05
2025-03-05
2025-03-05
2025-03-05
2025-03-05
2025-03-05
2025-03-05
2025-03-05
2025-03-05
2025-03-05
2025-03-05
2025-03-05
2025-03-05
2025-03-05
2025-03-05
2025- | Mid-Flood
Mid-Flood
Mid-Flood
Mid-Flood
Mid-Flood
Mid-Flood
Mid-Flood
Mid-Flood
Mid-Flood
Mid-Flood
Mid-Ebb
Mid-Ebb
Mid-Ebb
Mid-Ebb
Mid-Ebb
Mid-Ebb
Mid-Ebb
Mid-Ebb
Mid-Ebb
Mid-Ebb
Mid-Ebb
Mid-Ebb
Mid-Ebb
Mid-Ebb
Mid-Ebb
Mid-Ebb
Mid-Ebb
Mid-Ebb
Mid-Ebb
Mid-Ebb
Mid-Ebb
Mid-Ebb
Mid-Ebb
Mid-Ebb
Mid-Ebb
Mid-Ebb
Mid-Ebb
Mid-Ebb
Mid-Ebb
Mid-Ebb
Mid-Ebb
Mid-Ebb
Mid-Ebb
Mid-Ebb
Mid-Ebb
Mid-Ebb
Mid-Ebb
Mid-Ebb
Mid-Ebb
Mid-Ebb
Mid-Ebb
Mid-Ebb
Mid-Ebb
Mid-Ebb
Mid-Ebb
Mid-Ebb
Mid-Ebb
Mid-Ebb
Mid-Ebb
Mid-Ebb
Mid-Ebb
Mid-Ebb
Mid-Ebb
Mid-Ebb
Mid-Ebb
Mid-Ebb
Mid-Ebb
Mid-Ebb
Mid-Ebb
Mid-Ebb
Mid-Ebb
Mid-Ebb
Mid-Ebb
Mid-Ebb
Mid-Ebb
Mid-Ebb
Mid-Ebb
Mid-Ebb
Mid-Ebb
Mid-Ebb
Mid-Ebb
Mid-Ebb
Mid-Ebb
Mid-Ebb
Mid-Ebb
Mid-Ebb
Mid-Ebb
Mid-Ebb
Mid-Ebb
Mid-Ebb
Mid-Ebb
Mid-Ebb
Mid-Ebb
Mid-Ebb
Mid-Ebb
Mid-Ebb
Mid-Ebb
Mid-Ebb
Mid-Ebb
Mid-Ebb
Mid-Ebb
Mid-Ebb
Mid-Ebb
Mid-Ebb
Mid-Ebb
Mid-Ebb
Mid-Ebb
Mid-Ebb
Mid-Ebb
Mid-Ebb
Mid-Ebb
Mid-Ebb
Mid-Ebb
Mid-Ebb
Mid-Ebb
Mid-Ebb
Mid-Ebb
Mid-Ebb
Mid-Ebb
Mid-Ebb
Mid-Ebb
Mid-Ebb
Mid-Ebb
Mid-Ebb
Mid-Ebb
Mid-Ebb
Mid-Ebb
Mid-Ebb
Mid-Ebb
Mid-Ebb
Mid-Ebb
Mid-Ebb
Mid-Ebb
Mid-Ebb
Mid-Ebb
Mid-Ebb
Mid-Ebb
Mid-Ebb
Mid-Ebb
Mid-Ebb
Mid-Ebb
Mid-Ebb
Mid-Ebb
Mid-Ebb
Mid-Ebb
Mid-Ebb
Mid-Ebb
Mid-Ebb
Mid-Ebb
Mid-Ebb
Mid-Ebb
Mid-Ebb
Mid-Ebb
Mid-Ebb
Mid-Ebb
Mid-Ebb
Mid-Ebb
Mid-Ebb
Mid-Ebb
Mid-Ebb
Mid-Ebb
Mid-Ebb
Mid-Ebb
Mid-Ebb
Mid-Ebb
Mid-Ebb
Mid-Ebb
Mid-Ebb
Mid-Ebb
Mid-Ebb
Mid-Ebb
Mid-Ebb
Mid-Ebb
Mid-Ebb
Mid-Ebb
Mid-Ebb
Mid-Ebb
Mid-Ebb
Mid-Ebb
Mid-Ebb
Mid-Ebb
Mid-Ebb
Mid-Ebb
Mid-Ebb
Mid-Ebb
Mid-Ebb
Mid-Ebb
Mid-Ebb
Mid-Ebb
Mid-Ebb
Mid-Ebb
Mid-Ebb
Mid-Ebb
Mid-Ebb
Mid-Ebb
Mid-Ebb
Mid-Ebb
Mid-Ebb
Mid-Ebb
Mid-Ebb
Mid-Ebb
Mid-Ebb
Mid-Ebb
Mid-Ebb
Mid-Ebb
Mid-Ebb
Mid-Ebb
Mid-Ebb
Mid-Ebb
Mid-Ebb
Mid-Ebb
Mid-Ebb

 | Weather Condition Fine F | CS2(A) CS(M)5 SS ISS ISS ISS ISS ISS ISS ISS(N) ISR(N)
 | $\begin{array}{l} 10:26.57\\ 08:02:56\\ 08:03:43\\ 08:03:26\\ 08:03:26\\ 08:03:26\\ 08:03:24\\ 08:03:24\\ 08:03:24\\ 08:03:24\\ 08:03:24\\ 08:03:24\\ 08:03:24\\ 15:58:25\\$ | Depth, m
5.7
5.7
1.0
6.2
11.4
11.4
1.0
6.2
11.4
1.0
4.4
4.4
4.4
4.4
4.4
4.4
4.4
4.4
1.0
1.0
1.0
4.4
4.7
7.7
7.7
7.7
7.7
7.7
1.0
1.0
2.2
2.2
1.0
1.0
2.3
2.3
1.0
1.0
2.2
2.5
2.5
1.0
1.0
2.5
2.5
2.5
1.0
1.0
2.2
2.5
2.5
1.0
1.0
2.2
2.5
2.5
2.5
2.9
4.1
1.0
1.0
2.2
2.5
2.5
1.0
1.0
1.0
2.2
2.5
2.5
1.0
1.0
1.0
2.2
2.5
1.0
1.0
1.0
2.2
2.5
1.0
1.0
1.0
1.0
2.2
2.5
1.0
1.0
1.0
2.2
2.5
1.0
1.0
1.0
2.2
2.5
1.0
1.0
1.0
2.2
2.5
1.0
1.0
1.0
2.2
2.5
1.0
1.0
1.0
2.2
2.5
1.0
1.0
1.0
2.2
2.5
1.0
1.0
1.0
2.2
2.5
1.0
1.0
1.0
2.2
2.5
1.0
1.0
2.2
2.5
1.0
1.0
2.2
2.5
1.0
1.0
2.2
2.5
1.0
1.0
2.2
2.5
1.0
1.0
2.2
2.5
1.0
1.0
2.2
2.5
1.0
1.0
2.2
2.5
1.0
1.0
2.2
2.5
1.0
1.0
2.2
2.5
2.5
1.0
1.0
2.2
2.5
2.5
1.0
1.0
2.2
2.5
2.5
1.0
1.0
2.2
2.5
2.5
1.0
1.0
2.2
2.5
2.5
1.0
1.0
2.2
2.5
2.5
1.0
1.0
2.2
2.5
2.5
1.0
1.0
2.2
2.5
2.5
2.5
1.0
1.0
2.2
2.5
2.5
2.5
2.5
2.5
2.5
2.5
2.5
2.5 | Level Level Code Bottom 3 3 Surface 1 3 Surface 1 3 Middle 2 8 Bottom 3 3 Surface 1 3 Surface 1 3 Surface 1 3 Middle 2 3 Bottom 3 3 Surface 1 3 Bottom 3 3
 | 2
1
2
1
2
1
2
1
2
1
2
1
2
1
2
1
2
2
1
1
2
2
1
1
2
2
1
1
2
2
1
1
2
2
1
1
2
2
1
1
2
2
1
1
2
2
1
1
2
2
1
1
2
2
1
1
2
2
1
1
2
2
1
1
2
2
1
1
2
2
1
1
2
2
1
1
2
2
1
1
2
2
1
1
2
2
1
1
2
2
1
1
2
2
1
1
2
2
1
1
2
2
1
1
2
2
1
1
2
2
1
1
2
2
1
1
2
2
1
1
2
2
1
1
2
2
1
1
2
2
1
1
2
2
1
1
2
2
1
1
2
2
1
1
2
2
1
1
2
2
1
1
2
2
1
1
2
2
1
1
2
2
1
1
2
2
1
1
2
2
1
1
2
2
1
1
2
2
1
1
2
2
1
1
2
2
1
1
2
2
1
1
2
2
1
1
2
2
1
1
2
2
1
1
2
2
1
1
2
2
1
1
2
2
1
1
2
2
1
1
2
2
1
1
2
2
1
1
2
2
1
1
2
2
1
1
2
2
1
1
2
2
1
1
2
2
1
1
2
2
1
1
2
2
1
1
2
2
1
1
2
2
1
1
2
2
1
1
2
2
1
1
2
2
1
1
2
2
1
1
2
2
1
1
2
2
1
1
2
2
1
1
2
2
1
1
2
2
1
1
2
2
1
1
2
2
1
1
2
2
1
1
2
2
1
1
2
2
1
1
2
2
1
1
2
2
1
1
2
2
1
1
2
2
1
1
2
2
1
1
2
2
1
1
2
2
1
1
2
2
1
2
1
2
2
1
2
2
1
2
2
1
2
2
1
2
2
1
2
2
2
1
2
2
2
1
2
2
2
2
2
2
2
2
2
2
2
2
2 | Temperature,
"C
17.82
18.05
18.07
17.77
17.77
17.77
18.23
18.26
18.04
18.05
18.04
18.05
18.04
18.05
18.24
18.25
18.25
18.25
18.21
18.26
18.27
18.26
18.27
18.26
18.29
18.27
18.23
18.20
18.29
18.27
18.20
18.29
18.27
17.93
17.93
17.93
17.93
18.29
18.27
18.24
18.29
18.27
18.24
18.29
18.27
18.24
18.29
18.27
18.24
18.29
18.27
18.24
18.29
18.27
18.24
18.29
18.27
18.24
18.29
18.27
18.24
18.29
18.27
18.24
18.29
18.27
18.24
18.29
18.27
18.24
18.29
18.27
18.29
18.27
17.93
17.93
18.29
18.27
18.24
18.29
18.27
18.29
18.27
18.29
18.27
18.29
18.27
18.29
18.27
18.29
18.27
17.93
18.29
18.27
18.29
18.27
17.93
18.29
18.27
17.93
18.29
18.27
17.93
18.29
18.27
17.93
18.29
18.27
17.93
18.27
17.93
18.27
17.93
18.27
17.93
18.27
17.93
18.27
17.93
18.27
17.93
18.27
17.93
18.27
17.93
18.27
17.93
18.27
17.93
18.27
17.93
18.27
17.93
18.27
17.93
18.27
17.93
18.27
17.93
18.27
17.93
18.27
17.93
18.27
17.93
18.27
17.93
18.27
17.93
18.27
17.93
18.29
18.27
17.93
18.27
17.93
18.29
18.27
17.93
18.27
17.93
18.27
17.93
18.29
18.27
17.93
18.29
18.27
17.93
18.29
18.29
18.27
17.93
18.29
18.29
18.27
17.93
18.29
18.27
17.93
18.29
18.27
17.93
18.29
18.27
17.93
18.29
18.27
17.93
18.29
18.27
18.29
18.27
18.29
18.27
17.93
18.29
18.27
18.29
18.27
18.29
18.27
18.29
18.27
18.29
18.27
18.29
18.27
18.29
18.27
18.29
18.27
18.29
18.27
18.29
18.27
18.29
18.27
18.29
18.27
18.29
18.27
18.29
18.27
18.29
18.27
18.29
18.27
18.29
18.27
18.29
18.27
18.29
18.27
18.29
18.27
18.29
18.27
18.24
18.29
18.27
18.24
18.29
18.27
18.24
18.29
18.27
18.24
18.29
18.27
18.24
18.24
18.29
18.27
18.24
18.24
18.24
18.24
18.24
18.24
18.24
18.27
18.27
18.24
18.27
18.27
18.24
18.27
18.27
18.27
18.27
18.27
18.27
18.27
18.27
18.27
18.27
18.27
18.27
18.27
18.27
18.27
18.27
18.27
18.27
18.27
18.27
18.27
18.27
18.27
18.27
18.27
18.27
18.27
18.27
18.27
18.27
18.27
18.27
18.27
18.27
18.27
18.27
18.27
18.27
18.27
18.27
18.27
18.27
18.27
18.27
18.27
18.27
18.27
18.27
18.27
18.27
18.27
18.27
18.27
18.27
18.27
18.27
18.27
18.27
18.27
18.27
18.27
18.27
18.27
18.27
19.27
19.27
19.27
19.27
19.27
19.27
19.27
19 | PH
8.09
8.09
8.09
8.07
8.06
8.06
8.06
8.05
8.06
8.05
8.09
8.06
8.06
8.06
8.06
8.06
8.06
8.06
8.06 | Selinity, pp1
33.13
32.17
33.51
33.48
33.73
33.48
33.71
32.11
32.11
32.11
32.11
32.11
32.11
32.11
32.11
32.11
32.11
32.11
32.12
32.12
32.12
32.12
32.12
32.12
32.12
32.12
32.12
32.12
32.12
32.12
32.12
32.12
32.12
32.12
32.12
32.12
32.12
32.12
32.12
32.12
32.12
32.12
32.12
32.12
32.12
32.12
32.12
32.12
32.12
32.12
32.12
32.12
32.12
32.12
32.12
32.12
32.12
32.12
32.12
32.12
32.12
32.12
32.12
32.12
32.12
32.12
32.12
32.12
32.12
32.12
32.12
32.12
32.12
32.12
32.12
32.12
32.12
32.12
32.12
32.12
32.12
32.12
32.12
32.12
32.12
32.12
32.12
32.12
32.12
32.12
32.12
32.12
32.12
32.12
32.12
32.12
32.12
32.12
32.12
32.12
32.12
32.12
32.12
32.12
32.12
32.12
32.12
32.12
32.12
32.12
32.12
32.12
32.12
32.12
32.12
32.12
32.12
32.12
32.12
32.12
32.12
32.12
32.12
32.12
32.12
32.12
32.12
32.12
32.12
32.12
32.12
32.12
32.12
32.12
32.12
32.12
32.12
32.12
32.12
32.12
32.12
32.12
32.12
32.12
32.12
32.12
32.12
32.12
32.12
32.12
32.12
32.12
32.12
32.12
32.12
32.12
32.12
32.12
32.12
32.12
32.12
32.12
32.12
32.12
32.12
32.12
32.12
32.12
32.12
32.12
32.12
32.12
32.12
32.12
32.12
32.12
32.12
32.12
32.12
32.12
32.12
32.12
32.12
32.12
32.12
32.12
32.12
32.12
32.12
32.12
32.12
32.12
32.12
32.12
32.12
32.12
32.12
32.12
32.12
32.12
32.12
32.12
32.12
32.12
32.12
32.12
32.12
32.12
32.12
32.12
32.12
32.12
32.12
32.12
32.12
32.12
32.12
32.12
32.12
32.12
32.12
32.12
32.12
32.12
32.12
32.12
32.12
32.12
32.12
32.12
32.12
32.12
32.12
32.12
32.12
32.12
32.12
32.24
32.25
32.25
32.25
32.25
32.25
32.25
32.25
32.25
32.25
32.25
32.25
32.25
32.25
32.25
32.25
32.25
32.25
32.25
32.25
32.25
32.25
32.25
32.25
32.25
32.25
32.25
32.25
32.25
32.25
32.25
32.25
32.25
32.25
32.25
32.25
32.25
32.25
32.25
32.25
32.25
32.25
32.25
32.25
32.25
32.25
32.25
32.25
32.25
32.25
32.25
32.25
32.25
32.25
32.25
32.25
32.25
32.25
32.25
32.25
32.25
32.25
32.25
32.25
32.25
32.25
32.25
32.25
32.25
32.25
32.25
32.25
32.25
32.25
32.25
32.25
32.25
32.25
32.25
32.25
32.25
32.25
32.25
32.25
32.25
32.25
32.25
32.25
32.25
32.25
32.25
32.25
32.25
32.25
32.25
32.25
32.25
32.25
32.25
32.25
32.25
32.2 | $\begin{array}{c} 87.80\\ 90.40\\ 90.90\\ 87.90\\ 88.40\\ 91.90\\ 90.50\\ 90$ | $\begin{array}{c} 6.1\\ 6.4\\ 6.4\\ 6.4\\ 6.2\\ 6.0\\ 6.1\\ 6.5\\ 6.5\\ 6.5\\ 6.5\\ 6.5\\ 6.4\\ 6.4\\ 6.4\\ 6.4\\ 6.4\\ 6.4\\ 6.4\\ 6.7\\ 6.7\\ 6.6\\ 6.5\\ 6.7\\ 6.6\\ 6.5\\ 6.5\\ 6.5\\ 6.5\\ 6.5\\ 6.5\\ 6.5$ | Turbality, NTU
2.7
2.2
2.1
2.4
2.4
2.5
2.5
2.5
2.5
2.5
2.8
3.0
3.0
2.5
2.8
3.0
3.0
2.5
2.8
3.0
3.0
2.5
2.9
3.0
2.2
2.4
2.6
2.5
2.9
3.0
2.2
2.4
2.6
2.5
2.7
2.2
2.4
2.6
2.5
2.5
2.5
2.5
2.5
2.5
2.5
2.5
2.5
2.5
 | $\begin{array}{c} 12.5\\ 12.5\\ 16.4\\ 16.4\\ 18.8\\ 14.9\\ 13.1\\ 14.3\\ 14.3\\ 14.3\\ 14.3\\ 14.3\\ 14.3\\ 14.3\\ 14.3\\ 14.3\\ 14.3\\ 14.3\\ 14.3\\ 14.3\\ 14.3\\ 14.3\\ 14.3\\ 14.5\\ 15.1\\ 15.1\\ 15.1\\ 14.5\\$ |

---|---
--

--
--|---|---
---|---
---|--|---|---|--
---|--|
| HKLR HY/20 HKLR HY/20 </th <th>[7011]03 [7011]03</th> <th>2025-03-03
2025-03-03
2025-03-03
2025-03-03
2025-03-03
2025-03-03
2025-03-05
2025-03-05
2025-03-05
2025-03-05
2025-03-05
2025-03-05
2025-03-05
2025-03-05
2025-03-05
2025-03-05
2025-03-05
2025-03-05
2025-03-05
2025-03-05
2025-03-05
2025-03-05
2025-03-05
2025-03-05
2025-03-05
2025-03-05
2025-03-05
2025-03-05
2025-03-05
2025-03-05
2025-03-05
2025-03-05
2025-03-05
2025-03-05
2025-03-05
2025-03-05
2025-03-05
2025-03-05
2025-03-05
2025-03-05
2025-03-05
2025-03-05
2025-03-05
2025-03-05
2025-03-05
2025-03-05
2025-03-05
2025-03-05
2025-03-05
2025-03-05
2025-03-05
2025-03-05
2025-03-05
2025-03-05
2025-03-05
2025-03-05
2025-03-05
2025-03-05
2025-03-05
2025-03-05
2025-03-05
2025-03-05
2025-03-05
2025-03-05
2025-03-05
2025-03-05
2025-03-05
2025-03-05
2025-03-05
2025-03-05
2025-03-05
2025-03-05
2025-03-05
2025-03-05
2025-03-05
2025-03-05
2025-03-05
2025-03-05
2025-03-05
2025-03-05
2025-03-05
2025-03-05
2025-03-05
2025-03-05
2025-03-05
2025-03-05
2025-03-05
2025-03-05
2025-03-05
2025-03-05
2025-03-05
2025-03-05
2025-03-05
2025-03-05
2025-03-05
2025-03-05
2025-03-05
2025-03-05
2025-03-05
2025-03-05
2025-03-05
2025-03-05
2025-03-05
2025-03-05
2025-03-05
2025-03-05
2025-03-05
2025-03-05
2025-03-05
2025-03-05
2025-03-05
2025-03-05
2025-03-05
2025-03-05
2025-03-05
2025-03-05
2025-03-05
2025-03-05
2025-03-05
2025-03-05
2025-03-05
2025-03-05
2025-03-05
2025-03-05
2025-03-05
2025-03-05
2025-03-05
2025-03-05
2025-03-05
2025-03-05
2025-03-05
2025-03-05
2025-03-05
2025-03-05
2025-03-05
2025-03-05
2025-03-05
2025-03-05
2025-03-05
2025-03-05
2025-03-05
2025-03-05
2025-03-05
2025-03-05
2025-03-05
2025-03-05
2025-03-05
2025-03-05
2025-03-05
2025-03-05
2025-03-05
2025-03-05
2025-03-05
2025-03-05
2025-03-05
2025-03-05
2025-03-05
2025-03-05
2025-03-05
2025-03-05
2025-03-05
2025-03-05
2025-03-05
2025-03-05
2025-03-05
2025-03-05
2025-03-05
2025-03-05
2025-03-05
2025-03-05
2025-03-05
2025-03-05
2025-03-05
2025-03-05
2025-03-05
2025-03-05
2025-03-05
2025-03-05
2025-03-05
2025-03-05
2025-03-05
2025-03-05
2025-03-05
2025-03-05
2025-03-05
2025-03-05</th> <th>Mid-Flood
Mid-Flood
Mid-Flood
Mid-Flood
Mid-Flood
Mid-Ebo
Mid-Ebb
Mid-Ebb
Mid-Ebb
Mid-Ebb
Mid-Ebb
Mid-Ebb
Mid-Ebb
Mid-Ebb
Mid-Ebb
Mid-Ebb
Mid-Ebb
Mid-Ebb
Mid-Ebb
Mid-Ebb
Mid-Ebb
Mid-Ebb
Mid-Ebb
Mid-Ebb
Mid-Ebb
Mid-Ebb
Mid-Ebb
Mid-Ebb
Mid-Ebb
Mid-Ebb
Mid-Ebb
Mid-Ebb
Mid-Ebb
Mid-Ebb
Mid-Ebb
Mid-Ebb
Mid-Ebb
Mid-Ebb
Mid-Ebb
Mid-Ebb
Mid-Ebb
Mid-Ebb
Mid-Ebb
Mid-Ebb
Mid-Ebb
Mid-Ebb
Mid-Ebb
Mid-Ebb
Mid-Ebb
Mid-Ebb
Mid-Ebb
Mid-Ebb
Mid-Ebb
Mid-Ebb
Mid-Ebb
Mid-Ebb
Mid-Ebb
Mid-Ebb
Mid-Ebb
Mid-Ebb
Mid-Ebb
Mid-Ebb
Mid-Ebb
Mid-Ebb
Mid-Ebb
Mid-Ebb
Mid-Ebb
Mid-Ebb
Mid-Ebb
Mid-Ebb
Mid-Ebb
Mid-Ebb
Mid-Ebb
Mid-Ebb
Mid-Ebb
Mid-Ebb
Mid-Ebb
Mid-Ebb
Mid-Ebb
Mid-Ebb
Mid-Ebb
Mid-Ebb
Mid-Ebb
Mid-Ebb
Mid-Ebb
Mid-Ebb
Mid-Ebb
Mid-Ebb
Mid-Ebb
Mid-Ebb
Mid-Ebb
Mid-Ebb
Mid-Ebb
Mid-Ebb
Mid-Ebb
Mid-Ebb
Mid-Ebb
Mid-Ebb
Mid-Ebb
Mid-Ebb
Mid-Ebb
Mid-Ebb
Mid-Ebb
Mid-Ebb
Mid-Ebb
Mid-Ebb
Mid-Ebb
Mid-Ebb
Mid-Ebb
Mid-Ebb
Mid-Ebb
Mid-Ebb
Mid-Ebb
Mid-Ebb
Mid-Ebb
Mid-Ebb
Mid-Ebb
Mid-Ebb</th> <th>Fine Fine Fine</th> <th>CS(MI)5
CS(MI)5
CS(MI)5
CS(MI)5
SS(MI)5
SS
SS
SS
SS
SS
SS
SS
SS
SS
SS
SS
SS
SS</th> <th>$\begin{array}{c} 08:03:26\\ 08:02:40\\ 08:02:40\\ 08:02:40\\ 08:02:48\\ 15:58:02\\ 15:59:06\\ 15:59:06\\ 15:58:01\\ 15:58:01\\ 15:58:01\\ 15:58:01\\ 16:08:26\\ 10:08:26\\$</th> <th>$\begin{array}{c} 6.2\\ 6.2\\ 11.4\\ 11.4\\ 1.0\\ 1.0\\ 1.0\\ 1.0\\ 1.0\\ 2.2\\ 2.2\\ 1.0\\ 1.0\\ 1.0\\ 2.3\\ 2.3\\ 1.0\\ 1.0\\ 2.9\\ 2.9\\ 1.0\\ 2.9\\ 1.0\\ 2.9\\ 1.0\\ 2.5\\ 1.0\\ 1.0\\ 1.0\\ 2.2\\ 9.4\\ 1.0\\ 1.0\\ 1.0\\ 1.0\\ 1.0\\ 2.3\\ 2.3\\ 1.0\\ 1.0\\ 1.0\\ 1.0\\ 1.0\\ 1.0\\ 1.0\\ 1.0$</th> <th>Middle 2 Middle 2 Bottom 3 Bottom 3 Surface 1 Middle 2 Middle 1 Bottom 3 Surface 1 Bottom 3 Surface 1 Bottom 3 Surface 1 Bottom 3 Surface 1 Middle 2 Bottom 3 Surface 1 Bottom 3 Bottom 3</th> <th>1 2 1</th>
<th>17.77
17.77
17.77
17.77
18.23
18.26
18.06
18.06
18.04
18.07
18.28
18.27
18.27
18.23
18.24
18.24
18.29
18.24
18.29
18.29
18.24
18.29
18.24
18.29
18.29
18.29
18.29
18.29
18.29
18.29
18.29
18.29
18.29
18.24
18.29
18.29
18.29
18.24
18.29
18.24
18.29
18.24
18.29
18.24
18.29
18.24
18.29
18.24
18.29
18.24
18.29
18.29
18.24
18.29
18.24
18.29
18.27
18.29
18.29
18.29
18.29
18.24
18.29
18.29
18.24
18.29
18.29
18.24
18.29
18.29
18.24
18.29
18.24
18.29
18.24
18.29
18.29
18.24
18.29
18.24
18.29
18.24
18.29
18.29
18.24
18.29
18.29
18.24
18.29
18.29
18.29
18.24
18.29
18.29
18.29
18.29
18.29
18.29
18.29
18.29
18.29
18.29
18.29
18.29
18.29
18.29
18.29
18.29
18.29
18.29
18.29
18.29
18.29
18.29
18.29
18.29
18.29
18.29
18.29
18.29
18.29
18.29
18.29
18.29
18.29
18.29
18.29
18.29
18.29
18.29
18.29
18.29
18.29
18.29
18.29
18.29
18.29
18.24
18.29
18.29
18.29
18.29
18.24
18.29
18.29
18.24
18.29
18.29
18.24
18.29
18.24
18.29
18.24
18.29
18.24
18.29
18.24
18.29
18.24
18.29
18.24
18.29
18.24
18.29
18.24
18.29
18.24
18.29
18.24
18.29
18.24
18.29
18.24
18.29
18.24
18.29
18.24
18.29
18.24
18.29
18.24
18.24
18.29
18.24
18.24
18.29
18.24
18.24
18.24
18.29
18.24
18.24
18.24
18.24
18.29
18.24
18.24
18.24
18.24
18.29
18.24
18.24
18.24
18.24
18.24
18.24
18.24
18.24
18.24
18.24
18.24
18.24
18.24
18.24
18.24
18.24
18.24
18.24
18.24
18.24
18.24
18.24
18.24
18.24
18.24
18.24
18.24
18.24
18.24
18.24
18.24
18.24
18.24
18.24
18.24
18.24
18.24
18.24
18.24
18.24
18.24
18.24
18.24
18.24
18.24
18.24
18.24
18.24
18.24
18.24
18.24
18.24
18.24
18.24
18.24
18.24
18.24
18.24
18.24
18.24
18.24
18.24
18.24
18.24
18.24
18.24
18.24
18.24
18.24
18.24
18.24
18.24
18.24
18.24
18.24
18.24
18.24
18.24
18.24
18.24
18.24
18.24
18.24
18.24
18.24
18.24
18.24
18.24
18.24
18.24
18.24
18.24
18</th> <th>8.07
8.06
8.06
8.05
8.09
8.09
8.09
8.07
8.06
8.06
8.06
8.08
8.08
8.08
8.08
8.08</th> <th>33.51
33.48
33.73
33.71
32.11
32.11
32.11
32.11
32.12
33.00
33.00
32.97
32.14
32.12
32.12
32.12
32.12
32.12
32.12
32.12
32.25
32.21
32.25
32.21
32.25
32.21
32.22
32.22
32.22
32.22
32.22
32.22
32.22
32.22
32.22
32.22
32.22
32.22
32.22
32.22
32.22
32.22
32.22
32.22
32.22
32.22
32.22
32.22
32.22
32.22
32.22
32.22
32.22
32.22
32.22
32.22
32.22
32.22
32.22
32.22
32.22
32.22
32.22
32.22
32.22
32.22
32.22
32.22
32.22
32.22
32.22
32.22
32.22
32.22
32.22
32.22
32.22
32.22
32.22
32.22
32.22
32.22
32.22
32.22
32.22
32.22
32.22
32.22
32.22
32.22
32.22
32.22
32.22
32.22
32.22
32.22
32.22
32.22
32.22
32.22
32.22
32.22
32.22
32.22
32.22
32.22
32.22
32.22
32.22
32.22
32.22
32.22
32.22
32.22
32.22
32.22
32.22
32.22
32.22
32.22
32.22
32.22
32.22
32.22
32.22
32.22
32.22
32.22
32.22
32.22
32.22
32.22
32.22
32.22
32.22
32.22
32.22
32.22
32.22
32.22
32.22
32.22
32.22
32.22
32.22
32.22
32.22
32.22
32.22
32.22
32.22
32.22
32.22
32.22
32.22
32.22
32.22
32.22
32.22
32.22
32.22
32.22
32.22
32.22
32.22
32.22
32.22
32.22
32.22
32.22
32.22
32.22
32.22
32.22
32.22
32.22
32.22
32.22
32.22
32.22
32.22
32.22
32.22
32.22
32.22
32.22
32.22
32.22
32.22
32.22
32.22
32.22
32.29
32.29
32.20
32.20
32.20
32.20
32.20
32.20
32.20
32.20
32.20
32.20
32.20
32.20
32.20
32.20
32.20
32.20
32.20
32.20
32.20
32.20
32.20
32.20
32.20
32.20
32.20
32.20
32.20
32.20
32.20
32.20
32.20
32.20
32.20
32.20
32.20
32.20
32.20
32.20
32.20
32.20
32.20
32.20
32.20
32.20
32.20
32.20
32.20
32.20
32.20
32.20
32.20
32.20
32.20
32.20
32.20
32.20
32.20
32.20
32.20
32.20
32.20
32.20
32.20
32.20
32.20
32.20
32.20
32.20
32.20
32.20
32.20
32.20
32.20
32.20
32.20
32.20
32.20
32.20
32.20
32.20
32.20
32.20
32.20
32.20
32.20
32.20
32.20
32.20
32.20
32.20
32.20
32.20
32.20
32.20
32.20
32.20
32.20
32.20
32</th> <th>$\begin{array}{c} 8790\\ 88.40\\ 86.20\\ 86.62\\ 91.80\\ 91.80\\ 90.50\\ 90.10\\ 90.50\\ 90.50\\ 90.50\\ 90.50\\ 90.50\\ 90.50\\ 90.50\\ 90.50\\ 90.50\\ 90.40\\ 90.50\\ 90.40\\ 90.50\\ 90.40\\ 90.80\\ 90.40\\ 90.80\\ 90.40\\ 90.80\\ 90.20\\ 90$</th> <th>$\begin{array}{c} 6.2\\ 6.2\\ 6.0\\ 6.1\\ 6.5\\ 6.5\\ 6.5\\ 6.5\\ 6.5\\ 6.6\\ 6.5\\ 6.7\\ 6.6\\ 6.5\\ 6.5\\ 6.5\\ 6.5\\ 6.5\\ 6.5\\ 6.5$</th> <th>2.4
2.4
2.8
2.5
2.5
2.5
2.5
2.5
2.5
2.5
2.5
2.5
2.5</th> <th>$\begin{array}{c} 18.8\\ 14.9\\ 14.9\\ 13.1\\ 14.3\\ 14.3\\ 14.3\\ 14.3\\ 14.3\\ 14.4\\ 14.4\\ 14.4\\ 14.4\\ 14.4\\ 14.4\\ 14.4\\ 14.4\\ 14.4\\ 14.4\\ 14.4\\ 14.5\\ 15.0\\ 14.5\\
14.5\\ 14.5\\$</th> | [7011]03
 | 2025-03-03
2025-03-03
2025-03-03
2025-03-03
2025-03-03
2025-03-03
2025-03-05
2025-03-05
2025-03-05
2025-03-05
2025-03-05
2025-03-05
2025-03-05
2025-03-05
2025-03-05
2025-03-05
2025-03-05
2025-03-05
2025-03-05
2025-03-05
2025-03-05
2025-03-05
2025-03-05
2025-03-05
2025-03-05
2025-03-05
2025-03-05
2025-03-05
2025-03-05
2025-03-05
2025-03-05
2025-03-05
2025-03-05
2025-03-05
2025-03-05
2025-03-05
2025-03-05
2025-03-05
2025-03-05
2025-03-05
2025-03-05
2025-03-05
2025-03-05
2025-03-05
2025-03-05
2025-03-05
2025-03-05
2025-03-05
2025-03-05
2025-03-05
2025-03-05
2025-03-05
2025-03-05
2025-03-05
2025-03-05
2025-03-05
2025-03-05
2025-03-05
2025-03-05
2025-03-05
2025-03-05
2025-03-05
2025-03-05
2025-03-05
2025-03-05
2025-03-05
2025-03-05
2025-03-05
2025-03-05
2025-03-05
2025-03-05
2025-03-05
2025-03-05
2025-03-05
2025-03-05
2025-03-05
2025-03-05
2025-03-05
2025-03-05
2025-03-05
2025-03-05
2025-03-05
2025-03-05
2025-03-05
2025-03-05
2025-03-05
2025-03-05
2025-03-05
2025-03-05
2025-03-05
2025-03-05
2025-03-05
2025-03-05
2025-03-05
2025-03-05
2025-03-05
2025-03-05
2025-03-05
2025-03-05
2025-03-05
2025-03-05
2025-03-05
2025-03-05
2025-03-05
2025-03-05
2025-03-05
2025-03-05
2025-03-05
2025-03-05
2025-03-05
2025-03-05
2025-03-05
2025-03-05
2025-03-05
2025-03-05
2025-03-05
2025-03-05
2025-03-05
2025-03-05
2025-03-05
2025-03-05
2025-03-05
2025-03-05
2025-03-05
2025-03-05
2025-03-05
2025-03-05
2025-03-05
2025-03-05
2025-03-05
2025-03-05
2025-03-05
2025-03-05
2025-03-05
2025-03-05
2025-03-05
2025-03-05
2025-03-05
2025-03-05
2025-03-05
2025-03-05
2025-03-05
2025-03-05
2025-03-05
2025-03-05
2025-03-05
2025-03-05
2025-03-05
2025-03-05
2025-03-05
2025-03-05
2025-03-05
2025-03-05
2025-03-05
2025-03-05
2025-03-05
2025-03-05
2025-03-05
2025-03-05
2025-03-05
2025-03-05
2025-03-05
2025-03-05
2025-03-05
2025-03-05
2025-03-05
2025-03-05
2025-03-05
2025-03-05
2025-03-05
2025-03-05
2025-03-05
2025-03-05
2025-03-05
2025-03-05
2025-03-05
2025-03-05
2025-03-05
2025-03-05
2025-03-05
2025-03-05
2025-03-05
2025-03-05
2025-03-05
2025-03-05
2025-03-05 | Mid-Flood
Mid-Flood
Mid-Flood
Mid-Flood
Mid-Flood
Mid-Ebo
Mid-Ebb
Mid-Ebb
Mid-Ebb
Mid-Ebb
Mid-Ebb
Mid-Ebb
Mid-Ebb
Mid-Ebb
Mid-Ebb
Mid-Ebb
Mid-Ebb
Mid-Ebb
Mid-Ebb
Mid-Ebb
Mid-Ebb
Mid-Ebb
Mid-Ebb
Mid-Ebb
Mid-Ebb
Mid-Ebb
Mid-Ebb
Mid-Ebb
Mid-Ebb
Mid-Ebb
Mid-Ebb
Mid-Ebb
Mid-Ebb
Mid-Ebb
Mid-Ebb
Mid-Ebb
Mid-Ebb
Mid-Ebb
Mid-Ebb
Mid-Ebb
Mid-Ebb
Mid-Ebb
Mid-Ebb
Mid-Ebb
Mid-Ebb
Mid-Ebb
Mid-Ebb
Mid-Ebb
Mid-Ebb
Mid-Ebb
Mid-Ebb
Mid-Ebb
Mid-Ebb
Mid-Ebb
Mid-Ebb
Mid-Ebb
Mid-Ebb
Mid-Ebb
Mid-Ebb
Mid-Ebb
Mid-Ebb
Mid-Ebb
Mid-Ebb
Mid-Ebb
Mid-Ebb
Mid-Ebb
Mid-Ebb
Mid-Ebb
Mid-Ebb
Mid-Ebb
Mid-Ebb
Mid-Ebb
Mid-Ebb
Mid-Ebb
Mid-Ebb
Mid-Ebb
Mid-Ebb
Mid-Ebb
Mid-Ebb
Mid-Ebb
Mid-Ebb
Mid-Ebb
Mid-Ebb
Mid-Ebb
Mid-Ebb
Mid-Ebb
Mid-Ebb
Mid-Ebb
Mid-Ebb
Mid-Ebb
Mid-Ebb
Mid-Ebb
Mid-Ebb
Mid-Ebb
Mid-Ebb
Mid-Ebb
Mid-Ebb
Mid-Ebb
Mid-Ebb
Mid-Ebb
Mid-Ebb
Mid-Ebb
Mid-Ebb
Mid-Ebb
Mid-Ebb
Mid-Ebb
Mid-Ebb
Mid-Ebb
Mid-Ebb
Mid-Ebb
Mid-Ebb
Mid-Ebb
Mid-Ebb
Mid-Ebb
Mid-Ebb
Mid-Ebb
Mid-Ebb
Mid-Ebb

 | Fine | CS(MI)5
CS(MI)5
CS(MI)5
CS(MI)5
SS(MI)5
SS
SS
SS
SS
SS
SS
SS
SS
SS
SS
SS
SS
SS
 | $\begin{array}{c} 08:03:26\\ 08:02:40\\ 08:02:40\\ 08:02:40\\ 08:02:48\\ 15:58:02\\ 15:59:06\\ 15:59:06\\ 15:58:01\\ 15:58:01\\ 15:58:01\\ 15:58:01\\ 16:08:26\\ 10:08:26\\$ | $\begin{array}{c} 6.2\\ 6.2\\ 11.4\\ 11.4\\ 1.0\\ 1.0\\ 1.0\\ 1.0\\ 1.0\\ 2.2\\ 2.2\\ 1.0\\ 1.0\\ 1.0\\ 2.3\\ 2.3\\ 1.0\\ 1.0\\ 2.9\\ 2.9\\ 1.0\\ 2.9\\ 1.0\\ 2.9\\ 1.0\\ 2.5\\ 1.0\\ 1.0\\ 1.0\\ 2.2\\ 9.4\\ 1.0\\ 1.0\\ 1.0\\ 1.0\\ 1.0\\ 2.3\\ 2.3\\ 1.0\\ 1.0\\ 1.0\\ 1.0\\ 1.0\\ 1.0\\ 1.0\\ 1.0$ | Middle 2 Middle 2 Bottom 3 Bottom 3 Surface 1 Middle 2 Middle 1 Bottom 3 Surface 1 Bottom 3 Surface 1 Bottom 3 Surface 1 Bottom 3 Surface 1 Middle 2 Bottom 3 Surface 1 Bottom 3 Bottom 3
 | 1 2 1 | 17.77
17.77
17.77
17.77
18.23
18.26
18.06
18.06
18.04
18.07
18.28
18.27
18.27
18.23
18.24
18.24
18.29
18.24
18.29
18.29
18.24
18.29
18.24
18.29
18.29
18.29
18.29
18.29
18.29
18.29
18.29
18.29
18.29
18.24
18.29
18.29
18.29
18.24
18.29
18.24
18.29
18.24
18.29
18.24
18.29
18.24
18.29
18.24
18.29
18.24
18.29
18.29
18.24
18.29
18.24
18.29
18.27
18.29
18.29
18.29
18.29
18.24
18.29
18.29
18.24
18.29
18.29
18.24
18.29
18.29
18.24
18.29
18.24
18.29
18.24
18.29
18.29
18.24
18.29
18.24
18.29
18.24
18.29
18.29
18.24
18.29
18.29
18.24
18.29
18.29
18.29
18.24
18.29
18.29
18.29
18.29
18.29
18.29
18.29
18.29
18.29
18.29
18.29
18.29
18.29
18.29
18.29
18.29
18.29
18.29
18.29
18.29
18.29
18.29
18.29
18.29
18.29
18.29
18.29
18.29
18.29
18.29
18.29
18.29
18.29
18.29
18.29
18.29
18.29
18.29
18.29
18.29
18.29
18.29
18.29
18.29
18.29
18.24
18.29
18.29
18.29
18.29
18.24
18.29
18.29
18.24
18.29
18.29
18.24
18.29
18.24
18.29
18.24
18.29
18.24
18.29
18.24
18.29
18.24
18.29
18.24
18.29
18.24
18.29
18.24
18.29
18.24
18.29
18.24
18.29
18.24
18.29
18.24
18.29
18.24
18.29
18.24
18.29
18.24
18.29
18.24
18.24
18.29
18.24
18.24
18.29
18.24
18.24
18.24
18.29
18.24
18.24
18.24
18.24
18.29
18.24
18.24
18.24
18.24
18.29
18.24
18.24
18.24
18.24
18.24
18.24
18.24
18.24
18.24
18.24
18.24
18.24
18.24
18.24
18.24
18.24
18.24
18.24
18.24
18.24
18.24
18.24
18.24
18.24
18.24
18.24
18.24
18.24
18.24
18.24
18.24
18.24
18.24
18.24
18.24
18.24
18.24
18.24
18.24
18.24
18.24
18.24
18.24
18.24
18.24
18.24
18.24
18.24
18.24
18.24
18.24
18.24
18.24
18.24
18.24
18.24
18.24
18.24
18.24
18.24
18.24
18.24
18.24
18.24
18.24
18.24
18.24
18.24
18.24
18.24
18.24
18.24
18.24
18.24
18.24
18.24
18.24
18.24
18.24
18.24
18.24
18.24
18.24
18.24
18.24
18.24
18.24
18.24
18.24
18.24
18.24
18.24
18
 | 8.07
8.06
8.06
8.05
8.09
8.09
8.09
8.07
8.06
8.06
8.06
8.08
8.08
8.08
8.08
8.08 | 33.51
33.48
33.73
33.71
32.11
32.11
32.11
32.11
32.12
33.00
33.00
32.97
32.14
32.12
32.12
32.12
32.12
32.12
32.12
32.12
32.25
32.21
32.25
32.21
32.25
32.21
32.22
32.22
32.22
32.22
32.22
32.22
32.22
32.22
32.22
32.22
32.22
32.22
32.22
32.22
32.22
32.22
32.22
32.22
32.22
32.22
32.22
32.22
32.22
32.22
32.22
32.22
32.22
32.22
32.22
32.22
32.22
32.22
32.22
32.22
32.22
32.22
32.22
32.22
32.22
32.22
32.22
32.22
32.22
32.22
32.22
32.22
32.22
32.22
32.22
32.22
32.22
32.22
32.22
32.22
32.22
32.22
32.22
32.22
32.22
32.22
32.22
32.22
32.22
32.22
32.22
32.22
32.22
32.22
32.22
32.22
32.22
32.22
32.22
32.22
32.22
32.22
32.22
32.22
32.22
32.22
32.22
32.22
32.22
32.22
32.22
32.22
32.22
32.22
32.22
32.22
32.22
32.22
32.22
32.22
32.22
32.22
32.22
32.22
32.22
32.22
32.22
32.22
32.22
32.22
32.22
32.22
32.22
32.22
32.22
32.22
32.22
32.22
32.22
32.22
32.22
32.22
32.22
32.22
32.22
32.22
32.22
32.22
32.22
32.22
32.22
32.22
32.22
32.22
32.22
32.22
32.22
32.22
32.22
32.22
32.22
32.22
32.22
32.22
32.22
32.22
32.22
32.22
32.22
32.22
32.22
32.22
32.22
32.22
32.22
32.22
32.22
32.22
32.22
32.22
32.22
32.22
32.22
32.22
32.22
32.22
32.22
32.22
32.22
32.22
32.22
32.22
32.29
32.29
32.20
32.20
32.20
32.20
32.20
32.20
32.20
32.20
32.20
32.20
32.20
32.20
32.20
32.20
32.20
32.20
32.20
32.20
32.20
32.20
32.20
32.20
32.20
32.20
32.20
32.20
32.20
32.20
32.20
32.20
32.20
32.20
32.20
32.20
32.20
32.20
32.20
32.20
32.20
32.20
32.20
32.20
32.20
32.20
32.20
32.20
32.20
32.20
32.20
32.20
32.20
32.20
32.20
32.20
32.20
32.20
32.20
32.20
32.20
32.20
32.20
32.20
32.20
32.20
32.20
32.20
32.20
32.20
32.20
32.20
32.20
32.20
32.20
32.20
32.20
32.20
32.20
32.20
32.20
32.20
32.20
32.20
32.20
32.20
32.20
32.20
32.20
32.20
32.20
32.20
32.20
32.20
32.20
32.20
32.20
32.20
32.20
32.20
32 | $\begin{array}{c} 8790\\ 88.40\\ 86.20\\ 86.62\\ 91.80\\ 91.80\\ 90.50\\ 90.10\\ 90.50\\ 90.50\\ 90.50\\ 90.50\\ 90.50\\ 90.50\\ 90.50\\ 90.50\\ 90.50\\ 90.40\\ 90.50\\ 90.40\\ 90.50\\ 90.40\\ 90.80\\ 90.40\\ 90.80\\ 90.40\\ 90.80\\ 90.20\\ 90$ | $\begin{array}{c} 6.2\\ 6.2\\ 6.0\\ 6.1\\ 6.5\\ 6.5\\ 6.5\\ 6.5\\ 6.5\\ 6.6\\ 6.5\\ 6.7\\ 6.6\\ 6.5\\ 6.5\\ 6.5\\ 6.5\\ 6.5\\ 6.5\\ 6.5$ | 2.4
2.4
2.8
2.5
2.5
2.5
2.5
2.5
2.5
2.5
2.5
2.5
2.5 | $\begin{array}{c} 18.8\\ 14.9\\ 14.9\\ 13.1\\ 14.3\\ 14.3\\ 14.3\\ 14.3\\ 14.3\\ 14.4\\ 14.4\\ 14.4\\ 14.4\\ 14.4\\ 14.4\\ 14.4\\ 14.4\\ 14.4\\ 14.4\\ 14.4\\ 14.5\\ 15.0\\ 14.5\\
14.5\\ 14.5\\ 14.5\\ 14.5\\ 14.5\\ 14.5\\ 14.5\\ 14.5\\ 14.5\\ 14.5\\ 14.5\\ 14.5\\ 14.5\\ 14.5\\ 14.5\\ 14.5\\ 14.5\\$ |
| HKLR HY/20 HKLR HY/20 </td <td>[7011,03] [7011,701,701,701,701,701,701,701,701,701</td> <td>2025-03-03
2025-03-03
2025-03-05
2025-03-05
2025-03-05
2025-03-05
2025-03-05
2025-03-05
2025-03-05
2025-03-05
2025-03-05
2025-03-05
2025-03-05
2025-03-05
2025-03-05
2025-03-05
2025-03-05
2025-03-05
2025-03-05
2025-03-05
2025-03-05
2025-03-05
2025-03-05
2025-03-05
2025-03-05
2025-03-05
2025-03-05
2025-03-05
2025-03-05
2025-03-05
2025-03-05
2025-03-05
2025-03-05
2025-03-05
2025-03-05
2025-03-05
2025-03-05
2025-03-05
2025-03-05
2025-03-05
2025-03-05
2025-03-05
2025-03-05
2025-03-05
2025-03-05
2025-03-05
2025-03-05
2025-03-05
2025-03-05
2025-03-05
2025-03-05
2025-03-05
2025-03-05
2025-03-05
2025-03-05
2025-03-05
2025-03-05
2025-03-05
2025-03-05
2025-03-05
2025-03-05
2025-03-05
2025-03-05
2025-03-05
2025-03-05
2025-03-05
2025-03-05
2025-03-05
2025-03-05
2025-03-05
2025-03-05
2025-03-05
2025-03-05
2025-03-05
2025-03-05
2025-03-05
2025-03-05
2025-03-05
2025-03-05
2025-03-05
2025-03-05
2025-03-05
2025-03-05
2025-03-05
2025-03-05
2025-03-05
2025-03-05
2025-03-05
2025-03-05
2025-03-05
2025-03-05
2025-03-05
2025-03-05
2025-03-05
2025-03-05
2025-03-05
2025-03-05
2025-03-05
2025-03-05
2025-03-05
2025-03-05
2025-03-05
2025-03-05
2025-03-05
2025-03-05
2025-03-05
2025-03-05
2025-03-05
2025-03-05
2025-03-05
2025-03-05
2025-03-05
2025-03-05
2025-03-05
2025-03-05
2025-03-05
2025-03-05
2025-03-05
2025-03-05
2025-03-05
2025-03-05
2025-03-05
2025-03-05
2025-03-05
2025-03-05
2025-03-05
2025-03-05
2025-03-05
2025-03-05
2025-03-05
2025-03-05
2025-03-05
2025-03-05
2025-03-05
2025-03-05
2025-03-05
2025-03-05
2025-03-05
2025-03-05
2025-03-05
2025-03-05
2025-03-05
2025-03-05
2025-03-05
2025-03-05
2025-03-05
2025-03-05
2025-03-05
2025-03-05
2025-03-05
2025-03-05
2025-03-05
2025-03-05
2025-03-05
2025-03-05
2025-03-05
2025-03-05
2025-03-05
2025-03-05
2025-03-05
2025-03-05
2025-03-05
2025-03-05
2025-03-05
2025-03-05
2025-03-05
2025-03-05
2025-03-05
2025-03-05
2025-03-05
2025-03-05
2025-03-05
2025-03-05
2025-03-05
2025-03-05
2025-03-05
2025-03-05
2025-03-05
2025-03-05
2025-03-05
2025-03-05
2025-03-05
2025-03-05
2025-03-05
2025-03-05
2025-03-05</td> <td>Mid-Flood
Mid-Flood
Mid-Flood
Mid-Ebb
Mid-Ebb
Mid-Ebb
Mid-Ebb
Mid-Ebb
Mid-Ebb
Mid-Ebb
Mid-Ebb
Mid-Ebb
Mid-Ebb
Mid-Ebb
Mid-Ebb
Mid-Ebb
Mid-Ebb
Mid-Ebb
Mid-Ebb
Mid-Ebb
Mid-Ebb
Mid-Ebb
Mid-Ebb
Mid-Ebb
Mid-Ebb
Mid-Ebb
Mid-Ebb
Mid-Ebb
Mid-Ebb
Mid-Ebb
Mid-Ebb
Mid-Ebb
Mid-Ebb
Mid-Ebb
Mid-Ebb
Mid-Ebb
Mid-Ebb
Mid-Ebb
Mid-Ebb
Mid-Ebb
Mid-Ebb
Mid-Ebb
Mid-Ebb
Mid-Ebb
Mid-Ebb
Mid-Ebb
Mid-Ebb
Mid-Ebb
Mid-Ebb
Mid-Ebb
Mid-Ebb
Mid-Ebb
Mid-Ebb
Mid-Ebb
Mid-Ebb
Mid-Ebb
Mid-Ebb
Mid-Ebb
Mid-Ebb
Mid-Ebb
Mid-Ebb
Mid-Ebb
Mid-Ebb
Mid-Ebb
Mid-Ebb
Mid-Ebb
Mid-Ebb
Mid-Ebb
Mid-Ebb
Mid-Ebb
Mid-Ebb
Mid-Ebb
Mid-Ebb
Mid-Ebb
Mid-Ebb
Mid-Ebb
Mid-Ebb
Mid-Ebb
Mid-Ebb
Mid-Ebb
Mid-Ebb
Mid-Ebb
Mid-Ebb
Mid-Ebb
Mid-Ebb
Mid-Ebb
Mid-Ebb
Mid-Ebb
Mid-Ebb
Mid-Ebb
Mid-Ebb
Mid-Ebb
Mid-Ebb
Mid-Ebb
Mid-Ebb
Mid-Ebb
Mid-Ebb
Mid-Ebb
Mid-Ebb
Mid-Ebb
Mid-Ebb
Mid-Ebb
Mid-Ebb
Mid-Ebb
Mid-Ebb
Mid-Ebb
Mid-Ebb
Mid-Ebb</td> <td>Fine Fine Fine</td> <td>CS(Mr)5 CS(Mr)5 CS(Mr)5 ISS IST IST</td> <td>$\begin{array}{c} 08:03:14\\ 08:02:28\\ 15:58:02\\ 15:59:06\\ 15:59:06\\ 15:58:01\\ 15:58:01\\ 15:58:01\\ 15:58:02\\ 15:58:01\\ 15:58:02\\ 16:08:28\\$</td> <td>$\begin{array}{c} 11.4 \\ 11.4 \\ 1.0 \\ 1.0 \\ 1.0 \\ 1.0 \\ 1.0 \\ 1.0 \\ 1.0 \\ 1.0 \\ 1.0 \\ 1.0 \\ 1.0 \\ 1.0 \\ 1.0 \\ 1.0 \\ 2.3 \\ 2.3 \\ 1.0 \\ 1.0 \\ 2.9 \\ 1.0 \\ 1.0 \\ 2.9 \\ 1.0$</td> <td>Bottom 3 Bottom 3 Surface 1 Surface 1 Middle 2 Middle 2 Middle 2 Middle 2 Middle 2 Middle 2 Bottom 3 Surface 1 Bottom 3 Surface 1 Bottom 3 Surface 1 Middle 2 Bottom 3 Surface 1 Bottom 3 Surface 1 Bottom 3 Bottom 3 Bottom 3</td>
<td>1
2
1
1
2
1
1
2
1
1
2
1
1
2
1
1
2
1
1
2
1
1
2
1
1
2
1
1
2
1
1
2
1
1
2
1
2
1
1
2
1
1
2
1
1
2
1
1
2
1
1
2
1
1
2
1
1
2
1
1
2
1
1
2
1
1
2
1
1
2
1
1
2
1
1
2
1
1
2
1
1
2
1
1
2
1
1
2
1
1
2
1
1
2
1
1
2
1
1
2
1
1
2
1
1
2
1
1
2
1
1
2
1
1
2
1
1
2
1
1
2
1
1
2
1
1
2
1
1
2
1
1
2
1
1
2
1
1
2
1
1
2
1
1
2
1
1
2
1
1
2
1
1
2
1
1
2
1
1
2
1
1
2
1
1
2
1
1
2
2
1
1
2
2
1
1
2
2
1
1
2
2
1
1
2
2
1
1
2
2
1
1
2
2
1
1
2
2
1
1
2
2
1
1
2
2
1
1
2
2
1
1
2
2
1
1
2
2
1
1
2
2
1
1
2
2
1
1
2
2
1
1
2
2
1
1
2
2
1
1
2
2
1
1
2
2
1
1
2
2
1
1
2
2
1
1
2
2
1
1
2
2
1
1
2
2
1
1
2
2
1
1
2
2
1
1
2
2
1
1
2
2
1
1
2
2
1
2
2
1
2
2
1
2
2
1
2
2
1
2
2
1
2
2
1
2
2
2
1
2
2
2
1
2
2
2
1
2
2
2
1
2
2
2
1
2
2
2
1
2
2
2
2
1
2
2
2
1
2
2
2
2
1
2
2
2
1
2
2
2
2
1
2
2
2
2
2
2
2
2
2
2
2
2
2</td> <td>12.76
12.77
18.23
18.26
18.08
18.06
18.04
18.07
18.28
18.27
18.27
18.24
18.24
18.24
18.24
18.24
18.24
18.24
18.24
18.24
18.24
18.24
18.24
18.24
18.27
18.24
18.27
18.24
18.29
18.27
18.24
18.29
18.29
18.29
18.29
18.29
18.29
18.29
18.29
18.24
18.29
18.29
18.29
18.29
18.24
18.29
18.29
18.29
18.29
18.27
18.29
18.29
18.29
18.29
18.29
18.27
18.29
18.29
18.29
18.29
18.29
18.29
18.24
18.29
18.29
18.24
18.29
18.29
18.27
18.29
18.29
18.29
18.24
18.29
18.29
18.27
18.29
18.29
18.29
18.24
18.29
18.29
18.24
18.29
18.29
18.29
18.29
18.29
18.29
18.29
18.29
18.29
18.29
18.29
18.29
18.29
18.29
18.29
18.29
18.29
18.29
18.29
18.29
18.29
18.29
18.29
18.29
18.29
18.29
18.29
18.29
18.29
18.29
18.29
18.29
18.29
18.29
18.29
18.29
18.29
18.29
18.29
18.29
18.29
18.29
18.29
18.29
18.29
18.29
18.29
18.29
18.29
18.29
18.29
18.29
18.29
18.29
18.29
18.29
18.29
18.29
18.29
18.29
18.29
18.24
18.29
18.29
18.29
18.24
18.29
18.29
18.24
18.29
18.29
18.24
18.29
18.24
18.29
18.24
18.29
18.24
18.29
18.24
18.29
18.24
18.29
18.24
18.29
18.24
18.29
18.24
18.29
18.24
18.29
18.24
18.29
18.24
18.29
18.24
18.29
18.24
18.29
18.24
18.24
18.29
18.24
18.24
18.29
18.24
18.24
18.24
18.24
18.24
18.24
18.24
18.24
18.24
18.25
18.24
18.27
18.24
18.24
18.24
18.24
18.24
18.24
18.24
18.24
18.24
18.24
18.24
18.24
18.24
18.24
18.24
18.24
18.24
18.24
18.24
18.24
18.24
18.24
18.24
18.24
18.24
18.24
18.24
18.24
18.24
18.24
18.24
18.24
18.24
18.24
18.24
18.24
18.24
18.24
18.24
18.24
18.24
18.24
18.24
18.24
18.24
18.24
18.24
18.24
18.24
18.24
18.24
18.24
18.24
18.24
18.24
18.24
18.24
18.24
18.24
18.24
18.24
18.24
18.24
18.24
18.24
18.24
18.24
18.24
18.24
18.24
18.24
18.24
18.24
18.24
18.24
18.24
18.24
18.24
18.24
18.24
18.24
18.24
18.24
18.24
18.24
18.24
18.24
18.24
18.24
18.24
18.24
18.24
18</td> <td>8.06
8.05
8.09
8.09
8.09
8.06
8.06
8.06
8.06
8.08
8.08
8.08
8.08</td> <td>33.73
33.71
32.11
32.11
32.84
33.00
32.97
32.14
32.12
32.14
32.12
32.12
32.12
32.12
32.12
32.12
32.12
32.12
32.23
32.21
32.23
32.21
32.20
32.20
32.20
32.20
32.20
32.20
32.21
32.22
32.21
32.22
32.21
32.22
32.22
32.21
32.22
32.22
32.22
32.22
32.22
32.22
32.22
32.22
32.22
32.22
32.22
32.22
32.22
32.22
32.22
32.22
32.22
32.22
32.22
32.22
32.22
32.22
32.22
32.22
32.22
32.22
32.22
32.22
32.22
32.22
32.22
32.22
32.22
32.22
32.22
32.22
32.22
32.22
32.22
32.22
32.22
32.22
32.22
32.22
32.22
32.22
32.22
32.22
32.22
32.22
32.22
32.22
32.22
32.22
32.22
32.22
32.22
32.22
32.22
32.22
32.22
32.22
32.22
32.22
32.22
32.22
32.22
32.22
32.22
32.22
32.22
32.22
32.22
32.22
32.22
32.22
32.22
32.22
32.22
32.22
32.22
32.22
32.22
32.22
32.22
32.22
32.22
32.22
32.22
32.22
32.22
32.22
32.22
32.22
32.22
32.22
32.22
32.22
32.22
32.22
32.22
32.22
32.22
32.22
32.22
32.22
32.22
32.22
32.22
32.22
32.22
32.22
32.22
32.22
32.22
32.22
32.22
32.22
32.22
32.22
32.22
32.22
32.22
32.22
32.22
32.22
32.22
32.22
32.22
32.22
32.22
32.22
32.22
32.22
32.22
32.22
32.22
32.22
32.22
32.22
32.22
32.22
32.22
32.22
32.22
32.22
32.22
32.22
32.22
32.22
32.22
32.22
32.22
32.22
32.22
32.22
32.22
32.22
32.22
32.22
32.22
32.22
32.22
32.22
32.22
32.22
32.22
32.22
32.22
32.22
32.22
32.22
32.22
32.22
32.22
32.22
32.22
32.22
32.22
32.22
32.22
32.22
32.22
32.22
32.22
32.22
32.22
32.22
32.22
32.22
32.22
32.22
32.22
32.22
32.22
32.22
32.22
32.22
32.22
32.22
32.22
32.22
32.22
32.22
32.22
32.20
32.20
32.20
32.20
32.20
32.20
32.20
32.20
32.20
32.20
32.20
32.20
32.20
32.20
32.20
32.20
32.20
32.20
32.20
32.20
32.20
32.20
32.20
32.20
32.20
32.20
32.20
32.20
32.20
32.20
32.20
32.20
32.20
32.20
32.20
32.20
32.20
32.20
32.20
32.20
32.20
32.20
32.20
32.20
32.20
32.20
32.20
32.20
32.20
32.20
32.20
32.20
32.20
32.20
32.20
32.20
32.20
32.20
32.20
32.20
32.20
32.20
32.20
32.20
32.20
32.20
32.20
32.20
32.20
32.20
32.20
32.20
32.20
32.20
32.20
32.20
32.20
32.20
32.20
32.20
32.20
32.20
32.20
32.20
32.20
32.20
32.20
32.20
32.20
32.20
32.20
32.20
32.20
32.20
32.20
32.20
32.20
32.20
32.20
32.20</td>
<td>86.20
86.60
91.80
91.90
90.50
90.50
90.00
90.40
93.80
93.20
93.20
93.20
93.20
93.20
93.20
93.20
93.20
93.20
93.20
93.20
93.20
93.20
93.20
93.20
93.20
93.20
93.20
93.20
93.20
93.20
93.20
93.20
93.20
93.20
93.20
93.20
93.20
93.20
93.20
93.20
93.20
93.20
93.20
93.20
93.20
93.20
93.20
93.20
93.20
93.20
93.20
93.20
93.20
93.20
93.20
93.20
93.20
93.20
93.20
93.20
93.20
93.20
93.20
93.20
93.20
93.20
93.20
93.20
93.20
93.20
93.20
93.20
93.20
93.20
93.20
93.20
93.20
93.20
93.20
93.20
93.20
93.20
93.20
93.20
93.20
93.20
93.20
93.20
93.20
93.20
93.20
93.20
93.20
93.20
93.20
93.20
93.20
93.20
93.20
93.20
93.20
93.20
93.20
93.20
93.20
93.20
93.20
93.20
93.20
93.20
93.20
93.20
93.20
93.20
93.20
93.20
93.20
93.20
93.20
93.20
93.20
93.20
93.20
93.20
93.20
93.20
93.20
93.20
93.20
93.20
93.20
93.20
93.20
93.20
93.20
93.20
93.20
93.20
93.20
93.20
93.20
93.20
93.20
93.20
93.20
93.20
93.20
93.20
93.20
93.20
93.20
93.20
93.20
93.20
93.20
93.20
93.20
93.20
93.20
93.20
93.20
93.20
93.20
93.20
93.20
93.20
93.20
93.20
93.20
93.20
93.20
93.20
93.20
93.20
93.20
93.20
93.20
93.20
93.20
93.20
93.20
93.20
93.20
93.20
93.20
93.20
93.20
93.20
93.20
93.20
93.20
93.20
93.20
93.20
93.20
93.20
93.20
93.20
93.20
93.20
93.20
93.20
93.20
93.20
93.20
93.20
93.20
93.20
93.20
93.20
93.20
93.20
93.20
93.20
93.20
93.20
93.20
93.20
93.20
93.20
93.20
93.20
93.20
93.20
93.20
93.20
93.20
93.20
93.20
93.20
93.20
93.20
93.20
93.20
93.20
93.20
93.20
93.20
93.20
93.20
93.20
93.20
93.20
93.20
93.20
93.20
93.20
93.20
93.20
93.20
93.20
93.20
93.20
93.20
93.20
93.20
93.20
93.20
93.20
93.20
93.20
93.20
93.20
93.20
93.20
93.20
93.20
93.20
93.20
93.20
93.20
93.20
93.20
93.20
93.20
93.20
93.20
93.20
93.20
93.20
93.20
93.20
93.20
93.20
93.20
93.20
93.20
93.20
93.20
93.20
93.20
93.20
93.20
93.20
93.20
93.20
93.20
93.20
93.20
93.20
93.20
93.20
93.20
93.20
93.20
93.20
93.20
93.20
93.20
93.20
93.20
93.20
93.20
93.20
93.20
93.20
93.20
93.20
93.20
93.20
93.20
93.20
93.20
93.20
93.20
93.20
93.20
93.20
93.20
93.20
93.20
93.20
93.20
93.20
93.20
93.20
93.20
93.20
93.20
93.20
93.20</td> <td>$\begin{array}{c} 6.0\\ 6.1\\ 6.5\\ 6.5\\ 6.4\\ 6.4\\ 6.4\\ 6.7\\ 6.7\\ 6.7\\ 6.6\\ 6.5\\ 6.6\\ 6.5\\ 6.6\\ 6.5\\ 6.5\\ 6.5$</td> <td>2.8
2.6
2.5
2.5
2.8
3.0
3.0
2.5
2.5
2.5
2.5
2.9
3.0
2.2
2.4
2.4
2.6
2.5
2.7
2.6
2.9
3.0
2.2
2.4
2.6
2.5
2.7
2.6
2.5
2.7
2.6
2.9
3.0
2.2
2.5
2.5
2.9
3.0
2.2
2.5
2.5
2.5
2.5
2.5
2.5
2.5
2.5
2.5</td> <td>$\begin{array}{c} 13.1\\ 14.3\\ 5.5\\ 4.0\\ 3.1\\ 4.4\\ 4.3\\ 4.3\\ 4.3\\ 4.3\\ 4.3\\ 4.3\\ 4.3$</td> | [7011,03] [7011,701,701,701,701,701,701,701,701,701
 | 2025-03-03
2025-03-03
2025-03-05
2025-03-05
2025-03-05
2025-03-05
2025-03-05
2025-03-05
2025-03-05
2025-03-05
2025-03-05
2025-03-05
2025-03-05
2025-03-05
2025-03-05
2025-03-05
2025-03-05
2025-03-05
2025-03-05
2025-03-05
2025-03-05
2025-03-05
2025-03-05
2025-03-05
2025-03-05
2025-03-05
2025-03-05
2025-03-05
2025-03-05
2025-03-05
2025-03-05
2025-03-05
2025-03-05
2025-03-05
2025-03-05
2025-03-05
2025-03-05
2025-03-05
2025-03-05
2025-03-05
2025-03-05
2025-03-05
2025-03-05
2025-03-05
2025-03-05
2025-03-05
2025-03-05
2025-03-05
2025-03-05
2025-03-05
2025-03-05
2025-03-05
2025-03-05
2025-03-05
2025-03-05
2025-03-05
2025-03-05
2025-03-05
2025-03-05
2025-03-05
2025-03-05
2025-03-05
2025-03-05
2025-03-05
2025-03-05
2025-03-05
2025-03-05
2025-03-05
2025-03-05
2025-03-05
2025-03-05
2025-03-05
2025-03-05
2025-03-05
2025-03-05
2025-03-05
2025-03-05
2025-03-05
2025-03-05
2025-03-05
2025-03-05
2025-03-05
2025-03-05
2025-03-05
2025-03-05
2025-03-05
2025-03-05
2025-03-05
2025-03-05
2025-03-05
2025-03-05
2025-03-05
2025-03-05
2025-03-05
2025-03-05
2025-03-05
2025-03-05
2025-03-05
2025-03-05
2025-03-05
2025-03-05
2025-03-05
2025-03-05
2025-03-05
2025-03-05
2025-03-05
2025-03-05
2025-03-05
2025-03-05
2025-03-05
2025-03-05
2025-03-05
2025-03-05
2025-03-05
2025-03-05
2025-03-05
2025-03-05
2025-03-05
2025-03-05
2025-03-05
2025-03-05
2025-03-05
2025-03-05
2025-03-05
2025-03-05
2025-03-05
2025-03-05
2025-03-05
2025-03-05
2025-03-05
2025-03-05
2025-03-05
2025-03-05
2025-03-05
2025-03-05
2025-03-05
2025-03-05
2025-03-05
2025-03-05
2025-03-05
2025-03-05
2025-03-05
2025-03-05
2025-03-05
2025-03-05
2025-03-05
2025-03-05
2025-03-05
2025-03-05
2025-03-05
2025-03-05
2025-03-05
2025-03-05
2025-03-05
2025-03-05
2025-03-05
2025-03-05
2025-03-05
2025-03-05
2025-03-05
2025-03-05
2025-03-05
2025-03-05
2025-03-05
2025-03-05
2025-03-05
2025-03-05
2025-03-05
2025-03-05
2025-03-05
2025-03-05
2025-03-05
2025-03-05
2025-03-05
2025-03-05
2025-03-05
2025-03-05
2025-03-05
2025-03-05
2025-03-05
2025-03-05
2025-03-05
2025-03-05
2025-03-05
2025-03-05
2025-03-05 | Mid-Flood
Mid-Flood
Mid-Flood
Mid-Ebb
Mid-Ebb
Mid-Ebb
Mid-Ebb
Mid-Ebb
Mid-Ebb
Mid-Ebb
Mid-Ebb
Mid-Ebb
Mid-Ebb
Mid-Ebb
Mid-Ebb
Mid-Ebb
Mid-Ebb
Mid-Ebb
Mid-Ebb
Mid-Ebb
Mid-Ebb
Mid-Ebb
Mid-Ebb
Mid-Ebb
Mid-Ebb
Mid-Ebb
Mid-Ebb
Mid-Ebb
Mid-Ebb
Mid-Ebb
Mid-Ebb
Mid-Ebb
Mid-Ebb
Mid-Ebb
Mid-Ebb
Mid-Ebb
Mid-Ebb
Mid-Ebb
Mid-Ebb
Mid-Ebb
Mid-Ebb
Mid-Ebb
Mid-Ebb
Mid-Ebb
Mid-Ebb
Mid-Ebb
Mid-Ebb
Mid-Ebb
Mid-Ebb
Mid-Ebb
Mid-Ebb
Mid-Ebb
Mid-Ebb
Mid-Ebb
Mid-Ebb
Mid-Ebb
Mid-Ebb
Mid-Ebb
Mid-Ebb
Mid-Ebb
Mid-Ebb
Mid-Ebb
Mid-Ebb
Mid-Ebb
Mid-Ebb
Mid-Ebb
Mid-Ebb
Mid-Ebb
Mid-Ebb
Mid-Ebb
Mid-Ebb
Mid-Ebb
Mid-Ebb
Mid-Ebb
Mid-Ebb
Mid-Ebb
Mid-Ebb
Mid-Ebb
Mid-Ebb
Mid-Ebb
Mid-Ebb
Mid-Ebb
Mid-Ebb
Mid-Ebb
Mid-Ebb
Mid-Ebb
Mid-Ebb
Mid-Ebb
Mid-Ebb
Mid-Ebb
Mid-Ebb
Mid-Ebb
Mid-Ebb
Mid-Ebb
Mid-Ebb
Mid-Ebb
Mid-Ebb
Mid-Ebb
Mid-Ebb
Mid-Ebb
Mid-Ebb
Mid-Ebb
Mid-Ebb
Mid-Ebb
Mid-Ebb
Mid-Ebb
Mid-Ebb
Mid-Ebb

 | Fine | CS(Mr)5 CS(Mr)5 CS(Mr)5 ISS IST
 | $\begin{array}{c} 08:03:14\\ 08:02:28\\ 15:58:02\\ 15:59:06\\ 15:59:06\\ 15:58:01\\ 15:58:01\\ 15:58:01\\ 15:58:02\\ 15:58:01\\ 15:58:02\\ 16:08:28\\$ | $\begin{array}{c} 11.4 \\ 11.4 \\ 1.0 \\ 1.0 \\ 1.0 \\ 1.0 \\ 1.0 \\ 1.0 \\ 1.0 \\ 1.0 \\ 1.0 \\ 1.0 \\ 1.0 \\ 1.0 \\ 1.0 \\ 1.0 \\ 2.3 \\ 2.3 \\ 1.0 \\ 1.0 \\ 2.9 \\ 1.0 \\ 1.0 \\ 2.9 \\ 1.0$ | Bottom 3 Bottom 3 Surface 1 Surface 1 Middle 2 Middle 2 Middle 2 Middle 2 Middle 2 Middle 2 Bottom 3 Surface 1 Bottom 3 Surface 1 Bottom 3 Surface 1 Middle 2 Bottom 3 Surface 1 Bottom 3 Surface 1 Bottom 3 Bottom 3 Bottom 3
 | 1
2
1
1
2
1
1
2
1
1
2
1
1
2
1
1
2
1
1
2
1
1
2
1
1
2
1
1
2
1
1
2
1
1
2
1
2
1
1
2
1
1
2
1
1
2
1
1
2
1
1
2
1
1
2
1
1
2
1
1
2
1
1
2
1
1
2
1
1
2
1
1
2
1
1
2
1
1
2
1
1
2
1
1
2
1
1
2
1
1
2
1
1
2
1
1
2
1
1
2
1
1
2
1
1
2
1
1
2
1
1
2
1
1
2
1
1
2
1
1
2
1
1
2
1
1
2
1
1
2
1
1
2
1
1
2
1
1
2
1
1
2
1
1
2
1
1
2
1
1
2
1
1
2
1
1
2
1
1
2
1
1
2
1
1
2
1
1
2
2
1
1
2
2
1
1
2
2
1
1
2
2
1
1
2
2
1
1
2
2
1
1
2
2
1
1
2
2
1
1
2
2
1
1
2
2
1
1
2
2
1
1
2
2
1
1
2
2
1
1
2
2
1
1
2
2
1
1
2
2
1
1
2
2
1
1
2
2
1
1
2
2
1
1
2
2
1
1
2
2
1
1
2
2
1
1
2
2
1
1
2
2
1
1
2
2
1
1
2
2
1
1
2
2
1
1
2
2
1
1
2
2
1
1
2
2
1
2
2
1
2
2
1
2
2
1
2
2
1
2
2
1
2
2
1
2
2
2
1
2
2
2
1
2
2
2
1
2
2
2
1
2
2
2
1
2
2
2
1
2
2
2
2
1
2
2
2
1
2
2
2
2
1
2
2
2
1
2
2
2
2
1
2
2
2
2
2
2
2
2
2
2
2
2
2 | 12.76
12.77
18.23
18.26
18.08
18.06
18.04
18.07
18.28
18.27
18.27
18.24
18.24
18.24
18.24
18.24
18.24
18.24
18.24
18.24
18.24
18.24
18.24
18.24
18.27
18.24
18.27
18.24
18.29
18.27
18.24
18.29
18.29
18.29
18.29
18.29
18.29
18.29
18.29
18.24
18.29
18.29
18.29
18.29
18.24
18.29
18.29
18.29
18.29
18.27
18.29
18.29
18.29
18.29
18.29
18.27
18.29
18.29
18.29
18.29
18.29
18.29
18.24
18.29
18.29
18.24
18.29
18.29
18.27
18.29
18.29
18.29
18.24
18.29
18.29
18.27
18.29
18.29
18.29
18.24
18.29
18.29
18.24
18.29
18.29
18.29
18.29
18.29
18.29
18.29
18.29
18.29
18.29
18.29
18.29
18.29
18.29
18.29
18.29
18.29
18.29
18.29
18.29
18.29
18.29
18.29
18.29
18.29
18.29
18.29
18.29
18.29
18.29
18.29
18.29
18.29
18.29
18.29
18.29
18.29
18.29
18.29
18.29
18.29
18.29
18.29
18.29
18.29
18.29
18.29
18.29
18.29
18.29
18.29
18.29
18.29
18.29
18.29
18.29
18.29
18.29
18.29
18.29
18.29
18.24
18.29
18.29
18.29
18.24
18.29
18.29
18.24
18.29
18.29
18.24
18.29
18.24
18.29
18.24
18.29
18.24
18.29
18.24
18.29
18.24
18.29
18.24
18.29
18.24
18.29
18.24
18.29
18.24
18.29
18.24
18.29
18.24
18.29
18.24
18.29
18.24
18.29
18.24
18.24
18.29
18.24
18.24
18.29
18.24
18.24
18.24
18.24
18.24
18.24
18.24
18.24
18.24
18.25
18.24
18.27
18.24
18.24
18.24
18.24
18.24
18.24
18.24
18.24
18.24
18.24
18.24
18.24
18.24
18.24
18.24
18.24
18.24
18.24
18.24
18.24
18.24
18.24
18.24
18.24
18.24
18.24
18.24
18.24
18.24
18.24
18.24
18.24
18.24
18.24
18.24
18.24
18.24
18.24
18.24
18.24
18.24
18.24
18.24
18.24
18.24
18.24
18.24
18.24
18.24
18.24
18.24
18.24
18.24
18.24
18.24
18.24
18.24
18.24
18.24
18.24
18.24
18.24
18.24
18.24
18.24
18.24
18.24
18.24
18.24
18.24
18.24
18.24
18.24
18.24
18.24
18.24
18.24
18.24
18.24
18.24
18.24
18.24
18.24
18.24
18.24
18.24
18.24
18.24
18.24
18.24
18.24
18.24
18
 | 8.06
8.05
8.09
8.09
8.09
8.06
8.06
8.06
8.06
8.08
8.08
8.08
8.08 | 33.73
33.71
32.11
32.11
32.84
33.00
32.97
32.14
32.12
32.14
32.12
32.12
32.12
32.12
32.12
32.12
32.12
32.12
32.23
32.21
32.23
32.21
32.20
32.20
32.20
32.20
32.20
32.20
32.21
32.22
32.21
32.22
32.21
32.22
32.22
32.21
32.22
32.22
32.22
32.22
32.22
32.22
32.22
32.22
32.22
32.22
32.22
32.22
32.22
32.22
32.22
32.22
32.22
32.22
32.22
32.22
32.22
32.22
32.22
32.22
32.22
32.22
32.22
32.22
32.22
32.22
32.22
32.22
32.22
32.22
32.22
32.22
32.22
32.22
32.22
32.22
32.22
32.22
32.22
32.22
32.22
32.22
32.22
32.22
32.22
32.22
32.22
32.22
32.22
32.22
32.22
32.22
32.22
32.22
32.22
32.22
32.22
32.22
32.22
32.22
32.22
32.22
32.22
32.22
32.22
32.22
32.22
32.22
32.22
32.22
32.22
32.22
32.22
32.22
32.22
32.22
32.22
32.22
32.22
32.22
32.22
32.22
32.22
32.22
32.22
32.22
32.22
32.22
32.22
32.22
32.22
32.22
32.22
32.22
32.22
32.22
32.22
32.22
32.22
32.22
32.22
32.22
32.22
32.22
32.22
32.22
32.22
32.22
32.22
32.22
32.22
32.22
32.22
32.22
32.22
32.22
32.22
32.22
32.22
32.22
32.22
32.22
32.22
32.22
32.22
32.22
32.22
32.22
32.22
32.22
32.22
32.22
32.22
32.22
32.22
32.22
32.22
32.22
32.22
32.22
32.22
32.22
32.22
32.22
32.22
32.22
32.22
32.22
32.22
32.22
32.22
32.22
32.22
32.22
32.22
32.22
32.22
32.22
32.22
32.22
32.22
32.22
32.22
32.22
32.22
32.22
32.22
32.22
32.22
32.22
32.22
32.22
32.22
32.22
32.22
32.22
32.22
32.22
32.22
32.22
32.22
32.22
32.22
32.22
32.22
32.22
32.22
32.22
32.22
32.22
32.22
32.22
32.22
32.22
32.22
32.22
32.22
32.22
32.22
32.22
32.22
32.20
32.20
32.20
32.20
32.20
32.20
32.20
32.20
32.20
32.20
32.20
32.20
32.20
32.20
32.20
32.20
32.20
32.20
32.20
32.20
32.20
32.20
32.20
32.20
32.20
32.20
32.20
32.20
32.20
32.20
32.20
32.20
32.20
32.20
32.20
32.20
32.20
32.20
32.20
32.20
32.20
32.20
32.20
32.20
32.20
32.20
32.20
32.20
32.20
32.20
32.20
32.20
32.20
32.20
32.20
32.20
32.20
32.20
32.20
32.20
32.20
32.20
32.20
32.20
32.20
32.20
32.20
32.20
32.20
32.20
32.20
32.20
32.20
32.20
32.20
32.20
32.20
32.20
32.20
32.20
32.20
32.20
32.20
32.20
32.20
32.20
32.20
32.20
32.20
32.20
32.20
32.20
32.20
32.20
32.20
32.20
32.20
32.20
32.20
32.20 | 86.20
86.60
91.80
91.90
90.50
90.50
90.00
90.40
93.80
93.20
93.20
93.20
93.20
93.20
93.20
93.20
93.20
93.20
93.20
93.20
93.20
93.20
93.20
93.20
93.20
93.20
93.20
93.20
93.20
93.20
93.20
93.20
93.20
93.20
93.20
93.20
93.20
93.20
93.20
93.20
93.20
93.20
93.20
93.20
93.20
93.20
93.20
93.20
93.20
93.20
93.20
93.20
93.20
93.20
93.20
93.20
93.20
93.20
93.20
93.20
93.20
93.20
93.20
93.20
93.20
93.20
93.20
93.20
93.20
93.20
93.20
93.20
93.20
93.20
93.20
93.20
93.20
93.20
93.20
93.20
93.20
93.20
93.20
93.20
93.20
93.20
93.20
93.20
93.20
93.20
93.20
93.20
93.20
93.20
93.20
93.20
93.20
93.20
93.20
93.20
93.20
93.20
93.20
93.20
93.20
93.20
93.20
93.20
93.20
93.20
93.20
93.20
93.20
93.20
93.20
93.20
93.20
93.20
93.20
93.20
93.20
93.20
93.20
93.20
93.20
93.20
93.20
93.20
93.20
93.20
93.20
93.20
93.20
93.20
93.20
93.20
93.20
93.20
93.20
93.20
93.20
93.20
93.20
93.20
93.20
93.20
93.20
93.20
93.20
93.20
93.20
93.20
93.20
93.20
93.20
93.20
93.20
93.20
93.20
93.20
93.20
93.20
93.20
93.20
93.20
93.20
93.20
93.20
93.20
93.20
93.20
93.20
93.20
93.20
93.20
93.20
93.20
93.20
93.20
93.20
93.20
93.20
93.20
93.20
93.20
93.20
93.20
93.20
93.20
93.20
93.20
93.20
93.20
93.20
93.20
93.20
93.20
93.20
93.20
93.20
93.20
93.20
93.20
93.20
93.20
93.20
93.20
93.20
93.20
93.20
93.20
93.20
93.20
93.20
93.20
93.20
93.20
93.20
93.20
93.20
93.20
93.20
93.20
93.20
93.20
93.20
93.20
93.20
93.20
93.20
93.20
93.20
93.20
93.20
93.20
93.20
93.20
93.20
93.20
93.20
93.20
93.20
93.20
93.20
93.20
93.20
93.20
93.20
93.20
93.20
93.20
93.20
93.20
93.20
93.20
93.20
93.20
93.20
93.20
93.20
93.20
93.20
93.20
93.20
93.20
93.20
93.20
93.20
93.20
93.20
93.20
93.20
93.20
93.20
93.20
93.20
93.20
93.20
93.20
93.20
93.20
93.20
93.20
93.20
93.20
93.20
93.20
93.20
93.20
93.20
93.20
93.20
93.20
93.20
93.20
93.20
93.20
93.20
93.20
93.20
93.20
93.20
93.20
93.20
93.20
93.20
93.20
93.20
93.20
93.20
93.20
93.20
93.20
93.20
93.20
93.20
93.20
93.20
93.20
93.20
93.20
93.20
93.20
93.20
93.20
93.20
93.20
93.20
93.20
93.20
93.20
93.20
93.20
93.20
93.20
93.20
93.20
93.20
93.20
93.20
93.20 | $\begin{array}{c} 6.0\\ 6.1\\ 6.5\\ 6.5\\ 6.4\\ 6.4\\ 6.4\\ 6.7\\ 6.7\\ 6.7\\ 6.6\\ 6.5\\ 6.6\\ 6.5\\ 6.6\\ 6.5\\ 6.5\\ 6.5$ | 2.8
2.6
2.5
2.5
2.8
3.0
3.0
2.5
2.5
2.5
2.5
2.9
3.0
2.2
2.4
2.4
2.6
2.5
2.7
2.6
2.9
3.0
2.2
2.4
2.6
2.5
2.7
2.6
2.5
2.7
2.6
2.9
3.0
2.2
2.5
2.5
2.9
3.0
2.2
2.5
2.5
2.5
2.5
2.5
2.5
2.5
2.5
2.5 | $\begin{array}{c} 13.1\\ 14.3\\ 5.5\\ 4.0\\ 3.1\\ 4.4\\ 4.3\\ 4.3\\ 4.3\\ 4.3\\ 4.3\\ 4.3\\ 4.3$ |
| HILL HY/20 HILL HY/20 </td <td>//2011/03 //201/</td> <td>2023-03-05
2023-03-05
2023-03-05
2023-03-05
2023-03-05
2023-03-05
2023-03-05
2023-03-05
2023-03-05
2023-03-05
2023-03-05
2023-03-05
2023-03-05
2023-03-05
2023-03-05
2023-03-05
2023-03-05
2023-03-05
2023-03-05
2023-03-05
2023-03-05
2023-03-05
2023-03-05
2023-03-05
2023-03-05
2023-03-05
2023-03-05
2023-03-05
2023-03-05
2023-03-05
2023-03-05
2023-03-05
2023-03-05
2023-03-05
2023-03-05
2023-03-05
2023-03-05
2023-03-05
2023-03-05
2023-03-05
2023-03-05
2023-03-05
2023-03-05
2023-03-05
2023-03-05
2023-03-05
2023-03-05
2023-03-05
2023-03-05
2023-03-05
2023-03-05
2023-03-05
2023-03-05
2023-03-05
2023-03-05
2023-03-05
2023-03-05
2023-03-05
2023-03-05
2023-03-05
2023-03-05
2023-03-05
2023-03-05
2023-03-05
2023-03-05
2023-03-05
2023-03-05
2023-03-05
2023-03-05
2023-03-05
2023-03-05
2023-03-05
2023-03-05
2023-03-05
2023-03-05
2023-03-05
2023-03-05
2023-03-05
2023-03-05
2023-03-05
2023-03-05
2023-03-05
2023-03-05
2023-03-05
2023-03-05
2023-03-05
2023-03-05
2023-03-05
2023-03-05
2023-03-05
2023-03-05
2023-03-05
2023-03-05
2023-03-05
2023-03-05
2023-03-05
2023-03-05
2023-03-05
2023-03-05
2023-03-05
2023-03-05
2023-03-05
2023-03-05
2023-03-05
2023-03-05
2023-03-05
2023-03-05
2023-03-05
2023-03-05
2023-03-05
2023-03-05
2023-03-05
2023-03-05
2023-03-05
2023-03-05
2023-03-05
2023-03-05
2023-03-05
2023-03-05
2023-03-05
2023-03-05
2023-03-05
2023-03-05
2023-03-05
2023-03-05
2023-03-05
2023-03-05
2023-03-05
2023-03-05
2023-03-05
2023-03-05
2023-03-05
2023-03-05
2023-03-05
2023-03-05
2023-03-05
2023-03-05
2023-03-05
2023-03-05
2023-03-05
2023-03-05
2023-03-05
2023-03-05
2023-03-05
2023-03-05
2023-03-05
2023-03-05
2023-03-05
2023-03-05
2023-03-05
2023-03-05
2023-03-05
2023-03-05
2023-03-05
2023-03-05
2023-03-05
2023-03-05
2023-03-05
2023-03-05
2023-03-05
2023-03-05
2023-03-05
2023-03-05
2023-03-05
2023-03-05
2023-03-05
2023-03-05
2023-03-05
2023-03-05
2023-03-05
2023-03-05
2023-03-05
2023-03-05
2023-03-05
2023-03-05
2023-03-05
2023-03-05
2023-03-05
2023-03-05
2023-03-05
2023-03-05
2023-03-05
2023-03-05
2023-03-05
2023-03-05
2023-03-05</td> <td>Mid-Ebb
Mid-Ebb
Mid-Ebb
Mid-Ebb
Mid-Ebb
Mid-Ebb
Mid-Ebb
Mid-Ebb
Mid-Ebb
Mid-Ebb
Mid-Ebb
Mid-Ebb
Mid-Ebb
Mid-Ebb
Mid-Ebb
Mid-Ebb
Mid-Ebb
Mid-Ebb
Mid-Ebb
Mid-Ebb
Mid-Ebb
Mid-Ebb
Mid-Ebb
Mid-Ebb
Mid-Ebb
Mid-Ebb
Mid-Ebb
Mid-Ebb
Mid-Ebb
Mid-Ebb
Mid-Ebb
Mid-Ebb
Mid-Ebb
Mid-Ebb
Mid-Ebb
Mid-Ebb
Mid-Ebb
Mid-Ebb
Mid-Ebb
Mid-Ebb
Mid-Ebb
Mid-Ebb
Mid-Ebb
Mid-Ebb
Mid-Ebb
Mid-Ebb
Mid-Ebb
Mid-Ebb
Mid-Ebb
Mid-Ebb
Mid-Ebb
Mid-Ebb
Mid-Ebb
Mid-Ebb
Mid-Ebb
Mid-Ebb
Mid-Ebb
Mid-Ebb
Mid-Ebb
Mid-Ebb
Mid-Ebb
Mid-Ebb
Mid-Ebb
Mid-Ebb
Mid-Ebb
Mid-Ebb
Mid-Ebb
Mid-Ebb
Mid-Ebb
Mid-Ebb
Mid-Ebb
Mid-Ebb
Mid-Ebb
Mid-Ebb
Mid-Ebb
Mid-Ebb
Mid-Ebb
Mid-Ebb
Mid-Ebb
Mid-Ebb
Mid-Ebb
Mid-Ebb
Mid-Ebb
Mid-Ebb
Mid-Ebb
Mid-Ebb
Mid-Ebb
Mid-Ebb
Mid-Ebb
Mid-Ebb
Mid-Ebb
Mid-Ebb
Mid-Ebb
Mid-Ebb
Mid-Ebb
Mid-Ebb
Mid-Ebb
Mid-Ebb
Mid-Ebb
Mid-Ebb
Mid-Ebb
Mid-Ebb
Mid-Ebb
Mid-Ebb
Mid-Ebb
Mid-Ebb
Mid-Ebb
Mid-Ebb
Mid-Ebb
Mid-Ebb
Mid-Ebb
Mid-Ebb
Mid-Ebb
Mid-Ebb
Mid-Ebb
Mid-Ebb
Mid-Ebb
Mid-Ebb
Mid-Ebb
Mid-Ebb
Mid-Ebb
Mid-Ebb
Mid-Ebb
Mid-Ebb
Mid-Ebb
Mid-Ebb
Mid-Ebb
Mid-Ebb
Mid-Ebb
Mid-Ebb
Mid-Ebb
Mid-Ebb
Mid-Ebb
Mid-Ebb
Mid-Ebb
Mid-Ebb
Mid-Ebb
Mid-Ebb
Mid-Ebb
Mid-Ebb
Mid-Ebb
Mid-Ebb
Mid-Ebb
Mid-Ebb
Mid-Ebb
Mid-Ebb
Mid-Ebb
Mid-Ebb
Mid-Ebb
Mid-Ebb
Mid-Ebb
Mid-Ebb
Mid-Ebb
Mid-Ebb
Mid-Ebb
Mid-Ebb
Mid-Ebb
Mid-Ebb
Mid-Ebb
Mid-Ebb
Mid-Ebb
Mid-Ebb
Mid-Ebb
Mid-Ebb
Mid-Ebb
Mid-Ebb
Mid-Ebb
Mid-Ebb
Mid-Ebb
Mid-Ebb
Mid-Ebb
Mid-Ebb
Mid-Ebb
Mid-Ebb
Mid-Ebb
Mid-Ebb
Mid-Ebb
Mid-Ebb
Mid-Ebb
Mid-Ebb
Mid-Ebb
Mid-Ebb
Mid-Ebb
Mid-Ebb
Mid-Ebb
Mid-Ebb
Mid-Ebb
Mid-Ebb
Mid-Ebb
Mid-Ebb
Mid-Ebb
Mid-Ebb
Mid-Ebb
Mid-Ebb
Mid-Ebb
Mid-Ebb
Mid-Ebb
Mid-Ebb
Mid-Ebb
Mid-Ebb
Mid-Ebb
Mid-Ebb
Mid-Ebb
Mid-Ebb
Mid-Ebb
Mid-Ebb
Mid-Ebb
Mid-Ebb
Mid-Ebb
Mid-Ebb
Mid-Ebb
Mid-Ebb
Mid-Ebb
Mid-Ebb
Mid-Ebb
Mid-Ebb
Mid-Ebb
Mid-Ebb
Mid-Ebb
Mid-Ebb
Mid-Ebb</td> <td>Fine Fine Fine</td> <td>155 155 155 155 155 155 155 155 155 155 155 155 157 157 157 157 158(N) 150(N) 1510(N) 1510(N) 1510(N) 1510(N) 154(N3) 584(N3) 584(N3) 584(N3) 584(N3) 584(N3) 584(N3) 584(N3)</td> <td>$\begin{array}{l} 15.82.29\\ 15.59.06\\ 15.59.06\\ 15.58.16\\ 15.58.16\\ 15.58.16\\ 15.58.16\\ 15.58.16\\ 15.58.16\\ 15.58.16\\ 15.58.16\\ 15.58.16\\ 16.08.26\\ 16.08.26\\ 16.08.26\\ 16.08.18\\ 16.08.26\\ 16.08.18\\ 16.08.26\\ 16.08.18\\ 16.08.26\\ 16.08.18\\ 16.08.26\\ 16.08.18\\ 16.08.26\\
16.08.26\\ 16.08.26\\$</td> <td>$\begin{array}{c} 1.0\\ 1.0\\ 1.0\\ 1.0\\ 1.0\\ 1.0\\ 1.0\\ 1.0\\$</td> <td>Surface 1 Middle 2 Middle 2 Middle 2 Bottom 3 Bottom 3 Bottom 3 Surface 1 Bottom 3 Bottom 3 Bottom 3 Bottom 3 Surface 1 Bottom 3 Bottom 3 Bottom 3 Bottom 3 Surface 1 Bottom 3 Surface 1 Bottom 3 Surface 1 Bottom 3 Surface 1 Middle 2 Bottom 3 Surface 1 Bottom 3 Surface 1 Bottom 3 Bottom 3 Bottom 3 Bottom 3</td> <td>1
1
1
1
1
1
1
2
1
1
2
1
1
2
1
1
2
1
1
2
1
1
2
1
1
2
1
1
2
1
1
2
1
1
2
1
1
2
1
1
2
1
1
2
1
1
2
1
1
2
1
1
2
1
1
2
1
1
2
1
1
2
1
1
2
1
1
2
1
1
2
1
1
2
1
1
2
1
1
2
1
1
2
1
1
2
1
1
2
1
1
2
1
1
2
1
1
2
1
1
2
1
1
2
1
1
2
1
1
2
1
1
2
1
1
2
1
1
2
1
1
2
1
1
2
1
1
2
1
1
2
1
1
2
1
1
2
1
1
2
1
1
2
1
1
2
1
1
2
1
1
2
1
1
2
1
1
2
1
1
2
1
1
2
1
1
2
1
1
2
2
1
1
2
1
1
2
1
1
2
1
1
2
1
1
2
1
1
2
1
1
2
1
2
1
2
1
2
1
2
2
1
1
2
2
1
1
2
2
1
1
2
2
1
1
2
2
1
1
2
2
1
1
2
2
1
1
2
2
1
2
1
2
1
2
2
1
2
2
1
2
2
1
1
2
2
1
2
2
1
2
2
1
2
2
1
2
2
1
2
2
1
2
2
1
2
2
1
2
2
1
2
2
1
2
2
1
2
2
1
2
2
1
2
2
1
2
2
1
2
2
1
2
2
1
2
2
2
1
2
2
2
1
2
2
2
2
2
2
2
2
2
2
2
2
2</td> <td>18.23 18.26 18.06 18.07 18.08 18.07 18.28 18.27 18.28 18.29 18.21 18.22 18.23 18.24 18.24 18.23 18.24 18.23 18.24 18.27 18.23 18.24 18.27 18.29 18.21 17.91 17.93 18.29 18.27 18.29 18.29 18.29 18.29 18.29 18.24</td> <td>8.08
8.09
8.07
8.06
8.06
8.06
8.08
8.08
8.08
8.09
8.09
8.09
8.09
8.09</td> <td>32.11
32.11
32.84
32.00
32.94
32.98
32.97
32.14
32.23
32.23
32.24
32.23
32.25
32.21
32.23
32.22
32.21
32.23
32.22
32.21
32.20
32.20
32.20
32.20
32.20
32.21
32.24
31.69
32.24
31.69
32.28
32.29
32.24
31.69
32.28
32.29
32.29
32.29
32.29
32.29
32.29
32.29
32.29
32.29
32.29
32.29
32.29
32.29
32.29
32.29
32.29
32.24
32.29
32.24
32.29
32.24
32.29
32.24
32.29
32.24
32.29
32.24
32.29
32.24
32.29
32.24
32.29
32.24
32.29
32.24
32.29
32.24
32.24
32.24
32.29
32.24
32.24
32.29
32.24
32.29
32.24
32.24
32.29
32.24
32.29
32.24
32.29
32.29
32.29
32.29
32.29
32.29
32.29
32.29
32.29
32.29
32.29
32.29
32.29
32.29
32.29
32.29
32.29
32.29
32.29
32.29
32.29
32.29
32.29
32.29
32.29
32.29
32.29
32.29
32.29
32.29
32.29
32.29
32.29
32.29
32.29
32.29
32.29
32.29
32.29
32.29
32.29
32.29
32.29
32.29
32.29
32.29
32.29
32.29
32.29
32.29
32.29
32.29
32.29
32.29
32.29
32.29
32.29
32.29
32.29
32.29
32.29
32.29
32.29
32.29
32.29
32.29
32.29
32.29
32.29
32.29
32.29
32.29
32.29
32.29
32.29
32.29
32.29
32.29
32.29
32.29
32.29
32.29
32.29
32.29
32.29
32.29
32.29
32.29
32.29
32.29
32.29
32.29
32.29
32.29
32.29
32.29
32.29
32.29
32.29
32.29
32.29
32.29
32.29
32.29
32.29
32.29
32.29
32.29
32.29
32.29
32.29
32.29
32.29
32.29
32.29
32.29
32.29
32.29
32.29
32.29
32.29
32.29
32.29
32.29
32.29
32.29
32.29
32.29
32.29
32.29
32.29
32.29
32.29
32.29
32.29
32.29
32.29
32.29
32.29
32.29
32.29
32.29
32.29
32.29
32.29
32.29
32.29
32.29
32.29
32.29
32.29
32.29
32.29
32.29
32.29
32.20
32.00
32.00
32.00
32.000000000000</td> <td>$\begin{array}{c} 91.80\\ 91.80\\ 90.50\\ 90.10\\ 89.60\\ 90.40\\ 93.80\\ 93.20\\ 93.80\\ 93.20\\ 93.80\\ 93.20\\ 93.30\\ 93.30\\ 93.30\\ 93.30\\ 93.30\\ 93.30\\ 93.30\\ 93.30\\ 93.30\\ 93.30\\ 93.30\\ 93.30\\ 93.20\\ 93.20\\ 93.20\\ 93.80\\ 93.20\\ 93.80\\ 93.20\\ 93.80\\ 87.00\\ 87$</td> <td>$\begin{array}{c} 6.5\\ 6.5\\ 6.4\\ 6.4\\ 6.4\\ 6.4\\ 6.7\\ 6.7\\ 6.6\\ 6.5\\ 6.7\\ 6.6\\ 6.5\\ 6.7\\ 6.6\\ 6.5\\ 6.5\\ 6.5\\ 6.5\\ 6.5\\ 6.5\\ 6.5$</td> <td>2.5
2.5
2.8
3.0
2.5
2.5
2.9
3.0
2.5
2.5
2.7
2.6
2.7
2.6
2.5
2.7
2.6
2.5
2.7
2.6
2.5
2.7
2.6
2.5
2.7
2.6
2.5
2.7
2.6
2.5
2.7
2.6
2.5
2.7
2.6
2.5
2.7
2.6
2.5
2.7
2.6
2.5
2.7
2.6
2.5
2.7
2.6
2.5
2.7
2.7
2.6
2.5
2.7
2.7
2.6
2.7
2.7
2.7
2.7
2.7
2.7
2.7
2.7
2.7
2.7</td> <td>$\begin{array}{c} 5.5\\ -5.5\\ -4.0\\ -3.1\\ -4.4\\ -5.3\\ -4.3\\ -4.3\\ -4.3\\ -4.3\\ -5.9\\ -5.1\\ -5.0\\ -4.5\\ -4.1\\ -5.3\\ -4.5\\ -4.1\\ -5.3\\ -4.5\\ -4.1\\ -5.3\\ -4.5\\ -4.1\\ -5.3\\ -4.5\\ -5.3\\ -4.5\\ -5.3\\ -3.3\\ -3.3\\ -3.5\\ -3.9\\ -3.7\\
-3.9\\ -3.7\\ -3.9\\ -3.7\\ -3.9\\ -3.7\\ -3.9\\ -3.7\\ -3.9\\ -3.7\\ -3.9\\ -3.9\\ -3.7\\ -3.9\\$</td> | //2011/03 //201/ |
2023-03-05
2023-03-05
2023-03-05
2023-03-05
2023-03-05
2023-03-05
2023-03-05
2023-03-05
2023-03-05
2023-03-05
2023-03-05
2023-03-05
2023-03-05
2023-03-05
2023-03-05
2023-03-05
2023-03-05
2023-03-05
2023-03-05
2023-03-05
2023-03-05
2023-03-05
2023-03-05
2023-03-05
2023-03-05
2023-03-05
2023-03-05
2023-03-05
2023-03-05
2023-03-05
2023-03-05
2023-03-05
2023-03-05
2023-03-05
2023-03-05
2023-03-05
2023-03-05
2023-03-05
2023-03-05
2023-03-05
2023-03-05
2023-03-05
2023-03-05
2023-03-05
2023-03-05
2023-03-05
2023-03-05
2023-03-05
2023-03-05
2023-03-05
2023-03-05
2023-03-05
2023-03-05
2023-03-05
2023-03-05
2023-03-05
2023-03-05
2023-03-05
2023-03-05
2023-03-05
2023-03-05
2023-03-05
2023-03-05
2023-03-05
2023-03-05
2023-03-05
2023-03-05
2023-03-05
2023-03-05
2023-03-05
2023-03-05
2023-03-05
2023-03-05
2023-03-05
2023-03-05
2023-03-05
2023-03-05
2023-03-05
2023-03-05
2023-03-05
2023-03-05
2023-03-05
2023-03-05
2023-03-05
2023-03-05
2023-03-05
2023-03-05
2023-03-05
2023-03-05
2023-03-05
2023-03-05
2023-03-05
2023-03-05
2023-03-05
2023-03-05
2023-03-05
2023-03-05
2023-03-05
2023-03-05
2023-03-05
2023-03-05
2023-03-05
2023-03-05
2023-03-05
2023-03-05
2023-03-05
2023-03-05
2023-03-05
2023-03-05
2023-03-05
2023-03-05
2023-03-05
2023-03-05
2023-03-05
2023-03-05
2023-03-05
2023-03-05
2023-03-05
2023-03-05
2023-03-05
2023-03-05
2023-03-05
2023-03-05
2023-03-05
2023-03-05
2023-03-05
2023-03-05
2023-03-05
2023-03-05
2023-03-05
2023-03-05
2023-03-05
2023-03-05
2023-03-05
2023-03-05
2023-03-05
2023-03-05
2023-03-05
2023-03-05
2023-03-05
2023-03-05
2023-03-05
2023-03-05
2023-03-05
2023-03-05
2023-03-05
2023-03-05
2023-03-05
2023-03-05
2023-03-05
2023-03-05
2023-03-05
2023-03-05
2023-03-05
2023-03-05
2023-03-05
2023-03-05
2023-03-05
2023-03-05
2023-03-05
2023-03-05
2023-03-05
2023-03-05
2023-03-05
2023-03-05
2023-03-05
2023-03-05
2023-03-05
2023-03-05
2023-03-05
2023-03-05
2023-03-05
2023-03-05
2023-03-05
2023-03-05
2023-03-05
2023-03-05
2023-03-05
2023-03-05
2023-03-05
2023-03-05
2023-03-05
2023-03-05
2023-03-05
2023-03-05
2023-03-05 | Mid-Ebb
Mid-Ebb
Mid-Ebb
Mid-Ebb
Mid-Ebb
Mid-Ebb
Mid-Ebb
Mid-Ebb
Mid-Ebb
Mid-Ebb
Mid-Ebb
Mid-Ebb
Mid-Ebb
Mid-Ebb
Mid-Ebb
Mid-Ebb
Mid-Ebb
Mid-Ebb
Mid-Ebb
Mid-Ebb
Mid-Ebb
Mid-Ebb
Mid-Ebb
Mid-Ebb
Mid-Ebb
Mid-Ebb
Mid-Ebb
Mid-Ebb
Mid-Ebb
Mid-Ebb
Mid-Ebb
Mid-Ebb
Mid-Ebb
Mid-Ebb
Mid-Ebb
Mid-Ebb
Mid-Ebb
Mid-Ebb
Mid-Ebb
Mid-Ebb
Mid-Ebb
Mid-Ebb
Mid-Ebb
Mid-Ebb
Mid-Ebb
Mid-Ebb
Mid-Ebb
Mid-Ebb
Mid-Ebb
Mid-Ebb
Mid-Ebb
Mid-Ebb
Mid-Ebb
Mid-Ebb
Mid-Ebb
Mid-Ebb
Mid-Ebb
Mid-Ebb
Mid-Ebb
Mid-Ebb
Mid-Ebb
Mid-Ebb
Mid-Ebb
Mid-Ebb
Mid-Ebb
Mid-Ebb
Mid-Ebb
Mid-Ebb
Mid-Ebb
Mid-Ebb
Mid-Ebb
Mid-Ebb
Mid-Ebb
Mid-Ebb
Mid-Ebb
Mid-Ebb
Mid-Ebb
Mid-Ebb
Mid-Ebb
Mid-Ebb
Mid-Ebb
Mid-Ebb
Mid-Ebb
Mid-Ebb
Mid-Ebb
Mid-Ebb
Mid-Ebb
Mid-Ebb
Mid-Ebb
Mid-Ebb
Mid-Ebb
Mid-Ebb
Mid-Ebb
Mid-Ebb
Mid-Ebb
Mid-Ebb
Mid-Ebb
Mid-Ebb
Mid-Ebb
Mid-Ebb
Mid-Ebb
Mid-Ebb
Mid-Ebb
Mid-Ebb
Mid-Ebb
Mid-Ebb
Mid-Ebb
Mid-Ebb
Mid-Ebb
Mid-Ebb
Mid-Ebb
Mid-Ebb
Mid-Ebb
Mid-Ebb
Mid-Ebb
Mid-Ebb
Mid-Ebb
Mid-Ebb
Mid-Ebb
Mid-Ebb
Mid-Ebb
Mid-Ebb
Mid-Ebb
Mid-Ebb
Mid-Ebb
Mid-Ebb
Mid-Ebb
Mid-Ebb
Mid-Ebb
Mid-Ebb
Mid-Ebb
Mid-Ebb
Mid-Ebb
Mid-Ebb
Mid-Ebb
Mid-Ebb
Mid-Ebb
Mid-Ebb
Mid-Ebb
Mid-Ebb
Mid-Ebb
Mid-Ebb
Mid-Ebb
Mid-Ebb
Mid-Ebb
Mid-Ebb
Mid-Ebb
Mid-Ebb
Mid-Ebb
Mid-Ebb
Mid-Ebb
Mid-Ebb
Mid-Ebb
Mid-Ebb
Mid-Ebb
Mid-Ebb
Mid-Ebb
Mid-Ebb
Mid-Ebb
Mid-Ebb
Mid-Ebb
Mid-Ebb
Mid-Ebb
Mid-Ebb
Mid-Ebb
Mid-Ebb
Mid-Ebb
Mid-Ebb
Mid-Ebb
Mid-Ebb
Mid-Ebb
Mid-Ebb
Mid-Ebb
Mid-Ebb
Mid-Ebb
Mid-Ebb
Mid-Ebb
Mid-Ebb
Mid-Ebb
Mid-Ebb
Mid-Ebb
Mid-Ebb
Mid-Ebb
Mid-Ebb
Mid-Ebb
Mid-Ebb
Mid-Ebb
Mid-Ebb
Mid-Ebb
Mid-Ebb
Mid-Ebb
Mid-Ebb
Mid-Ebb
Mid-Ebb
Mid-Ebb
Mid-Ebb
Mid-Ebb
Mid-Ebb
Mid-Ebb
Mid-Ebb
Mid-Ebb
Mid-Ebb
Mid-Ebb
Mid-Ebb
Mid-Ebb
Mid-Ebb
Mid-Ebb
Mid-Ebb
Mid-Ebb
Mid-Ebb
Mid-Ebb
Mid-Ebb
Mid-Ebb
Mid-Ebb
Mid-Ebb
Mid-Ebb
Mid-Ebb
Mid-Ebb
Mid-Ebb
Mid-Ebb
Mid-Ebb

 | Fine | 155 155 155 155 155 155 155 155 155 155 155 155 157 157 157 157 158(N) 150(N) 1510(N) 1510(N) 1510(N) 1510(N) 154(N3) 584(N3) 584(N3) 584(N3) 584(N3) 584(N3) 584(N3) 584(N3)
 | $\begin{array}{l} 15.82.29\\ 15.59.06\\ 15.59.06\\ 15.58.16\\ 15.58.16\\ 15.58.16\\ 15.58.16\\ 15.58.16\\ 15.58.16\\ 15.58.16\\ 15.58.16\\ 15.58.16\\ 16.08.26\\ 16.08.26\\ 16.08.26\\ 16.08.18\\ 16.08.26\\ 16.08.18\\ 16.08.26\\ 16.08.18\\ 16.08.26\\ 16.08.18\\ 16.08.26\\ 16.08.18\\ 16.08.26\\$ | $\begin{array}{c} 1.0\\ 1.0\\ 1.0\\ 1.0\\ 1.0\\ 1.0\\ 1.0\\ 1.0\\$ | Surface 1 Middle 2 Middle 2 Middle 2 Bottom 3 Bottom 3 Bottom 3 Surface 1 Bottom 3 Bottom 3 Bottom 3 Bottom 3 Surface 1 Bottom 3 Bottom 3 Bottom 3 Bottom 3 Surface 1 Bottom 3 Surface 1 Bottom 3 Surface 1 Bottom 3 Surface 1 Middle 2 Bottom 3 Surface 1 Bottom 3 Surface 1 Bottom 3 Bottom 3 Bottom 3 Bottom 3
 | 1
1
1
1
1
1
1
2
1
1
2
1
1
2
1
1
2
1
1
2
1
1
2
1
1
2
1
1
2
1
1
2
1
1
2
1
1
2
1
1
2
1
1
2
1
1
2
1
1
2
1
1
2
1
1
2
1
1
2
1
1
2
1
1
2
1
1
2
1
1
2
1
1
2
1
1
2
1
1
2
1
1
2
1
1
2
1
1
2
1
1
2
1
1
2
1
1
2
1
1
2
1
1
2
1
1
2
1
1
2
1
1
2
1
1
2
1
1
2
1
1
2
1
1
2
1
1
2
1
1
2
1
1
2
1
1
2
1
1
2
1
1
2
1
1
2
1
1
2
1
1
2
1
1
2
1
1
2
1
1
2
1
1
2
1
1
2
1
1
2
2
1
1
2
1
1
2
1
1
2
1
1
2
1
1
2
1
1
2
1
1
2
1
2
1
2
1
2
1
2
2
1
1
2
2
1
1
2
2
1
1
2
2
1
1
2
2
1
1
2
2
1
1
2
2
1
1
2
2
1
2
1
2
1
2
2
1
2
2
1
2
2
1
1
2
2
1
2
2
1
2
2
1
2
2
1
2
2
1
2
2
1
2
2
1
2
2
1
2
2
1
2
2
1
2
2
1
2
2
1
2
2
1
2
2
1
2
2
1
2
2
1
2
2
1
2
2
2
1
2
2
2
1
2
2
2
2
2
2
2
2
2
2
2
2
2 | 18.23 18.26 18.06 18.07 18.08 18.07 18.28 18.27 18.28 18.29 18.21 18.22 18.23 18.24 18.24 18.23 18.24 18.23 18.24 18.27 18.23 18.24 18.27 18.29 18.21 17.91 17.93 18.29 18.27 18.29 18.29 18.29 18.29 18.29 18.24
 | 8.08
8.09
8.07
8.06
8.06
8.06
8.08
8.08
8.08
8.09
8.09
8.09
8.09
8.09 | 32.11
32.11
32.84
32.00
32.94
32.98
32.97
32.14
32.23
32.23
32.24
32.23
32.25
32.21
32.23
32.22
32.21
32.23
32.22
32.21
32.20
32.20
32.20
32.20
32.20
32.21
32.24
31.69
32.24
31.69
32.28
32.29
32.24
31.69
32.28
32.29
32.29
32.29
32.29
32.29
32.29
32.29
32.29
32.29
32.29
32.29
32.29
32.29
32.29
32.29
32.29
32.24
32.29
32.24
32.29
32.24
32.29
32.24
32.29
32.24
32.29
32.24
32.29
32.24
32.29
32.24
32.29
32.24
32.29
32.24
32.29
32.24
32.24
32.24
32.29
32.24
32.24
32.29
32.24
32.29
32.24
32.24
32.29
32.24
32.29
32.24
32.29
32.29
32.29
32.29
32.29
32.29
32.29
32.29
32.29
32.29
32.29
32.29
32.29
32.29
32.29
32.29
32.29
32.29
32.29
32.29
32.29
32.29
32.29
32.29
32.29
32.29
32.29
32.29
32.29
32.29
32.29
32.29
32.29
32.29
32.29
32.29
32.29
32.29
32.29
32.29
32.29
32.29
32.29
32.29
32.29
32.29
32.29
32.29
32.29
32.29
32.29
32.29
32.29
32.29
32.29
32.29
32.29
32.29
32.29
32.29
32.29
32.29
32.29
32.29
32.29
32.29
32.29
32.29
32.29
32.29
32.29
32.29
32.29
32.29
32.29
32.29
32.29
32.29
32.29
32.29
32.29
32.29
32.29
32.29
32.29
32.29
32.29
32.29
32.29
32.29
32.29
32.29
32.29
32.29
32.29
32.29
32.29
32.29
32.29
32.29
32.29
32.29
32.29
32.29
32.29
32.29
32.29
32.29
32.29
32.29
32.29
32.29
32.29
32.29
32.29
32.29
32.29
32.29
32.29
32.29
32.29
32.29
32.29
32.29
32.29
32.29
32.29
32.29
32.29
32.29
32.29
32.29
32.29
32.29
32.29
32.29
32.29
32.29
32.29
32.29
32.29
32.29
32.29
32.29
32.29
32.29
32.29
32.29
32.29
32.29
32.29
32.29
32.29
32.29
32.29
32.20
32.00
32.00
32.00
32.000000000000 | $\begin{array}{c} 91.80\\ 91.80\\ 90.50\\ 90.10\\ 89.60\\ 90.40\\ 93.80\\ 93.20\\ 93.80\\ 93.20\\ 93.80\\ 93.20\\ 93.30\\ 93.30\\ 93.30\\ 93.30\\ 93.30\\ 93.30\\ 93.30\\ 93.30\\ 93.30\\ 93.30\\ 93.30\\ 93.30\\ 93.20\\ 93.20\\ 93.20\\ 93.80\\ 93.20\\ 93.80\\ 93.20\\ 93.80\\ 87.00\\ 87$ | $\begin{array}{c} 6.5\\ 6.5\\ 6.4\\ 6.4\\ 6.4\\ 6.4\\ 6.7\\ 6.7\\ 6.6\\ 6.5\\ 6.7\\ 6.6\\ 6.5\\ 6.7\\ 6.6\\ 6.5\\ 6.5\\ 6.5\\ 6.5\\ 6.5\\ 6.5\\ 6.5$ | 2.5
2.5
2.8
3.0
2.5
2.5
2.9
3.0
2.5
2.5
2.7
2.6
2.7
2.6
2.5
2.7
2.6
2.5
2.7
2.6
2.5
2.7
2.6
2.5
2.7
2.6
2.5
2.7
2.6
2.5
2.7
2.6
2.5
2.7
2.6
2.5
2.7
2.6
2.5
2.7
2.6
2.5
2.7
2.6
2.5
2.7
2.6
2.5
2.7
2.7
2.6
2.5
2.7
2.7
2.6
2.7
2.7
2.7
2.7
2.7
2.7
2.7
2.7
2.7
2.7 | $\begin{array}{c} 5.5\\ -5.5\\ -4.0\\ -3.1\\ -4.4\\ -5.3\\ -4.3\\ -4.3\\ -4.3\\ -4.3\\ -5.9\\ -5.1\\ -5.0\\ -4.5\\ -4.1\\ -5.3\\ -4.5\\ -4.1\\ -5.3\\ -4.5\\ -4.1\\ -5.3\\ -4.5\\ -4.1\\ -5.3\\ -4.5\\ -5.3\\ -4.5\\ -5.3\\ -3.3\\ -3.3\\ -3.5\\ -3.9\\ -3.7\\ -3.9\\ -3.9\\ -3.7\\ -3.9\\
-3.9\\ -3.9\\ -3.9\\ -3.9\\ -3.9\\ -3.9\\ $ |
| HKLR HY/20 HKLR HY/20 </td <td>//2011/03 //2011/03 //2011/03 //2011/03 //2011/03 //2011/04 //2011/05 //2011/05 //2011/06 //2011/06 //2011/07 //2011/07 //2011/07 //2011/08</td> <td>2025-03-05
2025-03-05
2025-03-05
2025-03-05
2025-03-05
2025-03-05
2025-03-05
2025-03-05
2025-03-05
2025-03-05
2025-03-05
2025-03-05
2025-03-05
2025-03-05
2025-03-05
2025-03-05
2025-03-05
2025-03-05
2025-03-05
2025-03-05
2025-03-05
2025-03-05
2025-03-05
2025-03-05
2025-03-05
2025-03-05
2025-03-05
2025-03-05
2025-03-05
2025-03-05
2025-03-05
2025-03-05
2025-03-05
2025-03-05
2025-03-05
2025-03-05
2025-03-05
2025-03-05
2025-03-05
2025-03-05
2025-03-05
2025-03-05
2025-03-05
2025-03-05
2025-03-05
2025-03-05
2025-03-05
2025-03-05
2025-03-05
2025-03-05
2025-03-05
2025-03-05
2025-03-05
2025-03-05
2025-03-05
2025-03-05
2025-03-05
2025-03-05
2025-03-05
2025-03-05
2025-03-05
2025-03-05
2025-03-05
2025-03-05
2025-03-05
2025-03-05
2025-03-05
2025-03-05
2025-03-05
2025-03-05
2025-03-05
2025-03-05
2025-03-05
2025-03-05
2025-03-05
2025-03-05
2025-03-05
2025-03-05
2025-03-05
2025-03-05
2025-03-05
2025-03-05
2025-03-05
2025-03-05
2025-03-05
2025-03-05
2025-03-05
2025-03-05
2025-03-05
2025-03-05
2025-03-05
2025-03-05
2025-03-05
2025-03-05
2025-03-05
2025-03-05
2025-03-05
2025-03-05
2025-03-05
2025-03-05
2025-03-05
2025-03-05
2025-03-05
2025-03-05
2025-03-05
2025-03-05
2025-03-05
2025-03-05
2025-03-05
2025-03-05
2025-03-05
2025-03-05
2025-03-05
2025-03-05
2025-03-05
2025-03-05
2025-03-05
2025-03-05
2025-03-05
2025-03-05
2025-03-05
2025-03-05
2025-03-05
2025-03-05
2025-03-05
2025-03-05
2025-03-05
2025-03-05
2025-03-05
2025-03-05
2025-03-05
2025-03-05
2025-03-05
2025-03-05
2025-03-05
2025-03-05
2025-03-05
2025-03-05
2025-03-05
2025-03-05
2025-03-05
2025-03-05
2025-03-05
2025-03-05
2025-03-05
2025-03-05
2025-03-05
2025-03-05
2025-03-05
2025-03-05
2025-03-05
2025-03-05
2025-03-05
2025-03-05
2025-03-05
2025-03-05
2025-03-05
2025-03-05
2025-03-05
2025-03-05
2025-03-05
2025-03-05
2025-03-05
2025-03-05
2025-03-05
2025-03-05
2025-03-05
2025-03-05
2025-03-05
2025-03-05
2025-03-05
2025-03-05
2025-03-05
2025-03-05
2025-03-05
2025-03-05
2025-03-05
2025-03-05
2025-03-05
2025-03-05
2025-03-05
2025-03-05
2025-03-05
2025-03-05
2025-03-05
2025-03-05</td> <td>Mid-Ebb Mid-Ebb <td< td=""><td>Fine Fine Fine</td><td>155 155 155 155 15(M)6 15(M)6 15(M)6 15(M)6 15(M)6 15(M)6 15(M)6 157 157 157 158(N) 1510(N) 1510(N)</td><td>$\begin{array}{l} 15:99:06\\ 15:58:52\\ 15:58:52\\ 15:58:61\\ 15:58:07\\ 15:58:07\\ 15:58:07\\ 15:58:07\\ 15:58:07\\ 16:08:15\\ 16:08:15\\ 16:08:15\\ 16:08:16\\ 16:17:14\\ 16:08:16\\ 16:17:14\\ 16:17:14\\ 16:17:14\\ 16:17:14\\ 16:17:14\\ 16:17:14\\ 16:49:13\\ 16:49:13\\ 16:27:07\\ 16:26:46\\ 16:26:56\\ 16:26:38\\ 16:33:10\\ 16:34:10\\ 16:34:10\\ 15:34:15\\ 15:44:54\\ 15:42:54\\ 16:23:25\\ 16:22:24\\ 16:22:24\\ 16:22:24\\ 16:22:24\\ 16:22:24\\ 16:22:24\\ 16:22:24\\ 16:22:24\\ 16:23:27\\ 16:23:27\\$</td><td>4.4
4.4
7.7
7.7
1.0
1.0
2.2
2.2
1.0
1.0
2.3
1.0
1.0
2.3
2.3
1.0
1.0
2.9
2.9
2.9
1.0
1.0
2.2
2.9
1.0
1.0
2.9
2.9
2.9
1.0
1.0
1.0
2.2
2.9
1.0
1.0
2.2
2.9
1.0
1.0
2.2
2.2
1.0
1.0
1.0
2.2
2.3
1.0
1.0
2.2
2.3
1.0
1.0
2.2
2.3
1.0
1.0
2.2
2.3
1.0
1.0
2.2
2.3
1.0
1.0
2.2
2.3
1.0
1.0
2.2
2.3
1.0
1.0
2.2
2.3
1.0
1.0
1.0
2.2
2.3
1.0
1.0
2.2
2.9
2.9
2.9
1.0
1.0
1.0
2.2
2.9
2.9
2.9
1.0
1.0
2.2
2.9
2.9
2.9
1.0
1.0
1.0
2.2
2.9
2.9
1.0
1.0
1.0
2.2
2.9
2.9
2.9
1.0
1.0
2.2
2.5
1.0
1.0
2.2
2.5
1.0
1.0
2.2
2.5
1.0
1.0
2.2
2.5
2.5
1.0
1.0
2.2
2.5
1.0
1.0
2.2
2.5
1.0
1.0
2.2
2.5
1.0
1.0
2.5
2.5
2.5
1.0
1.0
2.5
2.5
2.5
2.5
1.0
1.0
2.2
2.5
2.5
1.0
1.0
2.2
2.5
2.5
1.0
1.0
2.2
2.5
2.5
2.5
2.5
2.5
2.5
2.5
2.5
2.5</td><td>Middle 2 Middle 2 Bottom 3 Bottom 3 Surface 1 Surface 1 Bottom 3 Bottom 3 Bottom 3 Bottom 3 Surface 1 Middle 2 Bottom 3 Surface 1 Surface 1 Bottom 3 Bottom 3 Surface 1 Surface 1 Bottom 3 Bottom
3<</td><td>1
1
1
1
1
1
1
2
1
1
2
1
1
2
1
1
2
1
1
2
1
1
2
1
1
2
1
1
2
1
1
2
1
1
2
1
1
2
1
1
2
1
1
2
1
1
2
1
1
2
1
1
2
1
1
2
1
1
2
1
1
2
1
1
2
1
1
2
1
1
2
1
1
2
1
1
2
1
1
2
1
1
2
1
1
2
1
1
2
1
1
2
1
1
2
1
1
2
1
1
2
1
1
2
1
1
2
1
1
2
1
1
2
1
1
2
1
1
2
1
1
2
1
1
2
1
1
2
1
1
2
1
1
2
1
1
2
1
1
2
1
1
2
1
1
2
1
1
2
1
1
2
1
1
2
1
1
2
1
1
2
1
1
2
1
1
2
2
1
1
2
2
1
1
2
2
1
1
2
2
1
1
2
2
1
1
2
2
1
1
2
2
1
1
2
2
1
1
2
2
1
1
2
2
1
1
2
2
1
1
2
2
1
1
2
2
1
1
2
2
1
1
2
2
1
1
2
2
1
2
2
1
2
2
1
2
2
1
2
2
1
2
2
1
2
2
1
2
2
1
2
2
1
2
2
1
2
2
1
2
2
1
2
2
1
2
2
1
2
2
1
2
2
1
2
2
1
2
2
1
2
2
1
2
2
1
2
2
1
2
2
1
2
2
1
2
2
2
1
2
2
2
1
2
2
2
1
2
2
2
1
2
2
2
1
2
2
2
2
2
2
2
2
2
2
2
2
2</td><td>18.08 18.05 18.04 18.07 18.28 18.27 18.28 18.27 18.21 18.21 18.23 18.24 18.24 18.24 18.24 18.23 18.24 18.23 18.24 18.27 18.28 18.29 18.27 18.28 18.29 18.29 18.29 18.29 18.24</td><td>8.09
8.07
8.07
8.06
8.06
8.06
8.08
8.08
8.08
8.09
8.09
8.09
8.09
8.09</td><td>32.84
32.88
33.00
32.97
32.14
32.12
32.23
32.24
32.23
32.25
32.21
32.23
32.22
32.21
32.07
32.07
32.07
32.20
32.12
32.12
32.12
32.12
32.24
31.60
32.24
31.60
32.24
31.60
32.28
32.24
31.60
32.28
32.24
31.60
32.28
32.24
32.24
32.24
32.24
32.24
32.24
32.24
32.24
32.24
32.24
32.24
32.24
32.24
32.24
32.24
32.24
32.24
32.24
32.24
32.24
32.24
32.24
32.24
32.24
32.24
32.24
32.24
32.24
32.24
32.24
32.24
32.24
32.24
32.24
32.24
32.24
32.24
32.24
32.24
32.24
32.24
32.24
32.24
32.24
32.24
32.24
32.24
32.24
32.24
32.24
32.24
32.24
32.24
32.24
32.24
32.24
32.24
32.24
32.24
32.24
32.24
32.24
32.24
32.24
32.24
32.24
32.24
32.24
32.24
32.24
32.24
32.24
32.24
32.24
32.24
32.24
32.24
32.24
32.24
32.24
32.24
32.24
32.24
32.24
32.24
32.24
32.24
32.24
32.24
32.24
32.24
32.24
32.24
32.24
32.24
32.24
32.24
32.24
32.24
32.24
32.24
32.24
32.24
32.24
32.24
32.24
32.24
32.24
32.24
32.24
32.24
32.24
32.24
32.24
32.24
32.24
32.24
32.24
32.24
32.24
32.24
32.24
32.24
32.24
32.24
32.24
32.24
32.24
32.24
32.24
32.24
32.24
32.24
32.24
32.24
32.24
32.24
32.24
32.24
32.24
32.24
32.24
32.24
32.24
32.24
32.24
32.24
32.24
32.24
32.24
32.24
32.24
32.24
32.24
32.24
32.24
32.24
32.24
32.24
32.24
32.24
32.24
32.24
32.24
32.24
32.24
32.24
32.24
32.24
32.24
32.24
32.24
32.24
32.24
32.24
32.24
32.24
32.24
32.24
32.24
32.24
32.24
32.24
32.24
32.24
32.24
32.24
32.24
32.24
32.24
32.24
32.24
32.24
32.24
32.24
32.24
32.24
32.24
32.24
32.24
32.24
32.24
32.24
32.24
32.24
32.24
32.24
32.24
32.24
32.24
32.24
32.24
32.24
32.24
32.24
32.24
32.24
32.24
32.24
32.24
32.24
32.24
32.24
32.24
32.24
32.24
32.24
32.24
32.24
32.24
32.24
32.24
32.24
32.24
32.24
32.24
32.24
32.24
32.24
32.24
32.24
32.24
32.24
32.24
32.24
32.24
32.24
32.24
32.24
32.24
32.24
32.24
32.24
32.24
32.24
32.24
32.24
32.24
32.24
32.24
32.24
32.24
32.24
32.24
32.24
32.24
32.24
32.24
32.24
32.24
32.24
32.24
32.24
32.24
32.24
32.24
32.24
32.24
32.24
32.24
32.24
32.24
32.24
32.24
32.24
32.24
32.24
32.24
32.24
32.24
32.24
32.24
32.24
32.24
32.24
32.24
32.24
32.24
32.24
32.24
32.24
32.24
32.24
32.24
32.24
32.24</td><td>90.50
90.10
99.10
93.80
93.80
93.20
93.20
93.20
93.30
93.30
93.30
93.30
93.30
93.30
93.30
93.30
93.30
93.20
93.20
93.20
93.20
93.20
93.20
93.20
93.20
93.20
93.20
93.20
93.20
93.20
93.20
93.20
93.20
93.20
93.20
93.20
93.20
93.20
93.20
93.20
93.20
93.20
93.20
93.20
93.20
93.20
93.20
93.20
93.20
93.20
93.20
93.20
93.20
93.20
93.20
93.20
93.20
93.20
93.20
93.20
93.20
93.20
93.20
93.20
93.20
93.20
93.20
93.20
93.20
93.20
93.20
93.20
93.20
93.20
93.20
93.20
93.20
93.20
93.20
93.20
93.20
93.20
93.20
93.20
93.20
93.20
93.20
93.20
93.20
93.20
93.20
93.20
93.20
93.20
93.20
93.20
93.20
93.20
93.20
93.20
93.20
93.20
93.20
93.20
93.20
93.20
93.20
93.20
93.20
93.20
93.20
93.20
93.20
93.20
93.20
93.20
93.20
93.20
93.20
93.20
93.20
93.20
93.20
93.20
93.20
93.20
93.20
93.20
93.20
93.20
93.20
93.20
93.20
93.20
93.20
93.20
93.20
93.20
93.20
93.20
93.20
93.20
93.20
93.20
93.20
93.20
93.20
93.20
93.20
93.20
93.20
93.20
93.20
93.20
93.20
93.20
93.20
93.20
93.20
93.20
93.20
93.20
93.20
93.20
93.20
93.20
93.20
93.20
93.20
93.20
93.20
93.20
93.20
93.20
93.20
93.20
93.20
93.20
93.20
93.20
93.20
93.20
93.20
93.20
93.20
93.20
93.20
93.20
93.20
93.20
93.20
93.20
93.20
93.20
93.20
93.20
93.20
93.20
93.20
93.20
93.20
93.20
93.20
93.20
93.20
93.20
93.20
93.20
93.20
93.20
93.20
93.20
93.20
93.20
93.20
93.20
93.20
93.20
93.20
93.20
93.20
93.20
93.20
93.20
93.20
93.20
93.20
93.20
93.20
93.20
93.20
93.20
93.20
93.20
93.20
93.20
93.20
93.20
93.20
93.20
93.20
93.20
93.20
93.20
93.20
93.20
93.20
93.20
93.20
93.20
93.20
93.20
93.20
93.20
93.20
93.20
93.20
93.20
93.20
93.20
93.20
93.20
93.20
93.20
93.20
93.20
93.20
93.20
93.20
93.20
93.20
93.20
93.20
93.20
93.20
93.20
93.20
93.20
93.20
93.20
93.20
93.20
93.20
93.20
93.20
93.20
93.20
93.20
93.20
93.20
93.20
93.20
93.20
93.20
93.20
93.20
93.20
93.20
93.20
93.20
93.20
93.20
93.20
93.20
93.20
93.20
93.20
93.20
93.20
93.20
93.20
93.20
93.20
93.20
93.20
93.20
93.20
93.20
93.20
93.20
93.20
93.20
93.20
93.20
93.20
93.20
93.20
93.20
93.20
93.20
93.20
93.20
93.20
93.20
93.20
93.20
93.20
93.20
93.20
93.20
93.20</td><td>$\begin{array}{c} 6.5\\ 6.4\\ 6.4\\ 6.4\\ 6.4\\ 6.7\\ 6.7\\ 6.7\\ 6.6\\ 6.5\\ 6.7\\ 6.6\\ 6.6\\ 6.5\\ 6.6\\ 6.5\\ 6.5\\ 6.5\\ 6.5$</td><td>2.8
2.8
3.0
2.5
2.5
2.9
3.0
2.2
2.4
2.4
2.6
2.5
2.7
2.6
2.9
3.0
2.4
2.6
2.5
2.7
2.6
2.9
3.0
2.4
2.5
2.5
2.5
2.5
2.5
2.5
2.5
2.5
2.5
2.5</td><td>$\begin{array}{c} 3.1 \\ 4.4 \\ 5.3 \\ 5.9 \\ 5.1 \\ 5.9 \\ 5.1 \\ 5.1 \\ 5.0 \\ 4.5 \\ 4.1 \\ 5.3 \\ 4.9 \\ 4.8 \\ 4.6 \\ 5.6 \\ 5.6 \\ 5.6 \\ 5.6 \\ 5.6 \\ 3.8 \\ 4.7 \\ 5.1 \\
3.9 \\ 3.1 \\ 3.4 \\ 3.3 \\ 3.6 \\ 3.9 \\ 3.7 \\$</td></td<></td> | //2011/03 //2011/03 //2011/03 //2011/03 //2011/03 //2011/04 //2011/05 //2011/05 //2011/06 //2011/06 //2011/07 //2011/07 //2011/07 //2011/08 |
2025-03-05
2025-03-05
2025-03-05
2025-03-05
2025-03-05
2025-03-05
2025-03-05
2025-03-05
2025-03-05
2025-03-05
2025-03-05
2025-03-05
2025-03-05
2025-03-05
2025-03-05
2025-03-05
2025-03-05
2025-03-05
2025-03-05
2025-03-05
2025-03-05
2025-03-05
2025-03-05
2025-03-05
2025-03-05
2025-03-05
2025-03-05
2025-03-05
2025-03-05
2025-03-05
2025-03-05
2025-03-05
2025-03-05
2025-03-05
2025-03-05
2025-03-05
2025-03-05
2025-03-05
2025-03-05
2025-03-05
2025-03-05
2025-03-05
2025-03-05
2025-03-05
2025-03-05
2025-03-05
2025-03-05
2025-03-05
2025-03-05
2025-03-05
2025-03-05
2025-03-05
2025-03-05
2025-03-05
2025-03-05
2025-03-05
2025-03-05
2025-03-05
2025-03-05
2025-03-05
2025-03-05
2025-03-05
2025-03-05
2025-03-05
2025-03-05
2025-03-05
2025-03-05
2025-03-05
2025-03-05
2025-03-05
2025-03-05
2025-03-05
2025-03-05
2025-03-05
2025-03-05
2025-03-05
2025-03-05
2025-03-05
2025-03-05
2025-03-05
2025-03-05
2025-03-05
2025-03-05
2025-03-05
2025-03-05
2025-03-05
2025-03-05
2025-03-05
2025-03-05
2025-03-05
2025-03-05
2025-03-05
2025-03-05
2025-03-05
2025-03-05
2025-03-05
2025-03-05
2025-03-05
2025-03-05
2025-03-05
2025-03-05
2025-03-05
2025-03-05
2025-03-05
2025-03-05
2025-03-05
2025-03-05
2025-03-05
2025-03-05
2025-03-05
2025-03-05
2025-03-05
2025-03-05
2025-03-05
2025-03-05
2025-03-05
2025-03-05
2025-03-05
2025-03-05
2025-03-05
2025-03-05
2025-03-05
2025-03-05
2025-03-05
2025-03-05
2025-03-05
2025-03-05
2025-03-05
2025-03-05
2025-03-05
2025-03-05
2025-03-05
2025-03-05
2025-03-05
2025-03-05
2025-03-05
2025-03-05
2025-03-05
2025-03-05
2025-03-05
2025-03-05
2025-03-05
2025-03-05
2025-03-05
2025-03-05
2025-03-05
2025-03-05
2025-03-05
2025-03-05
2025-03-05
2025-03-05
2025-03-05
2025-03-05
2025-03-05
2025-03-05
2025-03-05
2025-03-05
2025-03-05
2025-03-05
2025-03-05
2025-03-05
2025-03-05
2025-03-05
2025-03-05
2025-03-05
2025-03-05
2025-03-05
2025-03-05
2025-03-05
2025-03-05
2025-03-05
2025-03-05
2025-03-05
2025-03-05
2025-03-05
2025-03-05
2025-03-05
2025-03-05
2025-03-05
2025-03-05
2025-03-05
2025-03-05
2025-03-05
2025-03-05
2025-03-05
2025-03-05 | Mid-Ebb Mid-Ebb <td< td=""><td>Fine Fine Fine</td><td>155 155 155 155 15(M)6 15(M)6 15(M)6 15(M)6 15(M)6 15(M)6 15(M)6 157 157 157 158(N) 1510(N) 1510(N)</td><td>$\begin{array}{l} 15:99:06\\ 15:58:52\\ 15:58:52\\ 15:58:61\\ 15:58:07\\ 15:58:07\\ 15:58:07\\ 15:58:07\\ 15:58:07\\ 16:08:15\\ 16:08:15\\ 16:08:15\\ 16:08:16\\ 16:17:14\\ 16:08:16\\ 16:17:14\\ 16:17:14\\ 16:17:14\\ 16:17:14\\ 16:17:14\\ 16:17:14\\ 16:49:13\\ 16:49:13\\ 16:27:07\\ 16:26:46\\ 16:26:56\\ 16:26:38\\ 16:33:10\\ 16:34:10\\ 16:34:10\\ 15:34:15\\ 15:44:54\\ 15:42:54\\ 16:23:25\\ 16:22:24\\ 16:22:24\\ 16:22:24\\ 16:22:24\\ 16:22:24\\ 16:22:24\\ 16:22:24\\ 16:22:24\\ 16:23:27\\ 16:23:27\\$</td><td>4.4
4.4
7.7
7.7
1.0
1.0
2.2
2.2
1.0
1.0
2.3
1.0
1.0
2.3
2.3
1.0
1.0
2.9
2.9
2.9
1.0
1.0
2.2
2.9
1.0
1.0
2.9
2.9
2.9
1.0
1.0
1.0
2.2
2.9
1.0
1.0
2.2
2.9
1.0
1.0
2.2
2.2
1.0
1.0
1.0
2.2
2.3
1.0
1.0
2.2
2.3
1.0
1.0
2.2
2.3
1.0
1.0
2.2
2.3
1.0
1.0
2.2
2.3
1.0
1.0
2.2
2.3
1.0
1.0
2.2
2.3
1.0
1.0
2.2
2.3
1.0
1.0
1.0
2.2
2.3
1.0
1.0
2.2
2.9
2.9
2.9
1.0
1.0
1.0
2.2
2.9
2.9
2.9
1.0
1.0
2.2
2.9
2.9
2.9
1.0
1.0
1.0
2.2
2.9
2.9
1.0
1.0
1.0
2.2
2.9
2.9
2.9
1.0
1.0
2.2
2.5
1.0
1.0
2.2
2.5
1.0
1.0
2.2
2.5
1.0
1.0
2.2
2.5
2.5
1.0
1.0
2.2
2.5
1.0
1.0
2.2
2.5
1.0
1.0
2.2
2.5
1.0
1.0
2.5
2.5
2.5
1.0
1.0
2.5
2.5
2.5
2.5
1.0
1.0
2.2
2.5
2.5
1.0
1.0
2.2
2.5
2.5
1.0
1.0
2.2
2.5
2.5
2.5
2.5
2.5
2.5
2.5
2.5
2.5</td><td>Middle 2 Middle 2 Bottom 3 Bottom 3 Surface 1 Surface 1 Bottom 3 Bottom 3 Bottom 3 Bottom 3 Surface 1 Middle 2 Bottom 3 Surface 1 Surface 1 Bottom 3 Bottom 3 Surface 1 Surface 1 Bottom 3 Bottom 3<</td><td>1
1
1
1
1
1
1
2
1
1
2
1
1
2
1
1
2
1
1
2
1
1
2
1
1
2
1
1
2
1
1
2
1
1
2
1
1
2
1
1
2
1
1
2
1
1
2
1
1
2
1
1
2
1
1
2
1
1
2
1
1
2
1
1
2
1
1
2
1
1
2
1
1
2
1
1
2
1
1
2
1
1
2
1
1
2
1
1
2
1
1
2
1
1
2
1
1
2
1
1
2
1
1
2
1
1
2
1
1
2
1
1
2
1
1
2
1
1
2
1
1
2
1
1
2
1
1
2
1
1
2
1
1
2
1
1
2
1
1
2
1
1
2
1
1
2
1
1
2
1
1
2
1
1
2
1
1
2
1
1
2
1
1
2
1
1
2
2
1
1
2
2
1
1
2
2
1
1
2
2
1
1
2
2
1
1
2
2
1
1
2
2
1
1
2
2
1
1
2
2
1
1
2
2
1
1
2
2
1
1
2
2
1
1
2
2
1
1
2
2
1
1
2
2
1
1
2
2
1
2
2
1
2
2
1
2
2
1
2
2
1
2
2
1
2
2
1
2
2
1
2
2
1
2
2
1
2
2
1
2
2
1
2
2
1
2
2
1
2
2
1
2
2
1
2
2
1
2
2
1
2
2
1
2
2
1
2
2
1
2
2
1
2
2
1
2
2
2
1
2
2
2
1
2
2
2
1
2
2
2
1
2
2
2
1
2
2
2
2
2
2
2
2
2
2
2
2
2</td><td>18.08 18.05 18.04 18.07 18.28 18.27 18.28 18.27 18.21 18.21 18.23 18.24 18.24 18.24 18.24 18.23 18.24 18.23 18.24 18.27 18.28 18.29 18.27 18.28 18.29 18.29 18.29 18.29
18.24</td><td>8.09
8.07
8.07
8.06
8.06
8.06
8.08
8.08
8.08
8.09
8.09
8.09
8.09
8.09</td><td>32.84
32.88
33.00
32.97
32.14
32.12
32.23
32.24
32.23
32.25
32.21
32.23
32.22
32.21
32.07
32.07
32.07
32.20
32.12
32.12
32.12
32.12
32.24
31.60
32.24
31.60
32.24
31.60
32.28
32.24
31.60
32.28
32.24
31.60
32.28
32.24
32.24
32.24
32.24
32.24
32.24
32.24
32.24
32.24
32.24
32.24
32.24
32.24
32.24
32.24
32.24
32.24
32.24
32.24
32.24
32.24
32.24
32.24
32.24
32.24
32.24
32.24
32.24
32.24
32.24
32.24
32.24
32.24
32.24
32.24
32.24
32.24
32.24
32.24
32.24
32.24
32.24
32.24
32.24
32.24
32.24
32.24
32.24
32.24
32.24
32.24
32.24
32.24
32.24
32.24
32.24
32.24
32.24
32.24
32.24
32.24
32.24
32.24
32.24
32.24
32.24
32.24
32.24
32.24
32.24
32.24
32.24
32.24
32.24
32.24
32.24
32.24
32.24
32.24
32.24
32.24
32.24
32.24
32.24
32.24
32.24
32.24
32.24
32.24
32.24
32.24
32.24
32.24
32.24
32.24
32.24
32.24
32.24
32.24
32.24
32.24
32.24
32.24
32.24
32.24
32.24
32.24
32.24
32.24
32.24
32.24
32.24
32.24
32.24
32.24
32.24
32.24
32.24
32.24
32.24
32.24
32.24
32.24
32.24
32.24
32.24
32.24
32.24
32.24
32.24
32.24
32.24
32.24
32.24
32.24
32.24
32.24
32.24
32.24
32.24
32.24
32.24
32.24
32.24
32.24
32.24
32.24
32.24
32.24
32.24
32.24
32.24
32.24
32.24
32.24
32.24
32.24
32.24
32.24
32.24
32.24
32.24
32.24
32.24
32.24
32.24
32.24
32.24
32.24
32.24
32.24
32.24
32.24
32.24
32.24
32.24
32.24
32.24
32.24
32.24
32.24
32.24
32.24
32.24
32.24
32.24
32.24
32.24
32.24
32.24
32.24
32.24
32.24
32.24
32.24
32.24
32.24
32.24
32.24
32.24
32.24
32.24
32.24
32.24
32.24
32.24
32.24
32.24
32.24
32.24
32.24
32.24
32.24
32.24
32.24
32.24
32.24
32.24
32.24
32.24
32.24
32.24
32.24
32.24
32.24
32.24
32.24
32.24
32.24
32.24
32.24
32.24
32.24
32.24
32.24
32.24
32.24
32.24
32.24
32.24
32.24
32.24
32.24
32.24
32.24
32.24
32.24
32.24
32.24
32.24
32.24
32.24
32.24
32.24
32.24
32.24
32.24
32.24
32.24
32.24
32.24
32.24
32.24
32.24
32.24
32.24
32.24
32.24
32.24
32.24
32.24
32.24
32.24
32.24
32.24
32.24
32.24
32.24
32.24
32.24
32.24
32.24
32.24
32.24
32.24
32.24
32.24
32.24
32.24
32.24
32.24
32.24
32.24
32.24
32.24
32.24
32.24
32.24
32.24
32.24
32.24
32.24
32.24
32.24
32.24
32.24</td><td>90.50
90.10
99.10
93.80
93.80
93.20
93.20
93.20
93.30
93.30
93.30
93.30
93.30
93.30
93.30
93.30
93.30
93.20
93.20
93.20
93.20
93.20
93.20
93.20
93.20
93.20
93.20
93.20
93.20
93.20
93.20
93.20
93.20
93.20
93.20
93.20
93.20
93.20
93.20
93.20
93.20
93.20
93.20
93.20
93.20
93.20
93.20
93.20
93.20
93.20
93.20
93.20
93.20
93.20
93.20
93.20
93.20
93.20
93.20
93.20
93.20
93.20
93.20
93.20
93.20
93.20
93.20
93.20
93.20
93.20
93.20
93.20
93.20
93.20
93.20
93.20
93.20
93.20
93.20
93.20
93.20
93.20
93.20
93.20
93.20
93.20
93.20
93.20
93.20
93.20
93.20
93.20
93.20
93.20
93.20
93.20
93.20
93.20
93.20
93.20
93.20
93.20
93.20
93.20
93.20
93.20
93.20
93.20
93.20
93.20
93.20
93.20
93.20
93.20
93.20
93.20
93.20
93.20
93.20
93.20
93.20
93.20
93.20
93.20
93.20
93.20
93.20
93.20
93.20
93.20
93.20
93.20
93.20
93.20
93.20
93.20
93.20
93.20
93.20
93.20
93.20
93.20
93.20
93.20
93.20
93.20
93.20
93.20
93.20
93.20
93.20
93.20
93.20
93.20
93.20
93.20
93.20
93.20
93.20
93.20
93.20
93.20
93.20
93.20
93.20
93.20
93.20
93.20
93.20
93.20
93.20
93.20
93.20
93.20
93.20
93.20
93.20
93.20
93.20
93.20
93.20
93.20
93.20
93.20
93.20
93.20
93.20
93.20
93.20
93.20
93.20
93.20
93.20
93.20
93.20
93.20
93.20
93.20
93.20
93.20
93.20
93.20
93.20
93.20
93.20
93.20
93.20
93.20
93.20
93.20
93.20
93.20
93.20
93.20
93.20
93.20
93.20
93.20
93.20
93.20
93.20
93.20
93.20
93.20
93.20
93.20
93.20
93.20
93.20
93.20
93.20
93.20
93.20
93.20
93.20
93.20
93.20
93.20
93.20
93.20
93.20
93.20
93.20
93.20
93.20
93.20
93.20
93.20
93.20
93.20
93.20
93.20
93.20
93.20
93.20
93.20
93.20
93.20
93.20
93.20
93.20
93.20
93.20
93.20
93.20
93.20
93.20
93.20
93.20
93.20
93.20
93.20
93.20
93.20
93.20
93.20
93.20
93.20
93.20
93.20
93.20
93.20
93.20
93.20
93.20
93.20
93.20
93.20
93.20
93.20
93.20
93.20
93.20
93.20
93.20
93.20
93.20
93.20
93.20
93.20
93.20
93.20
93.20
93.20
93.20
93.20
93.20
93.20
93.20
93.20
93.20
93.20
93.20
93.20
93.20
93.20
93.20
93.20
93.20
93.20
93.20
93.20
93.20
93.20
93.20
93.20
93.20
93.20
93.20
93.20
93.20
93.20
93.20
93.20
93.20
93.20
93.20
93.20
93.20
93.20
93.20</td><td>$\begin{array}{c} 6.5\\ 6.4\\ 6.4\\ 6.4\\ 6.4\\ 6.7\\ 6.7\\ 6.7\\ 6.6\\ 6.5\\ 6.7\\ 6.6\\ 6.6\\ 6.5\\ 6.6\\ 6.5\\ 6.5\\ 6.5\\ 6.5$</td><td>2.8
2.8
3.0
2.5
2.5
2.9
3.0
2.2
2.4
2.4
2.6
2.5
2.7
2.6
2.9
3.0
2.4
2.6
2.5
2.7
2.6
2.9
3.0
2.4
2.5
2.5
2.5
2.5
2.5
2.5
2.5
2.5
2.5
2.5</td><td>$\begin{array}{c} 3.1 \\ 4.4 \\ 5.3 \\ 5.9 \\ 5.1 \\ 5.9 \\ 5.1 \\ 5.1 \\ 5.0 \\ 4.5 \\ 4.1 \\ 5.3 \\ 4.9 \\ 4.8 \\ 4.6 \\ 5.6 \\ 5.6 \\ 5.6 \\ 5.6 \\ 5.6 \\ 3.8 \\ 4.7 \\ 5.1 \\ 3.9 \\ 3.1 \\ 3.4 \\ 3.3 \\ 3.6 \\ 3.9 \\ 3.7 \\$</td></td<> | Fine | 155 155 155 155 15(M)6 15(M)6 15(M)6 15(M)6 15(M)6 15(M)6 15(M)6 157
 157 157 158(N) 1510(N)
 | $\begin{array}{l} 15:99:06\\ 15:58:52\\ 15:58:52\\ 15:58:61\\ 15:58:07\\ 15:58:07\\ 15:58:07\\ 15:58:07\\ 15:58:07\\ 16:08:15\\ 16:08:15\\ 16:08:15\\ 16:08:16\\ 16:17:14\\ 16:08:16\\ 16:17:14\\ 16:17:14\\ 16:17:14\\ 16:17:14\\ 16:17:14\\ 16:17:14\\ 16:49:13\\ 16:49:13\\ 16:27:07\\ 16:26:46\\ 16:26:56\\ 16:26:38\\ 16:33:10\\ 16:34:10\\ 16:34:10\\ 15:34:15\\ 15:44:54\\ 15:42:54\\ 16:23:25\\ 16:22:24\\ 16:22:24\\ 16:22:24\\ 16:22:24\\ 16:22:24\\ 16:22:24\\ 16:22:24\\ 16:22:24\\ 16:23:27\\ 16:23:27\\$ | 4.4
4.4
7.7
7.7
1.0
1.0
2.2
2.2
1.0
1.0
2.3
1.0
1.0
2.3
2.3
1.0
1.0
2.9
2.9
2.9
1.0
1.0
2.2
2.9
1.0
1.0
2.9
2.9
2.9
1.0
1.0
1.0
2.2
2.9
1.0
1.0
2.2
2.9
1.0
1.0
2.2
2.2
1.0
1.0
1.0
2.2
2.3
1.0
1.0
2.2
2.3
1.0
1.0
2.2
2.3
1.0
1.0
2.2
2.3
1.0
1.0
2.2
2.3
1.0
1.0
2.2
2.3
1.0
1.0
2.2
2.3
1.0
1.0
2.2
2.3
1.0
1.0
1.0
2.2
2.3
1.0
1.0
2.2
2.9
2.9
2.9
1.0
1.0
1.0
2.2
2.9
2.9
2.9
1.0
1.0
2.2
2.9
2.9
2.9
1.0
1.0
1.0
2.2
2.9
2.9
1.0
1.0
1.0
2.2
2.9
2.9
2.9
1.0
1.0
2.2
2.5
1.0
1.0
2.2
2.5
1.0
1.0
2.2
2.5
1.0
1.0
2.2
2.5
2.5
1.0
1.0
2.2
2.5
1.0
1.0
2.2
2.5
1.0
1.0
2.2
2.5
1.0
1.0
2.5
2.5
2.5
1.0
1.0
2.5
2.5
2.5
2.5
1.0
1.0
2.2
2.5
2.5
1.0
1.0
2.2
2.5
2.5
1.0
1.0
2.2
2.5
2.5
2.5
2.5
2.5
2.5
2.5
2.5
2.5 | Middle 2 Middle 2 Bottom 3 Bottom 3 Surface 1 Surface 1 Bottom 3 Bottom 3 Bottom 3 Bottom 3 Surface 1 Middle 2 Bottom 3 Surface 1 Surface 1 Bottom 3 Bottom 3 Surface 1 Surface 1 Bottom 3 Bottom 3<
 | 1
1
1
1
1
1
1
2
1
1
2
1
1
2
1
1
2
1
1
2
1
1
2
1
1
2
1
1
2
1
1
2
1
1
2
1
1
2
1
1
2
1
1
2
1
1
2
1
1
2
1
1
2
1
1
2
1
1
2
1
1
2
1
1
2
1
1
2
1
1
2
1
1
2
1
1
2
1
1
2
1
1
2
1
1
2
1
1
2
1
1
2
1
1
2
1
1
2
1
1
2
1
1
2
1
1
2
1
1
2
1
1
2
1
1
2
1
1
2
1
1
2
1
1
2
1
1
2
1
1
2
1
1
2
1
1
2
1
1
2
1
1
2
1
1
2
1
1
2
1
1
2
1
1
2
1
1
2
1
1
2
1
1
2
1
1
2
2
1
1
2
2
1
1
2
2
1
1
2
2
1
1
2
2
1
1
2
2
1
1
2
2
1
1
2
2
1
1
2
2
1
1
2
2
1
1
2
2
1
1
2
2
1
1
2
2
1
1
2
2
1
1
2
2
1
1
2
2
1
2
2
1
2
2
1
2
2
1
2
2
1
2
2
1
2
2
1
2
2
1
2
2
1
2
2
1
2
2
1
2
2
1
2
2
1
2
2
1
2
2
1
2
2
1
2
2
1
2
2
1
2
2
1
2
2
1
2
2
1
2
2
1
2
2
1
2
2
2
1
2
2
2
1
2
2
2
1
2
2
2
1
2
2
2
1
2
2
2
2
2
2
2
2
2
2
2
2
2 | 18.08 18.05 18.04 18.07 18.28 18.27 18.28 18.27 18.21 18.21 18.23 18.24 18.24 18.24 18.24 18.23 18.24 18.23 18.24 18.27 18.28 18.29 18.27 18.28 18.29 18.29 18.29 18.29 18.24 | 8.09
8.07
8.07
8.06
8.06
8.06
8.08
8.08
8.08
8.09
8.09
8.09
8.09
8.09 |
32.84
32.88
33.00
32.97
32.14
32.12
32.23
32.24
32.23
32.25
32.21
32.23
32.22
32.21
32.07
32.07
32.07
32.20
32.12
32.12
32.12
32.12
32.24
31.60
32.24
31.60
32.24
31.60
32.28
32.24
31.60
32.28
32.24
31.60
32.28
32.24
32.24
32.24
32.24
32.24
32.24
32.24
32.24
32.24
32.24
32.24
32.24
32.24
32.24
32.24
32.24
32.24
32.24
32.24
32.24
32.24
32.24
32.24
32.24
32.24
32.24
32.24
32.24
32.24
32.24
32.24
32.24
32.24
32.24
32.24
32.24
32.24
32.24
32.24
32.24
32.24
32.24
32.24
32.24
32.24
32.24
32.24
32.24
32.24
32.24
32.24
32.24
32.24
32.24
32.24
32.24
32.24
32.24
32.24
32.24
32.24
32.24
32.24
32.24
32.24
32.24
32.24
32.24
32.24
32.24
32.24
32.24
32.24
32.24
32.24
32.24
32.24
32.24
32.24
32.24
32.24
32.24
32.24
32.24
32.24
32.24
32.24
32.24
32.24
32.24
32.24
32.24
32.24
32.24
32.24
32.24
32.24
32.24
32.24
32.24
32.24
32.24
32.24
32.24
32.24
32.24
32.24
32.24
32.24
32.24
32.24
32.24
32.24
32.24
32.24
32.24
32.24
32.24
32.24
32.24
32.24
32.24
32.24
32.24
32.24
32.24
32.24
32.24
32.24
32.24
32.24
32.24
32.24
32.24
32.24
32.24
32.24
32.24
32.24
32.24
32.24
32.24
32.24
32.24
32.24
32.24
32.24
32.24
32.24
32.24
32.24
32.24
32.24
32.24
32.24
32.24
32.24
32.24
32.24
32.24
32.24
32.24
32.24
32.24
32.24
32.24
32.24
32.24
32.24
32.24
32.24
32.24
32.24
32.24
32.24
32.24
32.24
32.24
32.24
32.24
32.24
32.24
32.24
32.24
32.24
32.24
32.24
32.24
32.24
32.24
32.24
32.24
32.24
32.24
32.24
32.24
32.24
32.24
32.24
32.24
32.24
32.24
32.24
32.24
32.24
32.24
32.24
32.24
32.24
32.24
32.24
32.24
32.24
32.24
32.24
32.24
32.24
32.24
32.24
32.24
32.24
32.24
32.24
32.24
32.24
32.24
32.24
32.24
32.24
32.24
32.24
32.24
32.24
32.24
32.24
32.24
32.24
32.24
32.24
32.24
32.24
32.24
32.24
32.24
32.24
32.24
32.24
32.24
32.24
32.24
32.24
32.24
32.24
32.24
32.24
32.24
32.24
32.24
32.24
32.24
32.24
32.24
32.24
32.24
32.24
32.24
32.24
32.24
32.24
32.24
32.24
32.24
32.24
32.24
32.24
32.24
32.24
32.24
32.24
32.24
32.24
32.24
32.24
32.24
32.24
32.24
32.24
32.24
32.24
32.24
32.24
32.24
32.24
32.24
32.24
32.24
32.24
32.24
32.24
32.24
32.24
32.24
32.24
32.24
32.24
32.24 | 90.50
90.10
99.10
93.80
93.80
93.20
93.20
93.20
93.30
93.30
93.30
93.30
93.30
93.30
93.30
93.30
93.30
93.20
93.20
93.20
93.20
93.20
93.20
93.20
93.20
93.20
93.20
93.20
93.20
93.20
93.20
93.20
93.20
93.20
93.20
93.20
93.20
93.20
93.20
93.20
93.20
93.20
93.20
93.20
93.20
93.20
93.20
93.20
93.20
93.20
93.20
93.20
93.20
93.20
93.20
93.20
93.20
93.20
93.20
93.20
93.20
93.20
93.20
93.20
93.20
93.20
93.20
93.20
93.20
93.20
93.20
93.20
93.20
93.20
93.20
93.20
93.20
93.20
93.20
93.20
93.20
93.20
93.20
93.20
93.20
93.20
93.20
93.20
93.20
93.20
93.20
93.20
93.20
93.20
93.20
93.20
93.20
93.20
93.20
93.20
93.20
93.20
93.20
93.20
93.20
93.20
93.20
93.20
93.20
93.20
93.20
93.20
93.20
93.20
93.20
93.20
93.20
93.20
93.20
93.20
93.20
93.20
93.20
93.20
93.20
93.20
93.20
93.20
93.20
93.20
93.20
93.20
93.20
93.20
93.20
93.20
93.20
93.20
93.20
93.20
93.20
93.20
93.20
93.20
93.20
93.20
93.20
93.20
93.20
93.20
93.20
93.20
93.20
93.20
93.20
93.20
93.20
93.20
93.20
93.20
93.20
93.20
93.20
93.20
93.20
93.20
93.20
93.20
93.20
93.20
93.20
93.20
93.20
93.20
93.20
93.20
93.20
93.20
93.20
93.20
93.20
93.20
93.20
93.20
93.20
93.20
93.20
93.20
93.20
93.20
93.20
93.20
93.20
93.20
93.20
93.20
93.20
93.20
93.20
93.20
93.20
93.20
93.20
93.20
93.20
93.20
93.20
93.20
93.20
93.20
93.20
93.20
93.20
93.20
93.20
93.20
93.20
93.20
93.20
93.20
93.20
93.20
93.20
93.20
93.20
93.20
93.20
93.20
93.20
93.20
93.20
93.20
93.20
93.20
93.20
93.20
93.20
93.20
93.20
93.20
93.20
93.20
93.20
93.20
93.20
93.20
93.20
93.20
93.20
93.20
93.20
93.20
93.20
93.20
93.20
93.20
93.20
93.20
93.20
93.20
93.20
93.20
93.20
93.20
93.20
93.20
93.20
93.20
93.20
93.20
93.20
93.20
93.20
93.20
93.20
93.20
93.20
93.20
93.20
93.20
93.20
93.20
93.20
93.20
93.20
93.20
93.20
93.20
93.20
93.20
93.20
93.20
93.20
93.20
93.20
93.20
93.20
93.20
93.20
93.20
93.20
93.20
93.20
93.20
93.20
93.20
93.20
93.20
93.20
93.20
93.20
93.20
93.20
93.20
93.20
93.20
93.20
93.20
93.20
93.20
93.20
93.20
93.20
93.20
93.20
93.20
93.20
93.20
93.20
93.20
93.20
93.20
93.20
93.20
93.20
93.20
93.20
93.20
93.20
93.20
93.20 | $\begin{array}{c} 6.5\\ 6.4\\ 6.4\\ 6.4\\ 6.4\\ 6.7\\ 6.7\\ 6.7\\ 6.6\\ 6.5\\ 6.7\\ 6.6\\ 6.6\\ 6.5\\ 6.6\\ 6.5\\ 6.5\\ 6.5\\ 6.5$ | 2.8
2.8
3.0
2.5
2.5
2.9
3.0
2.2
2.4
2.4
2.6
2.5
2.7
2.6
2.9
3.0
2.4
2.6
2.5
2.7
2.6
2.9
3.0
2.4
2.5
2.5
2.5
2.5
2.5
2.5
2.5
2.5
2.5
2.5 | $\begin{array}{c} 3.1 \\ 4.4 \\ 5.3 \\ 5.9 \\ 5.1 \\ 5.9 \\ 5.1 \\ 5.1 \\ 5.0 \\ 4.5 \\ 4.1 \\ 5.3 \\ 4.9 \\ 4.8 \\ 4.6 \\ 5.6 \\ 5.6 \\ 5.6 \\ 5.6 \\ 5.6 \\ 3.8 \\ 4.7 \\ 5.1 \\ 3.9 \\ 3.1 \\ 3.4 \\ 3.3 \\ 3.6 \\ 3.9 \\ 3.7 \\$ |
| HKLB HY/20
HKLB HY/20

 | //2011/03 |
2025-03-05
2025-03-05
2025-03-05
2025-03-05
2025-03-05
2025-03-05
2025-03-05
2025-03-05
2025-03-05
2025-03-05
2025-03-05
2025-03-05
2025-03-05
2025-03-05
2025-03-05
2025-03-05
2025-03-05
2025-03-05
2025-03-05
2025-03-05
2025-03-05
2025-03-05
2025-03-05
2025-03-05
2025-03-05
2025-03-05
2025-03-05
2025-03-05
2025-03-05
2025-03-05
2025-03-05
2025-03-05
2025-03-05
2025-03-05
2025-03-05
2025-03-05
2025-03-05
2025-03-05
2025-03-05
2025-03-05
2025-03-05
2025-03-05
2025-03-05
2025-03-05
2025-03-05
2025-03-05
2025-03-05
2025-03-05
2025-03-05
2025-03-05
2025-03-05
2025-03-05
2025-03-05
2025-03-05
2025-03-05
2025-03-05
2025-03-05
2025-03-05
2025-03-05
2025-03-05
2025-03-05
2025-03-05
2025-03-05
2025-03-05
2025-03-05
2025-03-05
2025-03-05
2025-03-05
2025-03-05
2025-03-05
2025-03-05
2025-03-05
2025-03-05
2025-03-05
2025-03-05
2025-03-05
2025-03-05
2025-03-05
2025-03-05
2025-03-05
2025-03-05
2025-03-05
2025-03-05
2025-03-05
2025-03-05
2025-03-05
2025-03-05
2025-03-05
2025-03-05
2025-03-05
2025-03-05
2025-03-05
2025-03-05
2025-03-05
2025-03-05
2025-03-05
2025-03-05
2025-03-05
2025-03-05
2025-03-05
2025-03-05
2025-03-05
2025-03-05
2025-03-05
2025-03-05
2025-03-05
2025-03-05
2025-03-05
2025-03-05
2025-03-05
2025-03-05
2025-03-05
2025-03-05
2025-03-05
2025-03-05
2025-03-05
2025-03-05
2025-03-05
2025-03-05
2025-03-05
2025-03-05
2025-03-05
2025-03-05
2025-03-05
2025-03-05
2025-03-05
2025-03-05
2025-03-05
2025-03-05
2025-03-05
2025-03-05
2025-03-05
2025-03-05
2025-03-05
2025-03-05
2025-03-05
2025-03-05
2025-03-05
2025-03-05
2025-03-05
2025-03-05
2025-03-05
2025-03-05
2025-03-05
2025-03-05
2025-03-05
2025-03-05
2025-03-05
2025-03-05
2025-03-05
2025-03-05
2025-03-05
2025-03-05
2025-03-05
2025-03-05
2025-03-05
2025-03-05
2025-03-05
2025-03-05
2025-03-05
2025-03-05
2025-03-05
2025-03-05
2025-03-05
2025-03-05
2025-03-05
2025-03-05
2025-03-05
2025-03-05
2025-03-05
2025-03-05
2025-03-05
2025-03-05
2025-03-05
2025-03-05
2025-03-05
2025-03-05
2025-03-05
2025-03-05
2025-03-05
2025-03-05
2025-03-05
2025-03-05
2025-03-05
2025-03-05
2025-03-05 | Mid-Ebb
Mid-Ebb
Mid-Ebb
Mid-Ebb
Mid-Ebb
Mid-Ebb
Mid-Ebb
Mid-Ebb
Mid-Ebb
Mid-Ebb
Mid-Ebb
Mid-Ebb
Mid-Ebb
Mid-Ebb
Mid-Ebb
Mid-Ebb
Mid-Ebb
Mid-Ebb
Mid-Ebb
Mid-Ebb
Mid-Ebb
Mid-Ebb
Mid-Ebb
Mid-Ebb
Mid-Ebb
Mid-Ebb
Mid-Ebb
Mid-Ebb
Mid-Ebb
Mid-Ebb
Mid-Ebb
Mid-Ebb
Mid-Ebb
Mid-Ebb
Mid-Ebb
Mid-Ebb
Mid-Ebb
Mid-Ebb
Mid-Ebb
Mid-Ebb
Mid-Ebb
Mid-Ebb
Mid-Ebb
Mid-Ebb
Mid-Ebb
Mid-Ebb
Mid-Ebb
Mid-Ebb
Mid-Ebb
Mid-Ebb
Mid-Ebb
Mid-Ebb
Mid-Ebb
Mid-Ebb
Mid-Ebb
Mid-Ebb
Mid-Ebb
Mid-Ebb
Mid-Ebb
Mid-Ebb
Mid-Ebb
Mid-Ebb
Mid-Ebb
Mid-Ebb
Mid-Ebb
Mid-Ebb
Mid-Ebb
Mid-Ebb
Mid-Ebb
Mid-Ebb
Mid-Ebb
Mid-Ebb
Mid-Ebb
Mid-Ebb
Mid-Ebb
Mid-Ebb
Mid-Ebb
Mid-Ebb
Mid-Ebb
Mid-Ebb
Mid-Ebb
Mid-Ebb
Mid-Ebb
Mid-Ebb
Mid-Ebb
Mid-Ebb
Mid-Ebb
Mid-Ebb
Mid-Ebb
Mid-Ebb
Mid-Ebb
Mid-Ebb
Mid-Ebb
Mid-Ebb
Mid-Ebb
Mid-Ebb
Mid-Ebb
Mid-Ebb
Mid-Ebb
Mid-Ebb
Mid-Ebb
Mid-Ebb
Mid-Ebb
Mid-Ebb
Mid-Ebb
Mid-Ebb
Mid-Ebb
Mid-Ebb
Mid-Ebb

 | Fine | 155 155 155 155 155 155 155 156 157 157 157 157 157 157 158(N) 1510(N) 1510(N) 1510(N) 1510(N) 1510(N) 1510(N) 584(N) 585(N) 585(N)
 | $\begin{array}{l} 1558:16\\ 1558:07\\ 1558:07\\ 1558:07\\ 1558:42\\ 1608:35\\ 1608:35\\ 1608:35\\ 1608:26\\ 1618:10\\ 1618:20\\ 1617:34\\ 1617:44\\ 1650:03\\ 1649:33\\ 1649:33\\ 1649:33\\ 1649:33\\ 1627:07\\ 1626:56\\ 1626:38\\ 1626:33\\ 1626:56\\ 1634:14\\ 1633:05\\ 1634:10\\ 1634:03\\ 1534:50\\ 1544:50\\ 1544:$ | 4.4
7.7
7.7
1.0
2.2
2.2
1.0
2.3
1.0
2.3
1.0
2.3
1.0
2.9
1.0
2.5
2.5
2.5
2.5
2.5
2.5
2.5
2.5
2.5
2.5 | Middle 2 Bottom 3 Bottom 3 Surface 1 Bottom 3 Bottom 3 Surface 1 Middle 2 Bottom 3 Surface 1 Surface 1 Surface 1 Bottom 3 Bottom 3 Bottom 3 Bottom 3 Bottom 3<
 | 2
2
1
2
1
2
1
2
1
2
1
2
1
2
1
2
1
2
1
2
1
2
1
2
1
2
1
2
1
2
1
2
1
2
1
2
1
2
1
2
1
2
1
2
1
2
1
2
1
2
1
2
1
2
1
2
1
2
1
2
1
2
1
2
1
2
1
2
1
2
1
2
1
2
1
2
1
2
1
2
1
2
1
2
1
2
1
2
1
2
1
2
1
2
1
2
1
2
1
2
1
2
1
2
1
2
1
2
1
2
1
2
1
2
1
2
1
2
1
2
1
2
2
1
1
2
2
1
1
2
2
1
1
2
2
1
1
2
2
1
1
2
2
1
1
2
2
1
1
2
2
1
1
2
2
1
1
2
2
1
1
2
2
1
1
2
2
1
1
2
2
1
1
2
2
1
1
2
2
1
1
2
2
1
1
2
2
1
1
2
2
1
1
2
2
1
1
2
2
1
1
2
2
1
1
2
2
1
1
2
2
1
1
2
2
1
1
2
2
1
1
2
2
1
1
2
2
1
1
2
2
1
1
2
2
1
1
2
2
1
2
2
2
1
2
2
2
1
2
2
2
1
2
2
2
1
2
2
2
1
2
2
2
2
2
2
2
2
2
2
2
2
2 | 18.05
18.04
18.07
18.28
18.27
18.27
18.21
18.27
18.21
18.20
18.27
18.24
18.24
18.27
18.24
18.24
18.27
18.24
18.27
18.24
18.27
18.24
18.27
18.21
18.20
18.27
18.24
18.27
18.24
18.27
18.27
18.24
18.27
18.28
18.27
18.27
18.24
18.27
18.27
18.27
18.27
18.27
18.27
18.27
18.27
18.27
18.27
18.27
18.27
18.27
18.27
18.27
18.27
18.27
18.27
18.27
18.27
18.27
18.27
18.27
18.27
18.27
18.27
18.27
18.27
18.27
18.27
18.27
18.27
18.27
18.27
18.27
18.27
18.27
18.27
18.27
18.27
18.27
18.27
18.27
18.27
18.27
18.27
18.27
18.27
18.27
18.27
18.27
18.27
18.27
18.27
18.27
18.27
18.27
18.27
18.27
18.27
18.27
18.27
18.27
18.27
18.27
18.27
18.27
18.27
18.27
18.27
18.27
18.27
18.27
18.27
18.27
18.27
18.27
18.27
18.27
18.27
18.27
18.27
18.27
18.27
18.27
18.27
17.91
17.93
17.93
18.29
18.29
18.29
18.29
18.29
18.29
18.29
18.29
18.29
18.29
18.29
18.29
18.29
18.29
18.29
18.29
18.27
18.29
18.29
18.27
18.29
18.29
18.27
18.29
18.29
18.27
18.24
18.29
18.27
18.29
18.27
18.29
18.29
18.27
18.24
18.27
18.29
18.27
18.24
18.27
18.29
18.24
18.27
18.24
18.27
18.24
18.27
18.24
18.27
18.27
18.29
18.24
18.27
18.24
18.27
18.27
18.24
18.27
18.27
18.27
18.27
18.24
18.27
18.24
18.27
18.24
18.27
18.24
18.27
18.24
18.27
18.24
18.27
18.24
18.24
18.24
18.24
18.24
18.24
18.24
18.24
18.24
18.24
18.24
18.24
18.24
18.24
18.24
18.24
18.24
18.24
18.24
18.24
18.24
18.24
18.24
18.24
18.24
18.24
18.24
18.24
18.24
18.24
18.24
18.24
18.24
18.24
18.24
18.24
18.24
18.24
18.24
18.24
18.24
18.24
18.24
18.24
18.24
18.24
18.24
18.24
18.24
18.24
18.24
18.24
18.24
18.24
18.24
18.24
18.24
18.24
18.24
18.24
18.24
18.24
18.24
18.24
18.24
18.24
18.24
18.24
18.24
18.24
18.24
18.24
18.24
18.24
18.24
18.24
18.24
18.24
18.24
18.24
18.24
18.24
18.24
18.24
18.24
18.24
18.24
18.24
18.24
18.24
18.24
18.24
18.24
18 | 8.06
8.06
8.06
8.08
8.08
8.08
8.09
8.09
8.09
8.09
8.09 |
32.88
33.00
32.97
32.14
32.12
32.23
32.12
32.23
32.21
32.25
32.21
32.20
32.20
32.20
32.20
32.20
32.20
32.20
32.20
32.20
32.20
32.20
32.20
32.20
32.20
32.20
32.20
32.20
32.20
32.20
32.20
32.20
32.20
32.20
32.20
32.20
32.20
32.20
32.20
32.20
32.20
32.20
32.20
32.20
32.20
32.20
32.20
32.20
32.20
32.20
32.20
32.20
32.20
32.20
32.20
32.20
32.20
32.20
32.20
32.20
32.20
32.20
32.20
32.20
32.20
32.20
32.20
32.20
32.20
32.20
32.20
32.20
32.20
32.20
32.20
32.20
32.20
32.20
32.20
32.20
32.20
32.20
32.20
32.22
32.22
32.22
32.22
32.22
32.22
32.22
32.22
32.22
32.22
32.22
32.22
32.22
32.22
32.22
32.22
32.22
32.22
32.22
32.22
32.22
32.22
32.22
32.22
32.22
32.22
32.22
32.22
32.22
32.22
32.22
32.22
32.22
32.22
32.22
32.22
32.22
32.22
32.22
32.22
32.22
32.22
32.22
32.22
32.22
32.22
32.22
32.22
32.22
32.22
32.22
32.22
32.22
32.22
32.22
32.22
32.22
32.22
32.22
32.22
32.22
32.22
32.22
32.22
32.22
32.22
32.22
32.22
32.22
32.22
32.22
32.22
32.22
32.22
32.22
32.22
32.22
32.22
32.29
32.29
32.20
32.00
32.00
32.00
32.00
32.00
32.00
32.00
32.00
32.00
32.00
32.00
32.00
32.00
32.00
32.00
32.00
32.00
32.00
32.00
32.00
32.00
32.00
32.00
32.00
32.00
32.00
32.00
32.00
32.00
32.00
32.00
32.00
32.00
32.00
32.00
32.00
32.00
32.00
32.00
32.00
32.00
32.00
32.00
32.00
32.00
32.00
32.00
32.00
32.00
32.00
32.00
32.00
32.00
32.00
32.00
32.00
32.00
32.00
32.00
32.00
32.00
32.00
32.00
32.00
32.00
32.00
32.00
32.00
32.00
32.00
32.00
32.00
32.00
32.00
32.00
32.00
32.00
32.00
32.00
32.00
32.00
32.00
32.00
32.00
32.00
32.00
32.00
32.00
32.00
32.00
32.00
32.00
32.00
32.00
32.00
32.00
32.00
32.00
32.00
32.00
32.00
32.00
32.00
32.00
32.00
32.00
32.00
32.00
32.00
32.00
32.00
32.00
32.00
32.00
32.00
32.00
32.00
32.00
32.00
32.00
32.00
32.00
32.00
32.00
32.00
32.00
32.00
32.00
32 | 90.10
89.60
90.40
94.70
93.80
93.20
92.20
94.30
93.80
93.80
93.80
93.30
93.30
93.30
93.30
93.30
93.30
93.20
93.20
93.20
93.20
93.20
93.20
93.20
93.20
93.20
93.20
93.20
93.20
93.20
93.20
93.20
93.20
93.20
93.20
93.20
93.20
93.20
93.20
93.20
93.20
93.20
93.20
93.20
93.20
93.20
93.20
93.20
93.20
93.20
93.20
93.20
93.20
93.20
93.20
93.20
93.20
93.20
93.20
93.20
93.20
93.20
93.20
93.20
93.20
93.20
93.20
93.20
93.20
93.20
93.20
93.20
93.20
93.20
93.20
93.20
93.20
93.20
93.20
93.20
93.20
93.20
93.20
93.20
93.20
93.20
93.20
93.20
93.20
93.20
93.20
93.20
93.20
93.20
93.20
93.20
93.20
93.20
93.20
93.20
93.20
93.20
93.20
93.20
93.20
93.20
93.20
93.20
93.20
93.20
93.20
93.20
93.20
93.20
93.20
93.20
93.20
93.20
93.20
93.20
93.20
93.20
93.20
93.20
93.20
93.20
93.20
93.20
93.20
93.20
93.20
93.20
93.20
93.20
93.20
93.20
93.20
93.20
93.20
93.20
93.20
93.20
93.20
93.20
93.20
93.20
93.20
93.20
93.20
93.20
93.20
93.20
93.20
93.20
93.20
93.20
93.20
93.20
93.20
93.20
93.20
93.20
93.20
93.20
93.20
93.20
93.20
93.20
93.20
93.20
93.20
93.20
93.20
93.20
93.20
93.20
93.20
93.20
93.20
93.20
93.20
93.20
93.20
93.20
93.20
93.20
93.20
93.20
93.20
93.20
93.20
93.20
93.20
93.20
93.20
93.20
93.20
93.20
93.20
93.20
93.20
93.20
93.20
93.20
93.20
93.20
93.20
93.20
93.20
93.20
93.20
93.20
93.20
93.20
93.20
93.20
93.20
93.20
93.20
93.20
93.20
93.20
93.20
93.20
93.20
93.20
93.20
93.20
93.20
93.20
93.20
93.20
93.20
93.20
93.20
93.20
93.20
93.20
93.20
93.20
93.20
93.20
93.20
93.20
93.20
93.20
93.20
93.20
93.20
93.20
93.20
93.20
93.20
93.20
93.20
93.20
93.20
93.20
93.20
93.20
93.20
93.20
93.20
93.20
93.20
93.20
93.20
93.20
93.20
93.20
93.20
93.20
93.20
93.20
93.20
93.20
93.20
93.20
93.20
93.20
93.20
93.20
93.20
93.20
93.20
93.20
93.20
93.20
93.20
93.20
93.20
93.20
93 | $\begin{array}{c} 6.4\\ 6.4\\ 6.4\\ 6.7\\ 6.7\\ 6.6\\ 6.5\\ 6.7\\ 6.6\\ 6.5\\ 6.7\\ 6.6\\ 6.6\\ 6.5\\ 6.6\\ 6.5\\ 6.5\\ 6.5\\ 6.6\\ 6.6$ | 2.8
3.0
2.5
2.5
2.9
3.0
2.2
2.4
2.6
2.7
2.6
2.7
2.6
2.7
2.6
2.7
2.6
2.7
2.6
2.7
2.6
2.7
2.6
2.5
2.4
2.5
2.7
2.6
2.5
2.4
2.5
2.5
2.4
2.5
2.5
2.4
2.5
2.5
2.5
2.5
2.5
2.4
2.5
2.5
2.5
2.5
2.5
2.5
2.5
2.5 | $\begin{array}{c} 4.4\\ 5.3\\ 5.3\\ 4.3\\ 4.3\\ 4.8\\ 5.9\\ 5.1\\ 5.0\\ 4.5\\ 4.5\\ 4.5\\ 4.9\\ 4.6\\ 4.6\\ 5.6\\ 3.8\\ 4.7\\ 5.1\\ 3.9\\ 3.1\\ 3.4\\ 3.3\\ 3.6\\ 3.9\\ 3.7\end{array}$ |
| HKLR HY/20 HKLR HY/20 </td <td>//2011/03 //2011//20 //201//20 //201//20 //201//20 //201//20 //201//20 //201</td> <td>2022-03-05
2022-03-05
2022-03-05
2022-03-05
2022-03-05
2022-03-05
2022-03-05
2022-03-05
2022-03-05
2022-03-05
2022-03-05
2022-03-05
2022-03-05
2022-03-05
2022-03-05
2022-03-05
2022-03-05
2022-03-05
2022-03-05
2022-03-05
2022-03-05
2022-03-05
2022-03-05
2022-03-05
2022-03-05
2022-03-05
2022-03-05
2022-03-05
2022-03-05
2022-03-05
2022-03-05
2022-03-05
2022-03-05
2022-03-05
2022-03-05
2022-03-05
2022-03-05
2022-03-05
2022-03-05
2022-03-05
2022-03-05
2022-03-05
2022-03-05
2022-03-05
2022-03-05
2022-03-05
2022-03-05
2022-03-05
2022-03-05
2022-03-05
2022-03-05
2022-03-05
2022-03-05
2022-03-05
2022-03-05
2022-03-05
2022-03-05
2022-03-05
2022-03-05
2022-03-05
2022-03-05
2022-03-05
2022-03-05
2022-03-05
2022-03-05
2022-03-05
2022-03-05
2022-03-05
2022-03-05
2022-03-05
2022-03-05
2022-03-05
2022-03-05
2022-03-05
2022-03-05
2022-03-05
2022-03-05
2022-03-05
2022-03-05
2022-03-05
2022-03-05
2022-03-05
2022-03-05
2022-03-05
2022-03-05
2022-03-05
2022-03-05
2022-03-05
2022-03-05
2022-03-05
2022-03-05
2022-03-05
2022-03-05
2022-03-05
2022-03-05
2022-03-05
2022-03-05
2022-03-05
2022-03-05
2022-03-05
2022-03-05
2022-03-05
2022-03-05
2022-03-05
2022-03-05
2022-03-05
2022-03-05
2022-03-05
2022-03-05
2022-03-05
2022-03-05
2022-03-05
2022-03-05
2022-03-05
2022-03-05
2022-03-05
2022-03-05
2022-03-05
2022-03-05
2022-03-05
2022-03-05
2022-03-05
2022-03-05
2022-03-05
2022-03-05
2022-03-05
2022-03-05
2022-03-05
2022-03-05
2022-03-05
2022-03-05
2022-03-05
2022-03-05
2022-03-05
2022-03-05
2022-03-05
2022-03-05
2022-03-05
2022-03-05
2022-03-05
2022-03-05
2022-03-05
2022-03-05
2022-03-05
2022-03-05
2022-03-05
2022-03-05
2022-03-05
2022-03-05
2022-03-05
2022-03-05
2022-03-05
2022-03-05
2022-03-05
2022-03-05
2022-03-05
2022-03-05
2022-03-05
2022-03-05
2022-03-05
2022-03-05
2022-03-05
2022-03-05
2022-03-05
2022-03-05
2022-03-05
2022-03-05
2022-03-05
2022-03-05
2022-03-05
2022-03-05
2022-03-05
2022-03-05
2022-03-05
2022-03-05
2022-03-05
2022-03-05
2022-03-05
2022-03-05
2022-03-05
2022-03-05
2022-03-05
2022-03-05
2022-03-05
2022-03-05
2022-03-05</td> <td>Mid-Ebb
Mid-Ebb
Mid-Ebb
Mid-Ebb
Mid-Ebb
Mid-Ebb
Mid-Ebb
Mid-Ebb
Mid-Ebb
Mid-Ebb
Mid-Ebb
Mid-Ebb
Mid-Ebb
Mid-Ebb
Mid-Ebb
Mid-Ebb
Mid-Ebb
Mid-Ebb
Mid-Ebb
Mid-Ebb
Mid-Ebb
Mid-Ebb
Mid-Ebb
Mid-Ebb
Mid-Ebb
Mid-Ebb
Mid-Ebb
Mid-Ebb
Mid-Ebb
Mid-Ebb
Mid-Ebb
Mid-Ebb
Mid-Ebb
Mid-Ebb
Mid-Ebb
Mid-Ebb
Mid-Ebb
Mid-Ebb
Mid-Ebb
Mid-Ebb
Mid-Ebb
Mid-Ebb
Mid-Ebb
Mid-Ebb
Mid-Ebb
Mid-Ebb
Mid-Ebb
Mid-Ebb
Mid-Ebb
Mid-Ebb
Mid-Ebb
Mid-Ebb
Mid-Ebb
Mid-Ebb
Mid-Ebb
Mid-Ebb
Mid-Ebb
Mid-Ebb
Mid-Ebb
Mid-Ebb
Mid-Ebb
Mid-Ebb
Mid-Ebb
Mid-Ebb
Mid-Ebb
Mid-Ebb
Mid-Ebb
Mid-Ebb
Mid-Ebb
Mid-Ebb
Mid-Ebb
Mid-Ebb
Mid-Ebb
Mid-Ebb
Mid-Ebb
Mid-Ebb
Mid-Ebb
Mid-Ebb
Mid-Ebb
Mid-Ebb
Mid-Ebb
Mid-Ebb
Mid-Ebb
Mid-Ebb</td> <td>Fine Fine Fine</td> <td>155 15(M)/6 15(M)/6 15(M)/6 15(M)/6 15(M)/6 157 157 157 157 157 158(N) 1510(N) 1510(N) 1510(N) 1510(N) 1510(N) 1510(N) 1530(N) 154(N) 154(N)<!--</td--><td>$\begin{array}{l} 15.58.42\\ 15.58.42\\ 16.08.35\\ 16.08.15\\ 16.08.06\\ 16.08.06\\ 16.08.06\\ 16.08.06\\ 16.18.10\\ 16.17.53\\ 16.17.44\\ 16.50.03\\ 16.49.45\\ 16.50.03\\ 16.49.45\\ 16.27.07\\ 16.26.46\\ 16.26.38\\ 16.26.33\\ 16.26.56\\ 16.26.38\\ 16.33.10\\ 16.33.10\\ 16.33.10\\ 16.33.16\\ 16.33.16\\ 16.33.16\\ 16.33.16\\ 16.33.16\\ 16.33.16\\ 16.33.16\\ 15.34.54\\ 15.44.54\\ 15.44.54\\ 15.44.54\\ 15.44.22\\ 16.40.28\\$</td><td>$\begin{array}{c} 7,7\\ 1,0\\ 1,0\\ 2,2\\ 2,2\\ 1,0\\ 1,0\\ 2,3\\ 1,0\\ 2,3\\ 1,0\\ 2,9\\ 1,0\\ 2,9\\ 1,0\\ 2,5\\ 1,0\\ 1,0\\ 2,5\\ 1,0\\ 1,0\\ 2,5\\ 1,0\\ 1,0\\ 2,3\\ 1,0\\ 1,0\\ 1,0\\ 2,3\\ 1,0\\ 1,0\\ 2,3\\ 1,0\\ 1,0\\ 1,0\\ 2,3\\ 1,0\\ 1,0\\ 2,3\\ 1,0\\ 1,0\\ 1,0\\ 2,3\\ 1,0\\ 1,0\\ 1,0\\ 1,0\\ 1,0\\ 1,0\\ 1,0\\ 1,0$</td><td>Bottom 3 Surface 1 Surface 1 Bottom 3 Surface 1 Surface 1 Bottom 3 Surface 1 Bottom 3 Bottom 3 Surface 1 Middle 2 Bottom 3 Surface 1 Surface 1 Surface 1 Surface 1 Surface 1 Surface 1 Bottom 3 Bottom 3 Surface 1
Surface</td><td>2
1
2
1
2
1
2
1
2
1
2
1
2
1
2
1
2
1
2
1
2
1
2
1
2
1
2
1
2
1
2
1
2
1
2
1
2
1
2
1
2
1
2
1
2
1
2
1
2
1
2
1
2
1
2
1
2
1
2
1
2
1
2
1
2
1
2
1
2
1
2
1
2
1
2
1
2
1
2
1
2
1
2
1
2
1
2
1
2
1
2
1
2
1
2
1
2
2
1
1
2
2
1
1
2
2
1
1
2
2
1
1
2
2
1
1
2
2
1
1
2
2
1
1
2
2
1
1
2
2
1
1
2
2
1
1
2
2
1
1
2
2
1
1
2
2
1
1
2
2
1
1
2
2
1
1
2
2
1
1
2
2
1
1
2
2
1
1
2
2
2
1
2
2
1
1
2
2
1
1
2
2
1
1
2
2
1
1
2
2
1
1
2
2
1
1
2
2
1
1
2
2
1
1
2
2
1
1
2
2
1
1
2
2
1
1
2
2
1
1
2
2
1
2
2
1
2
2
1
2
2
2
1
2
2
2
1
2
2
2
2
2
2
2
2
2
2
2
2
2</td><td>18.07 18.28 18.27 18.27 18.21 18.21 18.21 18.27 18.27 18.27 18.27 18.27 18.26 18.27 18.28 18.29 18.29 18.29 18.29 18.27 18.29 18.29 18.27</td><td>8.06
8.08
8.08
8.08
8.09
8.09
8.09
8.09
8.09</td><td>32.97
32.14
32.12
32.23
32.25
32.25
32.12
32.25
32.12
32.27
32.20
32.20
32.20
32.20
32.20
32.20
32.20
32.12
32.21
32.22
32.22
32.22
32.20
32.12
32.22
32.22
32.22
32.22
32.22
32.22
32.22
32.22
32.22
32.22
32.22
32.22
32.22
32.22
32.22
32.22
32.22
32.22
32.22
32.22
32.22
32.22
32.22
32.22
32.22
32.22
32.22
32.22
32.22
32.22
32.22
32.22
32.22
32.22
32.22
32.22
32.22
32.22
32.22
32.22
32.22
32.22
32.22
32.22
32.22
32.22
32.22
32.22
32.22
32.22
32.22
32.22
32.22
32.22
32.22
32.22
32.22
32.22
32.22
32.22
32.22
32.22
32.22
32.22
32.22
32.22
32.22
32.22
32.22
32.22
32.22
32.22
32.22
32.22
32.22
32.22
32.22
32.22
32.22
32.22
32.22
32.22
32.22
32.22
32.22
32.22
32.22
32.22
32.22
32.22
32.22
32.22
32.22
32.22
32.22
32.22
32.22
32.22
32.22
32.22
32.22
32.22
32.22
32.22
32.22
32.22
32.22
32.22
32.22
32.22
32.22
32.22
32.22
32.22
32.22
32.22
32.22
32.22
32.22
32.22
32.22
32.22
32.22
32.22
32.22
32.22
32.22
32.22
32.22
32.22
32.22
32.22
32.22
32.22
32.22
32.22
32.22
32.22
32.22
32.22
32.22
32.22
32.22
32.22
32.22
32.22
32.22
32.22
32.22
32.22
32.22
32.22
32.22
32.22
32.22
32.22
32.22
32.22
32.22
32.22
32.22
32.22
32.22
32.22
32.22
32.22
32.22
32.22
32.22
32.22
32.22
32.22
32.22
32.22
32.22
32.22
32.22
32.22
32.22
32.22
32.22
32.22
32.22
32.23
32.23
32.23
32.23
32.23
32.23
32.23
32.23
32.23
32.23
32.23
32.23
32.23
32.23
32.23
32.23
32.23
32.23
32.23
32.23
32.23
32.23
32.23
32.23
32.23
32.23
32.23
32.23
32.23
32.23
32.23
32.23
32.23
32.23
32.23
32.23
32.23
32.23
32.23
32.23
32.23
32.23
32.23
32.23
32.23
32.23
32.23
32.23
32.20
32.23
32.23
32.23
32.23
32.23
32.23
32.23
32.23
32.23
32.23
32.23
32.23
32.23
32.23
32.23
32.23
32.23
32.23
32.23
32.23
32.23
32.23
32.23
32.23
32.23
32.23
32.23
32.23
32.23
32.23
32.23
32.23
32.23
32.23
32.23
32.23
32.23
32.23
32.23
32.23
32.23
32.23
32.23
32.23
32.23
32.23
32.23
32.23
32.23
32.23
32.23
32.23
32.23
32.23
32.23
32.23
32.23
32.23
32.23
32.23
32.23
32.23
32.23
32.23
32.23
32.23
32.23
32.23
32.23
32.23
32.23
32.23
32.23
32.23
32.23
32.23
32.23
32.23
32.23
32.23
32.23
32.23
32.23
32.23
32.23</td><td>90.40
94.70
93.80
93.80
93.80
93.80
93.80
93.30
93.30
93.30
91.50
92.10
91.40
90.80
93.20
93.20
93.20
93.20
93.20
93.20
88.00
88.60
87.00
87.10
87.30
87.30</td><td>$\begin{array}{c} 6.4\\ 6.7\\ 6.7\\ 6.6\\ 6.5\\ 6.7\\ 6.7\\ 6.6\\ 6.5\\ 6.6\\ 6.5\\ 6.6\\ 6.5\\ 6.5\\ 6.7\\ 6.6\\ 6.5\\ 6.7\\ 6.6\\ 6.6\\ 6.1\\ 6.1\\ 6.0\\ 6.0\\ 6.0\\ 6.0\\ 6.0\\ \end{array}$</td><td>3.0
2.5
2.9
3.0
2.2
2.4
2.6
2.7
2.6
2.7
2.6
2.7
2.6
2.7
2.6
2.7
2.6
2.7
2.6
2.7
2.6
2.7
2.6
2.5
2.7
2.6
2.5
2.7
2.4
2.4
2.4
2.5
2.5
2.5
2.9
2.9
2.9
3.0
2.2
2.9
3.0
2.2
2.9
3.0
2.2
2.9
3.0
2.2
2.9
3.0
2.2
2.9
3.0
2.2
2.9
3.0
2.2
2.9
3.0
2.2
2.9
3.0
2.2
2.9
3.0
2.2
2.9
3.0
2.2
2.9
3.0
2.2
2.9
3.0
2.2
2.9
3.0
2.2
2.9
2.7
2.6
2.7
2.6
2.7
2.6
2.7
2.6
2.7
2.6
2.7
2.6
2.7
2.6
2.7
2.6
2.7
2.6
2.7
2.6
2.7
2.7
2.6
2.7
2.7
2.6
2.7
2.7
2.6
2.7
2.7
2.6
2.7
2.7
2.7
2.7
2.7
2.6
2.7
2.7
2.7
2.7
2.7
2.7
2.7
2.7
2.7
2.7</td><td>4.3
4.3
4.8
5.9
5.1
5.0
4.5
4.1
5.3
4.1
5.3
4.9
4.8
4.6
5.6
3.8
4.7
5.1
3.9
3.1
3.9
3.1
3.4
3.3
3.6
3.9
3.7</td></td>
 | //2011/03 //2011//20 //201//20 //201//20 //201//20 //201//20 //201//20 //201 |
2022-03-05
2022-03-05
2022-03-05
2022-03-05
2022-03-05
2022-03-05
2022-03-05
2022-03-05
2022-03-05
2022-03-05
2022-03-05
2022-03-05
2022-03-05
2022-03-05
2022-03-05
2022-03-05
2022-03-05
2022-03-05
2022-03-05
2022-03-05
2022-03-05
2022-03-05
2022-03-05
2022-03-05
2022-03-05
2022-03-05
2022-03-05
2022-03-05
2022-03-05
2022-03-05
2022-03-05
2022-03-05
2022-03-05
2022-03-05
2022-03-05
2022-03-05
2022-03-05
2022-03-05
2022-03-05
2022-03-05
2022-03-05
2022-03-05
2022-03-05
2022-03-05
2022-03-05
2022-03-05
2022-03-05
2022-03-05
2022-03-05
2022-03-05
2022-03-05
2022-03-05
2022-03-05
2022-03-05
2022-03-05
2022-03-05
2022-03-05
2022-03-05
2022-03-05
2022-03-05
2022-03-05
2022-03-05
2022-03-05
2022-03-05
2022-03-05
2022-03-05
2022-03-05
2022-03-05
2022-03-05
2022-03-05
2022-03-05
2022-03-05
2022-03-05
2022-03-05
2022-03-05
2022-03-05
2022-03-05
2022-03-05
2022-03-05
2022-03-05
2022-03-05
2022-03-05
2022-03-05
2022-03-05
2022-03-05
2022-03-05
2022-03-05
2022-03-05
2022-03-05
2022-03-05
2022-03-05
2022-03-05
2022-03-05
2022-03-05
2022-03-05
2022-03-05
2022-03-05
2022-03-05
2022-03-05
2022-03-05
2022-03-05
2022-03-05
2022-03-05
2022-03-05
2022-03-05
2022-03-05
2022-03-05
2022-03-05
2022-03-05
2022-03-05
2022-03-05
2022-03-05
2022-03-05
2022-03-05
2022-03-05
2022-03-05
2022-03-05
2022-03-05
2022-03-05
2022-03-05
2022-03-05
2022-03-05
2022-03-05
2022-03-05
2022-03-05
2022-03-05
2022-03-05
2022-03-05
2022-03-05
2022-03-05
2022-03-05
2022-03-05
2022-03-05
2022-03-05
2022-03-05
2022-03-05
2022-03-05
2022-03-05
2022-03-05
2022-03-05
2022-03-05
2022-03-05
2022-03-05
2022-03-05
2022-03-05
2022-03-05
2022-03-05
2022-03-05
2022-03-05
2022-03-05
2022-03-05
2022-03-05
2022-03-05
2022-03-05
2022-03-05
2022-03-05
2022-03-05
2022-03-05
2022-03-05
2022-03-05
2022-03-05
2022-03-05
2022-03-05
2022-03-05
2022-03-05
2022-03-05
2022-03-05
2022-03-05
2022-03-05
2022-03-05
2022-03-05
2022-03-05
2022-03-05
2022-03-05
2022-03-05
2022-03-05
2022-03-05
2022-03-05
2022-03-05
2022-03-05
2022-03-05
2022-03-05
2022-03-05
2022-03-05
2022-03-05
2022-03-05 | Mid-Ebb
Mid-Ebb
Mid-Ebb
Mid-Ebb
Mid-Ebb
Mid-Ebb
Mid-Ebb
Mid-Ebb
Mid-Ebb
Mid-Ebb
Mid-Ebb
Mid-Ebb
Mid-Ebb
Mid-Ebb
Mid-Ebb
Mid-Ebb
Mid-Ebb
Mid-Ebb
Mid-Ebb
Mid-Ebb
Mid-Ebb
Mid-Ebb
Mid-Ebb
Mid-Ebb
Mid-Ebb
Mid-Ebb
Mid-Ebb
Mid-Ebb
Mid-Ebb
Mid-Ebb
Mid-Ebb
Mid-Ebb
Mid-Ebb
Mid-Ebb
Mid-Ebb
Mid-Ebb
Mid-Ebb
Mid-Ebb
Mid-Ebb
Mid-Ebb
Mid-Ebb
Mid-Ebb
Mid-Ebb
Mid-Ebb
Mid-Ebb
Mid-Ebb
Mid-Ebb
Mid-Ebb
Mid-Ebb
Mid-Ebb
Mid-Ebb
Mid-Ebb
Mid-Ebb
Mid-Ebb
Mid-Ebb
Mid-Ebb
Mid-Ebb
Mid-Ebb
Mid-Ebb
Mid-Ebb
Mid-Ebb
Mid-Ebb
Mid-Ebb
Mid-Ebb
Mid-Ebb
Mid-Ebb
Mid-Ebb
Mid-Ebb
Mid-Ebb
Mid-Ebb
Mid-Ebb
Mid-Ebb
Mid-Ebb
Mid-Ebb
Mid-Ebb
Mid-Ebb
Mid-Ebb
Mid-Ebb
Mid-Ebb
Mid-Ebb
Mid-Ebb
Mid-Ebb
Mid-Ebb
Mid-Ebb

 | Fine | 155 15(M)/6 15(M)/6 15(M)/6 15(M)/6 15(M)/6 157 157 157 157 157 158(N) 1510(N) 1510(N) 1510(N) 1510(N) 1510(N) 1510(N) 1530(N) 154(N) 154(N) </td <td>$\begin{array}{l} 15.58.42\\ 15.58.42\\ 16.08.35\\ 16.08.15\\ 16.08.06\\ 16.08.06\\ 16.08.06\\ 16.08.06\\ 16.18.10\\ 16.17.53\\ 16.17.44\\ 16.50.03\\ 16.49.45\\ 16.50.03\\ 16.49.45\\ 16.27.07\\ 16.26.46\\ 16.26.38\\ 16.26.33\\ 16.26.56\\ 16.26.38\\ 16.33.10\\ 16.33.10\\ 16.33.10\\ 16.33.16\\ 16.33.16\\ 16.33.16\\ 16.33.16\\ 16.33.16\\ 16.33.16\\ 16.33.16\\ 15.34.54\\ 15.44.54\\ 15.44.54\\ 15.44.54\\ 15.44.22\\ 16.40.28\\$</td> <td>$\begin{array}{c} 7,7\\ 1,0\\ 1,0\\ 2,2\\ 2,2\\ 1,0\\ 1,0\\ 2,3\\ 1,0\\ 2,3\\ 1,0\\ 2,9\\ 1,0\\ 2,9\\ 1,0\\ 2,5\\ 1,0\\ 1,0\\ 2,5\\ 1,0\\ 1,0\\ 2,5\\ 1,0\\ 1,0\\ 2,3\\ 1,0\\ 1,0\\ 1,0\\ 2,3\\ 1,0\\ 1,0\\ 2,3\\ 1,0\\ 1,0\\ 1,0\\ 2,3\\ 1,0\\ 1,0\\ 2,3\\ 1,0\\ 1,0\\ 1,0\\ 2,3\\ 1,0\\ 1,0\\ 1,0\\ 1,0\\ 1,0\\ 1,0\\ 1,0\\ 1,0$</td> <td>Bottom 3 Surface 1 Surface 1 Bottom 3 Surface 1 Surface 1 Bottom 3 Surface 1 Bottom 3 Bottom 3 Surface 1 Middle 2 Bottom 3 Surface 1 Surface 1 Surface 1 Surface 1 Surface 1 Surface 1 Bottom 3 Bottom 3 Surface 1 Surface</td> <td>2
1
2
1
2
1
2
1
2
1
2
1
2
1
2
1
2
1
2
1
2
1
2
1
2
1
2
1
2
1
2
1
2
1
2
1
2
1
2
1
2
1
2
1
2
1
2
1
2
1
2
1
2
1
2
1
2
1
2
1
2
1
2
1
2
1
2
1
2
1
2
1
2
1
2
1
2
1
2
1
2
1
2
1
2
1
2
1
2
1
2
1
2
1
2
1
2
2
1
1
2
2
1
1
2
2
1
1
2
2
1
1
2
2
1
1
2
2
1
1
2
2
1
1
2
2
1
1
2
2
1
1
2
2
1
1
2
2
1
1
2
2
1
1
2
2
1
1
2
2
1
1
2
2
1
1
2
2
1
1
2
2
1
1
2
2
1
1
2
2
2
1
2
2
1
1
2
2
1
1
2
2
1
1
2
2
1
1
2
2
1
1
2
2
1
1
2
2
1
1
2
2
1
1
2
2
1
1
2
2
1
1
2
2
1
1
2
2
1
1
2
2
1
2
2
1
2
2
1
2
2
2
1
2
2
2
1
2
2
2
2
2
2
2
2
2
2
2
2
2</td> <td>18.07 18.28 18.27 18.27 18.21 18.21 18.21 18.27 18.27 18.27 18.27 18.27 18.26 18.27 18.28 18.29 18.29 18.29 18.29 18.27 18.29 18.29 18.27</td> <td>8.06
8.08
8.08
8.08
8.09
8.09
8.09
8.09
8.09</td>
<td>32.97
32.14
32.12
32.23
32.25
32.25
32.12
32.25
32.12
32.27
32.20
32.20
32.20
32.20
32.20
32.20
32.20
32.12
32.21
32.22
32.22
32.22
32.20
32.12
32.22
32.22
32.22
32.22
32.22
32.22
32.22
32.22
32.22
32.22
32.22
32.22
32.22
32.22
32.22
32.22
32.22
32.22
32.22
32.22
32.22
32.22
32.22
32.22
32.22
32.22
32.22
32.22
32.22
32.22
32.22
32.22
32.22
32.22
32.22
32.22
32.22
32.22
32.22
32.22
32.22
32.22
32.22
32.22
32.22
32.22
32.22
32.22
32.22
32.22
32.22
32.22
32.22
32.22
32.22
32.22
32.22
32.22
32.22
32.22
32.22
32.22
32.22
32.22
32.22
32.22
32.22
32.22
32.22
32.22
32.22
32.22
32.22
32.22
32.22
32.22
32.22
32.22
32.22
32.22
32.22
32.22
32.22
32.22
32.22
32.22
32.22
32.22
32.22
32.22
32.22
32.22
32.22
32.22
32.22
32.22
32.22
32.22
32.22
32.22
32.22
32.22
32.22
32.22
32.22
32.22
32.22
32.22
32.22
32.22
32.22
32.22
32.22
32.22
32.22
32.22
32.22
32.22
32.22
32.22
32.22
32.22
32.22
32.22
32.22
32.22
32.22
32.22
32.22
32.22
32.22
32.22
32.22
32.22
32.22
32.22
32.22
32.22
32.22
32.22
32.22
32.22
32.22
32.22
32.22
32.22
32.22
32.22
32.22
32.22
32.22
32.22
32.22
32.22
32.22
32.22
32.22
32.22
32.22
32.22
32.22
32.22
32.22
32.22
32.22
32.22
32.22
32.22
32.22
32.22
32.22
32.22
32.22
32.22
32.22
32.22
32.22
32.22
32.22
32.22
32.22
32.22
32.22
32.23
32.23
32.23
32.23
32.23
32.23
32.23
32.23
32.23
32.23
32.23
32.23
32.23
32.23
32.23
32.23
32.23
32.23
32.23
32.23
32.23
32.23
32.23
32.23
32.23
32.23
32.23
32.23
32.23
32.23
32.23
32.23
32.23
32.23
32.23
32.23
32.23
32.23
32.23
32.23
32.23
32.23
32.23
32.23
32.23
32.23
32.23
32.23
32.20
32.23
32.23
32.23
32.23
32.23
32.23
32.23
32.23
32.23
32.23
32.23
32.23
32.23
32.23
32.23
32.23
32.23
32.23
32.23
32.23
32.23
32.23
32.23
32.23
32.23
32.23
32.23
32.23
32.23
32.23
32.23
32.23
32.23
32.23
32.23
32.23
32.23
32.23
32.23
32.23
32.23
32.23
32.23
32.23
32.23
32.23
32.23
32.23
32.23
32.23
32.23
32.23
32.23
32.23
32.23
32.23
32.23
32.23
32.23
32.23
32.23
32.23
32.23
32.23
32.23
32.23
32.23
32.23
32.23
32.23
32.23
32.23
32.23
32.23
32.23
32.23
32.23
32.23
32.23
32.23
32.23
32.23
32.23
32.23
32.23</td> <td>90.40
94.70
93.80
93.80
93.80
93.80
93.80
93.30
93.30
93.30
91.50
92.10
91.40
90.80
93.20
93.20
93.20
93.20
93.20
93.20
88.00
88.60
87.00
87.10
87.30
87.30</td> <td>$\begin{array}{c} 6.4\\ 6.7\\ 6.7\\ 6.6\\ 6.5\\ 6.7\\ 6.7\\ 6.6\\ 6.5\\ 6.6\\ 6.5\\ 6.6\\ 6.5\\ 6.5\\ 6.7\\ 6.6\\ 6.5\\ 6.7\\ 6.6\\ 6.6\\ 6.1\\ 6.1\\ 6.0\\ 6.0\\ 6.0\\ 6.0\\ 6.0\\ \end{array}$</td> <td>3.0
2.5
2.9
3.0
2.2
2.4
2.6
2.7
2.6
2.7
2.6
2.7
2.6
2.7
2.6
2.7
2.6
2.7
2.6
2.7
2.6
2.7
2.6
2.5
2.7
2.6
2.5
2.7
2.4
2.4
2.4
2.5
2.5
2.5
2.9
2.9
2.9
3.0
2.2
2.9
3.0
2.2
2.9
3.0
2.2
2.9
3.0
2.2
2.9
3.0
2.2
2.9
3.0
2.2
2.9
3.0
2.2
2.9
3.0
2.2
2.9
3.0
2.2
2.9
3.0
2.2
2.9
3.0
2.2
2.9
3.0
2.2
2.9
3.0
2.2
2.9
3.0
2.2
2.9
2.7
2.6
2.7
2.6
2.7
2.6
2.7
2.6
2.7
2.6
2.7
2.6
2.7
2.6
2.7
2.6
2.7
2.6
2.7
2.6
2.7
2.7
2.6
2.7
2.7
2.6
2.7
2.7
2.6
2.7
2.7
2.6
2.7
2.7
2.7
2.7
2.7
2.6
2.7
2.7
2.7
2.7
2.7
2.7
2.7
2.7
2.7
2.7</td> <td>4.3
4.3
4.8
5.9
5.1
5.0
4.5
4.1
5.3
4.1
5.3
4.9
4.8
4.6
5.6
3.8
4.7
5.1
3.9
3.1
3.9
3.1
3.4
3.3
3.6
3.9
3.7</td> | $\begin{array}{l} 15.58.42\\ 15.58.42\\ 16.08.35\\ 16.08.15\\ 16.08.06\\ 16.08.06\\ 16.08.06\\ 16.08.06\\ 16.18.10\\ 16.17.53\\ 16.17.44\\ 16.50.03\\ 16.49.45\\ 16.50.03\\ 16.49.45\\ 16.27.07\\ 16.26.46\\ 16.26.38\\ 16.26.33\\ 16.26.56\\ 16.26.38\\ 16.33.10\\ 16.33.10\\ 16.33.10\\ 16.33.16\\ 16.33.16\\ 16.33.16\\ 16.33.16\\ 16.33.16\\ 16.33.16\\ 16.33.16\\ 15.34.54\\ 15.44.54\\ 15.44.54\\ 15.44.54\\ 15.44.22\\ 16.40.28\\$ | $\begin{array}{c} 7,7\\ 1,0\\ 1,0\\ 2,2\\ 2,2\\ 1,0\\ 1,0\\ 2,3\\ 1,0\\ 2,3\\ 1,0\\ 2,9\\ 1,0\\ 2,9\\ 1,0\\ 2,5\\ 1,0\\ 1,0\\ 2,5\\ 1,0\\ 1,0\\ 2,5\\ 1,0\\ 1,0\\ 2,3\\ 1,0\\ 1,0\\ 1,0\\ 2,3\\ 1,0\\ 1,0\\ 2,3\\ 1,0\\ 1,0\\ 1,0\\ 2,3\\ 1,0\\ 1,0\\ 2,3\\ 1,0\\ 1,0\\ 1,0\\ 2,3\\ 1,0\\ 1,0\\ 1,0\\ 1,0\\ 1,0\\ 1,0\\ 1,0\\ 1,0$
 | Bottom 3 Surface 1 Surface 1 Bottom 3 Surface 1 Surface 1 Bottom 3 Surface 1 Bottom 3 Bottom 3 Surface 1 Middle 2 Bottom 3 Surface 1 Surface 1 Surface 1 Surface 1 Surface 1 Surface 1 Bottom 3 Bottom 3 Surface 1 Surface | 2
1
2
1
2
1
2
1
2
1
2
1
2
1
2
1
2
1
2
1
2
1
2
1
2
1
2
1
2
1
2
1
2
1
2
1
2
1
2
1
2
1
2
1
2
1
2
1
2
1
2
1
2
1
2
1
2
1
2
1
2
1
2
1
2
1
2
1
2
1
2
1
2
1
2
1
2
1
2
1
2
1
2
1
2
1
2
1
2
1
2
1
2
1
2
1
2
2
1
1
2
2
1
1
2
2
1
1
2
2
1
1
2
2
1
1
2
2
1
1
2
2
1
1
2
2
1
1
2
2
1
1
2
2
1
1
2
2
1
1
2
2
1
1
2
2
1
1
2
2
1
1
2
2
1
1
2
2
1
1
2
2
1
1
2
2
1
1
2
2
2
1
2
2
1
1
2
2
1
1
2
2
1
1
2
2
1
1
2
2
1
1
2
2
1
1
2
2
1
1
2
2
1
1
2
2
1
1
2
2
1
1
2
2
1
1
2
2
1
1
2
2
1
2
2
1
2
2
1
2
2
2
1
2
2
2
1
2
2
2
2
2
2
2
2
2
2
2
2
2 | 18.07 18.28 18.27 18.27 18.21 18.21 18.21 18.27 18.27 18.27 18.27 18.27 18.26 18.27 18.28 18.29 18.29 18.29 18.29 18.27 18.29 18.29 18.27
 | 8.06
8.08
8.08
8.08
8.09
8.09
8.09
8.09
8.09 | 32.97
32.14
32.12
32.23
32.25
32.25
32.12
32.25
32.12
32.27
32.20
32.20
32.20
32.20
32.20
32.20
32.20
32.12
32.21
32.22
32.22
32.22
32.20
32.12
32.22
32.22
32.22
32.22
32.22
32.22
32.22
32.22
32.22
32.22
32.22
32.22
32.22
32.22
32.22
32.22
32.22
32.22
32.22
32.22
32.22
32.22
32.22
32.22
32.22
32.22
32.22
32.22
32.22
32.22
32.22
32.22
32.22
32.22
32.22
32.22
32.22
32.22
32.22
32.22
32.22
32.22
32.22
32.22
32.22
32.22
32.22
32.22
32.22
32.22
32.22
32.22
32.22
32.22
32.22
32.22
32.22
32.22
32.22
32.22
32.22
32.22
32.22
32.22
32.22
32.22
32.22
32.22
32.22
32.22
32.22
32.22
32.22
32.22
32.22
32.22
32.22
32.22
32.22
32.22
32.22
32.22
32.22
32.22
32.22
32.22
32.22
32.22
32.22
32.22
32.22
32.22
32.22
32.22
32.22
32.22
32.22
32.22
32.22
32.22
32.22
32.22
32.22
32.22
32.22
32.22
32.22
32.22
32.22
32.22
32.22
32.22
32.22
32.22
32.22
32.22
32.22
32.22
32.22
32.22
32.22
32.22
32.22
32.22
32.22
32.22
32.22
32.22
32.22
32.22
32.22
32.22
32.22
32.22
32.22
32.22
32.22
32.22
32.22
32.22
32.22
32.22
32.22
32.22
32.22
32.22
32.22
32.22
32.22
32.22
32.22
32.22
32.22
32.22
32.22
32.22
32.22
32.22
32.22
32.22
32.22
32.22
32.22
32.22
32.22
32.22
32.22
32.22
32.22
32.22
32.22
32.22
32.22
32.22
32.22
32.22
32.22
32.22
32.22
32.22
32.22
32.22
32.22
32.23
32.23
32.23
32.23
32.23
32.23
32.23
32.23
32.23
32.23
32.23
32.23
32.23
32.23
32.23
32.23
32.23
32.23
32.23
32.23
32.23
32.23
32.23
32.23
32.23
32.23
32.23
32.23
32.23
32.23
32.23
32.23
32.23
32.23
32.23
32.23
32.23
32.23
32.23
32.23
32.23
32.23
32.23
32.23
32.23
32.23
32.23
32.23
32.20
32.23
32.23
32.23
32.23
32.23
32.23
32.23
32.23
32.23
32.23
32.23
32.23
32.23
32.23
32.23
32.23
32.23
32.23
32.23
32.23
32.23
32.23
32.23
32.23
32.23
32.23
32.23
32.23
32.23
32.23
32.23
32.23
32.23
32.23
32.23
32.23
32.23
32.23
32.23
32.23
32.23
32.23
32.23
32.23
32.23
32.23
32.23
32.23
32.23
32.23
32.23
32.23
32.23
32.23
32.23
32.23
32.23
32.23
32.23
32.23
32.23
32.23
32.23
32.23
32.23
32.23
32.23
32.23
32.23
32.23
32.23
32.23
32.23
32.23
32.23
32.23
32.23
32.23
32.23
32.23
32.23
32.23
32.23
32.23
32.23 | 90.40
94.70
93.80
93.80
93.80
93.80
93.80
93.30
93.30
93.30
91.50
92.10
91.40
90.80
93.20
93.20
93.20
93.20
93.20
93.20
88.00
88.60
87.00
87.10
87.30
87.30 | $\begin{array}{c} 6.4\\ 6.7\\ 6.7\\ 6.6\\ 6.5\\ 6.7\\ 6.7\\ 6.6\\ 6.5\\ 6.6\\ 6.5\\ 6.6\\ 6.5\\ 6.5\\ 6.7\\ 6.6\\ 6.5\\ 6.7\\ 6.6\\ 6.6\\ 6.1\\ 6.1\\ 6.0\\ 6.0\\ 6.0\\ 6.0\\ 6.0\\ \end{array}$ | 3.0
2.5
2.9
3.0
2.2
2.4
2.6
2.7
2.6
2.7
2.6
2.7
2.6
2.7
2.6
2.7
2.6
2.7
2.6
2.7
2.6
2.7
2.6
2.5
2.7
2.6
2.5
2.7
2.4
2.4
2.4
2.5
2.5
2.5
2.9
2.9
2.9
3.0
2.2
2.9
3.0
2.2
2.9
3.0
2.2
2.9
3.0
2.2
2.9
3.0
2.2
2.9
3.0
2.2
2.9
3.0
2.2
2.9
3.0
2.2
2.9
3.0
2.2
2.9
3.0
2.2
2.9
3.0
2.2
2.9
3.0
2.2
2.9
3.0
2.2
2.9
3.0
2.2
2.9
2.7
2.6
2.7
2.6
2.7
2.6
2.7
2.6
2.7
2.6
2.7
2.6
2.7
2.6
2.7
2.6
2.7
2.6
2.7
2.6
2.7
2.7
2.6
2.7
2.7
2.6
2.7
2.7
2.6
2.7
2.7
2.6
2.7
2.7
2.7
2.7
2.7
2.6
2.7
2.7
2.7
2.7
2.7
2.7
2.7
2.7
2.7
2.7 | 4.3
4.3
4.8
5.9
5.1
5.0
4.5
4.1
5.3
4.1
5.3
4.9
4.8
4.6
5.6
3.8
4.7
5.1
3.9
3.1
3.9
3.1
3.4
3.3
3.6
3.9
3.7
 |
| HKLR HY/20 HKLR HY/20 </td <td>//2011/03
//2011/03
//2011/03
//2011/03
//2011/03
//2011/03
//2011/03
//2011/03
//2011/03
//2011/03
//2011/03
//2011/03
//2011/03
//2011/03
//2011/03
//2011/03
//2011/03
//2011/03
//2011/03
//2011/03
//2011/03
//2011/03
//2011/03
//2011/03
//2011/03
//2011/03
//2011/03
//2011/03
//2011/03
//2011/03
//2011/03
//2011/03
//2011/03
//2011/03
//2011/03
//2011/03</td> <td>2022-03-05
2022-03-05
2022-03-05
2022-03-05
2022-03-05
2022-03-05
2022-03-05
2022-03-05
2022-03-05
2022-03-05
2022-03-05
2022-03-05
2022-03-05
2022-03-05
2022-03-05
2022-03-05
2022-03-05
2022-03-05
2022-03-05
2022-03-05
2022-03-05
2022-03-05
2022-03-05
2022-03-05
2022-03-05
2022-03-05
2022-03-05
2022-03-05
2022-03-05
2022-03-05
2022-03-05
2022-03-05
2022-03-05
2022-03-05
2022-03-05
2022-03-05
2022-03-05
2022-03-05
2022-03-05
2022-03-05
2022-03-05
2022-03-05
2022-03-05
2022-03-05
2022-03-05
2022-03-05
2022-03-05
2022-03-05
2022-03-05
2022-03-05
2022-03-05
2022-03-05
2022-03-05
2022-03-05
2022-03-05
2022-03-05
2022-03-05
2022-03-05
2022-03-05
2022-03-05
2022-03-05
2022-03-05
2022-03-05
2022-03-05
2022-03-05
2022-03-05
2022-03-05
2022-03-05
2022-03-05
2022-03-05
2022-03-05
2022-03-05
2022-03-05
2022-03-05
2022-03-05
2022-03-05
2022-03-05
2022-03-05
2022-03-05
2022-03-05
2022-03-05
2022-03-05
2022-03-05
2022-03-05
2022-03-05
2022-03-05
2022-03-05
2022-03-05
2022-03-05
2022-03-05
2022-03-05
2022-03-05
2022-03-05
2022-03-05
2022-03-05
2022-03-05
2022-03-05
2022-03-05
2022-03-05
2022-03-05
2022-03-05
2022-03-05
2022-03-05
2022-03-05
2022-03-05
2022-03-05
2022-03-05
2022-03-05
2022-03-05
2022-03-05
2022-03-05
2022-03-05
2022-03-05
2022-03-05
2022-03-05
2022-03-05
2022-03-05
2022-03-05
2022-03-05
2022-03-05
2022-03-05
2022-03-05
2022-03-05
2022-03-05
2022-03-05
2022-03-05
2022-03-05
2022-03-05
2022-03-05
2022-03-05
2022-03-05
2022-03-05
2022-03-05
2022-03-05
2022-03-05
2022-03-05
2022-03-05
2022-03-05
2022-03-05
2022-03-05
2022-03-05
2022-03-05
2022-03-05
2022-03-05
2022-03-05
2022-03-05
2022-03-05
2022-03-05
2022-03-05
2022-03-05
2022-03-05
2022-03-05
2022-03-05
2022-03-05
2022-03-05
2022-03-05
2022-03-05
2022-03-05
2022-03-05
2022-03-05
2022-03-05
2022-03-05
2022-03-05
2022-03-05
2022-03-05
2022-03-05
2022-03-05
2022-03-05
2022-03-05
2022-03-05
2022-03-05
2022-03-05
2022-03-05
2022-03-05
2022-03-05
2022-03-05
2022-03-05
2022-03-05
2022-03-05
2022-03-05
2022-03-05
2022-03-05
2022-03-05
2022-03-05
2022-03-05
2022-03-05</td> <td>Mid-Ebb
Mid-Ebb
Mid-Ebb
Mid-Ebb
Mid-Ebb
Mid-Ebb
Mid-Ebb
Mid-Ebb
Mid-Ebb
Mid-Ebb
Mid-Ebb
Mid-Ebb
Mid-Ebb
Mid-Ebb
Mid-Ebb
Mid-Ebb
Mid-Ebb
Mid-Ebb
Mid-Ebb
Mid-Ebb
Mid-Ebb
Mid-Ebb
Mid-Ebb
Mid-Ebb
Mid-Ebb
Mid-Ebb
Mid-Ebb
Mid-Ebb
Mid-Ebb
Mid-Ebb
Mid-Ebb
Mid-Ebb
Mid-Ebb
Mid-Ebb
Mid-Ebb
Mid-Ebb
Mid-Ebb
Mid-Ebb
Mid-Ebb
Mid-Ebb
Mid-Ebb
Mid-Ebb
Mid-Ebb
Mid-Ebb
Mid-Ebb
Mid-Ebb
Mid-Ebb
Mid-Ebb
Mid-Ebb
Mid-Ebb
Mid-Ebb
Mid-Ebb
Mid-Ebb
Mid-Ebb
Mid-Ebb
Mid-Ebb
Mid-Ebb
Mid-Ebb
Mid-Ebb
Mid-Ebb
Mid-Ebb
Mid-Ebb
Mid-Ebb
Mid-Ebb
Mid-Ebb
Mid-Ebb
Mid-Ebb
Mid-Ebb
Mid-Ebb
Mid-Ebb
Mid-Ebb
Mid-Ebb
Mid-Ebb
Mid-Ebb
Mid-Ebb
Mid-Ebb
Mid-Ebb
Mid-Ebb
Mid-Ebb
Mid-Ebb
Mid-Ebb
Mid-Ebb
Mid-Ebb
Mid-Ebb</td> <td>Fine Fine Fine</td> <td>ISKM/j6 ISKM/j6 ISKM/j6 ISKM/j6 IST IS7 IS8(N) IS8(N) IS8(N) IS8(N) IS4(N) IS4(N)</td> <td>$\begin{array}{c} 1608:15\\ 1608:26\\ 1608:06\\ 1608:06\\ 1608:06\\ 1618:10\\ 1617:53\\ 16:17:53\\ 16:17:53\\ 16:17:40\\ 16:49:13\\ 16:49:13\\ 16:49:13\\ 16:26:46\\ 16:26:56\\ 16:26:56\\ 16:26:33\\ 16:34:10\\ 16:33:10\\ 16:34:10\\ 16:33:30\\ 15:34:54\\ 15:34:54\\ 15:44:54\\ 15:44:54\\ 15:44:54\\ 16:40:28\\ 16:40:$</td> <td>1.0 2.2 2.2 1.0 2.3 1.0 2.3 1.0 2.9 1.0 2.5 1.0 2.5 1.0 5.2 9.4 1.0 2.3 1.0 2.5 1.0 2.5 9.4 1.0 2.3 1.0 2.3 1.0 2.3 1.0 2.3 1.0 2.3 1.0 2.3 1.0 2.3 1.0 2.8 2.8 2.8 2.8</td> <td>Surface 1 Bottom 3 Bottom 3 Surface 1 Bottom 3 Bottom 3 Bottom 3 Bottom 3 Surface 1 Middle 2 Bottom 3 Bottom 3 Surface 1 Surface 1 Bottom 3 Bottom 3</td> <td>2
1
1
2
1
2
1
2
1
2
1
2
1
2
1
2
1
2
1
2
1
2
1
2
1
2
1
2
1
2
1
2
1
2
1
2
1
2
1
2
1
2
1
2
1
2
1
2
1
2
1
2
1
2
1
2
1
2
1
2
1
2
1
2
1
2
1
2
1
2
1
2
1
2
1
2
1
2
1
2
1
2
1
2
1
2
1
2
1
2
1
2
1
2
1
2
1
2
1
2
2
1
2
2
1
2
2
1
2
2
2
1
2
2
2
1
2
2
2
2
2
2
2
2
2
2
2
2
2</td> <td>18.27
18.25
18.21
18.21
18.30
18.27
18.24
18.24
18.24
18.24
18.23
18.10
18.29
18.29
18.24
18.09
18.29
18.24
17.91
17.93
18.29
18.29
18.29
18.29
18.29
18.27
18.24
18.24</td> <td>8.08
8.08
8.08
8.09
8.09
8.09
8.09
8.09</td>
<td>32.12
32.23
32.25
32.12
32.13
32.25
32.21
32.07
32.07
32.07
32.07
32.00
32.07
32.02
32.12
32.12
32.12
32.12
32.12
32.12
32.12
32.12
32.12
32.12
32.24
32.24
31.70
31.69
32.89
32.99
32.07
32.07
32.09
32.09
32.09
32.09
32.09
32.09
32.09
32.09
32.09
32.09
32.09
32.09
32.09
32.09
32.09
32.09
32.09
32.09
32.09
32.09
32.09
32.09
32.09
32.09
32.09
32.09
32.09
32.09
32.09
32.09
32.09
32.09
32.09
32.09
32.09
32.09
32.09
32.09
32.09
32.09
32.09
32.09
32.09
32.09
32.09
32.09
32.09
32.09
32.09
32.09
32.09
32.09
32.09
32.09
32.09
32.09
32.09
32.09
32.09
32.09
32.09
32.09
32.09
32.09
32.09
32.09
32.09
32.09
32.09
32.09
32.09
32.09
32.09
32.09
32.09
32.09
32.09
32.09
32.09
32.09
32.09
32.09
32.09
32.09
32.09
32.09
32.09
32.09
32.09
32.20
32.20
32.20
32.20
32.20
32.20
32.20
32.20
32.20
32.20
32.20
32.20
32.20
32.20
32.20
32.20
32.20
32.20
32.20
32.20
32.20
32.20
32.20
32.20
32.20
32.20
32.20
32.20
32.20
32.20
32.20
32.20
32.20
32.20
32.20
32.20
32.20
32.20
32.20
32.20
32.20
32.20
32.20
32.20
32.20
32.20
32.20
32.20
32.20
32.20
32.20
32.20
32.20
32.20
32.20
32.20
32.20
32.20
32.20
32.20
32.20
32.20
32.20
32.20
32.20
32.20
32.20
32.20
32.20
32.20
32.20
32.20
32.20
32.20
32.20
32.20
32.20
32.20
32.20
32.20
32.20
32.20
32.20
32.20
32.20
32.20
32.20
32.20
32.20
32.20
32.20
32.20
32.20
32.20
32.20
32.20
32.20
32.20
32.20
32.20
32.20
32.20
32.20
32.00
32.00
32.00
32.00
32.00
32.00
32.00
32.00
32.00
32.00
32.000
32.0000000000</td> <td>93.80
93.20
92.20
94.30
93.80
93.80
93.30
93.30
93.30
93.20
93.20
93.20
93.20
93.20
93.20
93.20
93.20
93.20
93.20
93.20
93.20
93.20
93.20
93.20
93.20
93.20
93.20
93.20
93.20
93.20
93.20
93.20
93.20
93.20
93.20
93.20
93.20
93.20
93.20
93.20
93.20
93.20
93.20
93.20
93.20
93.20
93.20
93.20
93.20
93.20
93.20
93.20
93.20
93.20
93.20
93.20
93.20
93.20
93.20
93.20
93.20
93.20
93.20
93.20
93.20
93.20
93.20
93.20
93.20
93.20
93.20
93.20
93.20
93.20
93.20
93.20
93.20
93.20
93.20
93.20
93.20
93.20
93.20
93.20
93.20
93.20
93.20
93.20
93.20
93.20
93.20
93.20
93.20
93.20
93.20
93.20
93.20
93.20
93.20
93.20
93.20
93.20
93.20
93.20
93.20
93.20
93.20
93.20
93.20
93.20
93.20
93.20
93.20
93.20
93.20
93.20
93.20
93.20
93.20
93.20
93.20
93.20
93.20
93.20
93.20
93.20
93.20
93.20
93.20
93.20
93.20
93.20
93.20
93.20
93.20
93.20
93.20
93.20
93.20
93.20
93.20
93.20
93.20
93.20
93.20
93.20
93.20
93.20
93.20
93.20
93.20
93.20
93.20
93.20
93.20
93.20
93.20
93.20
93.20
93.20
93.20
93.20
93.20
93.20
93.20
93.20
93.20
93.20
93.20
93.20
93.20
93.20
93.20
93.20
93.20
93.20
93.20
93.20
93.20
93.20
93.20
93.20
93.20
93.20
93.20
93.20
93.20
93.20
93.20
93.20
93.20
93.20
93.20
93.20
93.20
93.20
93.20
93.20
93.20
93.20
93.20
93.20
93.20
93.20
93.20
93.20
93.20
93.20
93.20
93.20
93.20
93.20
93.20
93.20
93.20
93.20
93.20
93.20
93.20
93.20
93.20
93.20
93.20
93.20
93.20
93.20
93.20
93.20
93.20
93.20
93.20
93.20
93.20
93.20
93.20
93.20
93.20
93.20
93.20
93.20
93.20
93.20
93.20
93.20
93.20
93.20
93.20
93.20
93.20
93.20
93.20
93.20
93.20
93.20
93.20
93.20
93.20
93.20
93.20
93.20
93.20
93.20
93.20
93.20
93.20
93.20
93.20
93.20
93.20
93.20
93.20
93.20
93.20
93.20
93.20
93.20
93.20
93.20
93.20
93.20
93.20
93.20
93.20
93.20
93.20
93.20
93.20
93.20
93.20
93.20
93.20
93.20
93.20
93.20
93.20
93.20
93.20
93.20
93.20
93.20
93.20
93.20
93.20
93.20
93.20
93.20
93.20
93.20
93.20
93.20
93.20
93.20
93.20
93.20
93.20
93.20
93.20
93.20
93.20
93.20
93.20
93.20
93.20
93.20
93.20
93.20
93.20
93.20
93.20
93.20
93.20
93.20
93.20
93.20
93.20
93.20
93.20
93.20
93.20
93.20
93.20</td> <td>6.7
6.6
6.5
6.7
6.7
6.6
6.6
6.6
6.5
6.6
6.6
6.6
6.6
6.6
6.6</td> <td>2.5
2.9
3.0
2.2
2.4
2.6
2.5
2.7
2.6
2.7
2.6
2.7
2.6
2.7
2.6
2.5
2.7
2.6
2.5
2.7
2.6
2.5
2.7
2.6
2.5
2.7
2.6
2.5
2.7
2.6
2.5
2.7
2.6
2.5
2.7
2.6
2.5
2.7
2.6
2.5
2.7
2.6
2.5
2.7
2.6
2.5
2.7
2.6
2.5
2.7
2.6
2.5
2.7
2.6
2.5
2.7
2.6
2.5
2.7
2.6
2.5
2.7
2.6
2.7
2.6
2.7
2.6
2.7
2.6
2.7
2.6
2.7
2.6
2.7
2.6
2.7
2.6
2.7
2.6
2.7
2.6
2.7
2.6
2.7
2.6
2.7
2.6
2.7
2.6
2.7
2.7
2.6
2.7
2.7
2.6
2.7
2.7
2.6
2.7
2.7
2.6
2.7
2.7
2.6
2.7
2.7
2.7
2.7
2.6
2.7
2.7
2.7
2.7
2.7
2.7
2.7
2.7
2.7
2.7</td> <td>4.8
5.9
5.1
4.5
4.1
5.3
4.9
4.8
4.6
5.6
3.8
4.7
5.1
3.9
3.1
3.1
3.4
3.3
3.6
3.9
3.7</td>
 | //2011/03
//2011/03
//2011/03
//2011/03
//2011/03
//2011/03
//2011/03
//2011/03
//2011/03
//2011/03
//2011/03
//2011/03
//2011/03
//2011/03
//2011/03
//2011/03
//2011/03
//2011/03
//2011/03
//2011/03
//2011/03
//2011/03
//2011/03
//2011/03
//2011/03
//2011/03
//2011/03
//2011/03
//2011/03
//2011/03
//2011/03
//2011/03
//2011/03
//2011/03
//2011/03
//2011/03 |
2022-03-05
2022-03-05
2022-03-05
2022-03-05
2022-03-05
2022-03-05
2022-03-05
2022-03-05
2022-03-05
2022-03-05
2022-03-05
2022-03-05
2022-03-05
2022-03-05
2022-03-05
2022-03-05
2022-03-05
2022-03-05
2022-03-05
2022-03-05
2022-03-05
2022-03-05
2022-03-05
2022-03-05
2022-03-05
2022-03-05
2022-03-05
2022-03-05
2022-03-05
2022-03-05
2022-03-05
2022-03-05
2022-03-05
2022-03-05
2022-03-05
2022-03-05
2022-03-05
2022-03-05
2022-03-05
2022-03-05
2022-03-05
2022-03-05
2022-03-05
2022-03-05
2022-03-05
2022-03-05
2022-03-05
2022-03-05
2022-03-05
2022-03-05
2022-03-05
2022-03-05
2022-03-05
2022-03-05
2022-03-05
2022-03-05
2022-03-05
2022-03-05
2022-03-05
2022-03-05
2022-03-05
2022-03-05
2022-03-05
2022-03-05
2022-03-05
2022-03-05
2022-03-05
2022-03-05
2022-03-05
2022-03-05
2022-03-05
2022-03-05
2022-03-05
2022-03-05
2022-03-05
2022-03-05
2022-03-05
2022-03-05
2022-03-05
2022-03-05
2022-03-05
2022-03-05
2022-03-05
2022-03-05
2022-03-05
2022-03-05
2022-03-05
2022-03-05
2022-03-05
2022-03-05
2022-03-05
2022-03-05
2022-03-05
2022-03-05
2022-03-05
2022-03-05
2022-03-05
2022-03-05
2022-03-05
2022-03-05
2022-03-05
2022-03-05
2022-03-05
2022-03-05
2022-03-05
2022-03-05
2022-03-05
2022-03-05
2022-03-05
2022-03-05
2022-03-05
2022-03-05
2022-03-05
2022-03-05
2022-03-05
2022-03-05
2022-03-05
2022-03-05
2022-03-05
2022-03-05
2022-03-05
2022-03-05
2022-03-05
2022-03-05
2022-03-05
2022-03-05
2022-03-05
2022-03-05
2022-03-05
2022-03-05
2022-03-05
2022-03-05
2022-03-05
2022-03-05
2022-03-05
2022-03-05
2022-03-05
2022-03-05
2022-03-05
2022-03-05
2022-03-05
2022-03-05
2022-03-05
2022-03-05
2022-03-05
2022-03-05
2022-03-05
2022-03-05
2022-03-05
2022-03-05
2022-03-05
2022-03-05
2022-03-05
2022-03-05
2022-03-05
2022-03-05
2022-03-05
2022-03-05
2022-03-05
2022-03-05
2022-03-05
2022-03-05
2022-03-05
2022-03-05
2022-03-05
2022-03-05
2022-03-05
2022-03-05
2022-03-05
2022-03-05
2022-03-05
2022-03-05
2022-03-05
2022-03-05
2022-03-05
2022-03-05
2022-03-05
2022-03-05
2022-03-05
2022-03-05
2022-03-05
2022-03-05
2022-03-05
2022-03-05
2022-03-05
2022-03-05 | Mid-Ebb
Mid-Ebb
Mid-Ebb
Mid-Ebb
Mid-Ebb
Mid-Ebb
Mid-Ebb
Mid-Ebb
Mid-Ebb
Mid-Ebb
Mid-Ebb
Mid-Ebb
Mid-Ebb
Mid-Ebb
Mid-Ebb
Mid-Ebb
Mid-Ebb
Mid-Ebb
Mid-Ebb
Mid-Ebb
Mid-Ebb
Mid-Ebb
Mid-Ebb
Mid-Ebb
Mid-Ebb
Mid-Ebb
Mid-Ebb
Mid-Ebb
Mid-Ebb
Mid-Ebb
Mid-Ebb
Mid-Ebb
Mid-Ebb
Mid-Ebb
Mid-Ebb
Mid-Ebb
Mid-Ebb
Mid-Ebb
Mid-Ebb
Mid-Ebb
Mid-Ebb
Mid-Ebb
Mid-Ebb
Mid-Ebb
Mid-Ebb
Mid-Ebb
Mid-Ebb
Mid-Ebb
Mid-Ebb
Mid-Ebb
Mid-Ebb
Mid-Ebb
Mid-Ebb
Mid-Ebb
Mid-Ebb
Mid-Ebb
Mid-Ebb
Mid-Ebb
Mid-Ebb
Mid-Ebb
Mid-Ebb
Mid-Ebb
Mid-Ebb
Mid-Ebb
Mid-Ebb
Mid-Ebb
Mid-Ebb
Mid-Ebb
Mid-Ebb
Mid-Ebb
Mid-Ebb
Mid-Ebb
Mid-Ebb
Mid-Ebb
Mid-Ebb
Mid-Ebb
Mid-Ebb
Mid-Ebb
Mid-Ebb
Mid-Ebb
Mid-Ebb
Mid-Ebb
Mid-Ebb
Mid-Ebb

 | Fine | ISKM/j6 ISKM/j6 ISKM/j6 ISKM/j6 IST IS7 IS8(N) IS8(N) IS8(N) IS8(N) IS4(N)
 | $\begin{array}{c} 1608:15\\ 1608:26\\ 1608:06\\ 1608:06\\ 1608:06\\ 1618:10\\ 1617:53\\ 16:17:53\\ 16:17:53\\ 16:17:40\\ 16:49:13\\ 16:49:13\\ 16:49:13\\ 16:26:46\\ 16:26:56\\ 16:26:56\\ 16:26:33\\ 16:34:10\\ 16:33:10\\ 16:34:10\\ 16:33:30\\ 15:34:54\\ 15:34:54\\ 15:44:54\\ 15:44:54\\ 15:44:54\\ 16:40:28\\ 16:40:$ | 1.0 2.2 2.2 1.0 2.3 1.0 2.3 1.0 2.9 1.0 2.5 1.0 2.5 1.0 5.2 9.4 1.0 2.3 1.0 2.5 1.0 2.5 9.4 1.0 2.3 1.0 2.3 1.0 2.3 1.0 2.3 1.0 2.3 1.0 2.3 1.0 2.3 1.0 2.8 2.8 2.8 2.8 | Surface 1 Bottom 3 Bottom 3 Surface 1 Bottom 3 Bottom 3 Bottom 3 Bottom 3 Surface 1 Middle 2 Bottom 3 Bottom 3 Surface 1 Surface 1 Bottom 3
 | 2
1
1
2
1
2
1
2
1
2
1
2
1
2
1
2
1
2
1
2
1
2
1
2
1
2
1
2
1
2
1
2
1
2
1
2
1
2
1
2
1
2
1
2
1
2
1
2
1
2
1
2
1
2
1
2
1
2
1
2
1
2
1
2
1
2
1
2
1
2
1
2
1
2
1
2
1
2
1
2
1
2
1
2
1
2
1
2
1
2
1
2
1
2
1
2
1
2
1
2
2
1
2
2
1
2
2
1
2
2
2
1
2
2
2
1
2
2
2
2
2
2
2
2
2
2
2
2
2 | 18.27
18.25
18.21
18.21
18.30
18.27
18.24
18.24
18.24
18.24
18.23
18.10
18.29
18.29
18.24
18.09
18.29
18.24
17.91
17.93
18.29
18.29
18.29
18.29
18.29
18.27
18.24
18.24 | 8.08
8.08
8.08
8.09
8.09
8.09
8.09
8.09 |
32.12
32.23
32.25
32.12
32.13
32.25
32.21
32.07
32.07
32.07
32.07
32.00
32.07
32.02
32.12
32.12
32.12
32.12
32.12
32.12
32.12
32.12
32.12
32.12
32.24
32.24
31.70
31.69
32.89
32.99
32.07
32.07
32.09
32.09
32.09
32.09
32.09
32.09
32.09
32.09
32.09
32.09
32.09
32.09
32.09
32.09
32.09
32.09
32.09
32.09
32.09
32.09
32.09
32.09
32.09
32.09
32.09
32.09
32.09
32.09
32.09
32.09
32.09
32.09
32.09
32.09
32.09
32.09
32.09
32.09
32.09
32.09
32.09
32.09
32.09
32.09
32.09
32.09
32.09
32.09
32.09
32.09
32.09
32.09
32.09
32.09
32.09
32.09
32.09
32.09
32.09
32.09
32.09
32.09
32.09
32.09
32.09
32.09
32.09
32.09
32.09
32.09
32.09
32.09
32.09
32.09
32.09
32.09
32.09
32.09
32.09
32.09
32.09
32.09
32.09
32.09
32.09
32.09
32.09
32.09
32.09
32.20
32.20
32.20
32.20
32.20
32.20
32.20
32.20
32.20
32.20
32.20
32.20
32.20
32.20
32.20
32.20
32.20
32.20
32.20
32.20
32.20
32.20
32.20
32.20
32.20
32.20
32.20
32.20
32.20
32.20
32.20
32.20
32.20
32.20
32.20
32.20
32.20
32.20
32.20
32.20
32.20
32.20
32.20
32.20
32.20
32.20
32.20
32.20
32.20
32.20
32.20
32.20
32.20
32.20
32.20
32.20
32.20
32.20
32.20
32.20
32.20
32.20
32.20
32.20
32.20
32.20
32.20
32.20
32.20
32.20
32.20
32.20
32.20
32.20
32.20
32.20
32.20
32.20
32.20
32.20
32.20
32.20
32.20
32.20
32.20
32.20
32.20
32.20
32.20
32.20
32.20
32.20
32.20
32.20
32.20
32.20
32.20
32.20
32.20
32.20
32.20
32.20
32.20
32.00
32.00
32.00
32.00
32.00
32.00
32.00
32.00
32.00
32.00
32.000
32.0000000000 | 93.80
93.20
92.20
94.30
93.80
93.80
93.30
93.30
93.30
93.20
93.20
93.20
93.20
93.20
93.20
93.20
93.20
93.20
93.20
93.20
93.20
93.20
93.20
93.20
93.20
93.20
93.20
93.20
93.20
93.20
93.20
93.20
93.20
93.20
93.20
93.20
93.20
93.20
93.20
93.20
93.20
93.20
93.20
93.20
93.20
93.20
93.20
93.20
93.20
93.20
93.20
93.20
93.20
93.20
93.20
93.20
93.20
93.20
93.20
93.20
93.20
93.20
93.20
93.20
93.20
93.20
93.20
93.20
93.20
93.20
93.20
93.20
93.20
93.20
93.20
93.20
93.20
93.20
93.20
93.20
93.20
93.20
93.20
93.20
93.20
93.20
93.20
93.20
93.20
93.20
93.20
93.20
93.20
93.20
93.20
93.20
93.20
93.20
93.20
93.20
93.20
93.20
93.20
93.20
93.20
93.20
93.20
93.20
93.20
93.20
93.20
93.20
93.20
93.20
93.20
93.20
93.20
93.20
93.20
93.20
93.20
93.20
93.20
93.20
93.20
93.20
93.20
93.20
93.20
93.20
93.20
93.20
93.20
93.20
93.20
93.20
93.20
93.20
93.20
93.20
93.20
93.20
93.20
93.20
93.20
93.20
93.20
93.20
93.20
93.20
93.20
93.20
93.20
93.20
93.20
93.20
93.20
93.20
93.20
93.20
93.20
93.20
93.20
93.20
93.20
93.20
93.20
93.20
93.20
93.20
93.20
93.20
93.20
93.20
93.20
93.20
93.20
93.20
93.20
93.20
93.20
93.20
93.20
93.20
93.20
93.20
93.20
93.20
93.20
93.20
93.20
93.20
93.20
93.20
93.20
93.20
93.20
93.20
93.20
93.20
93.20
93.20
93.20
93.20
93.20
93.20
93.20
93.20
93.20
93.20
93.20
93.20
93.20
93.20
93.20
93.20
93.20
93.20
93.20
93.20
93.20
93.20
93.20
93.20
93.20
93.20
93.20
93.20
93.20
93.20
93.20
93.20
93.20
93.20
93.20
93.20
93.20
93.20
93.20
93.20
93.20
93.20
93.20
93.20
93.20
93.20
93.20
93.20
93.20
93.20
93.20
93.20
93.20
93.20
93.20
93.20
93.20
93.20
93.20
93.20
93.20
93.20
93.20
93.20
93.20
93.20
93.20
93.20
93.20
93.20
93.20
93.20
93.20
93.20
93.20
93.20
93.20
93.20
93.20
93.20
93.20
93.20
93.20
93.20
93.20
93.20
93.20
93.20
93.20
93.20
93.20
93.20
93.20
93.20
93.20
93.20
93.20
93.20
93.20
93.20
93.20
93.20
93.20
93.20
93.20
93.20
93.20
93.20
93.20
93.20
93.20
93.20
93.20
93.20
93.20
93.20
93.20
93.20
93.20
93.20
93.20
93.20
93.20
93.20
93.20
93.20
93.20
93.20
93.20
93.20
93.20
93.20
93.20
93.20
93.20
93.20
93.20
93.20
93.20
93.20
93.20 | 6.7
6.6
6.5
6.7
6.7
6.6
6.6
6.6
6.5
6.6
6.6
6.6
6.6
6.6
6.6 | 2.5
2.9
3.0
2.2
2.4
2.6
2.5
2.7
2.6
2.7
2.6
2.7
2.6
2.7
2.6
2.5
2.7
2.6
2.5
2.7
2.6
2.5
2.7
2.6
2.5
2.7
2.6
2.5
2.7
2.6
2.5
2.7
2.6
2.5
2.7
2.6
2.5
2.7
2.6
2.5
2.7
2.6
2.5
2.7
2.6
2.5
2.7
2.6
2.5
2.7
2.6
2.5
2.7
2.6
2.5
2.7
2.6
2.5
2.7
2.6
2.5
2.7
2.6
2.7
2.6
2.7
2.6
2.7
2.6
2.7
2.6
2.7
2.6
2.7
2.6
2.7
2.6
2.7
2.6
2.7
2.6
2.7
2.6
2.7
2.6
2.7
2.6
2.7
2.6
2.7
2.7
2.6
2.7
2.7
2.6
2.7
2.7
2.6
2.7
2.7
2.6
2.7
2.7
2.6
2.7
2.7
2.7
2.7
2.6
2.7
2.7
2.7
2.7
2.7
2.7
2.7
2.7
2.7
2.7 | 4.8
5.9
5.1
4.5
4.1
5.3
4.9
4.8
4.6
5.6
3.8
4.7
5.1
3.9
3.1
3.1
3.4
3.3
3.6
3.9
3.7 |
| HKLR HY/20
HKLR HY/20

 | /2011/03
/2011/03
/2011/03
/2011/03
/2011/03
/2011/03
/2011/03
/2011/03
/2011/03
/2011/03
/2011/03
/2011/03
/2011/03
/2011/03
/2011/03
/2011/03
/2011/03
/2011/03
/2011/03
/2011/03
/2011/03
/2011/03
/2011/03
/2011/03
/2011/03
/2011/03
/2011/03
/2011/03
/2011/03
/2011/03
/2011/03
/2011/03
/2011/03
/2011/03
/2011/03
/2011/03
/2011/03
/2011/03
/2011/03
/2011/03
/2011/03
/2011/03
/2011/03
/2011/03
/2011/03
/2011/03
/2011/03
/2011/03
/2011/03
/2011/03
/2011/03
/2011/03
/2011/03
/2011/03
/2011/03
/2011/03
/2011/03
/2011/03
/2011/03
/2011/03
/2011/03
/2011/03
/2011/03
/2011/03
/2011/03
/2011/03
/2011/03
/2011/03
/2011/03
/2011/03
/2011/03
/2011/03
/2011/03
/2011/03
/2011/03
/2011/03
/2011/03
/2011/03
/2011/03
/2011/03
/2011/03
/2011/03
/2011/03
/2011/03
/2011/03
/2011/03
/2011/03
/2011/03
/2011/03
/2011/03
/2011/03
/2011/03
/2011/03
/2011/03
/2011/03
/2011/03
/2011/03
/2011/03
/2011/03
/2011/03
/2011/03
/2011/03
/2011/03
/2011/03
/2011/03
/2011/03
/2011/03
/2011/03
/2011/03
/2011/03
/2011/03
/2011/03
/2011/03
/2011/03
/2011/03
/2011/03
/2011/03
/2011/03
/2011/03
/2011/03
/2011/03
/2011/03
/2011/03
/2011/03
/2011/03
/2011/03
/2011/03
/2011/03
/2011/03
/2011/03
/2011/03
/2011/03
/2011/03
/2011/03
/2011/03
/2011/03
/2011/03
/2011/03
/2011/03
/2011/03
/2011/03
/2011/03
/2011/03
/2011/03
/2011/03
/2011/03
/2011/03
/2011/03
/2011/03
/2011/03
/2011/03
/2011/03
/2011/03
/2011/03
/2011/03
/2011/03
/2011/03
/2011/03
/2011/03
/2011/03
/2011/03
/2011/03
/2011/03
/2011/03
/2011/03
/2011/03
/2011/03
/2011/03
/2011/03
/2011/03
/2011/03
/2011/03
/2011/03
/2011/03
/2011/03
/2011/03
/2011/03
/2011/03
/2011/03
/2011/03
/2011/03
/2011/03
/2011/03
/2011/03
/2011/03
/2011/03
/2011/03
/2011/03
/2011/03
/2011/03
/2011/03
/2011/03
/2011/03
/2011/03
/2011/03
/2011/03
/2011/03
/2011/03
/2011/03
/2011/03
/2011/03
/2011/03
/2011/03
/2011/03
/2011/03
/2011/03
/2011/03
/2011/03
/2011/03
/2011/03
/2011/03
/2011/03
/2011/03
/2011/03
/2011/03
/2011/03
/2011/03
/2011/03
/2011/03
/2011/03
/2011/03
/2011/03
/2011/03
/2011/03
/2011/03
/2011/03
/2011/03
/20 |
2025-03-05
2025-03-05
2025-03-05
2025-03-05
2025-03-05
2025-03-05
2025-03-05
2025-03-05
2025-03-05
2025-03-05
2025-03-05
2025-03-05
2025-03-05
2025-03-05
2025-03-05
2025-03-05
2025-03-05
2025-03-05
2025-03-05
2025-03-05
2025-03-05
2025-03-05
2025-03-05
2025-03-05
2025-03-05
2025-03-05
2025-03-05
2025-03-05
2025-03-05
2025-03-05
2025-03-05
2025-03-05
2025-03-05
2025-03-05
2025-03-05
2025-03-05
2025-03-05
2025-03-05
2025-03-05
2025-03-05
2025-03-05
2025-03-05
2025-03-05
2025-03-05
2025-03-05
2025-03-05
2025-03-05
2025-03-05
2025-03-05
2025-03-05
2025-03-05
2025-03-05
2025-03-05
2025-03-05
2025-03-05
2025-03-05
2025-03-05
2025-03-05
2025-03-05
2025-03-05
2025-03-05
2025-03-05
2025-03-05
2025-03-05
2025-03-05
2025-03-05
2025-03-05
2025-03-05
2025-03-05
2025-03-05
2025-03-05
2025-03-05
2025-03-05
2025-03-05
2025-03-05
2025-03-05
2025-03-05
2025-03-05
2025-03-05
2025-03-05
2025-03-05
2025-03-05
2025-03-05
2025-03-05
2025-03-05
2025-03-05
2025-03-05
2025-03-05
2025-03-05
2025-03-05
2025-03-05
2025-03-05
2025-03-05
2025-03-05
2025-03-05
2025-03-05
2025-03-05
2025-03-05
2025-03-05
2025-03-05
2025-03-05
2025-03-05
2025-03-05
2025-03-05
2025-03-05
2025-03-05
2025-03-05
2025-03-05
2025-03-05
2025-03-05
2025-03-05
2025-03-05
2025-03-05
2025-03-05
2025-03-05
2025-03-05
2025-03-05
2025-03-05
2025-03-05
2025-03-05
2025-03-05
2025-03-05
2025-03-05
2025-03-05
2025-03-05
2025-03-05
2025-03-05
2025-03-05
2025-03-05
2025-03-05
2025-03-05
2025-03-05
2025-03-05
2025-03-05
2025-03-05
2025-03-05
2025-03-05
2025-03-05
2025-03-05
2025-03-05
2025-03-05
2025-03-05
2025-03-05
2025-03-05
2025-03-05
2025-03-05
2025-03-05
2025-03-05
2025-03-05
2025-03-05
2025-03-05
2025-03-05
2025-03-05
2025-03-05
2025-03-05
2025-03-05
2025-03-05
2025-03-05
2025-03-05
2025-03-05
2025-03-05
2025-03-05
2025-03-05
2025-03-05
2025-03-05
2025-03-05
2025-03-05
2025-03-05
2025-03-05
2025-03-05
2025-03-05
2025-03-05
2025-03-05
2025-03-05
2025-03-05
2025-03-05
2025-03-05
2025-03-05
2025-03-05
2025-03-05
2025-03-05
2025-03-05
2025-03-05
2025-03-05
2025-03-05
2025-03-05 | Mid-Ebb
Mid-Ebb
Mid-Ebb
Mid-Ebb
Mid-Ebb
Mid-Ebb
Mid-Ebb
Mid-Ebb
Mid-Ebb
Mid-Ebb
Mid-Ebb
Mid-Ebb
Mid-Ebb
Mid-Ebb
Mid-Ebb
Mid-Ebb
Mid-Ebb
Mid-Ebb
Mid-Ebb
Mid-Ebb
Mid-Ebb
Mid-Ebb
Mid-Ebb
Mid-Ebb
Mid-Ebb
Mid-Ebb
Mid-Ebb
Mid-Ebb
Mid-Ebb
Mid-Ebb
Mid-Ebb
Mid-Ebb
Mid-Ebb
Mid-Ebb
Mid-Ebb
Mid-Ebb
Mid-Ebb
Mid-Ebb
Mid-Ebb
Mid-Ebb
Mid-Ebb
Mid-Ebb
Mid-Ebb
Mid-Ebb
Mid-Ebb
Mid-Ebb
Mid-Ebb
Mid-Ebb
Mid-Ebb
Mid-Ebb
Mid-Ebb
Mid-Ebb
Mid-Ebb
Mid-Ebb
Mid-Ebb
Mid-Ebb
Mid-Ebb
Mid-Ebb
Mid-Ebb
Mid-Ebb
Mid-Ebb
Mid-Ebb
Mid-Ebb
Mid-Ebb
Mid-Ebb
Mid-Ebb
Mid-Ebb
Mid-Ebb
Mid-Ebb
Mid-Ebb
Mid-Ebb
Mid-Ebb
Mid-Ebb
Mid-Ebb
Mid-Ebb
Mid-Ebb
Mid-Ebb
Mid-Ebb
Mid-Ebb
Mid-Ebb
Mid-Ebb

 | Fine | ISIMIj6 IS7 IS8(N) IS8(N) IS8(N) IS8(N) IS8(N) IS8(N) IS8(N) IS10(N) IS4(N1) IS4(N2) IS4(N2) <td>$\begin{array}{c} 1608.06\\ 161.81.00\\ 161.17.53\\ 161.17.53\\ 161.17.53\\ 161.17.53\\ 161.17.53\\ 161.17.53\\ 161.17.53\\ 161.27.07\\ 162.20.16\\ 162.20$</td> <td>2.2
1.0
1.0
2.3
1.0
2.9
2.9
2.9
1.0
1.0
2.5
2.5
2.5
2.5
2.5
9.4
9.4
1.0
2.3
1.0
1.0
2.3
1.0
1.0
2.2
5.2
5.2
5.2
9.4
1.0
1.0
2.3
1.0
1.0
2.3
1.0
1.0
2.3
1.0
2.5
2.5
1.0
1.0
2.5
2.5
1.0
1.0
2.5
2.5
2.5
1.0
1.0
2.5
2.5
2.5
2.5
2.5
2.5
2.5
2.5
2.5
2.5</td> <td>Bottom 3 Surface 1 Surface 1 Bottom 3 Bottom 3 Surface 1 Bottom 3 Surface 1 Bottom 3 Bottom 3 Surface 1 Bottom 3 Surface 1 Bottom 3 Surface 1 Middle 2 Bottom 3 Surface 1 Surface 1 Bottom 3 Surface 1 Bottom 3 Surface 1 Surface 1 Surface 1 Bottom 3 Bottom 3 Surface 1 Surface 1 Bottom 3</td> <td>2
1
2
1
2
1
2
1
2
1
2
1
2
1
2
1
2
1
2
1
2
1
1
2
1
1
2
1
1
2
1
1
2
1
1
2
1
2
2
1
1
2
2
1
1
2
2
1
1
2
2
1
1
2
2
1
1
2
2
1
1
2
2
1
1
2
2
1
1
2
2
1
1
2
2
1
1
2
2
1
1
2
2
1
1
2
2
1
1
2
2
1
1
2
2
1
1
2
2
1
1
2
2
1
1
2
2
1
1
2
2
1
1
2
2
1
1
2
2
1
1
2
2
1
1
2
2
1
1
2
2
1
1
2
2
1
1
2
2
1
1
2
2
1
1
2
2
1
1
2
2
1
1
2
2
1
1
2
2
1
1
2
2
1
1
2
2
1
1
2
2
1
1
2
2
1
1
2
2
1
1
2
2
1
1
2
2
1
1
2
2
1
1
2
2
1
1
2
2
1
1
2
2
1
1
2
2
1
1
2
2
1
1
2
2
1
1
2
2
1
2
2
1
2
2
1
2
2
1
2
2
2
1
2
2
2
2
1
2
2
2
2
2
2
2
2
2
2
2
2
2</td> <td>IB.21 IB.20 IB.27 IB.24 IB.26 IB.27 IB.29 IB.29 IB.29 IB.27 IB.29 IB.29 IB.27 IB.29 IB.29 IB.24</td> <td>8.08
8.09
8.09
8.09
8.09
8.09
8.09
8.09</td> <td>32.25
32.13
32.23
32.23
32.29
32.07
32.07
32.07
32.20
32.30
32.12
32.21
32.24
32.24
32.24
31.70
31.69
32.85
32.89
32.89
32.97
32.07
32.09
32.09
32.09
32.09
32.09
32.09
32.09
32.09
32.09
32.09
32.09
32.09
32.09
32.09
32.09
32.09
32.09
32.09
32.09
32.09
32.09
32.09
32.09
32.09
32.09
32.09
32.09
32.09
32.09
32.09
32.09
32.09
32.09
32.09
32.09
32.09
32.09
32.09
32.09
32.09
32.09
32.09
32.09
32.09
32.09
32.09
32.09
32.09
32.09
32.09
32.09
32.09
32.09
32.09
32.09
32.09
32.09
32.09
32.09
32.09
32.09
32.09
32.09
32.09
32.09
32.09
32.09
32.09
32.09
32.09
32.09
32.09
32.09
32.09
32.09
32.09
32.09
32.09
32.09
32.09
32.09
32.09
32.09
32.09
32.09
32.09
32.09
32.09
32.09
32.09
32.09
32.09
32.09
32.09
32.09
32.09
32.09
32.09
32.09
32.09
32.09
32.09
32.09
32.09
32.09
32.09
32.09
32.09
32.09
32.09
32.09
32.09
32.09
32.09
32.09
32.09
32.09
32.09
32.09
32.09
32.09
32.09
32.09
32.09
32.09
32.09
32.09
32.09
32.09
32.09
32.09
32.09
32.09
32.09
32.09
32.09
32.09
32.09
32.09
32.09
32.09
32.09
32.09
32.09
32.09
32.09
32.09
32.09
32.09
32.09
32.09
32.09
32.09
32.09
32.09
32.09
32.09
32.09
32.09
32.09
32.09
32.09
32.09
32.09
32.09
32.09
32.09
32.09
32.09
32.09
32.09
32.09
32.09
32.09
32.09
32.09
32.09
32.09
32.09
32.09
32.09
32.09
32.09
32.09
32.09
32.09
32.09
32.09
32.09
32.09
32.09
32.09
32.09
32.09
32.09
32.09
32.09
32.09
32.09
32.09
32.09
32.09
32.00
32.00
32.00
32.00
32.00
32.00
32.00
32.00
32.00
32.00
32.00
32.000
32.0000000000</td>
<td>92.20
94.30
93.80
93.00
93.30
91.50
92.10
91.40
90.80
93.80
93.20
93.20
93.20
93.20
93.20
93.20
88.60
87.00
87.00
87.10
87.30
87.00
94.50</td> <td>6.5
6.7
6.6
6.6
6.5
6.5
6.5
6.5
6.7
6.6
6.6
6.6
6.6
6.6
6.1
6.1
6.1
6.0
6.0
6.0</td> <td>3.0
2.2
2.4
2.6
2.5
2.7
2.6
2.9
3.0
2.4
2.5
2.7
2.6
2.7
2.6
2.5
2.7
2.6
2.5
2.4
2.8
2.8
2.9</td> <td>5.1
5.0
4.5
4.1
5.3
4.9
4.8
4.6
5.6
5.6
5.6
5.6
3.8
4.7
5.1
3.9
3.1
3.1
3.3
3.1
3.3
3.6
3.9
3.7</td> | $\begin{array}{c} 1608.06\\ 161.81.00\\ 161.17.53\\ 161.17.53\\ 161.17.53\\ 161.17.53\\ 161.17.53\\ 161.17.53\\ 161.17.53\\ 161.27.07\\ 162.20.16\\ 162.20$ | 2.2
1.0
1.0
2.3
1.0
2.9
2.9
2.9
1.0
1.0
2.5
2.5
2.5
2.5
2.5
9.4
9.4
1.0
2.3
1.0
1.0
2.3
1.0
1.0
2.2
5.2
5.2
5.2
9.4
1.0
1.0
2.3
1.0
1.0
2.3
1.0
1.0
2.3
1.0
2.5
2.5
1.0
1.0
2.5
2.5
1.0
1.0
2.5
2.5
2.5
1.0
1.0
2.5
2.5
2.5
2.5
2.5
2.5
2.5
2.5
2.5
2.5 | Bottom 3 Surface 1 Surface 1 Bottom 3 Bottom 3 Surface 1 Bottom 3 Surface 1 Bottom 3 Bottom 3 Surface 1 Bottom 3 Surface 1 Bottom 3 Surface 1 Middle 2 Bottom 3 Surface 1 Surface 1 Bottom 3 Surface 1 Bottom 3 Surface 1 Surface 1 Surface 1 Bottom 3 Bottom 3 Surface 1 Surface 1 Bottom 3
 | 2
1
2
1
2
1
2
1
2
1
2
1
2
1
2
1
2
1
2
1
2
1
1
2
1
1
2
1
1
2
1
1
2
1
1
2
1
2
2
1
1
2
2
1
1
2
2
1
1
2
2
1
1
2
2
1
1
2
2
1
1
2
2
1
1
2
2
1
1
2
2
1
1
2
2
1
1
2
2
1
1
2
2
1
1
2
2
1
1
2
2
1
1
2
2
1
1
2
2
1
1
2
2
1
1
2
2
1
1
2
2
1
1
2
2
1
1
2
2
1
1
2
2
1
1
2
2
1
1
2
2
1
1
2
2
1
1
2
2
1
1
2
2
1
1
2
2
1
1
2
2
1
1
2
2
1
1
2
2
1
1
2
2
1
1
2
2
1
1
2
2
1
1
2
2
1
1
2
2
1
1
2
2
1
1
2
2
1
1
2
2
1
1
2
2
1
1
2
2
1
1
2
2
1
1
2
2
1
1
2
2
1
1
2
2
1
1
2
2
1
2
2
1
2
2
1
2
2
1
2
2
2
1
2
2
2
2
1
2
2
2
2
2
2
2
2
2
2
2
2
2 | IB.21 IB.20 IB.27 IB.24 IB.26 IB.27 IB.29 IB.29 IB.29 IB.27 IB.29 IB.29 IB.27 IB.29 IB.29 IB.24 | 8.08
8.09
8.09
8.09
8.09
8.09
8.09
8.09 |
32.25
32.13
32.23
32.23
32.29
32.07
32.07
32.07
32.20
32.30
32.12
32.21
32.24
32.24
32.24
31.70
31.69
32.85
32.89
32.89
32.97
32.07
32.09
32.09
32.09
32.09
32.09
32.09
32.09
32.09
32.09
32.09
32.09
32.09
32.09
32.09
32.09
32.09
32.09
32.09
32.09
32.09
32.09
32.09
32.09
32.09
32.09
32.09
32.09
32.09
32.09
32.09
32.09
32.09
32.09
32.09
32.09
32.09
32.09
32.09
32.09
32.09
32.09
32.09
32.09
32.09
32.09
32.09
32.09
32.09
32.09
32.09
32.09
32.09
32.09
32.09
32.09
32.09
32.09
32.09
32.09
32.09
32.09
32.09
32.09
32.09
32.09
32.09
32.09
32.09
32.09
32.09
32.09
32.09
32.09
32.09
32.09
32.09
32.09
32.09
32.09
32.09
32.09
32.09
32.09
32.09
32.09
32.09
32.09
32.09
32.09
32.09
32.09
32.09
32.09
32.09
32.09
32.09
32.09
32.09
32.09
32.09
32.09
32.09
32.09
32.09
32.09
32.09
32.09
32.09
32.09
32.09
32.09
32.09
32.09
32.09
32.09
32.09
32.09
32.09
32.09
32.09
32.09
32.09
32.09
32.09
32.09
32.09
32.09
32.09
32.09
32.09
32.09
32.09
32.09
32.09
32.09
32.09
32.09
32.09
32.09
32.09
32.09
32.09
32.09
32.09
32.09
32.09
32.09
32.09
32.09
32.09
32.09
32.09
32.09
32.09
32.09
32.09
32.09
32.09
32.09
32.09
32.09
32.09
32.09
32.09
32.09
32.09
32.09
32.09
32.09
32.09
32.09
32.09
32.09
32.09
32.09
32.09
32.09
32.09
32.09
32.09
32.09
32.09
32.09
32.09
32.09
32.09
32.09
32.09
32.09
32.09
32.09
32.09
32.09
32.09
32.09
32.09
32.09
32.09
32.09
32.09
32.09
32.09
32.00
32.00
32.00
32.00
32.00
32.00
32.00
32.00
32.00
32.00
32.00
32.000
32.0000000000 | 92.20
94.30
93.80
93.00
93.30
91.50
92.10
91.40
90.80
93.80
93.20
93.20
93.20
93.20
93.20
93.20
88.60
87.00
87.00
87.10
87.30
87.00
94.50 | 6.5
6.7
6.6
6.6
6.5
6.5
6.5
6.5
6.7
6.6
6.6
6.6
6.6
6.6
6.1
6.1
6.1
6.0
6.0
6.0 | 3.0
2.2
2.4
2.6
2.5
2.7
2.6
2.9
3.0
2.4
2.5
2.7
2.6
2.7
2.6
2.5
2.7
2.6
2.5
2.4
2.8
2.8
2.9 | 5.1
5.0
4.5
4.1
5.3
4.9
4.8
4.6
5.6
5.6
5.6
5.6
3.8
4.7
5.1
3.9
3.1
3.1
3.3
3.1
3.3
3.6
3.9
3.7 |
| HKLR 147/20
HKLR 1

 | 72011/03
72011/03
72011/03
72011/03
72011/03
72011/03
72011/03
72011/03
72011/03
72011/03
72011/03
72011/03
72011/03
72011/03
72011/03
72011/03
72011/03
72011/03
72011/03
72011/03
72011/03
72011/03
72011/03
72011/03
72011/03
72011/03
72011/03
72011/03
72011/03
72011/03
72011/03
72011/03
72011/03
72011/03
72011/03 |
2025-03-05
2025-03-05
2025-03-05
2025-03-05
2025-03-05
2025-03-05
2025-03-05
2025-03-05
2025-03-05
2025-03-05
2025-03-05
2025-03-05
2025-03-05
2025-03-05
2025-03-05
2025-03-05
2025-03-05
2025-03-05
2025-03-05
2025-03-05
2025-03-05
2025-03-05
2025-03-05
2025-03-05
2025-03-05
2025-03-05
2025-03-05
2025-03-05
2025-03-05
2025-03-05
2025-03-05
2025-03-05
2025-03-05
2025-03-05
2025-03-05
2025-03-05
2025-03-05
2025-03-05
2025-03-05
2025-03-05
2025-03-05
2025-03-05
2025-03-05
2025-03-05
2025-03-05
2025-03-05
2025-03-05
2025-03-05
2025-03-05
2025-03-05
2025-03-05
2025-03-05
2025-03-05
2025-03-05
2025-03-05
2025-03-05
2025-03-05
2025-03-05
2025-03-05
2025-03-05
2025-03-05
2025-03-05
2025-03-05
2025-03-05
2025-03-05
2025-03-05
2025-03-05
2025-03-05
2025-03-05
2025-03-05
2025-03-05
2025-03-05
2025-03-05
2025-03-05
2025-03-05
2025-03-05
2025-03-05
2025-03-05
2025-03-05
2025-03-05
2025-03-05
2025-03-05
2025-03-05
2025-03-05
2025-03-05
2025-03-05
2025-03-05
2025-03-05
2025-03-05
2025-03-05
2025-03-05
2025-03-05
2025-03-05
2025-03-05
2025-03-05
2025-03-05
2025-03-05
2025-03-05
2025-03-05
2025-03-05
2025-03-05
2025-03-05
2025-03-05
2025-03-05
2025-03-05
2025-03-05
2025-03-05
2025-03-05
2025-03-05
2025-03-05
2025-03-05
2025-03-05
2025-03-05
2025-03-05
2025-03-05
2025-03-05
2025-03-05
2025-03-05
2025-03-05
2025-03-05
2025-03-05
2025-03-05
2025-03-05
2025-03-05
2025-03-05
2025-03-05
2025-03-05
2025-03-05
2025-03-05
2025-03-05
2025-03-05
2025-03-05
2025-03-05
2025-03-05
2025-03-05
2025-03-05
2025-03-05
2025-03-05
2025-03-05
2025-03-05
2025-03-05
2025-03-05
2025-03-05
2025-03-05
2025-03-05
2025-03-05
2025-03-05
2025-03-05
2025-03-05
2025-03-05
2025-03-05
2025-03-05
2025-03-05
2025-03-05
2025-03-05
2025-03-05
2025-03-05
2025-03-05
2025-03-05
2025-03-05
2025-03-05
2025-03-05
2025-03-05
2025-03-05
2025-03-05
2025-03-05
2025-03-05
2025-03-05
2025-03-05
2025-03-05
2025-03-05
2025-03-05
2025-03-05
2025-03-05
2025-03-05
2025-03-05
2025-03-05
2025-03-05
2025-03-05
2025-03-05
2025-03-05
2025-03-05
2025-03-05
2025-03-05
2025-03-05
2025-03-05 | Mid-Ebb
Mid-Ebb
Mid-Ebb
Mid-Ebb
Mid-Ebb
Mid-Ebb
Mid-Ebb
Mid-Ebb
Mid-Ebb
Mid-Ebb
Mid-Ebb
Mid-Ebb
Mid-Ebb
Mid-Ebb
Mid-Ebb
Mid-Ebb
Mid-Ebb
Mid-Ebb
Mid-Ebb
Mid-Ebb
Mid-Ebb
Mid-Ebb
Mid-Ebb
Mid-Ebb
Mid-Ebb
Mid-Ebb
Mid-Ebb
Mid-Ebb
Mid-Ebb
Mid-Ebb
Mid-Ebb
Mid-Ebb
Mid-Ebb
Mid-Ebb
Mid-Ebb
Mid-Ebb
Mid-Ebb
Mid-Ebb
Mid-Ebb
Mid-Ebb
Mid-Ebb
Mid-Ebb
Mid-Ebb
Mid-Ebb
Mid-Ebb
Mid-Ebb
Mid-Ebb
Mid-Ebb
Mid-Ebb
Mid-Ebb
Mid-Ebb
Mid-Ebb
Mid-Ebb
Mid-Ebb
Mid-Ebb
Mid-Ebb
Mid-Ebb
Mid-Ebb
Mid-Ebb
Mid-Ebb
Mid-Ebb
Mid-Ebb
Mid-Ebb
Mid-Ebb
Mid-Ebb
Mid-Ebb
Mid-Ebb
Mid-Ebb
Mid-Ebb
Mid-Ebb
Mid-Ebb
Mid-Ebb
Mid-Ebb
Mid-Ebb
Mid-Ebb
Mid-Ebb
Mid-Ebb
Mid-Ebb
Mid-Ebb
Mid-Ebb
Mid-Ebb
Mid-Ebb
Mid-Ebb
Mid-Ebb
Mid-Ebb
Mid-Ebb
Mid-Ebb
Mid-Ebb
Mid-Ebb
Mid-Ebb
Mid-Ebb
Mid-Ebb
Mid-Ebb
Mid-Ebb
Mid-Ebb
Mid-Ebb
Mid-Ebb
Mid-Ebb
Mid-Ebb
Mid-Ebb
Mid-Ebb
Mid-Ebb
Mid-Ebb
Mid-Ebb
Mid-Ebb
Mid-Ebb
Mid-Ebb
Mid-Ebb
Mid-Ebb
Mid-Ebb
Mid-Ebb
Mid-Ebb
Mid-Ebb
Mid-Ebb
Mid-Ebb
Mid-Ebb
Mid-Ebb
Mid-Ebb
Mid-Ebb
Mid-Ebb
Mid-Ebb
Mid-Ebb
Mid-Ebb
Mid-Ebb
Mid-Ebb
Mid-Ebb
Mid-Ebb
Mid-Ebb
Mid-Ebb
Mid-Ebb
Mid-Ebb
Mid-Ebb
Mid-Ebb
Mid-Ebb
Mid-Ebb
Mid-Ebb
Mid-Ebb
Mid-Ebb
Mid-Ebb
Mid-Ebb
Mid-Ebb
Mid-Ebb
Mid-Ebb
Mid-Ebb
Mid-Ebb
Mid-Ebb
Mid-Ebb
Mid-Ebb
Mid-Ebb
Mid-Ebb
Mid-Ebb
Mid-Ebb
Mid-Ebb
Mid-Ebb
Mid-Ebb
Mid-Ebb
Mid-Ebb
Mid-Ebb
Mid-Ebb
Mid-Ebb
Mid-Ebb
Mid-Ebb
Mid-Ebb
Mid-Ebb
Mid-Ebb
Mid-Ebb
Mid-Ebb

 | Fine | 157 157 157 157 158(N) 1510(N) 1510(N) 1510(N) 1510(N) 1510(N) 1510(N) 583(N) 583(N) 584(N2) 584(N2) <tr< td=""><td>$\begin{array}{l} 16:17:53\\ 16:17:44\\ 16:18:00\\ 16:49:44\\ 16:18:00\\ 16:49:45\\ 16:49:45\\ 16:49:53\\ 16:27:07\\ 16:26:46\\ 16:26:56\\ 16:26:56\\ 16:26:56\\ 16:33:10\\ 16:33:10\\ 16:33:414\\ 16:33:50\\ 16:33:50\\ 16:33:50\\ 15:34:54\\ 15:44:54\\ 15:44:54\\ 15:44:54\\ 15:44:54\\ 15:44:54\\ 15:44:54\\ 15:44:54\\ 15:44:54\\ 15:44:54\\ 15:44:54\\ 15:44:54\\ 15:44:54\\ 15:44:22\\ 15:44:24\\ 16:40:23\\ 16:22:24\\ 16:23:20\\ 16:22:24\\ 16:23:20\\ 16:22:24\\ 16:23:20\\ 16:22:24\\ 16:23:20$</td><td>1.0
2.3
2.3
1.0
2.9
2.9
2.9
2.9
1.0
1.0
2.5
2.5
1.0
5.2
5.2
5.2
5.2
9.4
9.4
1.0
1.0
2.3
2.3
1.0
1.0
2.3
2.3
1.0
1.0
2.3
2.3
1.0
1.0
2.3
2.3
1.0
2.1
2.5
2.5
1.0
2.5
2.5
1.0
2.5
2.5
1.0
2.5
2.5
1.0
2.5
2.5
1.0
2.5
2.5
1.0
2.5
2.5
1.0
2.5
2.5
1.0
2.5
2.5
1.0
2.5
2.5
1.0
2.5
2.5
1.0
2.5
2.5
1.0
1.0
2.5
2.5
2.5
1.0
1.0
2.5
2.5
2.5
1.0
1.0
2.5
2.5
2.5
1.0
1.0
2.5
2.5
2.5
1.0
1.0
2.5
2.5
2.5
1.0
1.0
2.5
2.5
2.5
1.0
1.0
2.5
2.5
2.5
1.0
1.0
2.5
2.5
2.5
1.0
1.0
2.5
2.5
2.5
1.0
1.0
2.5
2.5
2.5
1.0
1.0
2.5
2.5
2.5
1.0
2.5
2.5
2.5
2.5
1.0
1.0
2.5
2.5
2.5
2.5
1.0
2.5
2.5
2.5
2.5
2.5
2.5
2.5
2.5
2.5
2.5</td><td>Surface 1 Bottom 3 Bottom 3 Surface 1 Surface 1 Bottom 3 Bottom 3 Surface 1 Bottom 3 Surface 1 Bottom 3 Surface 1 Middle 2 Middle 2 Bottom 3 Surface 1 Bottom 3 Surface 1 Surface 1 Surface 1 Surface 1 Surface 1<td>2
1
2
1
2
1
2
1
2
1
2
1
2
1
2
1
2
1
2
1
2
1
1
2
1
1
2
1
1
2
1
1
2
1
1
2
1
1
2
1
2
1
2
2
1
1
2
2
1
1
2
2
1
1
2
2
1
1
2
2
1
1
2
2
1
1
2
2
1
1
2
2
1
1
2
2
1
1
2
2
1
1
2
2
1
1
2
2
1
1
2
2
1
1
2
2
1
1
2
2
1
1
2
2
1
1
2
2
1
1
2
2
1
1
2
2
1
1
2
2
1
1
2
2
1
1
2
2
1
1
2
2
1
1
2
2
1
1
2
2
1
1
2
2
1
1
2
2
1
1
2
2
1
1
2
2
1
1
2
2
1
1
2
2
1
1
2
2
1
1
2
2
1
1
2
2
1
1
2
2
1
1
2
2
1
1
2
2
1
1
2
2
1
1
2
2
1
2
2
1
2
2
1
2
2
1
2
2
1
2
2
2
1
2
2
2
1
2
2
2
1
2
2
2
2
1
2
2
2
1
2
2
2
2
1
2
2
2
2
2
2
2
2
2
2
2
2
2</td><td>18.27 18.24 18.26 18.27 18.27 18.23 18.26 18.27 18.27 18.27 18.27 18.27 18.27 18.27 18.29 18.29 18.29 18.27 18.29 18.29 18.27 18.29 18.27 18.29 18.27 18.29 18.27
18.24</td><td>8.09
8.09
8.09
8.09
8.09
8.00
8.09
8.08
8.08</td><td>32.13
32.25
32.21
32.09
32.07
32.20
32.30
32.12
32.12
32.12
32.24
32.24
32.24
31.69
32.85
32.85
32.85
32.94
32.97
32.07
32.08</td><td>93.80
93.00
93.00
92.10
91.50
92.10
91.40
93.20
93.20
93.20
93.20
93.20
93.20
93.20
93.20
93.20
93.20
93.20
93.20
93.20
93.20
93.20
93.20
93.20
93.20
93.20
93.20
93.20
93.20
93.20
93.20
93.20
93.20
93.20
93.20
93.20
93.20
93.20
93.20
93.20
93.20
93.20
93.20
93.20
93.20
93.20
93.20
93.20
93.20
93.20
93.20
93.20
93.20
93.20
93.20
93.20
93.20
93.20
93.20
93.20
93.20
93.20
93.20
93.20
93.20
93.20
93.20
93.20
93.20
93.20
93.20
93.20
93.20
93.20
93.20
93.20
93.20
93.20
93.20
93.20
93.20
93.20
93.20
93.20
93.20
93.20
93.20
93.20
93.20
93.20
93.20
93.20
93.20
93.20
93.20
93.20
93.20
93.20
93.20
93.20
93.20
93.20
93.20
93.20
93.20
93.20
93.20
93.20
93.20
93.20
93.20
93.20
93.20
93.20
93.20
93.20
93.20
93.20
93.20
93.20
93.20
93.20
93.20
93.20
93.20
93.20
93.20
93.20
93.20
93.20
93.20
93.20
93.20
93.20
93.20
93.20
93.20
93.20
93.20
93.20
93.20
93.20
93.20
93.20
93.20
93.20
93.20
93.20
93.20
93.20
93.20
93.20
93.20
93.20
93.20
93.20
93.20
93.20
93.20
93.20
93.20
93.20
93.20
93.20
93.20
93.20
93.20
93.20
93.20
93.20
93.20
93.20
93.20
93.20
93.20
93.20
93.20
93.20
93.20
93.20
93.20
93.20
93.20
93.20
93.20
93.20
93.20
93.20
93.20
93.20
93.20
93.20
93.20
93.20
93.20
93.20
93.20
93.20
93.20
93.20
93.20
93.20
93.20
93.20
93.20
93.20
93.20
93.20
93.20
93.20
93.20
93.20
93.20
93.20
93.20
93.20
93.20
93.20
93.20
93.20
93.20
93.20
93.20
93.20
93.20
93.20
93.20
93.20
93.20
93.20
93.20
93.20
93.20
93.20
93.20
93.20
93.20
93.20
93.20
93.20
93.20
93.20
93.20
93.20
93.20
93.20
93.20
93.20
93.20
93.20
93.20
93.20
93.20
93.20
93.20
93.20
93.20
93.20
93.20
93.20
93.20
93.20
93.20
93.20
93.20
93.20
93.20
93.20
93.20
93.20
93.20
93.20
93.20
93.20
93.20
93.20
93.20
93.20
93.20
93.20
93.20
93.20
93.20
93.20
93.20
93.20
93.20
93.20
93.20
93.20
93.20
93.20
93.20
93.20
93.20
93.20
93.20
93.20
93.20
93.20
93.20
93.20
93.20
93.20
93.20
93.20
93.20
93.20
93.20
93.20
93.20
93.20
93.20
93.20
93.20
93.20
93.20
93.20
93.20
93.20
93.20
93.20
93.20
93.20
93.20
93.20
93.20
93.20
93.20
93.20
93.20
93.20
93.20
93.20
93.20
93.20
93.20
93.20
93.20
93.20
93.20</td><td>6.7
6.6
6.6
6.5
6.5
6.5
6.5
6.7
6.6
6.6
6.6
6.1
6.1
6.1
6.0
6.0
6.0
6.0</td><td>2.4
2.6
2.5
2.7
2.6
2.9
3.0
2.4
2.5
2.7
2.6
2.5
2.4
2.8
2.8
2.9</td><td>4.5
4.1
5.3
4.9
4.8
4.6
5.6
3.8
4.7
5.1
3.9
3.1
3.4
3.3
3.6
3.9
3.7</td></td></tr<> | $\begin{array}{l} 16:17:53\\ 16:17:44\\ 16:18:00\\ 16:49:44\\ 16:18:00\\ 16:49:45\\ 16:49:45\\ 16:49:53\\ 16:27:07\\ 16:26:46\\ 16:26:56\\ 16:26:56\\ 16:26:56\\ 16:33:10\\ 16:33:10\\ 16:33:414\\ 16:33:50\\ 16:33:50\\ 16:33:50\\ 15:34:54\\ 15:44:54\\ 15:44:54\\ 15:44:54\\ 15:44:54\\ 15:44:54\\ 15:44:54\\ 15:44:54\\ 15:44:54\\ 15:44:54\\ 15:44:54\\ 15:44:54\\ 15:44:54\\ 15:44:22\\ 15:44:24\\ 16:40:23\\ 16:22:24\\ 16:23:20\\ 16:22:24\\ 16:23:20\\ 16:22:24\\ 16:23:20\\ 16:22:24\\ 16:23:20$ | 1.0
2.3
2.3
1.0
2.9
2.9
2.9
2.9
1.0
1.0
2.5
2.5
1.0
5.2
5.2
5.2
5.2
9.4
9.4
1.0
1.0
2.3
2.3
1.0
1.0
2.3
2.3
1.0
1.0
2.3
2.3
1.0
1.0
2.3
2.3
1.0
2.1
2.5
2.5
1.0
2.5
2.5
1.0
2.5
2.5
1.0
2.5
2.5
1.0
2.5
2.5
1.0
2.5
2.5
1.0
2.5
2.5
1.0
2.5
2.5
1.0
2.5
2.5
1.0
2.5
2.5
1.0
2.5
2.5
1.0
2.5
2.5
1.0
1.0
2.5
2.5
2.5
1.0
1.0
2.5
2.5
2.5
1.0
1.0
2.5
2.5
2.5
1.0
1.0
2.5
2.5
2.5
1.0
1.0
2.5
2.5
2.5
1.0
1.0
2.5
2.5
2.5
1.0
1.0
2.5
2.5
2.5
1.0
1.0
2.5
2.5
2.5
1.0
1.0
2.5
2.5
2.5
1.0
1.0
2.5
2.5
2.5
1.0
1.0
2.5
2.5
2.5
1.0
2.5
2.5
2.5
2.5
1.0
1.0
2.5
2.5
2.5
2.5
1.0
2.5
2.5
2.5
2.5
2.5
2.5
2.5
2.5
2.5
2.5 | Surface 1 Bottom 3 Bottom 3 Surface 1 Surface 1 Bottom 3 Bottom 3 Surface 1 Bottom 3 Surface 1 Bottom 3 Surface 1 Middle 2 Middle 2 Bottom 3 Surface 1 Bottom 3 Surface 1 Surface 1 Surface
 1 Surface 1 Surface 1 <td>2
1
2
1
2
1
2
1
2
1
2
1
2
1
2
1
2
1
2
1
2
1
1
2
1
1
2
1
1
2
1
1
2
1
1
2
1
1
2
1
2
1
2
2
1
1
2
2
1
1
2
2
1
1
2
2
1
1
2
2
1
1
2
2
1
1
2
2
1
1
2
2
1
1
2
2
1
1
2
2
1
1
2
2
1
1
2
2
1
1
2
2
1
1
2
2
1
1
2
2
1
1
2
2
1
1
2
2
1
1
2
2
1
1
2
2
1
1
2
2
1
1
2
2
1
1
2
2
1
1
2
2
1
1
2
2
1
1
2
2
1
1
2
2
1
1
2
2
1
1
2
2
1
1
2
2
1
1
2
2
1
1
2
2
1
1
2
2
1
1
2
2
1
1
2
2
1
1
2
2
1
1
2
2
1
1
2
2
1
1
2
2
1
1
2
2
1
2
2
1
2
2
1
2
2
1
2
2
1
2
2
2
1
2
2
2
1
2
2
2
1
2
2
2
2
1
2
2
2
1
2
2
2
2
1
2
2
2
2
2
2
2
2
2
2
2
2
2</td> <td>18.27 18.24 18.26 18.27 18.27 18.23 18.26 18.27 18.27 18.27 18.27 18.27 18.27 18.27 18.29 18.29 18.29 18.27 18.29 18.29 18.27 18.29 18.27 18.29 18.27 18.29 18.27 18.24</td> <td>8.09
8.09
8.09
8.09
8.09
8.00
8.09
8.08
8.08</td> <td>32.13
32.25
32.21
32.09
32.07
32.20
32.30
32.12
32.12
32.12
32.24
32.24
32.24
31.69
32.85
32.85
32.85
32.94
32.97
32.07
32.08</td> <td>93.80
93.00
93.00
92.10
91.50
92.10
91.40
93.20
93.20
93.20
93.20
93.20
93.20
93.20
93.20
93.20
93.20
93.20
93.20
93.20
93.20
93.20
93.20
93.20
93.20
93.20
93.20
93.20
93.20
93.20
93.20
93.20
93.20
93.20
93.20
93.20
93.20
93.20
93.20
93.20
93.20
93.20
93.20
93.20
93.20
93.20
93.20
93.20
93.20
93.20
93.20
93.20
93.20
93.20
93.20
93.20
93.20
93.20
93.20
93.20
93.20
93.20
93.20
93.20
93.20
93.20
93.20
93.20
93.20
93.20
93.20
93.20
93.20
93.20
93.20
93.20
93.20
93.20
93.20
93.20
93.20
93.20
93.20
93.20
93.20
93.20
93.20
93.20
93.20
93.20
93.20
93.20
93.20
93.20
93.20
93.20
93.20
93.20
93.20
93.20
93.20
93.20
93.20
93.20
93.20
93.20
93.20
93.20
93.20
93.20
93.20
93.20
93.20
93.20
93.20
93.20
93.20
93.20
93.20
93.20
93.20
93.20
93.20
93.20
93.20
93.20
93.20
93.20
93.20
93.20
93.20
93.20
93.20
93.20
93.20
93.20
93.20
93.20
93.20
93.20
93.20
93.20
93.20
93.20
93.20
93.20
93.20
93.20
93.20
93.20
93.20
93.20
93.20
93.20
93.20
93.20
93.20
93.20
93.20
93.20
93.20
93.20
93.20
93.20
93.20
93.20
93.20
93.20
93.20
93.20
93.20
93.20
93.20
93.20
93.20
93.20
93.20
93.20
93.20
93.20
93.20
93.20
93.20
93.20
93.20
93.20
93.20
93.20
93.20
93.20
93.20
93.20
93.20
93.20
93.20
93.20
93.20
93.20
93.20
93.20
93.20
93.20
93.20
93.20
93.20
93.20
93.20
93.20
93.20
93.20
93.20
93.20
93.20
93.20
93.20
93.20
93.20
93.20
93.20
93.20
93.20
93.20
93.20
93.20
93.20
93.20
93.20
93.20
93.20
93.20
93.20
93.20
93.20
93.20
93.20
93.20
93.20
93.20
93.20
93.20
93.20
93.20
93.20
93.20
93.20
93.20
93.20
93.20
93.20
93.20
93.20
93.20
93.20
93.20
93.20
93.20
93.20
93.20
93.20
93.20
93.20
93.20
93.20
93.20
93.20
93.20
93.20
93.20
93.20
93.20
93.20
93.20
93.20
93.20
93.20
93.20
93.20
93.20
93.20
93.20
93.20
93.20
93.20
93.20
93.20
93.20
93.20
93.20
93.20
93.20
93.20
93.20
93.20
93.20
93.20
93.20
93.20
93.20
93.20
93.20
93.20
93.20
93.20
93.20
93.20
93.20
93.20
93.20
93.20
93.20
93.20
93.20
93.20
93.20
93.20
93.20
93.20
93.20
93.20
93.20
93.20
93.20
93.20
93.20
93.20
93.20
93.20
93.20
93.20
93.20
93.20
93.20
93.20
93.20
93.20
93.20
93.20
93.20
93.20
93.20
93.20</td> <td>6.7
6.6
6.6
6.5
6.5
6.5
6.5
6.7
6.6
6.6
6.6
6.1
6.1
6.1
6.0
6.0
6.0
6.0</td> <td>2.4
2.6
2.5
2.7
2.6
2.9
3.0
2.4
2.5
2.7
2.6
2.5
2.4
2.8
2.8
2.9</td> <td>4.5
4.1
5.3
4.9
4.8
4.6
5.6
3.8
4.7
5.1
3.9
3.1
3.4
3.3
3.6
3.9
3.7</td> | 2
1
2
1
2
1
2
1
2
1
2
1
2
1
2
1
2
1
2
1
2
1
1
2
1
1
2
1
1
2
1
1
2
1
1
2
1
1
2
1
2
1
2
2
1
1
2
2
1
1
2
2
1
1
2
2
1
1
2
2
1
1
2
2
1
1
2
2
1
1
2
2
1
1
2
2
1
1
2
2
1
1
2
2
1
1
2
2
1
1
2
2
1
1
2
2
1
1
2
2
1
1
2
2
1
1
2
2
1
1
2
2
1
1
2
2
1
1
2
2
1
1
2
2
1
1
2
2
1
1
2
2
1
1
2
2
1
1
2
2
1
1
2
2
1
1
2
2
1
1
2
2
1
1
2
2
1
1
2
2
1
1
2
2
1
1
2
2
1
1
2
2
1
1
2
2
1
1
2
2
1
1
2
2
1
1
2
2
1
1
2
2
1
1
2
2
1
2
2
1
2
2
1
2
2
1
2
2
1
2
2
2
1
2
2
2
1
2
2
2
1
2
2
2
2
1
2
2
2
1
2
2
2
2
1
2
2
2
2
2
2
2
2
2
2
2
2
2 | 18.27 18.24 18.26 18.27 18.27 18.23 18.26 18.27 18.27 18.27 18.27 18.27 18.27 18.27 18.29 18.29 18.29 18.27 18.29 18.29 18.27 18.29 18.27 18.29 18.27 18.29 18.27 18.24
 | 8.09
8.09
8.09
8.09
8.09
8.00
8.09
8.08
8.08 | 32.13
32.25
32.21
32.09
32.07
32.20
32.30
32.12
32.12
32.12
32.24
32.24
32.24
31.69
32.85
32.85
32.85
32.94
32.97
32.07
32.08 | 93.80
93.00
93.00
92.10
91.50
92.10
91.40
93.20
93.20
93.20
93.20
93.20
93.20
93.20
93.20
93.20
93.20
93.20
93.20
93.20
93.20
93.20
93.20
93.20
93.20
93.20
93.20
93.20
93.20
93.20
93.20
93.20
93.20
93.20
93.20
93.20
93.20
93.20
93.20
93.20
93.20
93.20
93.20
93.20
93.20
93.20
93.20
93.20
93.20
93.20
93.20
93.20
93.20
93.20
93.20
93.20
93.20
93.20
93.20
93.20
93.20
93.20
93.20
93.20
93.20
93.20
93.20
93.20
93.20
93.20
93.20
93.20
93.20
93.20
93.20
93.20
93.20
93.20
93.20
93.20
93.20
93.20
93.20
93.20
93.20
93.20
93.20
93.20
93.20
93.20
93.20
93.20
93.20
93.20
93.20
93.20
93.20
93.20
93.20
93.20
93.20
93.20
93.20
93.20
93.20
93.20
93.20
93.20
93.20
93.20
93.20
93.20
93.20
93.20
93.20
93.20
93.20
93.20
93.20
93.20
93.20
93.20
93.20
93.20
93.20
93.20
93.20
93.20
93.20
93.20
93.20
93.20
93.20
93.20
93.20
93.20
93.20
93.20
93.20
93.20
93.20
93.20
93.20
93.20
93.20
93.20
93.20
93.20
93.20
93.20
93.20
93.20
93.20
93.20
93.20
93.20
93.20
93.20
93.20
93.20
93.20
93.20
93.20
93.20
93.20
93.20
93.20
93.20
93.20
93.20
93.20
93.20
93.20
93.20
93.20
93.20
93.20
93.20
93.20
93.20
93.20
93.20
93.20
93.20
93.20
93.20
93.20
93.20
93.20
93.20
93.20
93.20
93.20
93.20
93.20
93.20
93.20
93.20
93.20
93.20
93.20
93.20
93.20
93.20
93.20
93.20
93.20
93.20
93.20
93.20
93.20
93.20
93.20
93.20
93.20
93.20
93.20
93.20
93.20
93.20
93.20
93.20
93.20
93.20
93.20
93.20
93.20
93.20
93.20
93.20
93.20
93.20
93.20
93.20
93.20
93.20
93.20
93.20
93.20
93.20
93.20
93.20
93.20
93.20
93.20
93.20
93.20
93.20
93.20
93.20
93.20
93.20
93.20
93.20
93.20
93.20
93.20
93.20
93.20
93.20
93.20
93.20
93.20
93.20
93.20
93.20
93.20
93.20
93.20
93.20
93.20
93.20
93.20
93.20
93.20
93.20
93.20
93.20
93.20
93.20
93.20
93.20
93.20
93.20
93.20
93.20
93.20
93.20
93.20
93.20
93.20
93.20
93.20
93.20
93.20
93.20
93.20
93.20
93.20
93.20
93.20
93.20
93.20
93.20
93.20
93.20
93.20
93.20
93.20
93.20
93.20
93.20
93.20
93.20
93.20
93.20
93.20
93.20
93.20
93.20
93.20
93.20
93.20
93.20
93.20
93.20
93.20
93.20
93.20
93.20
93.20
93.20
93.20
93.20
93.20
93.20
93.20
93.20
93.20
93.20
93.20 | 6.7
6.6
6.6
6.5
6.5
6.5
6.5
6.7
6.6
6.6
6.6
6.1
6.1
6.1
6.0
6.0
6.0
6.0 | 2.4
2.6
2.5
2.7
2.6
2.9
3.0
2.4
2.5
2.7
2.6
2.5
2.4
2.8
2.8
2.9 | 4.5
4.1
5.3
4.9
4.8
4.6
5.6
3.8
4.7
5.1
3.9
3.1
3.4
3.3
3.6
3.9
3.7
 |
| HKLR 147/22
HKLR 1

 | /2011/03
/2011/03
/2011/03
/2011/03
/2011/03
/2011/03
/2011/03
/2011/03
/2011/03
/2011/03
/2011/03
/2011/03
/2011/03
/2011/03
/2011/03
/2011/03
/2011/03
/2011/03
/2011/03
/2011/03
/2011/03
/2011/03
/2011/03
/2011/03
/2011/03
/2011/03
/2011/03
/2011/03
/2011/03
/2011/03
/2011/03
/2011/03
/2011/03 |
2025-03-05
2025-03-05
2025-03-05
2025-03-05
2025-03-05
2025-03-05
2025-03-05
2025-03-05
2025-03-05
2025-03-05
2025-03-05
2025-03-05
2025-03-05
2025-03-05
2025-03-05
2025-03-05
2025-03-05
2025-03-05
2025-03-05
2025-03-05
2025-03-05
2025-03-05
2025-03-05
2025-03-05
2025-03-05
2025-03-05
2025-03-05
2025-03-05
2025-03-05
2025-03-05
2025-03-05
2025-03-05
2025-03-05
2025-03-05
2025-03-05
2025-03-05
2025-03-05
2025-03-05
2025-03-05
2025-03-05
2025-03-05
2025-03-05
2025-03-05
2025-03-05
2025-03-05
2025-03-05
2025-03-05
2025-03-05
2025-03-05
2025-03-05
2025-03-05
2025-03-05
2025-03-05
2025-03-05
2025-03-05
2025-03-05
2025-03-05
2025-03-05
2025-03-05
2025-03-05
2025-03-05
2025-03-05
2025-03-05
2025-03-05
2025-03-05
2025-03-05
2025-03-05
2025-03-05
2025-03-05
2025-03-05
2025-03-05
2025-03-05
2025-03-05
2025-03-05
2025-03-05
2025-03-05
2025-03-05
2025-03-05
2025-03-05
2025-03-05
2025-03-05
2025-03-05
2025-03-05
2025-03-05
2025-03-05
2025-03-05
2025-03-05
2025-03-05
2025-03-05
2025-03-05
2025-03-05
2025-03-05
2025-03-05
2025-03-05
2025-03-05
2025-03-05
2025-03-05
2025-03-05
2025-03-05
2025-03-05
2025-03-05
2025-03-05
2025-03-05
2025-03-05
2025-03-05
2025-03-05
2025-03-05
2025-03-05
2025-03-05
2025-03-05
2025-03-05
2025-03-05
2025-03-05
2025-03-05
2025-03-05
2025-03-05
2025-03-05
2025-03-05
2025-03-05
2025-03-05
2025-03-05
2025-03-05
2025-03-05
2025-03-05
2025-03-05
2025-03-05
2025-03-05
2025-03-05
2025-03-05
2025-03-05
2025-03-05
2025-03-05
2025-03-05
2025-03-05
2025-03-05
2025-03-05
2025-03-05
2025-03-05
2025-03-05
2025-03-05
2025-03-05
2025-03-05
2025-03-05
2025-03-05
2025-03-05
2025-03-05
2025-03-05
2025-03-05
2025-03-05
2025-03-05
2025-03-05
2025-03-05
2025-03-05
2025-03-05
2025-03-05
2025-03-05
2025-03-05
2025-03-05
2025-03-05
2025-03-05
2025-03-05
2025-03-05
2025-03-05
2025-03-05
2025-03-05
2025-03-05
2025-03-05
2025-03-05
2025-03-05
2025-03-05
2025-03-05
2025-03-05
2025-03-05
2025-03-05
2025-03-05
2025-03-05
2025-03-05
2025-03-05
2025-03-05
2025-03-05
2025-03-05
2025-03-05
2025-03-05
2025-03-05
2025-03-05
2025-03-05 | Mid-Ebb
Mid-Ebb
Mid-Ebb
Mid-Ebb
Mid-Ebb
Mid-Ebb
Mid-Ebb
Mid-Ebb
Mid-Ebb
Mid-Ebb
Mid-Ebb
Mid-Ebb
Mid-Ebb
Mid-Ebb
Mid-Ebb
Mid-Ebb
Mid-Ebb
Mid-Ebb
Mid-Ebb
Mid-Ebb
Mid-Ebb
Mid-Ebb
Mid-Ebb
Mid-Ebb
Mid-Ebb
Mid-Ebb
Mid-Ebb
Mid-Ebb
Mid-Ebb
Mid-Ebb
Mid-Ebb
Mid-Ebb
Mid-Ebb
Mid-Ebb
Mid-Ebb
Mid-Ebb
Mid-Ebb
Mid-Ebb
Mid-Ebb
Mid-Ebb
Mid-Ebb

 | Fine | 157 158(N) 151(N) 151(N) 1510(N) 1510(N) 1510(N) 1510(N) 1530(N) 583(N) 583(N) 583(N) 584(N3) 584(N3) <td>$\begin{array}{c} 16.18.00\\ 16.49.14\\ 16.50.03\\ 16.49.13\\ 16.49.13\\ 16.26.16\\ 16.26.46\\ 16.26.56\\ 16.26.33\\ 16.33.10\\ 16.33.16\\ 16.33.10\\ 16.33.16\\ 16.33.30\\ 16.33.414\\ 16.33.16\\ 16.33.50\\ 15.34.52\\ 15.44.54\\ 15.44.54\\ 15.44.54\\ 15.44.54\\ 15.44.54\\ 15.44.22\\ 15.44.54\\ 15.44.23\\ 16.40.36\\ 16.40.36\\ 16.40.38\\ 16.23.32\\ 16.22.24\\ 16.22.24\\ 16.23.20\\ 16.22.24\\ 16.23.20\\ 16.22.24\\ 16.23.20\\ 16.22.24\\ 16.23.20\\ 16.22.24\\ 16.23.20\\ 16.22.24\\ 16.23.20\\ 16.22.24\\ 16.23.20\\ 16.22.24\\ 16.23.20\\ 16.22.24\\ 16.23.20\\ 16.20\\ 16.20\\ 16.20\\ 16.20\\ 16.20\\ 16.20\\ 16.20\\$</td> <td>2.3
1.0
1.0
2.9
1.0
1.0
2.5
2.5
2.5
1.0
1.0
5.2
9.4
9.4
9.4
1.0
1.0
2.3
2.3
1.0
1.0
2.3
2.3
1.0
1.0
2.8
2.8
1.0</td> <td>Bottom 3 Surface 1 Surface 1 Bottom 3 Surface 1 Surface 1 Bottom 3 Surface 1 Bottom 3 Bottom 3 Surface 1 Middle 2 Bottom 3 Surface 1 Surface 1 Surface 1 Bottom 3 Surface 1 Surface 1 Surface 1 Surface 1 Surface 1 Bottom 3 Surface 1 Surface 1 Surface
1<td>2
1
2
1
1
2
2
1
1
2
2
1
2
2
1
2
2
1
2
2
1
2
2
1
2
2
1
2
2
1
2
2
1
2
2
1
2
2
1
2
2
1
2
2
1
2
2
1
2
2
2
1
2
2
2
1
2
2
2
1
2
2
2
1
2
2
2
1
2
2
2
1
2
2
2
1
1
2
2
2
1
2
2
1
2
2
1
2
2
1
2
2
1
2
2
1
2
2
1
2
2
1
2
2
1
2
2
1
2
2
1
2
2
1
2
2
1
2
2
1
2
2
1
2
2
1
2
2
1
2
2
1
2
2
1
2
2
1
2
2
1
2
2
1
2
2
1
2
2
1
2
2
1
2
2
1
2
2
1
2
2
1
2
2
1
2
2
1
2
2
1
2
2
1
2
2
2
1
2
2
1
2
2
1
2
2
2
1
2
2
1
2
2
2
1
2
2
2
2
1
2
2
1
2
2
2
2
2
1
2
2
2
1
2
2
1
2
2
2
2
1
2
2
2
1
2
2
1
2
2
1
2
2
1
2
2
2
1
2
2
1
2
2
1
2
2
1
2
2
1
2
2
1
2
2
2
2
2
2
1
2
2
2
2
1
2
2
2
1
2
2
1
2
2
2
2
2
1
2
2
2
2
2
2
2
2
2
2
2
2
2
2
2
2
2
2
2
2</td><td>18.26
18.27
18.27
18.27
18.23
18.16
18.30
18.29
18.27
18.24
18.29
18.12
17.91
17.93
17.93
18.29
18.29
18.27
18.24</td><td>8.09
8.09
8.10
8.09
8.08
8.09
8.08
8.09
8.08
8.07
8.07
8.07
8.07
8.07
8.07
8.07</td><td>32.21
32.09
32.07
32.20
32.30
32.12
32.12
32.12
32.24
32.24
31.70
31.69
32.85
32.89
32.94
32.94
32.97
32.07
32.08</td><td>93.30
91.50
92.10
91.40
93.80
93.20
93.20
93.20
93.20
93.20
93.20
93.20
93.20
93.20
93.20
93.20
93.20
93.20
93.20
93.20
93.20
93.20
93.20
93.20
93.20
93.20
93.20
93.20
93.20
93.20
93.20
93.20
93.20
93.20
93.20
93.20
93.20
93.20
93.20
93.20
93.20
93.20
93.20
93.20
93.20
93.20
93.20
93.20
93.20
93.20
93.20
93.20
93.20
93.20
93.20
93.20
93.20
93.20
93.20
93.20
93.20
93.20
93.20
93.20
93.20
93.20
93.20
93.20
93.20
93.20
93.20
93.20
93.20
93.20
93.20
93.20
93.20
93.20
93.20
93.20
93.20
93.20
93.20
93.20
93.20
93.20
93.20
93.20
93.20
93.20
93.20
93.20
93.20
93.20
93.20
93.20
93.20
93.20
93.20
93.20
93.20
93.20
93.20
93.20
93.20
93.20
93.20
93.20
93.20
93.20
93.20
93.20
93.20
93.20
93.20
93.20
93.20
93.20
93.20
93.20
93.20
93.20
93.20
93.20
93.20
93.20
93.20
93.20
93.20
93.20
93.20
93.20
93.20
93.20
93.20
93.20
93.20
93.20
93.20
93.20
93.20
93.20
93.20
93.20
93.20
93.20
93.20
93.20
93.20
93.20
93.20
93.20
93.20
93.20
93.20
93.20
93.20
93.20
93.20
93.20
93.20
93.20
93.20
93.20
93.20
93.20
93.20
93.20
93.20
93.20
93.20
93.20
93.20
93.20
93.20
93.20
93.20
93.20
93.20
93.20
93.20
93.20
93.20
93.20
93.20
93.20
93.20
93.20
93.20
93.20
93.20
93.20
93.20
93.20
93.20
93.20
93.20
93.20
93.20
93.20
93.20
93.20
93.20
93.20
93.20
93.20
93.20
93.20
93.20
93.20
93.20
93.20
93.20
93.20
93.20
93.20
93.20
93.20
93.20
93.20
93.20
93.20
93.20
93.20
93.20
93.20
93.20
93.20
93.20
93.20
93.20
93.20
93.20
93.20
93.20
93.20
93.20
93.20
93.20
93.20
93.20
93.20
93.20
93.20
93.20
93.20
93.20
93.20
93.20
93.20
93.20
93.20
93.20
93.20
93.20
93.20
93.20
93.20
93.20
93.20
93.20
93.20
93.20
93.20
93.20
93.20
93.20
93.20
93.20
93.20
93.20
93.20
93.20
93.20
93.20
93.20
93.20
93.20
93.20
93.20
93.20
93.20
93.20
93.20
93.20
93.20
93.20
93.20
93.20
93.20
93.20
93.20
93.20
93.20
93.20
93.20
93.20
93.20
93.20
93.20
93.20
93.20
93.20
93.20
93.20
93.20
93.20
93.20
93.20
93.20
93.20
93.20
93.20
93.20
93.20
93.20
93.20
93.20
93.20
93.20
93.20
93.20
93.20
93.20
93.20
93.20
93.20
93.20
93.20
93.20
93.20
93.20
93.20
93.20
93.20
93.20
93.20
93.20
93.20
93.20
93.20</td><td>6.6
6.5
6.5
6.5
6.7
6.6
6.6
6.6
6.1
6.1
6.1
6.1
6.0
6.0
6.0
6.0
6.0</td><td>2.5
2.7
2.6
2.9
3.0
2.4
2.5
2.7
2.6
2.5
2.4
2.5
2.4
2.8
2.8
2.9</td><td>5.3
4.9
4.6
5.6
3.8
4.7
5.1
3.9
3.1
3.4
3.3
3.3
3.6
3.9
3.7</td></td> | $\begin{array}{c} 16.18.00\\ 16.49.14\\ 16.50.03\\ 16.49.13\\ 16.49.13\\ 16.26.16\\ 16.26.46\\ 16.26.56\\ 16.26.33\\ 16.33.10\\ 16.33.16\\ 16.33.10\\ 16.33.16\\ 16.33.30\\ 16.33.414\\ 16.33.16\\ 16.33.50\\ 15.34.52\\ 15.44.54\\ 15.44.54\\ 15.44.54\\ 15.44.54\\ 15.44.54\\ 15.44.22\\ 15.44.54\\ 15.44.23\\ 16.40.36\\ 16.40.36\\ 16.40.38\\ 16.23.32\\ 16.22.24\\ 16.22.24\\ 16.23.20\\ 16.22.24\\ 16.23.20\\ 16.22.24\\ 16.23.20\\ 16.22.24\\ 16.23.20\\ 16.22.24\\ 16.23.20\\ 16.22.24\\ 16.23.20\\ 16.22.24\\ 16.23.20\\ 16.22.24\\ 16.23.20\\ 16.22.24\\ 16.23.20\\ 16.20\\ 16.20\\ 16.20\\ 16.20\\ 16.20\\ 16.20\\ 16.20\\$ |
2.3
1.0
1.0
2.9
1.0
1.0
2.5
2.5
2.5
1.0
1.0
5.2
9.4
9.4
9.4
1.0
1.0
2.3
2.3
1.0
1.0
2.3
2.3
1.0
1.0
2.8
2.8
1.0 | Bottom 3 Surface 1 Surface 1 Bottom 3 Surface 1 Surface 1 Bottom 3 Surface 1 Bottom 3 Bottom 3 Surface 1 Middle 2 Bottom 3 Surface 1 Surface 1 Surface 1 Bottom 3 Surface 1 Surface 1 Surface 1 Surface 1 Surface 1 Bottom 3 Surface 1 Surface 1 Surface 1 <td>2
1
2
1
1
2
2
1
1
2
2
1
2
2
1
2
2
1
2
2
1
2
2
1
2
2
1
2
2
1
2
2
1
2
2
1
2
2
1
2
2
1
2
2
1
2
2
1
2
2
2
1
2
2
2
1
2
2
2
1
2
2
2
1
2
2
2
1
2
2
2
1
2
2
2
1
1
2
2
2
1
2
2
1
2
2
1
2
2
1
2
2
1
2
2
1
2
2
1
2
2
1
2
2
1
2
2
1
2
2
1
2
2
1
2
2
1
2
2
1
2
2
1
2
2
1
2
2
1
2
2
1
2
2
1
2
2
1
2
2
1
2
2
1
2
2
1
2
2
1
2
2
1
2
2
1
2
2
1
2
2
1
2
2
1
2
2
1
2
2
1
2
2
1
2
2
2
1
2
2
1
2
2
1
2
2
2
1
2
2
1
2
2
2
1
2
2
2
2
1
2
2
1
2
2
2
2
2
1
2
2
2
1
2
2
1
2
2
2
2
1
2
2
2
1
2
2
1
2
2
1
2
2
1
2
2
2
1
2
2
1
2
2
1
2
2
1
2
2
1
2
2
1
2
2
2
2
2
2
1
2
2
2
2
1
2
2
2
1
2
2
1
2
2
2
2
2
1
2
2
2
2
2
2
2
2
2
2
2
2
2
2
2
2
2
2
2
2</td> <td>18.26
18.27
18.27
18.27
18.23
18.16
18.30
18.29
18.27
18.24
18.29
18.12
17.91
17.93
17.93
18.29
18.29
18.27
18.24</td> <td>8.09
8.09
8.10
8.09
8.08
8.09
8.08
8.09
8.08
8.07
8.07
8.07
8.07
8.07
8.07
8.07</td> <td>32.21
32.09
32.07
32.20
32.30
32.12
32.12
32.12
32.24
32.24
31.70
31.69
32.85
32.89
32.94
32.94
32.97
32.07
32.08</td> <td>93.30
91.50
92.10
91.40
93.80
93.20
93.20
93.20
93.20
93.20
93.20
93.20
93.20
93.20
93.20
93.20
93.20
93.20
93.20
93.20
93.20
93.20
93.20
93.20
93.20
93.20
93.20
93.20
93.20
93.20
93.20
93.20
93.20
93.20
93.20
93.20
93.20
93.20
93.20
93.20
93.20
93.20
93.20
93.20
93.20
93.20
93.20
93.20
93.20
93.20
93.20
93.20
93.20
93.20
93.20
93.20
93.20
93.20
93.20
93.20
93.20
93.20
93.20
93.20
93.20
93.20
93.20
93.20
93.20
93.20
93.20
93.20
93.20
93.20
93.20
93.20
93.20
93.20
93.20
93.20
93.20
93.20
93.20
93.20
93.20
93.20
93.20
93.20
93.20
93.20
93.20
93.20
93.20
93.20
93.20
93.20
93.20
93.20
93.20
93.20
93.20
93.20
93.20
93.20
93.20
93.20
93.20
93.20
93.20
93.20
93.20
93.20
93.20
93.20
93.20
93.20
93.20
93.20
93.20
93.20
93.20
93.20
93.20
93.20
93.20
93.20
93.20
93.20
93.20
93.20
93.20
93.20
93.20
93.20
93.20
93.20
93.20
93.20
93.20
93.20
93.20
93.20
93.20
93.20
93.20
93.20
93.20
93.20
93.20
93.20
93.20
93.20
93.20
93.20
93.20
93.20
93.20
93.20
93.20
93.20
93.20
93.20
93.20
93.20
93.20
93.20
93.20
93.20
93.20
93.20
93.20
93.20
93.20
93.20
93.20
93.20
93.20
93.20
93.20
93.20
93.20
93.20
93.20
93.20
93.20
93.20
93.20
93.20
93.20
93.20
93.20
93.20
93.20
93.20
93.20
93.20
93.20
93.20
93.20
93.20
93.20
93.20
93.20
93.20
93.20
93.20
93.20
93.20
93.20
93.20
93.20
93.20
93.20
93.20
93.20
93.20
93.20
93.20
93.20
93.20
93.20
93.20
93.20
93.20
93.20
93.20
93.20
93.20
93.20
93.20
93.20
93.20
93.20
93.20
93.20
93.20
93.20
93.20
93.20
93.20
93.20
93.20
93.20
93.20
93.20
93.20
93.20
93.20
93.20
93.20
93.20
93.20
93.20
93.20
93.20
93.20
93.20
93.20
93.20
93.20
93.20
93.20
93.20
93.20
93.20
93.20
93.20
93.20
93.20
93.20
93.20
93.20
93.20
93.20
93.20
93.20
93.20
93.20
93.20
93.20
93.20
93.20
93.20
93.20
93.20
93.20
93.20
93.20
93.20
93.20
93.20
93.20
93.20
93.20
93.20
93.20
93.20
93.20
93.20
93.20
93.20
93.20
93.20
93.20
93.20
93.20
93.20
93.20
93.20
93.20
93.20
93.20
93.20
93.20
93.20
93.20
93.20
93.20
93.20
93.20
93.20
93.20
93.20
93.20
93.20
93.20
93.20
93.20
93.20
93.20
93.20
93.20
93.20
93.20
93.20
93.20
93.20
93.20
93.20
93.20
93.20</td> <td>6.6
6.5
6.5
6.5
6.7
6.6
6.6
6.6
6.1
6.1
6.1
6.1
6.0
6.0
6.0
6.0
6.0</td> <td>2.5
2.7
2.6
2.9
3.0
2.4
2.5
2.7
2.6
2.5
2.4
2.5
2.4
2.8
2.8
2.9</td> <td>5.3
4.9
4.6
5.6
3.8
4.7
5.1
3.9
3.1
3.4
3.3
3.3
3.6
3.9
3.7</td> |
2
1
2
1
1
2
2
1
1
2
2
1
2
2
1
2
2
1
2
2
1
2
2
1
2
2
1
2
2
1
2
2
1
2
2
1
2
2
1
2
2
1
2
2
1
2
2
1
2
2
2
1
2
2
2
1
2
2
2
1
2
2
2
1
2
2
2
1
2
2
2
1
2
2
2
1
1
2
2
2
1
2
2
1
2
2
1
2
2
1
2
2
1
2
2
1
2
2
1
2
2
1
2
2
1
2
2
1
2
2
1
2
2
1
2
2
1
2
2
1
2
2
1
2
2
1
2
2
1
2
2
1
2
2
1
2
2
1
2
2
1
2
2
1
2
2
1
2
2
1
2
2
1
2
2
1
2
2
1
2
2
1
2
2
1
2
2
1
2
2
1
2
2
1
2
2
2
1
2
2
1
2
2
1
2
2
2
1
2
2
1
2
2
2
1
2
2
2
2
1
2
2
1
2
2
2
2
2
1
2
2
2
1
2
2
1
2
2
2
2
1
2
2
2
1
2
2
1
2
2
1
2
2
1
2
2
2
1
2
2
1
2
2
1
2
2
1
2
2
1
2
2
1
2
2
2
2
2
2
1
2
2
2
2
1
2
2
2
1
2
2
1
2
2
2
2
2
1
2
2
2
2
2
2
2
2
2
2
2
2
2
2
2
2
2
2
2
2 | 18.26
18.27
18.27
18.27
18.23
18.16
18.30
18.29
18.27
18.24
18.29
18.12
17.91
17.93
17.93
18.29
18.29
18.27
18.24 | 8.09
8.09
8.10
8.09
8.08
8.09
8.08
8.09
8.08
8.07
8.07
8.07
8.07
8.07
8.07
8.07 | 32.21
32.09
32.07
32.20
32.30
32.12
32.12
32.12
32.24
32.24
31.70
31.69
32.85
32.89
32.94
32.94
32.97
32.07
32.08 |
93.30
91.50
92.10
91.40
93.80
93.20
93.20
93.20
93.20
93.20
93.20
93.20
93.20
93.20
93.20
93.20
93.20
93.20
93.20
93.20
93.20
93.20
93.20
93.20
93.20
93.20
93.20
93.20
93.20
93.20
93.20
93.20
93.20
93.20
93.20
93.20
93.20
93.20
93.20
93.20
93.20
93.20
93.20
93.20
93.20
93.20
93.20
93.20
93.20
93.20
93.20
93.20
93.20
93.20
93.20
93.20
93.20
93.20
93.20
93.20
93.20
93.20
93.20
93.20
93.20
93.20
93.20
93.20
93.20
93.20
93.20
93.20
93.20
93.20
93.20
93.20
93.20
93.20
93.20
93.20
93.20
93.20
93.20
93.20
93.20
93.20
93.20
93.20
93.20
93.20
93.20
93.20
93.20
93.20
93.20
93.20
93.20
93.20
93.20
93.20
93.20
93.20
93.20
93.20
93.20
93.20
93.20
93.20
93.20
93.20
93.20
93.20
93.20
93.20
93.20
93.20
93.20
93.20
93.20
93.20
93.20
93.20
93.20
93.20
93.20
93.20
93.20
93.20
93.20
93.20
93.20
93.20
93.20
93.20
93.20
93.20
93.20
93.20
93.20
93.20
93.20
93.20
93.20
93.20
93.20
93.20
93.20
93.20
93.20
93.20
93.20
93.20
93.20
93.20
93.20
93.20
93.20
93.20
93.20
93.20
93.20
93.20
93.20
93.20
93.20
93.20
93.20
93.20
93.20
93.20
93.20
93.20
93.20
93.20
93.20
93.20
93.20
93.20
93.20
93.20
93.20
93.20
93.20
93.20
93.20
93.20
93.20
93.20
93.20
93.20
93.20
93.20
93.20
93.20
93.20
93.20
93.20
93.20
93.20
93.20
93.20
93.20
93.20
93.20
93.20
93.20
93.20
93.20
93.20
93.20
93.20
93.20
93.20
93.20
93.20
93.20
93.20
93.20
93.20
93.20
93.20
93.20
93.20
93.20
93.20
93.20
93.20
93.20
93.20
93.20
93.20
93.20
93.20
93.20
93.20
93.20
93.20
93.20
93.20
93.20
93.20
93.20
93.20
93.20
93.20
93.20
93.20
93.20
93.20
93.20
93.20
93.20
93.20
93.20
93.20
93.20
93.20
93.20
93.20
93.20
93.20
93.20
93.20
93.20
93.20
93.20
93.20
93.20
93.20
93.20
93.20
93.20
93.20
93.20
93.20
93.20
93.20
93.20
93.20
93.20
93.20
93.20
93.20
93.20
93.20
93.20
93.20
93.20
93.20
93.20
93.20
93.20
93.20
93.20
93.20
93.20
93.20
93.20
93.20
93.20
93.20
93.20
93.20
93.20
93.20
93.20
93.20
93.20
93.20
93.20
93.20
93.20
93.20
93.20
93.20
93.20
93.20
93.20
93.20
93.20
93.20
93.20
93.20
93.20
93.20
93.20
93.20
93.20
93.20
93.20
93.20
93.20
93.20
93.20
93.20
93.20
93.20
93.20
93.20
93.20
93.20 | 6.6
6.5
6.5
6.5
6.7
6.6
6.6
6.6
6.1
6.1
6.1
6.1
6.0
6.0
6.0
6.0
6.0 | 2.5
2.7
2.6
2.9
3.0
2.4
2.5
2.7
2.6
2.5
2.4
2.5
2.4
2.8
2.8
2.9 | 5.3
4.9
4.6
5.6
3.8
4.7
5.1
3.9
3.1
3.4
3.3
3.3
3.6
3.9
3.7 |
| HKLR HY/20 HKLR HY/20 </td <td>/2011/03
/2011/03
/2011/03
/2011/03
/2011/03
/2011/03
/2011/03
/2011/03
/2011/03
/2011/03
/2011/03
/2011/03
/2011/03
/2011/03
/2011/03
/2011/03
/2011/03
/2011/03
/2011/03
/2011/03
/2011/03
/2011/03
/2011/03
/2011/03</td> <td>2023-03-05
2023-03-05
2023-03-05
2023-03-05
2023-03-05
2023-03-05
2023-03-05
2023-03-05
2023-03-05
2023-03-05
2023-03-05
2023-03-05
2023-03-05
2023-03-05
2023-03-05
2023-03-05
2023-03-05
2023-03-05
2023-03-05
2023-03-05
2023-03-05
2023-03-05
2023-03-05
2023-03-05
2023-03-05
2023-03-05
2023-03-05
2023-03-05
2023-03-05
2023-03-05
2023-03-05
2023-03-05
2023-03-05
2023-03-05
2023-03-05
2023-03-05
2023-03-05
2023-03-05
2023-03-05
2023-03-05
2023-03-05
2023-03-05
2023-03-05
2023-03-05
2023-03-05
2023-03-05
2023-03-05
2023-03-05
2023-03-05
2023-03-05
2023-03-05
2023-03-05
2023-03-05
2023-03-05
2023-03-05
2023-03-05
2023-03-05
2023-03-05
2023-03-05
2023-03-05
2023-03-05
2023-03-05
2023-03-05
2023-03-05
2023-03-05
2023-03-05
2023-03-05
2023-03-05
2023-03-05
2023-03-05
2023-03-05
2023-03-05
2023-03-05
2023-03-05
2023-03-05
2023-03-05
2023-03-05
2023-03-05
2023-03-05
2023-03-05
2023-03-05
2023-03-05
2023-03-05
2023-03-05
2023-03-05
2023-03-05
2023-03-05
2023-03-05
2023-03-05
2023-03-05
2023-03-05
2023-03-05
2023-03-05
2023-03-05
2023-03-05
2023-03-05
2023-03-05
2023-03-05
2023-03-05
2023-03-05
2023-03-05
2023-03-05
2023-03-05
2023-03-05
2023-03-05
2023-03-05
2023-03-05
2023-03-05
2023-03-05
2023-03-05
2023-03-05
2023-03-05
2023-03-05
2023-03-05
2023-03-05
2023-03-05
2023-03-05
2023-03-05
2023-03-05
2023-03-05
2023-03-05
2023-03-05
2023-03-05
2023-03-05
2023-03-05
2023-03-05
2023-03-05
2023-03-05
2023-03-05
2023-03-05
2023-03-05
2023-03-05
2023-03-05
2023-03-05
2023-03-05
2023-03-05
2023-03-05
2023-03-05
2023-03-05
2023-03-05
2023-03-05
2023-03-05
2023-03-05
2023-03-05
2023-03-05
2023-03-05
2023-03-05
2023-03-05
2023-03-05
2023-03-05
2023-03-05
2023-03-05
2023-03-05
2023-03-05
2023-03-05
2023-03-05
2023-03-05
2023-03-05
2023-03-05
2023-03-05
2023-03-05
2023-03-05
2023-03-05
2023-03-05
2023-03-05
2023-03-05
2023-03-05
2023-03-05
2023-03-05
2023-03-05
2023-03-05
2023-03-05
2023-03-05
2023-03-05
2023-03-05
2023-03-05
2023-03-05
2023-03-05
2023-03-05
2023-03-05
2023-03-05
2023-03-05
2023-03-05
2023-03-05
2023-03-05
2023-03-05</td> <td>Mid-Ebb
Mid-Ebb
Mid-Ebb
Mid-Ebb
Mid-Ebb
Mid-Ebb
Mid-Ebb
Mid-Ebb
Mid-Ebb
Mid-Ebb
Mid-Ebb
Mid-Ebb
Mid-Ebb
Mid-Ebb
Mid-Ebb
Mid-Ebb
Mid-Ebb
Mid-Ebb
Mid-Ebb
Mid-Ebb
Mid-Ebb
Mid-Ebb
Mid-Ebb
Mid-Ebb
Mid-Ebb
Mid-Ebb
Mid-Ebb
Mid-Ebb
Mid-Ebb
Mid-Ebb
Mid-Ebb
Mid-Ebb
Mid-Ebb
Mid-Ebb
Mid-Ebb
Mid-Ebb
Mid-Ebb</td> <td>Fine
Fine
Fine
Fine
Fine
Fine
Fine
Fine</td> <td>ISR(N) ISR(N) IS</td> <td>$\begin{array}{l} 1650.03\\ 16.49.53\\ 16.49.35\\ 16.27.07\\ 16.26.46\\ 16.26.56\\ 16.26.56\\ 16.26.38\\ 16.33.30\\ 16.34.14\\ 16.33.16\\ 16.33.16\\ 16.33.40\\ 16.33.50\\ 15.345.12\\ 15.44.54\\ 15.45.12\\ 15.44.54\\ 15.45.12\\ 15.44.54\\ 16.40.28\\ 16.40.36\\ 16.40.36\\ 16.40.36\\ 16.40.36\\ 16.40.36\\ 16.40.36\\ 16.22.32\\ 16.22.42\\ 16.22.24\\ 16.22.24\\ 16.22.24\\ 16.22.24\\ 16.22.24\\ 16.22.24\\ 16.22.24\\ 16.22.24\\ 16.22.24\\ 16.22.24\\ 16.22.24\\ 16.22.24\\ 16.22.24\\ 16.22.24\\ 16.23.26\\ 16.22.54\\ 16.23.26\\ 16.22.24\\ 16.23.26\\ 16.23.26\\ 16.23.26\\ 16.23.26\\ 16.22.24\\ 16.23.26\\ 16.25\\ 16.$</td> <td>1.0
2.9
1.0
2.5
2.5
1.0
2.5
2.5
1.0
1.0
5.2
9.4
9.4
9.4
1.0
2.3
2.3
1.0
2.3
2.3
1.0
2.8
2.8
1.0</td> <td>Surface 1 Bottom 3 Bottom 3 Surface 1 Surface 1 Bottom 3 Bottom 3 Surface 1 Bottom 3 Surface 1 Middle 2 Bottom 3 Surface 1 Bottom 3 Bottom 3 Bottom 3 Bottom 3 Bottom 3</td> <td>2
1
2
1
2
2
1
2
2
1
2
2
1
2
2
1
2
2
1
2
2
1
2
2
1
2
2
1
2
2
1
2
2
1
2
2
1
2
2
2
1
2
2
2
1
2
2
2
2
2
1
2
2
2
2
2
2
2
2
2
2
2
2
2
2
2
2
2
2
2
2</td> <td>18.27 18.23 18.16 18.30 18.27 18.29 18.27 18.21 18.12 17.91 17.93 18.29 18.29 18.29 18.20 18.21 17.91 17.93 18.29 18.29 18.29 18.29 18.27 18.27 18.24</td> <td>8.10
8.09
8.08
8.09
8.08
8.08
8.07
8.07
8.07
8.07
8.07
8.07</td> <td>32.07
32.20
32.30
32.12
32.12
32.24
31.70
31.69
32.85
32.89
32.94
32.94
32.97
32.07
32.08</td> <td>92.10
91.40
90.80
93.80
93.20
93.20
92.90
88.00
88.60
87.00
87.10
87.30
87.00
94.50</td> <td>6.6
6.5
6.7
6.6
6.6
6.6
6.1
6.1
6.1
6.0
6.0
6.0
6.0
6.0</td> <td>2.6
2.9
3.0
2.4
2.5
2.7
2.6
2.5
2.4
2.8
2.8
2.9</td> <td>4.8
4.6
5.6
3.8
4.7
5.1
3.9
3.1
3.4
3.3
3.6
3.9
3.7</td>

 | /2011/03
/2011/03
/2011/03
/2011/03
/2011/03
/2011/03
/2011/03
/2011/03
/2011/03
/2011/03
/2011/03
/2011/03
/2011/03
/2011/03
/2011/03
/2011/03
/2011/03
/2011/03
/2011/03
/2011/03
/2011/03
/2011/03
/2011/03
/2011/03 |
2023-03-05
2023-03-05
2023-03-05
2023-03-05
2023-03-05
2023-03-05
2023-03-05
2023-03-05
2023-03-05
2023-03-05
2023-03-05
2023-03-05
2023-03-05
2023-03-05
2023-03-05
2023-03-05
2023-03-05
2023-03-05
2023-03-05
2023-03-05
2023-03-05
2023-03-05
2023-03-05
2023-03-05
2023-03-05
2023-03-05
2023-03-05
2023-03-05
2023-03-05
2023-03-05
2023-03-05
2023-03-05
2023-03-05
2023-03-05
2023-03-05
2023-03-05
2023-03-05
2023-03-05
2023-03-05
2023-03-05
2023-03-05
2023-03-05
2023-03-05
2023-03-05
2023-03-05
2023-03-05
2023-03-05
2023-03-05
2023-03-05
2023-03-05
2023-03-05
2023-03-05
2023-03-05
2023-03-05
2023-03-05
2023-03-05
2023-03-05
2023-03-05
2023-03-05
2023-03-05
2023-03-05
2023-03-05
2023-03-05
2023-03-05
2023-03-05
2023-03-05
2023-03-05
2023-03-05
2023-03-05
2023-03-05
2023-03-05
2023-03-05
2023-03-05
2023-03-05
2023-03-05
2023-03-05
2023-03-05
2023-03-05
2023-03-05
2023-03-05
2023-03-05
2023-03-05
2023-03-05
2023-03-05
2023-03-05
2023-03-05
2023-03-05
2023-03-05
2023-03-05
2023-03-05
2023-03-05
2023-03-05
2023-03-05
2023-03-05
2023-03-05
2023-03-05
2023-03-05
2023-03-05
2023-03-05
2023-03-05
2023-03-05
2023-03-05
2023-03-05
2023-03-05
2023-03-05
2023-03-05
2023-03-05
2023-03-05
2023-03-05
2023-03-05
2023-03-05
2023-03-05
2023-03-05
2023-03-05
2023-03-05
2023-03-05
2023-03-05
2023-03-05
2023-03-05
2023-03-05
2023-03-05
2023-03-05
2023-03-05
2023-03-05
2023-03-05
2023-03-05
2023-03-05
2023-03-05
2023-03-05
2023-03-05
2023-03-05
2023-03-05
2023-03-05
2023-03-05
2023-03-05
2023-03-05
2023-03-05
2023-03-05
2023-03-05
2023-03-05
2023-03-05
2023-03-05
2023-03-05
2023-03-05
2023-03-05
2023-03-05
2023-03-05
2023-03-05
2023-03-05
2023-03-05
2023-03-05
2023-03-05
2023-03-05
2023-03-05
2023-03-05
2023-03-05
2023-03-05
2023-03-05
2023-03-05
2023-03-05
2023-03-05
2023-03-05
2023-03-05
2023-03-05
2023-03-05
2023-03-05
2023-03-05
2023-03-05
2023-03-05
2023-03-05
2023-03-05
2023-03-05
2023-03-05
2023-03-05
2023-03-05
2023-03-05
2023-03-05
2023-03-05
2023-03-05
2023-03-05
2023-03-05
2023-03-05
2023-03-05
2023-03-05
2023-03-05
2023-03-05 | Mid-Ebb
Mid-Ebb
Mid-Ebb
Mid-Ebb
Mid-Ebb
Mid-Ebb
Mid-Ebb
Mid-Ebb
Mid-Ebb
Mid-Ebb
Mid-Ebb
Mid-Ebb
Mid-Ebb
Mid-Ebb
Mid-Ebb
Mid-Ebb
Mid-Ebb
Mid-Ebb
Mid-Ebb
Mid-Ebb
Mid-Ebb
Mid-Ebb
Mid-Ebb
Mid-Ebb
Mid-Ebb
Mid-Ebb
Mid-Ebb
Mid-Ebb
Mid-Ebb
Mid-Ebb
Mid-Ebb
Mid-Ebb
Mid-Ebb
Mid-Ebb
Mid-Ebb
Mid-Ebb
Mid-Ebb

 | Fine
Fine
Fine
Fine
Fine
Fine
Fine
Fine | ISR(N) IS
 | $\begin{array}{l} 1650.03\\ 16.49.53\\ 16.49.35\\ 16.27.07\\ 16.26.46\\ 16.26.56\\ 16.26.56\\ 16.26.38\\ 16.33.30\\ 16.34.14\\ 16.33.16\\ 16.33.16\\ 16.33.40\\ 16.33.50\\ 15.345.12\\ 15.44.54\\ 15.45.12\\ 15.44.54\\ 15.45.12\\ 15.44.54\\ 16.40.28\\ 16.40.36\\ 16.40.36\\ 16.40.36\\ 16.40.36\\ 16.40.36\\ 16.40.36\\ 16.22.32\\ 16.22.42\\ 16.22.24\\ 16.22.24\\ 16.22.24\\ 16.22.24\\ 16.22.24\\ 16.22.24\\ 16.22.24\\ 16.22.24\\ 16.22.24\\ 16.22.24\\ 16.22.24\\ 16.22.24\\ 16.22.24\\ 16.22.24\\ 16.23.26\\ 16.22.54\\ 16.23.26\\ 16.22.24\\ 16.23.26\\ 16.23.26\\ 16.23.26\\ 16.23.26\\ 16.22.24\\ 16.23.26\\ 16.25\\ 16.$ | 1.0
2.9
1.0
2.5
2.5
1.0
2.5
2.5
1.0
1.0
5.2
9.4
9.4
9.4
1.0
2.3
2.3
1.0
2.3
2.3
1.0
2.8
2.8
1.0 | Surface 1 Bottom 3 Bottom 3 Surface 1 Surface 1 Bottom 3 Bottom 3 Surface 1 Bottom 3 Surface 1 Middle 2 Bottom 3 Surface 1 Bottom 3 Bottom 3 Bottom 3 Bottom 3 Bottom 3
 | 2
1
2
1
2
2
1
2
2
1
2
2
1
2
2
1
2
2
1
2
2
1
2
2
1
2
2
1
2
2
1
2
2
1
2
2
1
2
2
2
1
2
2
2
1
2
2
2
2
2
1
2
2
2
2
2
2
2
2
2
2
2
2
2
2
2
2
2
2
2
2 | 18.27 18.23 18.16 18.30 18.27 18.29 18.27 18.21 18.12 17.91 17.93 18.29 18.29 18.29 18.20 18.21 17.91 17.93 18.29 18.29 18.29 18.29 18.27 18.27 18.24
 | 8.10
8.09
8.08
8.09
8.08
8.08
8.07
8.07
8.07
8.07
8.07
8.07 | 32.07
32.20
32.30
32.12
32.12
32.24
31.70
31.69
32.85
32.89
32.94
32.94
32.97
32.07
32.08 | 92.10
91.40
90.80
93.80
93.20
93.20
92.90
88.00
88.60
87.00
87.10
87.30
87.00
94.50 | 6.6
6.5
6.7
6.6
6.6
6.6
6.1
6.1
6.1
6.0
6.0
6.0
6.0
6.0 | 2.6
2.9
3.0
2.4
2.5
2.7
2.6
2.5
2.4
2.8
2.8
2.9 | 4.8
4.6
5.6
3.8
4.7
5.1
3.9
3.1
3.4
3.3
3.6
3.9
3.7
 |
| HKLR HY/20 HKLR HY/20 </td <td>/2011/03
/2011/03
/2011/03
/2011/03
/2011/03
/2011/03
/2011/03
/2011/03
/2011/03
/2011/03
/2011/03
/2011/03
/2011/03
/2011/03
/2011/03
/2011/03
/2011/03
/2011/03
/2011/03
/2011/03
/2011/03
/2011/03</td> <td>2025-03-05
2025-03-05
2025-03-05
2025-03-05
2025-03-05
2025-03-05
2025-03-05
2025-03-05
2025-03-05
2025-03-05
2025-03-05
2025-03-05
2025-03-05
2025-03-05
2025-03-05
2025-03-05
2025-03-05
2025-03-05
2025-03-05
2025-03-05
2025-03-05
2025-03-05
2025-03-05
2025-03-05
2025-03-05
2025-03-05
2025-03-05
2025-03-05
2025-03-05
2025-03-05
2025-03-05
2025-03-05
2025-03-05
2025-03-05
2025-03-05
2025-03-05
2025-03-05
2025-03-05
2025-03-05
2025-03-05
2025-03-05
2025-03-05
2025-03-05
2025-03-05
2025-03-05
2025-03-05
2025-03-05
2025-03-05
2025-03-05
2025-03-05
2025-03-05
2025-03-05
2025-03-05
2025-03-05
2025-03-05
2025-03-05
2025-03-05
2025-03-05
2025-03-05
2025-03-05
2025-03-05
2025-03-05
2025-03-05
2025-03-05
2025-03-05
2025-03-05
2025-03-05
2025-03-05
2025-03-05
2025-03-05
2025-03-05
2025-03-05
2025-03-05
2025-03-05
2025-03-05
2025-03-05
2025-03-05
2025-03-05
2025-03-05
2025-03-05
2025-03-05
2025-03-05
2025-03-05
2025-03-05
2025-03-05
2025-03-05
2025-03-05
2025-03-05
2025-03-05
2025-03-05
2025-03-05
2025-03-05
2025-03-05
2025-03-05
2025-03-05
2025-03-05
2025-03-05
2025-03-05
2025-03-05
2025-03-05
2025-03-05
2025-03-05
2025-03-05
2025-03-05
2025-03-05
2025-03-05
2025-03-05
2025-03-05
2025-03-05
2025-03-05
2025-03-05
2025-03-05
2025-03-05
2025-03-05
2025-03-05
2025-03-05
2025-03-05
2025-03-05
2025-03-05
2025-03-05
2025-03-05
2025-03-05
2025-03-05
2025-03-05
2025-03-05
2025-03-05
2025-03-05
2025-03-05
2025-03-05
2025-03-05
2025-03-05
2025-03-05
2025-03-05
2025-03-05
2025-03-05
2025-03-05
2025-03-05
2025-03-05
2025-03-05
2025-03-05
2025-03-05
2025-03-05
2025-03-05
2025-03-05
2025-03-05
2025-03-05
2025-03-05
2025-03-05
2025-03-05
2025-03-05
2025-03-05
2025-03-05
2025-03-05
2025-03-05
2025-03-05
2025-03-05
2025-03-05
2025-03-05
2025-03-05
2025-03-05
2025-03-05
2025-03-05
2025-03-05
2025-03-05
2025-03-05
2025-03-05
2025-03-05
2025-03-05
2025-03-05
2025-03-05
2025-03-05
2025-03-05
2025-03-05
2025-03-05
2025-03-05
2025-03-05
2025-03-05
2025-03-05
2025-03-05
2025-03-05
2025-03-05
2025-03-05
2025-03-05
2025-03-05
2025-03-05
2025-03-05</td> <td>Mid-Ebb
Mid-Ebb
Mid-Ebb
Mid-Ebb
Mid-Ebb
Mid-Ebb
Mid-Ebb
Mid-Ebb
Mid-Ebb
Mid-Ebb
Mid-Ebb
Mid-Ebb
Mid-Ebb
Mid-Ebb
Mid-Ebb
Mid-Ebb
Mid-Ebb
Mid-Ebb
Mid-Ebb
Mid-Ebb
Mid-Ebb
Mid-Ebb
Mid-Ebb
Mid-Ebb
Mid-Ebb
Mid-Ebb
Mid-Ebb
Mid-Ebb
Mid-Ebb
Mid-Ebb
Mid-Ebb
Mid-Ebb
Mid-Ebb
Mid-Ebb</td> <td>Fine
Fine
Fine
Fine
Fine
Fine
Fine
Fine</td> <td>158(N) 15(M7)9 15(M7)9 15(M7)9 15(M7)9 15(M7)9 15(M7)9 1510(N) 1510(N)</td> <td>$\begin{array}{c} 16.49.35\\ 16.27.07\\ 16.26.46\\ 15.26.46\\ 15.26.48\\ 16.33.30\\ 16.33.41\\ 16.33.10\\ 16.33.10\\ 16.33.10\\ 15.43.50\\ 15.44.54\\ 15.44.54\\ 15.44.51\\ 15.44.54\\ 15.44.51\\ 15.44.54\\ 15.44.52\\ 16.40.28\\ 16.40.28\\ 16.40.38\\ 16.40.38\\ 16.40.38\\ 16.23.32\\ 16.22.54\\ 16.23.20\\ 16.22.42\\ 16.23.20\\ 16.22.42\\ 16.23.20\\ 16.22.42\\ 16.23.20\\ 16.22.42\\ 16.23.20\\ 16.23.42\\ 16.23.20\\ 16.23.42\\ 16.23.20\\ 16.23.42\\ 16.23.20\\ 16.23.42\\$</td> <td>2.9
1.0
2.5
2.5
1.0
1.0
1.0
5.2
9.4
9.4
1.0
2.3
2.3
1.0
1.0
2.3
2.3
1.0
1.0
2.8
1.0</td> <td>Bottom 3 Surface 1 Surface 1 Bottom 3 Surface 1 Surface 1 Middle 2 Bottom 3 Surface 1 Middle 2 Bottom 3 Surface 1 Surface 1 Bottom 3 Surface 1 Bottom 3 Surface 1 Bottom 3 Surface 1 Bottom 3 Surface 1 Surface 1 Bottom 3</td> <td>2
1
2
1
2
1
2
1
2
1
2
1
2
1
2
2
1
2
2
1
2
2
1
2
2
1
2
2
1
2
2
1
2
2
1
2
2
1
2
2
1
2
2
1
2
2
1
2
2
1
2
2
1
2
2
1
2
2
1
2
2
1
2
2
1
2
2
1
2
2
1
2
2
1
2
2
1
2
2
1
2
2
1
2
2
1
2
2
1
2
2
1
2
2
1
2
2
1
2
2
1
2
2
1
2
2
2
1
2
2
2
1
2
2
2
1
2
2
2
1
2
2
2
2
2
2
1
2
2
2
2
2
2
2
2
2
2
2
2
2
2
2
2
2
2
2
2</td> <td>18.16
18.30
18.29
18.27
18.24
18.09
18.12
17.91
17.91
17.93
17.93
18.29
18.29
18.27
18.24</td> <td>8.08
8.09
8.08
8.08
8.07
8.07
8.07
8.07
8.07
8.07</td> <td>32.30
32.12
32.12
32.24
32.24
31.70
31.69
32.85
32.89
32.94
32.97
32.07
32.08</td> <td>90.80
93.80
93.20
92.90
88.00
88.60
87.00
87.10
87.30
87.00
94.50</td> <td>6.5
6.7
6.6
6.6
6.1
6.1
6.1
6.0
6.0
6.0
6.0</td> <td>3.0
2.4
2.5
2.7
2.6
2.5
2.4
2.8
2.8
2.8
2.9</td> <td>5.6
3.8
4.7
5.1
3.9
3.1
3.4
3.3
3.6
3.9
3.7</td>

 | /2011/03
/2011/03
/2011/03
/2011/03
/2011/03
/2011/03
/2011/03
/2011/03
/2011/03
/2011/03
/2011/03
/2011/03
/2011/03
/2011/03
/2011/03
/2011/03
/2011/03
/2011/03
/2011/03
/2011/03
/2011/03
/2011/03 |
2025-03-05
2025-03-05
2025-03-05
2025-03-05
2025-03-05
2025-03-05
2025-03-05
2025-03-05
2025-03-05
2025-03-05
2025-03-05
2025-03-05
2025-03-05
2025-03-05
2025-03-05
2025-03-05
2025-03-05
2025-03-05
2025-03-05
2025-03-05
2025-03-05
2025-03-05
2025-03-05
2025-03-05
2025-03-05
2025-03-05
2025-03-05
2025-03-05
2025-03-05
2025-03-05
2025-03-05
2025-03-05
2025-03-05
2025-03-05
2025-03-05
2025-03-05
2025-03-05
2025-03-05
2025-03-05
2025-03-05
2025-03-05
2025-03-05
2025-03-05
2025-03-05
2025-03-05
2025-03-05
2025-03-05
2025-03-05
2025-03-05
2025-03-05
2025-03-05
2025-03-05
2025-03-05
2025-03-05
2025-03-05
2025-03-05
2025-03-05
2025-03-05
2025-03-05
2025-03-05
2025-03-05
2025-03-05
2025-03-05
2025-03-05
2025-03-05
2025-03-05
2025-03-05
2025-03-05
2025-03-05
2025-03-05
2025-03-05
2025-03-05
2025-03-05
2025-03-05
2025-03-05
2025-03-05
2025-03-05
2025-03-05
2025-03-05
2025-03-05
2025-03-05
2025-03-05
2025-03-05
2025-03-05
2025-03-05
2025-03-05
2025-03-05
2025-03-05
2025-03-05
2025-03-05
2025-03-05
2025-03-05
2025-03-05
2025-03-05
2025-03-05
2025-03-05
2025-03-05
2025-03-05
2025-03-05
2025-03-05
2025-03-05
2025-03-05
2025-03-05
2025-03-05
2025-03-05
2025-03-05
2025-03-05
2025-03-05
2025-03-05
2025-03-05
2025-03-05
2025-03-05
2025-03-05
2025-03-05
2025-03-05
2025-03-05
2025-03-05
2025-03-05
2025-03-05
2025-03-05
2025-03-05
2025-03-05
2025-03-05
2025-03-05
2025-03-05
2025-03-05
2025-03-05
2025-03-05
2025-03-05
2025-03-05
2025-03-05
2025-03-05
2025-03-05
2025-03-05
2025-03-05
2025-03-05
2025-03-05
2025-03-05
2025-03-05
2025-03-05
2025-03-05
2025-03-05
2025-03-05
2025-03-05
2025-03-05
2025-03-05
2025-03-05
2025-03-05
2025-03-05
2025-03-05
2025-03-05
2025-03-05
2025-03-05
2025-03-05
2025-03-05
2025-03-05
2025-03-05
2025-03-05
2025-03-05
2025-03-05
2025-03-05
2025-03-05
2025-03-05
2025-03-05
2025-03-05
2025-03-05
2025-03-05
2025-03-05
2025-03-05
2025-03-05
2025-03-05
2025-03-05
2025-03-05
2025-03-05
2025-03-05
2025-03-05
2025-03-05
2025-03-05
2025-03-05
2025-03-05
2025-03-05
2025-03-05
2025-03-05
2025-03-05
2025-03-05
2025-03-05 | Mid-Ebb
Mid-Ebb
Mid-Ebb
Mid-Ebb
Mid-Ebb
Mid-Ebb
Mid-Ebb
Mid-Ebb
Mid-Ebb
Mid-Ebb
Mid-Ebb
Mid-Ebb
Mid-Ebb
Mid-Ebb
Mid-Ebb
Mid-Ebb
Mid-Ebb
Mid-Ebb
Mid-Ebb
Mid-Ebb
Mid-Ebb
Mid-Ebb
Mid-Ebb
Mid-Ebb
Mid-Ebb
Mid-Ebb
Mid-Ebb
Mid-Ebb
Mid-Ebb
Mid-Ebb
Mid-Ebb
Mid-Ebb
Mid-Ebb
Mid-Ebb

 | Fine
Fine
Fine
Fine
Fine
Fine
Fine
Fine | 158(N) 15(M7)9 15(M7)9 15(M7)9 15(M7)9 15(M7)9 15(M7)9 1510(N)
 | $\begin{array}{c} 16.49.35\\ 16.27.07\\ 16.26.46\\ 15.26.46\\ 15.26.48\\ 16.33.30\\ 16.33.41\\ 16.33.10\\ 16.33.10\\ 16.33.10\\ 15.43.50\\ 15.44.54\\ 15.44.54\\ 15.44.51\\ 15.44.54\\ 15.44.51\\ 15.44.54\\ 15.44.52\\ 16.40.28\\ 16.40.28\\ 16.40.38\\ 16.40.38\\ 16.40.38\\ 16.23.32\\ 16.22.54\\ 16.23.20\\ 16.22.42\\ 16.23.20\\ 16.22.42\\ 16.23.20\\ 16.22.42\\ 16.23.20\\ 16.22.42\\ 16.23.20\\ 16.23.42\\ 16.23.20\\ 16.23.42\\ 16.23.20\\ 16.23.42\\ 16.23.20\\ 16.23.42\\$ | 2.9
1.0
2.5
2.5
1.0
1.0
1.0
5.2
9.4
9.4
1.0
2.3
2.3
1.0
1.0
2.3
2.3
1.0
1.0
2.8
1.0 | Bottom 3 Surface 1 Surface 1 Bottom 3 Surface 1 Surface 1 Middle 2 Bottom 3 Surface 1 Middle 2 Bottom 3 Surface 1 Surface 1 Bottom 3 Surface 1 Bottom 3 Surface 1 Bottom 3 Surface 1 Bottom 3 Surface 1 Surface 1 Bottom 3
 | 2
1
2
1
2
1
2
1
2
1
2
1
2
1
2
2
1
2
2
1
2
2
1
2
2
1
2
2
1
2
2
1
2
2
1
2
2
1
2
2
1
2
2
1
2
2
1
2
2
1
2
2
1
2
2
1
2
2
1
2
2
1
2
2
1
2
2
1
2
2
1
2
2
1
2
2
1
2
2
1
2
2
1
2
2
1
2
2
1
2
2
1
2
2
1
2
2
1
2
2
1
2
2
1
2
2
2
1
2
2
2
1
2
2
2
1
2
2
2
1
2
2
2
2
2
2
1
2
2
2
2
2
2
2
2
2
2
2
2
2
2
2
2
2
2
2
2 | 18.16
18.30
18.29
18.27
18.24
18.09
18.12
17.91
17.91
17.93
17.93
18.29
18.29
18.27
18.24
 | 8.08
8.09
8.08
8.08
8.07
8.07
8.07
8.07
8.07
8.07 | 32.30
32.12
32.12
32.24
32.24
31.70
31.69
32.85
32.89
32.94
32.97
32.07
32.08 | 90.80
93.80
93.20
92.90
88.00
88.60
87.00
87.10
87.30
87.00
94.50 | 6.5
6.7
6.6
6.6
6.1
6.1
6.1
6.0
6.0
6.0
6.0 | 3.0
2.4
2.5
2.7
2.6
2.5
2.4
2.8
2.8
2.8
2.9 | 5.6
3.8
4.7
5.1
3.9
3.1
3.4
3.3
3.6
3.9
3.7
 |
| HKLB HY/20
HKLB HY/20

 | /2011/03
/2011/03
/2011/03
/2011/03
/2011/03
/2011/03
/2011/03
/2011/03
/2011/03
/2011/03
/2011/03
/2011/03
/2011/03
/2011/03
/2011/03
/2011/03
/2011/03
/2011/03
/2011/03
/2011/03
/2011/03 |
2025-03-05
2025-03-05
2025-03-05
2025-03-05
2025-03-05
2025-03-05
2025-03-05
2025-03-05
2025-03-05
2025-03-05
2025-03-05
2025-03-05
2025-03-05
2025-03-05
2025-03-05
2025-03-05
2025-03-05
2025-03-05
2025-03-05
2025-03-05
2025-03-05
2025-03-05
2025-03-05
2025-03-05
2025-03-05
2025-03-05
2025-03-05
2025-03-05
2025-03-05
2025-03-05
2025-03-05
2025-03-05
2025-03-05
2025-03-05
2025-03-05
2025-03-05
2025-03-05
2025-03-05
2025-03-05
2025-03-05
2025-03-05
2025-03-05
2025-03-05
2025-03-05
2025-03-05
2025-03-05
2025-03-05
2025-03-05
2025-03-05
2025-03-05
2025-03-05
2025-03-05
2025-03-05
2025-03-05
2025-03-05
2025-03-05
2025-03-05
2025-03-05
2025-03-05
2025-03-05
2025-03-05
2025-03-05
2025-03-05
2025-03-05
2025-03-05
2025-03-05
2025-03-05
2025-03-05
2025-03-05
2025-03-05
2025-03-05
2025-03-05
2025-03-05
2025-03-05
2025-03-05
2025-03-05
2025-03-05
2025-03-05
2025-03-05
2025-03-05
2025-03-05
2025-03-05
2025-03-05
2025-03-05
2025-03-05
2025-03-05
2025-03-05
2025-03-05
2025-03-05
2025-03-05
2025-03-05
2025-03-05
2025-03-05
2025-03-05
2025-03-05
2025-03-05
2025-03-05
2025-03-05
2025-03-05
2025-03-05
2025-03-05
2025-03-05
2025-03-05
2025-03-05
2025-03-05
2025-03-05
2025-03-05
2025-03-05
2025-03-05
2025-03-05
2025-03-05
2025-03-05
2025-03-05
2025-03-05
2025-03-05
2025-03-05
2025-03-05
2025-03-05
2025-03-05
2025-03-05
2025-03-05
2025-03-05
2025-03-05
2025-03-05
2025-03-05
2025-03-05
2025-03-05
2025-03-05
2025-03-05
2025-03-05
2025-03-05
2025-03-05
2025-03-05
2025-03-05
2025-03-05
2025-03-05
2025-03-05
2025-03-05
2025-03-05
2025-03-05
2025-03-05
2025-03-05
2025-03-05
2025-03-05
2025-03-05
2025-03-05
2025-03-05
2025-03-05
2025-03-05
2025-03-05
2025-03-05
2025-03-05
2025-03-05
2025-03-05
2025-03-05
2025-03-05
2025-03-05
2025-03-05
2025-03-05
2025-03-05
2025-03-05
2025-03-05
2025-03-05
2025-03-05
2025-03-05
2025-03-05
2025-03-05
2025-03-05
2025-03-05
2025-03-05
2025-03-05
2025-03-05
2025-03-05
2025-03-05
2025-03-05
2025-03-05
2025-03-05
2025-03-05
2025-03-05
2025-03-05
2025-03-05
2025-03-05
2025-03-05
2025-03-05
2025-03-05
2025-03-05 | Mid-Ebb
Mid-Ebb
Mid-Ebb
Mid-Ebb
Mid-Ebb
Mid-Ebb
Mid-Ebb
Mid-Ebb
Mid-Ebb
Mid-Ebb
Mid-Ebb
Mid-Ebb
Mid-Ebb
Mid-Ebb
Mid-Ebb
Mid-Ebb
Mid-Ebb
Mid-Ebb
Mid-Ebb
Mid-Ebb
Mid-Ebb
Mid-Ebb
Mid-Ebb
Mid-Ebb
Mid-Ebb
Mid-Ebb

 | Fine
Fine
Fine
Fine
Fine
Fine
Fine
Fine | ISIMIP3 ISIMIP3 <td< td=""><td>16:26:46
16:26:56
16:26:58
16:33:30
16:33:16
16:33:16
16:33:50
15:34:54
15:44:54
15:44:54
15:44:54
15:44:54
15:44:54
16:40:18
16:40:18
16:40:18
16:22:32
16:22:42
16:22:42</td><td>1.0
2.5
2.5
1.0
1.0
5.2
5.2
9.4
9.4
1.0
1.0
2.3
1.0
1.0
2.3
1.0
1.0
2.8
2.8
1.0</td><td>Surface 1 Bottom 3 Bottom 3 Surface 1 Surface 1 Middle 2 Bottom 3 Surface 1 Surface 1 Surface 1 Surface 1 Bottom 3 Bottom 3 Surface 1 Surface 1</td><td>2
1
2
1
2
1
2
1
2
1
2
1
2
1
2
2
1
2
2
1
2
2</td><td>18.30
18.29
18.27
18.24
18.09
18.12
17.91
17.93
17.93
18.29
18.29
18.29
18.27
18.24</td><td>8.09
8.08
8.08
8.07
8.09
8.10
8.07
8.07
8.07
8.07
8.08
8.08</td><td>32.12
32.12
32.24
32.24
31.70
31.69
32.85
32.89
32.94
32.94
32.97
32.07
32.08</td><td>93.80
93.20
93.20
92.90
88.00
88.60
87.00
87.10
87.30
87.00
94.50</td><td>6.6
6.6
6.1
6.1
6.0
6.0
6.0
6.0</td><td>2.4
2.5
2.7
2.6
2.5
2.4
2.8
2.8
2.8
2.9</td><td>3.8
4.7
5.1
3.9
3.1
3.4
3.3
3.6
3.9
3.7</td></td<>
 | 16:26:46
16:26:56
16:26:58
16:33:30
16:33:16
16:33:16
16:33:50
15:34:54
15:44:54
15:44:54
15:44:54
15:44:54
15:44:54
16:40:18
16:40:18
16:40:18
16:22:32
16:22:42
16:22:42 | 1.0
2.5
2.5
1.0
1.0
5.2
5.2
9.4
9.4
1.0
1.0
2.3
1.0
1.0
2.3
1.0
1.0
2.8
2.8
1.0 | Surface 1 Bottom 3 Bottom 3 Surface 1 Surface 1 Middle 2 Bottom 3 Surface 1 Surface 1 Surface 1 Surface 1 Bottom 3 Bottom 3 Surface 1
 | 2
1
2
1
2
1
2
1
2
1
2
1
2
1
2
2
1
2
2
1
2
2 | 18.30
18.29
18.27
18.24
18.09
18.12
17.91
17.93
17.93
18.29
18.29
18.29
18.27
18.24
 | 8.09
8.08
8.08
8.07
8.09
8.10
8.07
8.07
8.07
8.07
8.08
8.08 | 32.12
32.12
32.24
32.24
31.70
31.69
32.85
32.89
32.94
32.94
32.97
32.07
32.08 | 93.80
93.20
93.20
92.90
88.00
88.60
87.00
87.10
87.30
87.00
94.50 | 6.6
6.6
6.1
6.1
6.0
6.0
6.0
6.0 | 2.4
2.5
2.7
2.6
2.5
2.4
2.8
2.8
2.8
2.9 | 3.8
4.7
5.1
3.9
3.1
3.4
3.3
3.6
3.9
3.7
 |
| HKLR HY/20 HKLR HY/20 </td <td>/2011/03
/2011/03
/2011/03
/2011/03
/2011/03
/2011/03
/2011/03
/2011/03
/2011/03
/2011/03
/2011/03
/2011/03
/2011/03
/2011/03
/2011/03
/2011/03
/2011/03
/2011/03
/2011/03
/2011/03
/2011/03</td> <td>2025-03-05
2025-03-05
2025-03-05
2025-03-05
2025-03-05
2025-03-05
2025-03-05
2025-03-05
2025-03-05
2025-03-05
2025-03-05
2025-03-05
2025-03-05
2025-03-05
2025-03-05
2025-03-05
2025-03-05
2025-03-05
2025-03-05
2025-03-05
2025-03-05
2025-03-05
2025-03-05
2025-03-05
2025-03-05
2025-03-05
2025-03-05
2025-03-05
2025-03-05
2025-03-05
2025-03-05
2025-03-05
2025-03-05
2025-03-05
2025-03-05
2025-03-05
2025-03-05
2025-03-05
2025-03-05
2025-03-05
2025-03-05
2025-03-05
2025-03-05
2025-03-05
2025-03-05
2025-03-05
2025-03-05
2025-03-05
2025-03-05
2025-03-05
2025-03-05
2025-03-05
2025-03-05
2025-03-05
2025-03-05
2025-03-05
2025-03-05
2025-03-05
2025-03-05
2025-03-05
2025-03-05
2025-03-05
2025-03-05
2025-03-05
2025-03-05
2025-03-05
2025-03-05
2025-03-05
2025-03-05
2025-03-05
2025-03-05
2025-03-05
2025-03-05
2025-03-05
2025-03-05
2025-03-05
2025-03-05
2025-03-05
2025-03-05
2025-03-05
2025-03-05
2025-03-05
2025-03-05
2025-03-05
2025-03-05
2025-03-05
2025-03-05
2025-03-05
2025-03-05
2025-03-05
2025-03-05
2025-03-05
2025-03-05
2025-03-05
2025-03-05
2025-03-05
2025-03-05
2025-03-05
2025-03-05
2025-03-05
2025-03-05
2025-03-05
2025-03-05
2025-03-05
2025-03-05
2025-03-05
2025-03-05
2025-03-05
2025-03-05
2025-03-05
2025-03-05
2025-03-05
2025-03-05
2025-03-05
2025-03-05
2025-03-05
2025-03-05
2025-03-05
2025-03-05
2025-03-05
2025-03-05
2025-03-05
2025-03-05
2025-03-05
2025-03-05
2025-03-05
2025-03-05
2025-03-05
2025-03-05
2025-03-05
2025-03-05
2025-03-05
2025-03-05
2025-03-05
2025-03-05
2025-03-05
2025-03-05
2025-03-05
2025-03-05
2025-03-05
2025-03-05
2025-03-05
2025-03-05
2025-03-05
2025-03-05
2025-03-05
2025-03-05
2025-03-05
2025-03-05
2025-03-05
2025-03-05
2025-03-05
2025-03-05
2025-03-05
2025-03-05
2025-03-05
2025-03-05
2025-03-05
2025-03-05
2025-03-05
2025-03-05
2025-03-05
2025-03-05
2025-03-05
2025-03-05
2025-03-05
2025-03-05
2025-03-05
2025-03-05
2025-03-05
2025-03-05
2025-03-05
2025-03-05
2025-03-05
2025-03-05
2025-03-05
2025-03-05
2025-03-05
2025-03-05
2025-03-05
2025-03-05
2025-03-05
2025-03-05
2025-03-05
2025-03-05
2025-03-05</td> <td>Mid-Ebb
Mid-Ebb
Mid-Ebb
Mid-Ebb
Mid-Ebb
Mid-Ebb
Mid-Ebb
Mid-Ebb
Mid-Ebb
Mid-Ebb
Mid-Ebb
Mid-Ebb
Mid-Ebb
Mid-Ebb
Mid-Ebb
Mid-Ebb
Mid-Ebb
Mid-Ebb
Mid-Ebb
Mid-Ebb
Mid-Ebb
Mid-Ebb
Mid-Ebb
Mid-Ebb</td> <td>Fine
Fine
Fine
Fine
Fine
Fine
Fine
Fine</td> <td>ISJ(MI)9 ISJ(MI)9 ISJ(MI)9 ISJ(MI)9 ISJ(MI)1 <t< td=""><td>16:26:56
16:26:38
16:33:30
16:33:16
16:33:16
16:33:16
16:33:16
16:33:50
15:34:12
15:34:12
15:34:12
15:34:12
15:34:12
15:34:12
15:34:12
15:34:12
15:34:12
15:34:12
15:34:12
15:34:12
15:34:12
15:34:12
15:34:12
15:34:12
15:34:12
15:34:12
15:34:12
15:34:12
15:34:12
15:34:12
15:34:12
15:34:12
15:34:12
15:34:12
15:34:12
15:34:12
15:34:12
15:34:12
15:34:12
15:34:12
15:34:12
15:34:12
15:34:12
15:34:12
15:34:12
15:34:12
15:34:12
15:34:12
15:34:12
15:34:12
15:34:12
15:34:12
15:34:12
15:34:12
15:34:12
15:34:12
15:34:12
15:34:12
15:34:12
15:34:12
15:34:12
15:34:12
15:34:12
15:34:12
15:34:12
15:34:12
15:34:12
15:34:12
15:34:12
15:34:12
15:34:12
15:34:12
15:34:12
15:34:12
15:34:12
15:34:12
15:34:12
15:34:12
15:34:12
15:34:12
15:34:12
15:34:12
15:34:12
15:34:12
15:34:12
15:34:12
15:34:12
15:34:12
15:34:12
15:34:12
15:34:12
15:34:12
15:34:12
15:34:12
15:34:12
15:34:12
15:34:12
15:34:12
15:34:12
15:34:12
15:34:12
15:34:12
15:34:12
15:34:12
15:34:12
15:34:12
15:34:12
15:34:12
15:34:12
15:34:12
15:34:12
15:34:12
15:34:12
15:34:12
15:34:12
15:34:12
15:34:12
15:34:12
15:34:12
15:34:12
15:34:12
15:34:12
15:34:12
15:34:12
15:34:12
15:34:12
15:34:12
15:34:12
15:34:12
15:34:12
15:34:12
15:34:12
15:34:12
15:34:12
15:34:12
15:34:12
15:34:12
15:34:12
15:34:12
15:34:12
15:34:12
15:34:12
15:34:12
15:34:12
15:34:12
15:34:12
15:34:12
15:34:12
15:34:12
15:34:12
15:34:12
15:34:12
15:34:12
15:34:12
15:34:12
15:34:12
15:34:12
15:34:12
15:34:12
15:34:12
15:34:12
15:34:12
15:34:12
15:34:12
15:34:12
15:34:12
15:34:12
15:34:12
15:34:12
15:34:12
15:34:12
15:34:12
15:34:12
15:34:12
15:34:12
15:34:12
15:34:12
15:34:12
15:34:12
15:34:12
15:34:12
15:34:12
15:34:12
15:34:12
15:34:12
15:34:12
15:34:12
15:34:12
15:34:12
15:34:12
15:34:12
15:34:12
15:34:12
15:34:12
15:34:12
15:34:12
15:34:12
15:34:12
15:34:12
15:34:12
15:34:12
15:34:12
15:34:12
15:34:12
15:34:12
15:34:12
15:34:12
15:34:12
15:34:12
15:34:12
15:34:12
15:34:12
15:34:12
15:34:12
15:34:12
15:34:12
15:34:12
15:34:12
15:34:12
15:34:12
15:34:12
15:34:12
15:34:12
15:34:12
15:34:12
15:34:12
15:34:12
15:</td><td>2.5
2.5
1.0
1.0
5.2
9.4
9.4
1.0
1.0
2.3
2.3
1.0
1.0
2.8
2.8
1.0</td><td>Bottom 3 Bottom 3 Surface 1 Surface 1 Middle 2 Middle 2 Bottom 3 Surface 1 Bottom 3 Bottom 3 Bottom 3 Surface 1 Bottom 3 Surface 1 Surface 1 Bottom 3 Bottom 3</td><td>1
2
1
2
1
2
1
2
1
2
1
2
2
1
2
2
1
2
2
1
2
2</td><td>18.27
18.24
18.09
18.12
17.91
17.93
17.93
18.29
18.29
18.27
18.24</td><td>8.08
8.07
8.09
8.10
8.07
8.07
8.07
8.07
8.08
8.08</td><td>32.24
32.24
31.70
31.69
32.85
32.89
32.94
32.97
32.07
32.08</td><td>93.20
92.90
88.00
87.00
87.10
87.30
87.00
94.50</td><td>6.6
6.1
6.1
6.0
6.0
6.0
6.0</td><td>2.7
2.6
2.5
2.4
2.8
2.8
2.8
2.9</td><td>5.1
3.9
3.1
3.4
3.3
3.6
3.9
3.7</td></t<></td>

 | /2011/03
/2011/03
/2011/03
/2011/03
/2011/03
/2011/03
/2011/03
/2011/03
/2011/03
/2011/03
/2011/03
/2011/03
/2011/03
/2011/03
/2011/03
/2011/03
/2011/03
/2011/03
/2011/03
/2011/03
/2011/03 |
2025-03-05
2025-03-05
2025-03-05
2025-03-05
2025-03-05
2025-03-05
2025-03-05
2025-03-05
2025-03-05
2025-03-05
2025-03-05
2025-03-05
2025-03-05
2025-03-05
2025-03-05
2025-03-05
2025-03-05
2025-03-05
2025-03-05
2025-03-05
2025-03-05
2025-03-05
2025-03-05
2025-03-05
2025-03-05
2025-03-05
2025-03-05
2025-03-05
2025-03-05
2025-03-05
2025-03-05
2025-03-05
2025-03-05
2025-03-05
2025-03-05
2025-03-05
2025-03-05
2025-03-05
2025-03-05
2025-03-05
2025-03-05
2025-03-05
2025-03-05
2025-03-05
2025-03-05
2025-03-05
2025-03-05
2025-03-05
2025-03-05
2025-03-05
2025-03-05
2025-03-05
2025-03-05
2025-03-05
2025-03-05
2025-03-05
2025-03-05
2025-03-05
2025-03-05
2025-03-05
2025-03-05
2025-03-05
2025-03-05
2025-03-05
2025-03-05
2025-03-05
2025-03-05
2025-03-05
2025-03-05
2025-03-05
2025-03-05
2025-03-05
2025-03-05
2025-03-05
2025-03-05
2025-03-05
2025-03-05
2025-03-05
2025-03-05
2025-03-05
2025-03-05
2025-03-05
2025-03-05
2025-03-05
2025-03-05
2025-03-05
2025-03-05
2025-03-05
2025-03-05
2025-03-05
2025-03-05
2025-03-05
2025-03-05
2025-03-05
2025-03-05
2025-03-05
2025-03-05
2025-03-05
2025-03-05
2025-03-05
2025-03-05
2025-03-05
2025-03-05
2025-03-05
2025-03-05
2025-03-05
2025-03-05
2025-03-05
2025-03-05
2025-03-05
2025-03-05
2025-03-05
2025-03-05
2025-03-05
2025-03-05
2025-03-05
2025-03-05
2025-03-05
2025-03-05
2025-03-05
2025-03-05
2025-03-05
2025-03-05
2025-03-05
2025-03-05
2025-03-05
2025-03-05
2025-03-05
2025-03-05
2025-03-05
2025-03-05
2025-03-05
2025-03-05
2025-03-05
2025-03-05
2025-03-05
2025-03-05
2025-03-05
2025-03-05
2025-03-05
2025-03-05
2025-03-05
2025-03-05
2025-03-05
2025-03-05
2025-03-05
2025-03-05
2025-03-05
2025-03-05
2025-03-05
2025-03-05
2025-03-05
2025-03-05
2025-03-05
2025-03-05
2025-03-05
2025-03-05
2025-03-05
2025-03-05
2025-03-05
2025-03-05
2025-03-05
2025-03-05
2025-03-05
2025-03-05
2025-03-05
2025-03-05
2025-03-05
2025-03-05
2025-03-05
2025-03-05
2025-03-05
2025-03-05
2025-03-05
2025-03-05
2025-03-05
2025-03-05
2025-03-05
2025-03-05
2025-03-05
2025-03-05
2025-03-05
2025-03-05
2025-03-05
2025-03-05
2025-03-05 | Mid-Ebb
Mid-Ebb
Mid-Ebb
Mid-Ebb
Mid-Ebb
Mid-Ebb
Mid-Ebb
Mid-Ebb
Mid-Ebb
Mid-Ebb
Mid-Ebb
Mid-Ebb
Mid-Ebb
Mid-Ebb
Mid-Ebb
Mid-Ebb
Mid-Ebb
Mid-Ebb
Mid-Ebb
Mid-Ebb
Mid-Ebb
Mid-Ebb
Mid-Ebb
Mid-Ebb

 | Fine
Fine
Fine
Fine
Fine
Fine
Fine
Fine | ISJ(MI)9 ISJ(MI)9 ISJ(MI)9 ISJ(MI)9 ISJ(MI)1 ISJ(MI)1 <t< td=""><td>16:26:56
16:26:38
16:33:30
16:33:16
16:33:16
16:33:16
16:33:16
16:33:50
15:34:12
15:34:12
15:34:12
15:34:12
15:34:12
15:34:12
15:34:12
15:34:12
15:34:12
15:34:12
15:34:12
15:34:12
15:34:12
15:34:12
15:34:12
15:34:12
15:34:12
15:34:12
15:34:12
15:34:12
15:34:12
15:34:12
15:34:12
15:34:12
15:34:12
15:34:12
15:34:12
15:34:12
15:34:12
15:34:12
15:34:12
15:34:12
15:34:12
15:34:12
15:34:12
15:34:12
15:34:12
15:34:12
15:34:12
15:34:12
15:34:12
15:34:12
15:34:12
15:34:12
15:34:12
15:34:12
15:34:12
15:34:12
15:34:12
15:34:12
15:34:12
15:34:12
15:34:12
15:34:12
15:34:12
15:34:12
15:34:12
15:34:12
15:34:12
15:34:12
15:34:12
15:34:12
15:34:12
15:34:12
15:34:12
15:34:12
15:34:12
15:34:12
15:34:12
15:34:12
15:34:12
15:34:12
15:34:12
15:34:12
15:34:12
15:34:12
15:34:12
15:34:12
15:34:12
15:34:12
15:34:12
15:34:12
15:34:12
15:34:12
15:34:12
15:34:12
15:34:12
15:34:12
15:34:12
15:34:12
15:34:12
15:34:12
15:34:12
15:34:12
15:34:12
15:34:12
15:34:12
15:34:12
15:34:12
15:34:12
15:34:12
15:34:12
15:34:12
15:34:12
15:34:12
15:34:12
15:34:12
15:34:12
15:34:12
15:34:12
15:34:12
15:34:12
15:34:12
15:34:12
15:34:12
15:34:12
15:34:12
15:34:12
15:34:12
15:34:12
15:34:12
15:34:12
15:34:12
15:34:12
15:34:12
15:34:12
15:34:12
15:34:12
15:34:12
15:34:12
15:34:12
15:34:12
15:34:12
15:34:12
15:34:12
15:34:12
15:34:12
15:34:12
15:34:12
15:34:12
15:34:12
15:34:12
15:34:12
15:34:12
15:34:12
15:34:12
15:34:12
15:34:12
15:34:12
15:34:12
15:34:12
15:34:12
15:34:12
15:34:12
15:34:12
15:34:12
15:34:12
15:34:12
15:34:12
15:34:12
15:34:12
15:34:12
15:34:12
15:34:12
15:34:12
15:34:12
15:34:12
15:34:12
15:34:12
15:34:12
15:34:12
15:34:12
15:34:12
15:34:12
15:34:12
15:34:12
15:34:12
15:34:12
15:34:12
15:34:12
15:34:12
15:34:12
15:34:12
15:34:12
15:34:12
15:34:12
15:34:12
15:34:12
15:34:12
15:34:12
15:34:12
15:34:12
15:34:12
15:34:12
15:34:12
15:34:12
15:34:12
15:34:12
15:34:12
15:34:12
15:34:12
15:34:12
15:34:12
15:34:12
15:34:12
15:34:12
15:34:12
15:34:12
15:34:12
15:34:12
15:34:12
15:34:12
15:34:12
15:34:12
15:34:12
15:34:12
15:34:12
15:34:12
15:34:12
15:</td><td>2.5
2.5
1.0
1.0
5.2
9.4
9.4
1.0
1.0
2.3
2.3
1.0
1.0
2.8
2.8
1.0</td><td>Bottom 3 Bottom 3 Surface 1 Surface 1 Middle 2 Middle 2 Bottom 3 Surface 1 Bottom 3 Bottom 3 Bottom 3 Surface 1 Bottom 3 Surface 1 Surface 1 Bottom 3 Bottom 3</td><td>1
2
1
2
1
2
1
2
1
2
1
2
2
1
2
2
1
2
2
1
2
2</td><td>18.27
18.24
18.09
18.12
17.91
17.93
17.93
18.29
18.29
18.27
18.24</td><td>8.08
8.07
8.09
8.10
8.07
8.07
8.07
8.07
8.08
8.08</td><td>32.24
32.24
31.70
31.69
32.85
32.89
32.94
32.97
32.07
32.08</td><td>93.20
92.90
88.00
87.00
87.10
87.30
87.00
94.50</td><td>6.6
6.1
6.1
6.0
6.0
6.0
6.0</td><td>2.7
2.6
2.5
2.4
2.8
2.8
2.8
2.9</td><td>5.1
3.9
3.1
3.4
3.3
3.6
3.9
3.7</td></t<>
 | 16:26:56
16:26:38
16:33:30
16:33:16
16:33:16
16:33:16
16:33:16
16:33:50
15:34:12
15:34:12
15:34:12
15:34:12
15:34:12
15:34:12
15:34:12
15:34:12
15:34:12
15:34:12
15:34:12
15:34:12
15:34:12
15:34:12
15:34:12
15:34:12
15:34:12
15:34:12
15:34:12
15:34:12
15:34:12
15:34:12
15:34:12
15:34:12
15:34:12
15:34:12
15:34:12
15:34:12
15:34:12
15:34:12
15:34:12
15:34:12
15:34:12
15:34:12
15:34:12
15:34:12
15:34:12
15:34:12
15:34:12
15:34:12
15:34:12
15:34:12
15:34:12
15:34:12
15:34:12
15:34:12
15:34:12
15:34:12
15:34:12
15:34:12
15:34:12
15:34:12
15:34:12
15:34:12
15:34:12
15:34:12
15:34:12
15:34:12
15:34:12
15:34:12
15:34:12
15:34:12
15:34:12
15:34:12
15:34:12
15:34:12
15:34:12
15:34:12
15:34:12
15:34:12
15:34:12
15:34:12
15:34:12
15:34:12
15:34:12
15:34:12
15:34:12
15:34:12
15:34:12
15:34:12
15:34:12
15:34:12
15:34:12
15:34:12
15:34:12
15:34:12
15:34:12
15:34:12
15:34:12
15:34:12
15:34:12
15:34:12
15:34:12
15:34:12
15:34:12
15:34:12
15:34:12
15:34:12
15:34:12
15:34:12
15:34:12
15:34:12
15:34:12
15:34:12
15:34:12
15:34:12
15:34:12
15:34:12
15:34:12
15:34:12
15:34:12
15:34:12
15:34:12
15:34:12
15:34:12
15:34:12
15:34:12
15:34:12
15:34:12
15:34:12
15:34:12
15:34:12
15:34:12
15:34:12
15:34:12
15:34:12
15:34:12
15:34:12
15:34:12
15:34:12
15:34:12
15:34:12
15:34:12
15:34:12
15:34:12
15:34:12
15:34:12
15:34:12
15:34:12
15:34:12
15:34:12
15:34:12
15:34:12
15:34:12
15:34:12
15:34:12
15:34:12
15:34:12
15:34:12
15:34:12
15:34:12
15:34:12
15:34:12
15:34:12
15:34:12
15:34:12
15:34:12
15:34:12
15:34:12
15:34:12
15:34:12
15:34:12
15:34:12
15:34:12
15:34:12
15:34:12
15:34:12
15:34:12
15:34:12
15:34:12
15:34:12
15:34:12
15:34:12
15:34:12
15:34:12
15:34:12
15:34:12
15:34:12
15:34:12
15:34:12
15:34:12
15:34:12
15:34:12
15:34:12
15:34:12
15:34:12
15:34:12
15:34:12
15:34:12
15:34:12
15:34:12
15:34:12
15:34:12
15:34:12
15:34:12
15:34:12
15:34:12
15:34:12
15:34:12
15:34:12
15:34:12
15:34:12
15:34:12
15:34:12
15:34:12
15:34:12
15:34:12
15:34:12
15:34:12
15:34:12
15:34:12
15:34:12
15:34:12
15:34:12
15:34:12
15:34:12
15:34:12
15:34:12
15:34:12
15: | 2.5
2.5
1.0
1.0
5.2
9.4
9.4
1.0
1.0
2.3
2.3
1.0
1.0
2.8
2.8
1.0 | Bottom 3 Bottom 3 Surface 1 Surface 1 Middle 2 Middle 2 Bottom 3 Surface 1 Bottom 3 Bottom 3 Bottom 3 Surface 1 Bottom 3 Surface 1 Surface 1 Bottom 3 Bottom 3
 | 1
2
1
2
1
2
1
2
1
2
1
2
2
1
2
2
1
2
2
1
2
2 | 18.27
18.24
18.09
18.12
17.91
17.93
17.93
18.29
18.29
18.27
18.24
 | 8.08
8.07
8.09
8.10
8.07
8.07
8.07
8.07
8.08
8.08 | 32.24
32.24
31.70
31.69
32.85
32.89
32.94
32.97
32.07
32.08 | 93.20
92.90
88.00
87.00
87.10
87.30
87.00
94.50 | 6.6
6.1
6.1
6.0
6.0
6.0
6.0 | 2.7
2.6
2.5
2.4
2.8
2.8
2.8
2.9 | 5.1
3.9
3.1
3.4
3.3
3.6
3.9
3.7
 |
| HKLR HY/20 HKLR HY/20 </td <td><pre>//2011/03 //2011/03</pre></td> <td>2022-03-05
2022-03-05
2022-03-05
2022-03-05
2022-03-05
2022-03-05
2022-03-05
2022-03-05
2022-03-05
2022-03-05
2022-03-05
2022-03-05
2022-03-05
2022-03-05
2022-03-05
2022-03-05
2022-03-05
2022-03-05
2022-03-05
2022-03-05
2022-03-05
2022-03-05
2022-03-05
2022-03-05
2022-03-05
2022-03-05
2022-03-05
2022-03-05
2022-03-05
2022-03-05
2022-03-05
2022-03-05
2022-03-05
2022-03-05
2022-03-05
2022-03-05
2022-03-05
2022-03-05
2022-03-05
2022-03-05
2022-03-05
2022-03-05
2022-03-05
2022-03-05
2022-03-05
2022-03-05
2022-03-05
2022-03-05
2022-03-05
2022-03-05
2022-03-05
2022-03-05
2022-03-05
2022-03-05
2022-03-05
2022-03-05
2022-03-05
2022-03-05
2022-03-05
2022-03-05
2022-03-05
2022-03-05
2022-03-05
2022-03-05
2022-03-05
2022-03-05
2022-03-05
2022-03-05
2022-03-05
2022-03-05
2022-03-05
2022-03-05
2022-03-05
2022-03-05
2022-03-05
2022-03-05
2022-03-05
2022-03-05
2022-03-05
2022-03-05
2022-03-05
2022-03-05
2022-03-05
2022-03-05
2022-03-05
2022-03-05
2022-03-05
2022-03-05
2022-03-05
2022-03-05
2022-03-05
2022-03-05
2022-03-05
2022-03-05
2022-03-05
2022-03-05
2022-03-05
2022-03-05
2022-03-05
2022-03-05
2022-03-05
2022-03-05
2022-03-05
2022-03-05
2022-03-05
2022-03-05
2022-03-05
2022-03-05
2022-03-05
2022-03-05
2022-03-05
2022-03-05
2022-03-05
2022-03-05
2022-03-05
2022-03-05
2022-03-05
2022-03-05
2022-03-05
2022-03-05
2022-03-05
2022-03-05
2022-03-05
2022-03-05
2022-03-05
2022-03-05
2022-03-05
2022-03-05
2022-03-05
2022-03-05
2022-03-05
2022-03-05
2022-03-05
2022-03-05
2022-03-05
2022-03-05
2022-03-05
2022-03-05
2022-03-05
2022-03-05
2022-03-05
2022-03-05
2022-03-05
2022-03-05
2022-03-05
2022-03-05
2022-03-05
2022-03-05
2022-03-05
2022-03-05
2022-03-05
2022-03-05
2022-03-05
2022-03-05
2022-03-05
2022-03-05
2022-03-05
2022-03-05
2022-03-05
2022-03-05
2022-03-05
2022-03-05
2022-03-05
2022-03-05
2022-03-05
2022-03-05
2022-03-05
2022-03-05
2022-03-05
2022-03-05
2022-03-05
2022-03-05
2022-03-05
2022-03-05
2022-03-05
2022-03-05
2022-03-05
2022-03-05
2022-03-05
2022-03-05
202-05
202-05
202-05
202-05
202-05
202-05
202-05
202-05
202-05
202</td> <td>Mid-Ebb
Mid-Ebb
Mid-Ebb
Mid-Ebb
Mid-Ebb
Mid-Ebb
Mid-Ebb
Mid-Ebb
Mid-Ebb
Mid-Ebb
Mid-Ebb
Mid-Ebb
Mid-Ebb
Mid-Ebb
Mid-Ebb
Mid-Ebb
Mid-Ebb
Mid-Ebb
Mid-Ebb
Mid-Ebb
Mid-Ebb
Mid-Ebb
Mid-Ebb
Mid-Ebb
Mid-Ebb</td> <td>Fine
Fine
Fine
Fine
Fine
Fine
Fine
Fine</td> <td>IS10(N) IS10(N) SR4(N3) SR4(N3) SR4(N3) SR4(N3) SR4(N3) SR5(N) SR5(N)</td> <td>$\begin{array}{c} 16:33:30\\ 16:34:14\\ 16:33:16\\ 16:33:16\\ 16:33:05\\ 16:33:05\\ 15:45:12\\ 15:45:12\\ 15:45:12\\ 15:45:11\\ 15:45:14\\ 15:45:14\\ 15:44:42\\ 16:40:45\\ 16:40:45\\ 16:40:36\\ 16:40:18\\ 16:40:18\\ 16:40:18\\ 16:40:23\\ 16:22:54\\ 16:23:20\\ 16:22:54\\ 16:23:20\\ 16:22:42\\ 16:23:20\\ 16:22:42\\ 16:23:20\\$</td> <td>1.0
1.0
5.2
9.4
9.4
1.0
1.0
2.3
2.3
1.0
1.0
2.8
2.8
1.0</td> <td>Surface 1 Surface 1 Middle 2 Middle 2 Bottom 3 Bottom 3 Surface 1 Bottom 3 Bottom 3 Bottom 3 Bottom 3 Surface 1 Surface 1 Bottom 3 Bottom 3</td> <td>1
2
1
2
1
2
1
2
1
2
1
2
1
2
2
1
2</td> <td>18.09
18.12
17.91
17.93
17.93
18.29
18.29
18.27
18.27
18.24</td> <td>8.09
8.10
8.07
8.07
8.07
8.07
8.08
8.08</td> <td>31.70
31.69
32.85
32.89
32.94
32.97
32.07
32.07
32.08</td> <td>88.00
88.60
87.00
87.10
87.30
87.30
94.50</td> <td>6.1
6.0
6.0
6.0
6.0</td> <td>2.5
2.4
2.8
2.8
2.9</td> <td>3.1
3.4
3.3
3.6
3.9
3.7</td>

 | <pre>//2011/03 //2011/03</pre>
 | 2022-03-05
2022-03-05
2022-03-05
2022-03-05
2022-03-05
2022-03-05
2022-03-05
2022-03-05
2022-03-05
2022-03-05
2022-03-05
2022-03-05
2022-03-05
2022-03-05
2022-03-05
2022-03-05
2022-03-05
2022-03-05
2022-03-05
2022-03-05
2022-03-05
2022-03-05
2022-03-05
2022-03-05
2022-03-05
2022-03-05
2022-03-05
2022-03-05
2022-03-05
2022-03-05
2022-03-05
2022-03-05
2022-03-05
2022-03-05
2022-03-05
2022-03-05
2022-03-05
2022-03-05
2022-03-05
2022-03-05
2022-03-05
2022-03-05
2022-03-05
2022-03-05
2022-03-05
2022-03-05
2022-03-05
2022-03-05
2022-03-05
2022-03-05
2022-03-05
2022-03-05
2022-03-05
2022-03-05
2022-03-05
2022-03-05
2022-03-05
2022-03-05
2022-03-05
2022-03-05
2022-03-05
2022-03-05
2022-03-05
2022-03-05
2022-03-05
2022-03-05
2022-03-05
2022-03-05
2022-03-05
2022-03-05
2022-03-05
2022-03-05
2022-03-05
2022-03-05
2022-03-05
2022-03-05
2022-03-05
2022-03-05
2022-03-05
2022-03-05
2022-03-05
2022-03-05
2022-03-05
2022-03-05
2022-03-05
2022-03-05
2022-03-05
2022-03-05
2022-03-05
2022-03-05
2022-03-05
2022-03-05
2022-03-05
2022-03-05
2022-03-05
2022-03-05
2022-03-05
2022-03-05
2022-03-05
2022-03-05
2022-03-05
2022-03-05
2022-03-05
2022-03-05
2022-03-05
2022-03-05
2022-03-05
2022-03-05
2022-03-05
2022-03-05
2022-03-05
2022-03-05
2022-03-05
2022-03-05
2022-03-05
2022-03-05
2022-03-05
2022-03-05
2022-03-05
2022-03-05
2022-03-05
2022-03-05
2022-03-05
2022-03-05
2022-03-05
2022-03-05
2022-03-05
2022-03-05
2022-03-05
2022-03-05
2022-03-05
2022-03-05
2022-03-05
2022-03-05
2022-03-05
2022-03-05
2022-03-05
2022-03-05
2022-03-05
2022-03-05
2022-03-05
2022-03-05
2022-03-05
2022-03-05
2022-03-05
2022-03-05
2022-03-05
2022-03-05
2022-03-05
2022-03-05
2022-03-05
2022-03-05
2022-03-05
2022-03-05
2022-03-05
2022-03-05
2022-03-05
2022-03-05
2022-03-05
2022-03-05
2022-03-05
2022-03-05
2022-03-05
2022-03-05
2022-03-05
2022-03-05
2022-03-05
2022-03-05
2022-03-05
2022-03-05
2022-03-05
2022-03-05
2022-03-05
2022-03-05
2022-03-05
2022-03-05
2022-03-05
2022-03-05
2022-03-05
2022-03-05
202-05
202-05
202-05
202-05
202-05
202-05
202-05
202-05
202-05
202 | Mid-Ebb
Mid-Ebb
Mid-Ebb
Mid-Ebb
Mid-Ebb
Mid-Ebb
Mid-Ebb
Mid-Ebb
Mid-Ebb
Mid-Ebb
Mid-Ebb
Mid-Ebb
Mid-Ebb
Mid-Ebb
Mid-Ebb
Mid-Ebb
Mid-Ebb
Mid-Ebb
Mid-Ebb
Mid-Ebb
Mid-Ebb
Mid-Ebb
Mid-Ebb
Mid-Ebb
Mid-Ebb

 | Fine
Fine
Fine
Fine
Fine
Fine
Fine
Fine | IS10(N) SR4(N3) SR4(N3) SR4(N3) SR4(N3) SR4(N3) SR5(N)
 | $\begin{array}{c} 16:33:30\\ 16:34:14\\ 16:33:16\\ 16:33:16\\ 16:33:05\\ 16:33:05\\ 15:45:12\\ 15:45:12\\ 15:45:12\\ 15:45:11\\ 15:45:14\\ 15:45:14\\ 15:44:42\\ 16:40:45\\ 16:40:45\\ 16:40:36\\ 16:40:18\\ 16:40:18\\ 16:40:18\\ 16:40:23\\ 16:22:54\\ 16:23:20\\ 16:22:54\\ 16:23:20\\ 16:22:42\\ 16:23:20\\ 16:22:42\\ 16:23:20\\$ | 1.0
1.0
5.2
9.4
9.4
1.0
1.0
2.3
2.3
1.0
1.0
2.8
2.8
1.0 | Surface 1 Surface 1 Middle 2 Middle 2 Bottom 3 Bottom 3 Surface 1 Bottom 3 Bottom 3 Bottom 3 Bottom 3 Surface 1 Surface 1 Bottom 3 Bottom 3
 | 1
2
1
2
1
2
1
2
1
2
1
2
1
2
2
1
2 | 18.09
18.12
17.91
17.93
17.93
18.29
18.29
18.27
18.27
18.24
 | 8.09
8.10
8.07
8.07
8.07
8.07
8.08
8.08 | 31.70
31.69
32.85
32.89
32.94
32.97
32.07
32.07
32.08 | 88.00
88.60
87.00
87.10
87.30
87.30
94.50 | 6.1
6.0
6.0
6.0
6.0 | 2.5
2.4
2.8
2.8
2.9 | 3.1
3.4
3.3
3.6
3.9
3.7
 |
| HKLR HY/20
HKLR HX/KNR HY/20
HKLR HY/20
HKLR HX/20
HKLR

 | /2011/03
/2011/03
/2011/03
/2011/03
/2011/03
/2011/03
/2011/03
/2011/03
/2011/03
/2011/03
/2011/03
/2011/03
/2011/03
/2011/03
/2011/03
/2011/03
/2011/03
/2011/03 |
2025-03-05
2025-03-05
2025-03-05
2025-03-05
2025-03-05
2025-03-05
2025-03-05
2025-03-05
2025-03-05
2025-03-05
2025-03-05
2025-03-05
2025-03-05
2025-03-05
2025-03-05
2025-03-05
2025-03-05
2025-03-05
2025-03-05
2025-03-05
2025-03-05
2025-03-05
2025-03-05
2025-03-05
2025-03-05
2025-03-05
2025-03-05
2025-03-05
2025-03-05
2025-03-05
2025-03-05
2025-03-05
2025-03-05
2025-03-05
2025-03-05
2025-03-05
2025-03-05
2025-03-05
2025-03-05
2025-03-05
2025-03-05
2025-03-05
2025-03-05
2025-03-05
2025-03-05
2025-03-05
2025-03-05
2025-03-05
2025-03-05
2025-03-05
2025-03-05
2025-03-05
2025-03-05
2025-03-05
2025-03-05
2025-03-05
2025-03-05
2025-03-05
2025-03-05
2025-03-05
2025-03-05
2025-03-05
2025-03-05
2025-03-05
2025-03-05
2025-03-05
2025-03-05
2025-03-05
2025-03-05
2025-03-05
2025-03-05
2025-03-05
2025-03-05
2025-03-05
2025-03-05
2025-03-05
2025-03-05
2025-03-05
2025-03-05
2025-03-05
2025-03-05
2025-03-05
2025-03-05
2025-03-05
2025-03-05
2025-03-05
2025-03-05
2025-03-05
2025-03-05
2025-03-05
2025-03-05
2025-03-05
2025-03-05
2025-03-05
2025-03-05
2025-03-05
2025-03-05
2025-03-05
2025-03-05
2025-03-05
2025-03-05
2025-03-05
2025-03-05
2025-03-05
2025-03-05
2025-03-05
2025-03-05
2025-03-05
2025-03-05
2025-03-05
2025-03-05
2025-03-05
2025-03-05
2025-03-05
2025-03-05
2025-03-05
2025-03-05
2025-03-05
2025-03-05
2025-03-05
2025-03-05
2025-03-05
2025-03-05
2025-03-05
2025-03-05
2025-03-05
2025-03-05
2025-03-05
2025-03-05
2025-03-05
2025-03-05
2025-03-05
2025-03-05
2025-03-05
2025-03-05
2025-03-05
2025-03-05
2025-03-05
2025-03-05
2025-03-05
2025-03-05
2025-03-05
2025-03-05
2025-03-05
2025-03-05
2025-03-05
2025-03-05
2025-03-05
2025-03-05
2025-03-05
2025-03-05
2025-03-05
2025-03-05
2025-03-05
2025-03-05
2025-03-05
2025-03-05
2025-03-05
2025-03-05
2025-03-05
2025-03-05
2025-03-05
2025-03-05
2025-03-05
2025-03-05
2025-03-05
2025-03-05
2025-03-05
2025-03-05
2025-03-05
2025-03-05
2025-03-05
2025-03-05
2025-03-05
2025-03-05
2025-03-05
2025-03-05
2025-03-05
2025-03-05
2025-03-05
2025-03-05
2025-05
2025-05
2005-05
2005-05
2005-05
2005-05
2005-05 | Mid-Ebb
Mid-Ebb
Mid-Ebb
Mid-Ebb
Mid-Ebb
Mid-Ebb
Mid-Ebb
Mid-Ebb
Mid-Ebb
Mid-Ebb
Mid-Ebb
Mid-Ebb
Mid-Ebb
Mid-Ebb
Mid-Ebb
Mid-Ebb
Mid-Ebb
Mid-Ebb
Mid-Ebb
Mid-Ebb

 | Fine
Fine
Fine
Fine
Fine
Fine
Fine
Fine | IS10(N) IS10(N) IS10(N) IS10(N) IS10(N) SR3(N) SR3(N) SR3(N) SR3(N) SR3(N) SR3(N) SR4(N3) SR5(N)
 | 16:33:16
16:34:00
16:33:05
15:34:50
15:45:12
15:44:54
15:44:54
15:44:54
15:44:54
16:40:28
16:40:28
16:40:36
16:40:31
16:42:32
16:22:54
16:22:54
16:22:20 | 5.2
5.2
9.4
9.4
1.0
1.0
2.3
2.3
1.0
1.0
2.8
2.8
1.0 | Middle 2
Middle 2
Bottom 3
Bottom 3
Surface 1
Bottom 3
Bottom 3
Surface 1
Surface 1
Surface 1
Surface 1
Surface 1
Surface 1
Bottom 3
 | 1
2
1
2
1
2
1
2
1
2
1
2 | 17.91
17.93
17.93
17.93
18.29
18.29
18.27
18.27
 | 8.07
8.07
8.07
8.07
8.08
8.08 | 32.85
32.89
32.94
32.97
32.07
32.08 | 87.00
87.10
87.30
87.00
94.50 | 6.0
6.0
6.0
6.0 | 2.8
2.8
2.9 | 3.3
3.6
3.9
3.7
 |
| HKLR HY/20
HKLR HX/KNN HY/20
HKLR HX/20
HKLR HX/20
HKLR

 | /2011/03
/2011/03
/2011/03
/2011/03
/2011/03
/2011/03
/2011/03
/2011/03
/2011/03
/2011/03
/2011/03
/2011/03
/2011/03
/2011/03
/2011/03
/2011/03
/2011/03 |
2025-03-05
2025-03-05
2025-03-05
2025-03-05
2025-03-05
2025-03-05
2025-03-05
2025-03-05
2025-03-05
2025-03-05
2025-03-05
2025-03-05
2025-03-05
2025-03-05
2025-03-05
2025-03-05
2025-03-05
2025-03-05
2025-03-05
2025-03-05
2025-03-05
2025-03-05
2025-03-05
2025-03-05
2025-03-05
2025-03-05
2025-03-05
2025-03-05
2025-03-05
2025-03-05
2025-03-05
2025-03-05
2025-03-05
2025-03-05
2025-03-05
2025-03-05
2025-03-05
2025-03-05
2025-03-05
2025-03-05
2025-03-05
2025-03-05
2025-03-05
2025-03-05
2025-03-05
2025-03-05
2025-03-05
2025-03-05
2025-03-05
2025-03-05
2025-03-05
2025-03-05
2025-03-05
2025-03-05
2025-03-05
2025-03-05
2025-03-05
2025-03-05
2025-03-05
2025-03-05
2025-03-05
2025-03-05
2025-03-05
2025-03-05
2025-03-05
2025-03-05
2025-03-05
2025-03-05
2025-03-05
2025-03-05
2025-03-05
2025-03-05
2025-03-05
2025-03-05
2025-03-05
2025-03-05
2025-03-05
2025-03-05
2025-03-05
2025-03-05
2025-03-05
2025-03-05
2025-03-05
2025-03-05
2025-03-05
2025-03-05
2025-03-05
2025-03-05
2025-03-05
2025-03-05
2025-03-05
2025-03-05
2025-03-05
2025-03-05
2025-03-05
2025-03-05
2025-03-05
2025-03-05
2025-03-05
2025-03-05
2025-03-05
2025-03-05
2025-03-05
2025-03-05
2025-03-05
2025-03-05
2025-03-05
2025-03-05
2025-03-05
2025-03-05
2025-03-05
2025-03-05
2025-03-05
2025-03-05
2025-03-05
2025-03-05
2025-03-05
2025-03-05
2025-03-05
2025-03-05
2025-03-05
2025-03-05
2025-03-05
2025-03-05
2025-03-05
2025-03-05
2025-03-05
2025-03-05
2025-03-05
2025-03-05
2025-03-05
2025-03-05
2025-03-05
2025-03-05
2025-03-05
2025-03-05
2025-03-05
2025-03-05
2025-03-05
2025-03-05
2025-03-05
2025-03-05
2025-03-05
2025-03-05
2025-03-05
2025-03-05
2025-03-05
2025-03-05
2025-03-05
2025-03-05
2025-03-05
2025-03-05
2025-03-05
2025-03-05
2025-03-05
2025-03-05
2025-03-05
2025-03-05
2025-03-05
2025-03-05
2025-03-05
2025-03-05
2025-03-05
2025-03-05
2025-03-05
2025-03-05
2025-03-05
2025-03-05
2025-03-05
2025-03-05
2025-03-05
2025-03-05
2025-03-05
2025-03-05
2025-03-05
2025-03-05
2025-03-05
2025-03-05
2025-03-05
2025-05
2025-05
2025-05
2025-05
2025-05
2025-05
2025-05
2025-05
2025-05
2025- | Mid-Ebb
Mid-Ebb
Mid-Ebb
Mid-Ebb
Mid-Ebb
Mid-Ebb
Mid-Ebb
Mid-Ebb
Mid-Ebb
Mid-Ebb
Mid-Ebb
Mid-Ebb
Mid-Ebb
Mid-Ebb
Mid-Ebb
Mid-Ebb
Mid-Ebb
Mid-Ebb
Mid-Ebb

 | Fine
Fine
Fine
Fine
Fine
Fine
Fine
Fine | IS10(N) IS10(N) IS10(N) SR3(N) SR3(N) SR3(N) SR3(N) SR4(N3) SR4(N3) SR4(N3) SR4(N3) SR4(N3) SR4(N3) SR4(N3) SR5(N)
 | 16:33:05
16:33:50
15:34:54
15:44:54
15:45:01
15:44:42
16:40:45
16:40:45
16:40:36
16:40:18
16:23:32
16:22:54
16:22:54
16:22:42
16:23:07 | 9.4
9.4
1.0
2.3
2.3
1.0
1.0
2.8
2.8
2.8
1.0 | Bottom 3 Bottom 3 Surface 1 Surface 1 Bottom 3 Bottom 3 Surface 1 Surface 1 Bottom 3 Surface 1 Bottom 3
 | 1
2
1
2
1
2
1
2
1
2 | 17.93
17.93
18.29
18.29
18.27
18.27
18.24
 | 8.07
8.07
8.08
8.08 | 32.94
32.97
32.07
32.08 | 87.30
87.00
94.50 | 6.0
6.0 | 2.9 | 3.9
3.7
 |
| HKLR HY/20
HKLR HX/20
HKLR HX/20
HKLR HY/20
HKLR HX/20
HKLR HX/20

 | /2011/03
//2011/03
//2011/03
//2011/03
//2011/03
//2011/03
//2011/03
//2011/03
//2011/03
//2011/03
//2011/03
//2011/03
//2011/03
//2011/03 | 2025-03-05
2025-03-05
2025-03-05
2025-03-05
2025-03-05
2025-03-05
2025-03-05
2025-03-05
2025-03-05
2025-03-05
2025-03-05
2025-03-05
2025-03-05
2025-03-05
2025-03-05
2025-03-05
2025-03-05
 | Mid-Ebb
Mid-Ebb
Mid-Ebb
Mid-Ebb
Mid-Ebb
Mid-Ebb
Mid-Ebb
Mid-Ebb
Mid-Ebb
Mid-Ebb
Mid-Ebb
Mid-Ebb
Mid-Ebb
Mid-Ebb
Mid-Ebb
Mid-Ebb
Mid-Ebb

 | Fine
Fine
Fine
Fine
Fine
Fine
Fine
Fine | SR3(N) SR3(N) SR3(N) SR3(N) SR4(N3) SR4(N3) SR4(N3) SR4(N3) SR4(N3) SR4(N3) SR4(N3) SR5(N)
 | 15:45:12
15:44:54
15:45:01
15:44:42
16:40:45
16:40:28
16:40:36
16:40:38
16:23:32
16:22:54
16:22:54
16:22:42
16:22:42 | 1.0
1.0
2.3
2.3
1.0
1.0
2.8
2.8
1.0 | Surface 1 Surface 1 Bottom 3 Bottom 3 Surface 1 Surface 1 Bottom 3
 | 1
2
1
2
1
2
2 | 18.29
18.29
18.27
18.24 | 8.08
8.08
 | 32.07
32.08 | 94.50 | | | |
| HKLR HY/20
HKLR HX/K

 | //2011/03
//2011/03
//2011/03
//2011/03
//2011/03
//2011/03
//2011/03
//2011/03
//2011/03
//2011/03
//2011/03
//2011/03 | 2025-03-05
2025-03-05
2025-03-05
2025-03-05
2025-03-05
2025-03-05
2025-03-05
2025-03-05
2025-03-05
2025-03-05
2025-03-05
2025-03-05
2025-03-05
2025-03-05
2025-03-05
 | Mid-Ebb
Mid-Ebb
Mid-Ebb
Mid-Ebb
Mid-Ebb
Mid-Ebb
Mid-Ebb
Mid-Ebb
Mid-Ebb
Mid-Ebb
Mid-Ebb
Mid-Ebb
Mid-Ebb
Mid-Ebb
Mid-Ebb

 | Fine
Fine
Fine
Fine
Fine
Fine
Fine
Fine | SR3(N)
SR4(N3)
SR4(N3)
SR4(N3)
SR4(N3)
SR5(N)
SR5(N)
SR5(N)
SR5(N)
SR5(N)
SR5(N)
SR5(N)
SR5(N)
SR5(N)
SR10A(N)
 | 15:45:01
15:44:42
16:40:45
16:40:28
16:40:28
16:40:28
16:23:32
16:22:54
16:22:54
16:22:54
16:22:42
16:22:42 | 2.3
2.3
1.0
2.8
2.8
1.0 | Bottom 3 Bottom 3 Surface 1 Surface 1 Bottom 3
 | 1
2
1
2 | 18.27
18.24
 | | | | 6.7 | 3.0 | 4.5 |
| HKLR HY/20
HKLR HY/20

 | //2011/03
//2011/03
//2011/03
//2011/03
//2011/03
//2011/03
//2011/03
//2011/03
//2011/03
//2011/03 | 2025-03-05
2025-03-05
2025-03-05
2025-03-05
2025-03-05
2025-03-05
2025-03-05
2025-03-05
2025-03-05
2025-03-05
2025-03-05
2025-03-05
2025-03-05
 | Mid-Ebb
Mid-Ebb
Mid-Ebb
Mid-Ebb
Mid-Ebb
Mid-Ebb
Mid-Ebb
Mid-Ebb
Mid-Ebb
Mid-Ebb
Mid-Ebb
Mid-Ebb
Mid-Ebb
Mid-Ebb

 | Fine
Fine
Fine
Fine
Fine
Fine
Fine
Fine | SR3(N) SR4(N3) SR4(N3) SR4(N3) SR5(N)
 | 16:40:45
16:40:28
16:40:36
16:40:18
16:23:32
16:22:54
16:23:20
16:22:42
16:23:07 | 1.0
1.0
2.8
2.8
1.0 | Bottom 3
Surface 1
Surface 1
Bottom 3
 | 1 2 | 18.24 | 0.00
 | 32.13 | 93.80
93.20 | 6.7
6.6 | 2.7
2.8 | 3.3
4.4 |
| HKLR HY/20
HKLR HY/20

 | //2011/03
//2011/03
//2011/03
//2011/03
//2011/03
//2011/03
//2011/03
//2011/03
//2011/03
//2011/03 | 2025-03-05
2025-03-05
2025-03-05
2025-03-05
2025-03-05
2025-03-05
2025-03-05
2025-03-05
2025-03-05
2025-03-05
2025-03-05
2025-03-05
 | Mid-Ebb
Mid-Ebb
Mid-Ebb
Mid-Ebb
Mid-Ebb
Mid-Ebb
Mid-Ebb
Mid-Ebb
Mid-Ebb
Mid-Ebb
Mid-Ebb
Mid-Ebb

 | Fine
Fine
Fine
Fine
Fine
Fine
Fine
Fine | SR4(N3) SR4(N3) SR4(N3) SR5(N)
 | 16:40:28
16:40:36
16:40:18
16:23:32
16:22:54
16:23:20
16:22:42
16:23:07 | 1.0
2.8
2.8
1.0 | Surface 1
Bottom 3
 | 2 | | 8.08
8.11
 | 32.19
32.08 | 92.20
92.10 | 6.4
6.5 | 2.9
2.5 | 3.6
3.8 |
| HKLR HY/20
HKLR HY/20

 | //2011/03
//2011/03
//2011/03
//2011/03
//2011/03
//2011/03
//2011/03
//2011/03 | 2025-03-05
2025-03-05
2025-03-05
2025-03-05
2025-03-05
2025-03-05
2025-03-05
2025-03-05
2025-03-05
2025-03-05
2025-03-05
 | Mid-Ebb
Mid-Ebb
Mid-Ebb
Mid-Ebb
Mid-Ebb
Mid-Ebb
Mid-Ebb
Mid-Ebb
Mid-Ebb
Mid-Ebb
Mid-Ebb

 | Fine
Fine
Fine
Fine
Fine
Fine
Fine
Fine | SR4(N3) SR5(N)
 | 16:40:18
16:23:32
16:22:54
16:23:20
16:22:42
16:23:07 | 2.8
1.0 |
 | 1 | 18.26
18.24 | 8.10
8.09 |
32.09 | 91.70 | 6.5
6.5 | 2.6 | 4.4 |
| HKLR HY/20
HKLR HY/20

 | //2011/03
//2011/03
//2011/03
//2011/03
//2011/03
//2011/03 | 2025-03-05
2025-03-05
2025-03-05
2025-03-05
2025-03-05
2025-03-05
2025-03-05
2025-03-05
 | Mid-Ebb
Mid-Ebb
Mid-Ebb
Mid-Ebb
Mid-Ebb
Mid-Ebb
Mid-Ebb
Mid-Ebb
Mid-Ebb

 | Fine
Fine
Fine
Fine
Fine
Fine
Fine
Fine | SR5(N) SR5(N) SR5(N) SR5(N) SR5(N) SR5(N) SR5(N) SR5(N) SR10A(N)
 | 16:22:54
16:23:20
16:22:42
16:23:07 | | Surface 1
 | 2 | 18.24 18.00 18.10
 | 8.08 | 32.26
31.66 | 90.70
89.10 | 6.4 | 2.8 | 4.3 |
| HKLR HY/20
HKLR HX/20
HKLR HY/20
HKLR HX/20
HKLR HX/20
HKLR HX/20
HKLR HX/20
HKLR HX/20
HKLR HY/20
HKLR HX/20

 | //2011/03
//2011/03
//2011/03
//2011/03
//2011/03 | 2025-03-05
2025-03-05
2025-03-05
2025-03-05
2025-03-05
2025-03-05
 | Mid-Ebb
Mid-Ebb
Mid-Ebb
Mid-Ebb
Mid-Ebb
Mid-Ebb
Mid-Ebb
Mid-Ebb

 | Fine
Fine
Fine
Fine
Fine
Fine | SR5(N)
SR5(N)
SR5(N)
SR10A(N)
 | 16:22:42
16:23:07 | | Surface 1
 | 2 | 18.08
 | 8.10 | 31.69 | 88.80 | 6.1 | 2.2 | 4.8 |
| HKLR HY/20
HKLR HY/20

 | //2011/03
//2011/03
//2011/03 | 2025-03-05
2025-03-05
2025-03-05
2025-03-05
 | Mid-Ebb
Mid-Ebb
Mid-Ebb
Mid-Ebb
Mid-Ebb
Mid-Ebb

 | Fine
Fine
Fine
Fine | SR5(N)
SR10A(N)
 | | 4.7 | Middle 2
Middle 2
 | 2 | 17.94
17.93
 | 8.07
8.08 | 32.71 32.69 | 87.30
87.50 | 6.0 | 2.5 | 2.7 |
| HKLB HY/20
HKLB HY/20

 | /2011/03 | 2025-03-05
2025-03-05
 | Mid-Ebb
Mid-Ebb
Mid-Ebb
Mid-Ebb

 | Fine
Fine |
 | 16:22:30 | 8.3
8.3 | Bottom 3
Bottom 3
 | 1 2 | 17.94
17.92
 | 8.07
8.08 | 32.99
33.00 | 87.70
87.90 | 6.0
6.1 | 3.1
3.0 | 4.6
3.6 |
| HKLR HY/20
HKLR HY/20

 | //2011/03 |
 | Mid-Ebb
Mid-Ebb

 | |
 | 17:29:39
17:28:53 | 1.0 | Surface 1
Surface 1
 | 1 2 | 18.01
18.04
 | 8.10
8.11 | 32.74
32.70 | 89.80
89.40 | 6.2
6.2 | 2.2
2.1 | 4.0 |
| HKLR HY/20
HKLR HY/20

 | /2011/03 | 2025-03-05
 |

 | | SR10A(N)
SR10A(N)
 | 17:29:20
17:28:36 | 6.6
6.6 | Middle 2
Middle 2
 | 1 2 | 17.84
17.81
 | 8.09
8.10 | 33.70
33.79 | 86.50
87.20 | 5.9
6.0 | 2.4 2.5 | 4.6 |
| HKLR HY/20
HKLR HY/20

 | //2011/03
//2011/03 | 2025-03-05
2025-03-05
 | Mid-Ebb

 | Fine | SR10A(N)
SR10A(N)
 | 17:28:24
17:29:10 | 12.1
12.1 | Bottom 3
Bottom 3
 | 1 2 | 17.82
17.86
 | 8.11
8.09 | 33.86
33.75 | 87.10
86.90 | 6.0
6.0 | 2.7 | 5.6
4.6 |
| HKLR HY/20
HKLR HY/20

 | //2011/03 | 2025-03-05
2025-03-05
 | Mid-Ebb
Mid-Ebb

 | Fine | SR10B(N2)
SR10B(N2)
 | 17:39:34
17:40:11 | 1.0
1.0 | Surface 1
Surface 1
 | 1 2 | 18.04
18.03
 | 8.10
8.10 | 32.78
32.82 | 87.90
88.10 | 6.0
6.1 | 2.0 | 4.0 |
| HKLR HY/20
HKLR HY/20

 | //2011/03 | 2025-03-05
2025-03-05
 | Mid-Ebb
Mid-Ebb

 | Fine | SR10B(N2)
SR10B(N2)
 | 17:39:22
17:39:59 | 3.6
3.6 | Middle 2
Middle 2
 | 1 2 | 17.92
17.92
 | 8.09
8.09 | 33.35
33.31 | 86.90
87.00 | 6.0
6.0 | 2.2
2.3 | 4.6
3.6 |
| HKLR HY/20
HKLR HY/20

 | /2011/03 | 2025-03-05
2025-03-05
 | Mid-Ebb
Mid-Ebb

 | Fine | SR10B(N2)
SR10B(N2)
 | 17:39:11
17:39:47 | 6.2
6.2 | Bottom 3
Bottom 3
 | 1 | 17.90
17.93
 | 8.09
8.09 | 33.59
33.53 | 87.00
87.10 | 6.0
6.0 | 2.6
2.6 | 4.1
3.8 |
| HKLR HY/20
HKLR HY/20

 | /2011/03 | 2025-03-05
2025-03-05
 | Mid-Ebb
Mid-Ebb

 | Fine | CS2(A)
CS2(A)
 | 15:30:07 | 1.0 | Surface 1
Surface 1
 | 1 2 | 18.03
18.06
 | 8.11
8.11 | 31.79
31.73 | 92.50 | 6.4
6.4 | 2.1 2.0 | 4.5 |
| HKLR HY/20
HKLR HY/20

 | /2011/03 | 2025-03-05
 | Mid-Ebb

 | Fine | CS2(A)
 | 15:30:28 | 3.3 | Middle 2
 | 1 | 17.93
 | 8.09 | 32.67 | 89.60 | 6.2 | 2.5 | 4.3 |
| HKLR HY/20
HKLR HY/20

 | /2011/03 | 2025-03-05
2025-03-05
 | Mid-Ebb
Mid-Ebb

 | Fine | CS2(A)
CS2(A)
 | 15:29:57
15:29:46 | 3.3
5.6 | Middle 2
Bottom 3
 | 2 | 17.91
17.91
 | 8.10
8.11 | 32.66
32.90 | 90.20
89.80 | 6.3
6.2 | 2.6
2.9 | 4.2 |
| HKLR HY/20
HKLR HY/20

 | /2011/03 | 2025-03-05
2025-03-05
 | Mid-Ebb
Mid-Ebb

 | Fine | CS2(A)
CS(Mf)5
 | 15:30:19
17:31:13 | 5.6
1.0 | Bottom 3
Surface 1
 | 2 | 17.94
18.26
 | 8.09
8.08 | 32.87
32.19 | 89.80
88.50 | 6.2
6.3 | 2.9
2.2 | 4.9
4.6 |
| HKLB HY/20
HKLB HY/20

 | //2011/03
//2011/03 | 2025-03-05
2025-03-05
 | Mid-Ebb
Mid-Ebb

 | Fine | CS(Mf)5
CS(Mf)5
 | 17:31:55
17:31:40 | 1.0
6.3 | Surface 1
Middle 2
 | 2 | 18.25
17.87
 | 8.08
8.04 | 32.21
33.31 | 88.90
86.10 | 6.3
6.1 | 2.1
2.4 | 3.8 4.1 |
| HKLR HY/20 HKLR HY/20 </td <td>//2011/03
//2011/03</td> <td>2025-03-05
2025-03-05</td> <td>Mid-Ebb
Mid-Ebb</td> <td>Fine</td> <td>CS(Mf)5
CS(Mf)5</td> <td>17:30:59
17:31:30</td> <td>6.3
11.6</td> <td>Middle 2
Bottom 3</td> <td>2</td> <td>17.86
17.86</td> <td>8.05
8.06</td> <td>33.31
33.10</td> <td>86.20
85.00</td> <td>6.1
6.0</td> <td>2.4 2.6</td> <td>3.8
4.2</td>

 | //2011/03
//2011/03
 | 2025-03-05
2025-03-05 | Mid-Ebb
Mid-Ebb

 | Fine | CS(Mf)5
CS(Mf)5
 | 17:30:59
17:31:30 | 6.3
11.6 | Middle 2
Bottom 3
 | 2 | 17.86
17.86
 | 8.05
8.06 | 33.31
33.10 | 86.20
85.00 | 6.1
6.0 | 2.4 2.6 | 3.8
4.2
 |
| HKLR HY/20 HKLR HY/20 </td <td>//2011/03</td> <td>2025-03-05
2025-03-05</td> <td>Mid-Ebb
Mid-Flood</td> <td>Fine</td> <td>CS(Mf)5
IS5</td> <td>17:30:47
10:13:40</td> <td>11.6
1.0</td> <td>Bottom 3
Surface 1</td> <td>2</td> <td>17.81
18.13</td> <td>8.05
8.08</td> <td>33.51
32.17</td> <td>84.80
88.70</td> <td>6.0
6.1</td> <td>2.6
2.5</td> <td>3.2
3.9</td>

 | //2011/03
 | 2025-03-05
2025-03-05 | Mid-Ebb
Mid-Flood

 | Fine | CS(Mf)5
IS5
 | 17:30:47
10:13:40 | 11.6
1.0 | Bottom 3
Surface 1
 | 2 | 17.81
18.13
 | 8.05
8.08 | 33.51
32.17 | 84.80
88.70 | 6.0
6.1 | 2.6
2.5 | 3.2
3.9
 |
| HKLR HY/20

 | //2011/03
//2011/03
 | 2025-03-05
2025-03-05 | Mid-Flood
Mid-Flood

 | Fine | IS5
IS5
 | 10:12:55
10:13:27 | 1.0
4.2 | Surface 1
Middle 2
 | 2 | 18.15
17.86
 | 8.09
8.05 | 32.17
33.02 | 89.70
86.20 | 6.2
6.0 | 2.4
2.8 | 3.7
4.6
 |
| HKLR HY/20

 | /2011/03
 | 2025-03-05
2025-03-05 | Mid-Flood
Mid-Flood

 | Fine | IS5
IS5
 | 10:12:42
10:13:10 | 4.2 | Middle 2
Bottom 3
 | 2 | 17.87
17.83
 | 8.06
8.05 | 33.04
33.20 | 86.00
85.00 | 5.9
5.9 | 2.8
3.0 | 4.4
 |
| HKLR HY/20

 | /2011/03
 | 2025-03-05 | Mid-Flood
Mid-Flood

 | Fine | ISS
IS(Mf)6
 | 10:12:32 | 7.3 | Bottom 3
Surface 1
 | 2 | 17.84 18.17
 | 8.06 | 33.21
32.10 | 85.00
91.40 | 5.9 | 3.1 2.3 | 5.0
 |
| HKLR HY/20

 | /2011/03
//2011/03
 | 2025-03-05 2025-03-05 | Mid-Flood
Mid-Flood

 | Fine | IS(Mf)6
IS(Mf)6
 | 10:03:21 | 1.0
 | Surface 1
Bottom 3 | 2 | 18.15 18.13
 | 8.08 | 32.10
32.26 | 91.10
90.80 | 6.3 | 2.3 | 5.1
 |
| HKLR HY/20

 | /2011/03
 | 2025-03-05 | Mid-Flood
Mid-Flood

 | Fine | IS(Mf)6
 | 10:03:28 | 2.2
 | Bottom 3 | 2 | 18.10
 | 8.10 | 32.30 | 90.90 | 6.3
6.3 | 2.6 | 3.9
 |
| HKLR HY/20

 | //2011/03
 | 2025-03-05 | Mid-Flood

 | Fine
Fine | IS7
IS7
 | 09:53:58
09:53:42 | 1.0
 | Surface 1
Surface 1 | 1 2 | 18.18
18.15
 | 8.10
8.10 | 32.08
32.11 | 91.10
90.60 | 6.3
6.2 | 2.4 2.4 | 3.5
 |
| HKLR HY/20

 | /2011/03
 | 2025-03-05
2025-03-05 | Mid-Flood
Mid-Flood

 | Fine | IS7
IS7
 | 09:53:50
09:53:33 | 2.3
 | Bottom 3
Bottom 3 | 1 | 18.13
18.10
 | 8.10
8.09 | 32.25
32.27 | 90.40
90.40 | 6.2
6.2 | 2.7 | 3.4
4.1
 |
| HKLR HY/20

 | /2011/03
//2011/03
 | 2025-03-05
2025-03-05 | Mid-Flood
Mid-Flood

 | Fine
Fine | IS8(N)
IS8(N)
 | 09:21:28
09:20:49 | 1.0
1.0
 | Surface 1
Surface 1 | 1 2 | 18.13
18.14
 | 8.10
8.10 | 32.02
32.01 | 90.70
90.20 | 6.3
6.2 | 2.7
2.8 | 4.2
3.2
 |
| HKLR HY/20
HKLR HY/20
HKLR HY/20

 | //2011/03
//2011/03
 | 2025-03-05
2025-03-05 | Mid-Flood
Mid-Flood

 | Fine | IS8(N)
IS8(N)
 | 09:20:57
09:20:38 | 3.0
3.0
 | Bottom 3
Bottom 3 | 1 2 | 18.07
18.03
 | 8.07
8.09 | 32.40
32.44 | 89.60
89.20 | 6.2
6.2 | 3.0
3.1
 | 3.2
3.6 |
| HKLR HY/20
HKLR HY/20

 | //2011/03
 | 2025-03-05
2025-03-05 | Mid-Flood
Mid-Flood

 | Fine
Fine | IS(Mf)9
IS(Mf)9
 | 09:44:32
09:44:15 | 1.0
1.0
 | Surface 1
Surface 1 | 1 2 | 18.18
18.17
 | 8.08
8.09 | 32.04
32.05 | 90.80
90.20 | 6.3
6.2 | 2.5
2.6
 | 4.6
3.4 |
|

 | ,00
 | 2025-03-05
2025-03-05 | Mid-Flood
Mid-Flood

 | Fine | IS(Mf)9
IS(Mf)9
 | 09:44:22
09:44:05 | 2.5
2.5
 | Bottom 3
Bottom 3 | 1 2 | 18.13
18.08
 | 8.09
8.09 | 32.27
32.30 | 89.90
89.40 | 6.2
6.2 | 3.0
2.9
 | 3.3
2.8 |
|

 | /2011/03
 | 2025-03-05
2025-03-05 | Mid-Flood
Mid-Flood

 | Fine | IS10(N)
IS10(N)
 | 09:42:28
09:41:47 | 1.0
 | Surface 1
Surface 1 | 1 2 | 18.00
 | 8.10
8.10 | 32.13
32.14 | 89.20
89.20 | 6.2
6.2 | 2.2
 | 4.8 |
| HKLR HY/20

 | /2011/03
 | 2025-03-05 2025-03-05 | Mid-Flood
Mid-Flood

 | Fine | IS10(N)
IS10(N)
 | 09:42:12 09:41:31 | 5.3
 | Middle 2
Middle 2 | 1 2 | 17.86
 | 8.08
8.08 | 33.08
33.07 | 87.00
87.30 | 6.0
6.0 | 2.5
 | 5.0 |
| HKLR HY/20

 | //2011/03
//2011/03
//2011/03
//2011/03
//2011/03
 | 2025-03-05 | Mid-Flood

 | Fine | IS10(N)
 | 09:42:03 | 9.6
 | Bottom 3 | 1 | 17.88
 | 8.08 | 33.15 | 87.20 | 6.0 | 3.0
 | 4.9 |
| HKLR HY/20

 | //2011/03
//2011/03
//2011/03
//2011/03
//2011/03
//2011/03
 | | Mid-Flood
Mid-Flood

 | Fine
Fine | IS10(N)
SR3(N)
 | 09:41:22 | 9.6
 | Bottom 3
Surface 1 | 2 | 17.86
18.17
 | 8.08
8.08 | 33.18
32.14 | 87.20
90.50 | 6.0
6.2 | 2.9
 | 4.4 |
| HKLR HY/20

 | //2011/03
//2011/03
//2011/03
//2011/03
//2011/03
//2011/03
//2011/03
//2011/03
 | 2025-03-05
2025-03-05
2025-03-05 | Mid-Flood
Mid-Flood

 | Fine
Fine | SR3(N)
SR3(N)
 | 10:26:47
10:26:55 | 1.0
2.3
 | Surface 1
Bottom 3 | 2 | 18.17
18.14
 | 8.08
8.08 | 32.16
32.27 | 89.70
89.70 | 6.2
6.2 | 2.5
 | 4.3 |
| HKLR HY/20

 | //2011/03
//2011/03
//2011/03
//2011/03
//2011/03
//2011/03
//2011/03
//2011/03
//2011/03
//2011/03
 | 2025-03-05
2025-03-05
2025-03-05 | Mid-Flood
Mid-Flood

 | Fine
Fine | SR3(N)
SR4(N3)
 | 10:26:38
09:30:10 | 2.3
 | Bottom 3
Surface 1 | 2 | 18.10
18.12
 | 8.07
8.09 | 32.32
32.02 | 88.70
89.60 | 6.1
6.2 | 2.8
2.6
 | 4.7
4.8 |
| HKLR HY/20

 | //2011/03
//2011/03
//2011/03
//2011/03
//2011/03
//2011/03
//2011/03
//2011/03
//2011/03
//2011/03
//2011/03
 | 2025-03-05
2025-03-05
2025-03-05
2025-03-05
2025-03-05 | Mid-Flood

 | Fine | SR4(N3)
SR4(N3)
 | 09:30:29
09:30:18 | 1.0
2.9
 | Surface 1
Bottom 3 | 2 | 18.14
18.06
 | 8.09
8.06 | 32.03
32.41 | 89.20
88.70 | 6.2
6.1 | 2.6
2.9
 | 3.8
3.7 |
| HKLR HY/20

 | 7/2011/03
7/2011/03
7/2011/03
7/2011/03
7/2011/03
7/2011/03
7/2011/03
7/2011/03
7/2011/03
7/2011/03
7/2011/03
7/2011/03
7/2011/03
 | 2025-03-05
2025-03-05
2025-03-05
2025-03-05
2025-03-05
2025-03-05
2025-03-05 | Mid-Flood

 | Fine | SR4(N3)
SR5(N)
 | 09:29:59
09:53:27 | 2.9
1
 | Bottom 3
Surface 1 | 2 | 18.03
17.96
 | 8.06
8.10 | 32.43
32.15 | 89.20
88.00 | 6.2
6.1 | 2.9
2.1
 | 4.0
4.6 |
|

 | /2011/03
/2011/03
/2011/03
/2011/03
/2011/03
/2011/03
/2011/03
/2011/03
/2011/03
/2011/03
/2011/03
/2011/03
/2011/03
/2011/03
/2011/03
/2011/03
 | 2025-03-05
2025-03-05
2025-03-05
2025-03-05
2025-03-05
2025-03-05
2025-03-05
2025-03-05
2025-03-05 | Mid-Flood
Mid-Flood

 | | SR5(N)
SR5(N)
 | 09:52:42
09:53:13 | 1
4.7
 | Surface 1
Middle 2 | 2 | 17.98
17.88
 | 8.10
8.09 | 32.20
32.96 | 88.00
86.80 | 6.1
6.0 | 2.1 2.4
 | 3.8
3.8 |
| HKLR HY/20

 | 72011/03
72011/03
72011/03
72011/03
72011/03
72011/03
72011/03
72011/03
72011/03
72011/03
72011/03
72011/03
72011/03
72011/03
72011/03
72011/03
 | 2025-03-05
2025-03-05
2025-03-05
2025-03-05
2025-03-05
2025-03-05
2025-03-05
2025-03-05 | Mid-Flood

 | Fine | SR5(N)
SR5(N)
 | 09:52:29
09:52:17 | 4.7
 | Middle 2
Bottom 3 | 2 | 17.88
 | 8.08 | 32.99
33.18 | 86.70
87.00 | 6.0
6.0 | 2.4
 | 3.6 |
| HKLR HY/20

 | /2011/03
/2011/03
/2011/03
/2011/03
/2011/03
/2011/03
/2011/03
/2011/03
/2011/03
/2011/03
/2011/03
/2011/03
/2011/03
/2011/03
/2011/03
/2011/03
/2011/03
/2011/03
 | 2025-03-05
2025-03-05
2025-03-05
2025-03-05
2025-03-05
2025-03-05
2025-03-05
2025-03-05
2025-03-05
2025-03-05
2025-03-05 | Mid-Flood
Mid-Flood
Mid-Flood
Mid-Flood
Mid-Flood

 | Fine
Fine |
 | 09:53:01
08:51:49 | 8.4
 | Bottom 3
Surface 1 | 2 | 17.88 18.06
 | 8.07 | 33.14
32.32 | 87.00
87.20
87.60 | 6.0
6.0 | 2.9
 | 3.2 |
| HKLR HY/20

 | /2011/03
/2011/03
/2011/03
/2011/03
/2011/03
/2011/03
/2011/03
/2011/03
/2011/03
/2011/03
/2011/03
/2011/03
/2011/03
/2011/03
/2011/03
/2011/03
/2011/03
/2011/03
/2011/03
 | 2025-03-05
2025-03-05
2025-03-05
2025-03-05
2025-03-05
2025-03-05
2025-03-05
2025-03-05
2025-03-05
2025-03-05
2025-03-05
2025-03-05
2025-03-05 | Mid-Flood
Mid-Flood
Mid-Flood
Mid-Flood
Mid-Flood
Mid-Flood
Mid-Flood

 | Fine
Fine
Fine
Fine | SR5(N)
 | | 1
 | Surface 1 | 2 | 18.07
 | 8.09 | 32.34 | 87.70 | 6.1 | 2.0
 | 3.8 |
| HKLR HY/20

 | /2011/03
/2011/03
/2011/03
/2011/03
/2011/03
/2011/03
/2011/03
/2011/03
/2011/03
/2011/03
/2011/03
/2011/03
/2011/03
/2011/03
/2011/03
/2011/03
/2011/03
/2011/03
/2011/03
/2011/03
 | 2025-03-05
2025-03-05
2025-03-05
2025-03-05
2025-03-05
2025-03-05
2025-03-05
2025-03-05
2025-03-05
2025-03-05
2025-03-05
2025-03-05
2025-03-05
2025-03-05
2025-03-05 | Mid-Flood
Mid-Flood
Mid-Flood
Mid-Flood
Mid-Flood
Mid-Flood
Mid-Flood
Mid-Flood

 | Fine
Fine
Fine
Fine
Fine
Fine | SR5(N)
SR10A(N)
SR10A(N)
 | 08:51:06 | 6.7
6.7
 | Middle 2 | 1 | 17.87
 | 8.07
8.07 | 33.24 | 86.20 | 5.9 | 2.2
 | 3.6 |
| HKLR HY/20

 | /2011/03
/2011/03
/2011/03
/2011/03
/2011/03
/2011/03
/2011/03
/2011/03
/2011/03
/2011/03
/2011/03
/2011/03
/2011/03
/2011/03
/2011/03
/2011/03
/2011/03
/2011/03
/2011/03
/2011/03
/2011/03
 | 2025-03-05
2025-03-05
2025-03-05
2025-03-05
2025-03-05
2025-03-05
2025-03-05
2025-03-05
2025-03-05
2025-03-05
2025-03-05
2025-03-05
2025-03-05
2025-03-05
2025-03-05
2025-03-05
2025-03-05
2025-03-05
2025-03-05
2025-03-05
2025-03-05
2025-03-05
2025-03-05
2025-03-05
2025-03-05
2025-03-05
2025-03-05
2025-03-05
2025-03-05
2025-03-05
2025-03-05
2025-03-05
2025-03-05
2025-03-05
2025-03-05
2025-03-05
2025-03-05
2025-03-05
2025-03-05
2025-03-05
2025-03-05
2025-03-05
2025-03-05
2025-03-05
2025-03-05
2025-03-05
2025-03-05
2025-03-05
2025-03-05
2025-03-05
2025-03-05
2025-03-05
2025-03-05
2025-03-05
2025-03-05
2025-03-05
2025-03-05
2025-03-05
2025-03-05
2025-03-05
2025-03-05
2025-03-05
2025-03-05
2025-03-05
2025-03-05
2025-03-05
2025-03-05
2025-03-05
2025-03-05
2025-03-05
2025-03-05
2025-03-05
2025-03-05
2025-03-05
2025-03-05
2025-03-05
2025-03-05
2025-03-05
2025-03-05
2025-03-05
2025-03-05
2025-03-05
2025-03-05
2025-03-05
2025-03-05
2025-03-05
2025-03-05
2025-03-05
2025-03-05
2025-03-05
2025-03-05
2025-03-05
2025-03-05
2025-03-05
2025-03-05
2025-03-05
2025-03-05
2025-03-05
2025-03-05
2025-03-05
2025-03-05
2025-03-05
2025-03-05
2025-03-05
2025-03-05
2025-03-05
2025-03-05
2025-03-05
2025-03-05
2025-03-05
2025-03-05
2025-03-05
2025-03-05
2025-03-05
2025-03-05
2025-03-05
2025-03-05
2025-03-05
2025-03-05
2025-03-05
2025-03-05
2025-03-05
2025-03-05
2025-03-05
2025-03-05
2025-03-05
2025-03-05
2025-03-05
2025-03-05
2025-03-05
2025-03-05
2025-03-05
2025-03-05
2025-03-05
2025-03-05
2025-03-05
2025-03-05
2025-03-05
2025-03-05
2025-03-05
2025-03-05
2025-03-05
2025-03-05
2025-03-05
2025-03-05
2025-03-05
2025-03-05
2025-03-05
2025-03-05
2025-03-05
2025-03-05
2025-03-05
2025-03-05
2025-03-05
2025-03-05
2025-03-05
2025-03-05
2025-03-05
2025-03-05
2025-03-05
2025-03-05
2025-03-05
2025-03-05
2025-03-05
2025-03-05
2025-03-05
2025-03-05
2025-03-05
2025-03-05
2025-03-05
2025-03-05
2025-03-05
2025-03-05
2025-03-05
2025-03-05
2025-03-05
2025-03-05
2025-03-05
2025-03-05
2025-03-05
2025-03-05
2025-03-05
2025-03-05
2025-03-05
2025-05
2025-05
2005-0 | Mid-Flood
Mid-Flood
Mid-Flood
Mid-Flood
Mid-Flood
Mid-Flood
Mid-Flood
Mid-Flood
Mid-Flood
Mid-Flood

 | Fine
Fine
Fine
Fine
Fine
Fine
Fine
Fine | SR5(N)
SR10A(N)
SR10A(N)
SR10A(N)
SR10A(N)
 | 08:50:49
08:51:32 |
 | Middle 2 | 2 | 17.87
 | | 33.24 | 85.80 | 5.9 | 2.2
 | 3.2 |
| HKLR HY/20

 | /2011/03
/2011/03
/2011/03
/2011/03
/2011/03
/2011/03
/2011/03
/2011/03
/2011/03
/2011/03
/2011/03
/2011/03
/2011/03
/2011/03
/2011/03
/2011/03
/2011/03
/2011/03
/2011/03
/2011/03
/2011/03
/2011/03
/2011/03
 | 2025-03-05
2025-03-05
2025-03-05
2025-03-05
2025-03-05
2025-03-05
2025-03-05
2025-03-05
2025-03-05
2025-03-05
2025-03-05
2025-03-05
2025-03-05
2025-03-05
2025-03-05
2025-03-05
2025-03-05
2025-03-05
2025-03-05
2025-03-05
2025-03-05
2025-03-05
2025-03-05
2025-03-05
2025-03-05
2025-03-05
2025-03-05
2025-03-05
2025-03-05
2025-03-05
2025-03-05
2025-03-05
2025-03-05
2025-03-05
2025-03-05
2025-03-05
2025-03-05
2025-03-05
2025-03-05
2025-03-05
2025-03-05
2025-03-05
2025-03-05
2025-03-05
2025-03-05
2025-03-05
2025-03-05
2025-03-05
2025-03-05
2025-03-05
2025-03-05
2025-03-05
2025-03-05
2025-03-05
2025-03-05
2025-03-05
2025-03-05
2025-03-05
2025-03-05
2025-03-05
2025-03-05
2025-03-05
2025-03-05
2025-03-05
2025-03-05
2025-03-05
2025-03-05
2025-03-05
2025-03-05
2025-03-05
2025-03-05
2025-03-05
2025-03-05
2025-03-05
2025-03-05
2025-03-05
2025-03-05
2025-03-05
2025-03-05
2025-03-05
2025-03-05
2025-03-05
2025-03-05
2025-03-05
2025-03-05
2025-03-05
2025-03-05
2025-03-05
2025-03-05
2025-03-05
2025-03-05
2025-03-05
2025-03-05
2025-03-05
2025-03-05
2025-03-05
2025-03-05
2025-03-05
2025-03-05
2025-03-05
2025-03-05
2025-03-05
2025-03-05
2025-03-05
2025-03-05
2025-03-05
2025-03-05
2025-03-05
2025-03-05
2025-03-05
2025-03-05
2025-03-05
2025-03-05
2025-03-05
2025-03-05
2025-03-05
2025-03-05
2025-03-05
2025-03-05
2025-03-05
2025-03-05
2025-03-05
2025-03-05
2025-03-05
2025-03-05
2025-03-05
2025-03-05
2025-03-05
2025-03-05
2025-03-05
2025-03-05
2025-03-05
2025-03-05
2025-03-05
2025-03-05
2025-03-05
2025-03-05
2025-03-05
2025-03-05
2025-03-05
2025-03-05
2025-03-05
2025-03-05
2025-03-05
2025-03-05
2025-03-05
2025-03-05
2025-03-05
2025-03-05
2025-03-05
2025-03-05
2025-03-05
2025-03-05
2025-03-05
2025-03-05
2025-03-05
2025-03-05
2025-03-05
2025-03-05
2025-03-05
2025-03-05
2025-03-05
2025-03-05
2025-03-05
2025-03-05
2025-03-05
2025-03-05
2025-03-05
2025-03-05
2025-03-05
2025-03-05
2025-03-05
2025-03-05
2025-03-05
2025-03-05
2025-03-05
2025-03-05
2025-03-05
2025-03-05
2025-03-05
2025-03-05
2025-05
2025-05
2005-05
2005-05
2005-05
2005-05
2005-05 | Mid-Flood
Mid-Flood
Mid-Flood
Mid-Flood
Mid-Flood
Mid-Flood
Mid-Flood
Mid-Flood
Mid-Flood
Mid-Flood
Mid-Flood
Mid-Flood

 | Fine
Fine
Fine
Fine
Fine
Fine
Fine
Fine | SR5(N) SR10A(N) SR10A(N) SR10A(N) SR10A(N) SR10A(N) SR10A(N) SR10A(N) SR10A(N) SR10A(N)
 | 08:50:49
08:51:32
08:50:38
08:51:21 | 12.3
12.3
 | Bottom 3
Bottom 3 | 1 2 | 17.90
17.92
 | 8.07
8.07 | 33.43
33.47 | 86.20
86.20 | 5.9
5.9 | 2.2
2.8
2.8
 | 3.2
3.2
4.4 |
| HKLR HY/20
HKLR HY/20

 | /2011/03
/2011/03
/2011/03
/2011/03
/2011/03
/2011/03
/2011/03
/2011/03
/2011/03
/2011/03
/2011/03
/2011/03
/2011/03
/2011/03
/2011/03
/2011/03
/2011/03
/2011/03
/2011/03
/2011/03
/2011/03
/2011/03
/2011/03
/2011/03
/2011/03
/2011/03
/2011/03
/2011/03
 | 2025-03-05
2025-03-05
2025-03-05
2025-03-05
2025-03-05
2025-03-05
2025-03-05
2025-03-05
2025-03-05
2025-03-05
2025-03-05
2025-03-05
2025-03-05
2025-03-05
2025-03-05
2025-03-05
2025-03-05
2025-03-05
2025-03-05
2025-03-05
2025-03-05
2025-03-05
2025-03-05
2025-03-05
2025-03-05
2025-03-05
2025-03-05
2025-03-05
2025-03-05
2025-03-05
2025-03-05
2025-03-05
2025-03-05
2025-03-05
2025-03-05
2025-03-05
2025-03-05
2025-03-05
2025-03-05
2025-03-05
2025-03-05
2025-03-05
2025-03-05
2025-03-05
2025-03-05
2025-03-05
2025-03-05
2025-03-05
2025-03-05
2025-03-05
2025-03-05
2025-03-05
2025-03-05
2025-03-05
2025-03-05
2025-03-05
2025-03-05
2025-03-05
2025-03-05
2025-03-05
2025-03-05
2025-03-05
2025-03-05
2025-03-05
2025-03-05
2025-03-05
2025-03-05
2025-03-05
2025-03-05
2025-03-05
2025-03-05
2025-03-05
2025-03-05
2025-03-05
2025-03-05
2025-03-05
2025-03-05
2025-03-05
2025-03-05
2025-03-05
2025-03-05
2025-03-05
2025-03-05
2025-03-05
2025-03-05
2025-03-05
2025-03-05
2025-03-05
2025-03-05
2025-03-05
2025-03-05
2025-03-05
2025-03-05
2025-03-05
2025-03-05
2025-03-05
2025-03-05
2025-03-05
2025-03-05
2025-03-05
2025-03-05
2025-03-05
2025-03-05
2025-03-05
2025-03-05
2025-03-05
2025-03-05
2025-03-05
2025-03-05
2025-03-05
2025-03-05
2025-03-05
2025-03-05
2025-03-05
2025-03-05
2025-03-05
2025-03-05
2025-03-05
2025-03-05
2025-03-05
2025-03-05
2025-03-05
2025-03-05
2025-03-05
2025-03-05
2025-03-05
2025-03-05
2025-03-05
2025-03-05
2025-03-05
2025-03-05
2025-03-05
2025-03-05
2025-03-05
2025-03-05
2025-03-05
2025-03-05
2025-03-05
2025-03-05
2025-03-05
2025-03-05
2025-03-05
2025-03-05
2025-03-05
2025-03-05
2025-03-05
2025-03-05
2025-03-05
2025-03-05
2025-03-05
2025-03-05
2025-03-05
2025-03-05
2025-03-05
2025-03-05
2025-03-05
2025-03-05
2025-03-05
2025-03-05
2025-03-05
2025-03-05
2025-03-05
2025-03-05
2025-03-05
2025-03-05
2025-03-05
2025-03-05
2025-03-05
2025-03-05
2025-03-05
2025-03-05
2025-03-05
2025-03-05
2025-03-05
2025-03-05
2025-03-05
2025-03-05
2025-03-05
2025-03-05
2025-05
2025-05
2025-05
2025-05
2025-05
2025-05
2025-05
2025-05
2025-05
2025- | Mid-Flood
Mid-Flood
Mid-Flood
Mid-Flood
Mid-Flood
Mid-Flood
Mid-Flood
Mid-Flood
Mid-Flood
Mid-Flood
Mid-Flood
Mid-Flood

 | Fine
Fine
Fine
Fine
Fine
Fine
Fine
Fine | SR5(N) SR10A(N) SR10A(N) SR10A(N) SR10A(N) SR10A(N) SR10A(N) SR10A(N)
 | 08:50:49
08:51:32
08:50:38
08:51:21
08:41:51
08:41:09 | 12.3
 | Bottom 3 | 1 | 17.90
 | 8.07 | 33.43 | 86.20 | 5.9 | 2.2
2.8
 | 3.2
3.2 |

Project	Works	Date (yyyy-mm-dd)	Tide	Weather Condition	Station	Time	Depth, m	Level	Level_Code	Replicate	Temperature, °C	pН	Salinity, ppt	DO, %	DO, mg/L	Turbidity, NTU	SS, mg/L
HKLR	HY/2011/03 HY/2011/03	2025-03-05 2025-03-05	Mid-Flood Mid-Flood	Fine	SR10B(N2) SR10B(N2)	08:41:24	6.4 6.4	Bottom	3	1	17.95 17.85	8.07 8.06	33.28 33.32	87.60 87.50	6.0 6.0	2.6	3.8
HKLR	HY/2011/03 HY/2011/03	2025-03-05 2025-03-05	Mid-Flood Mid-Flood	Fine	CS2(A) CS2(A)	10:51:20	1	Surface	1	1 2	17.96	8.11 8.11	32.14 32.12	89.00 89.10	6.2	2.5	2.9
HKLR	HY/2011/03 HY/2011/03	2025-03-05 2025-03-05	Mid-Flood Mid-Flood	Fine	CS2(A) CS2(A)	10:51:06	3.4 3.4	Middle	2	1 2	17.89	8.10 8.10	32.78	88.10 88.00	6.1 6.1	2.7	3.0 3.2
HKLR	HY/2011/03 HY/2011/03 HY/2011/03	2025-03-05 2025-03-05 2025-03-05	Mid-Flood Mid-Flood	Fine	CS2(A)	10:50:56	5.7	Bottom	3	1	17.90	8.09 8.10	32.99 33.02	88.00 88.10	6.1 6.1	3.1 3.0	3.2
HKLR	HY/2011/03 HY/2011/03 HY/2011/03	2025-03-05	Mid-Flood	Fine	CS2(A) CS(Mf)5	08:37:06	1.0	Bottom Surface	1	1	18.13	8.06	32.11	89.10	6.2	2.2	3.0
HKLR	HY/2011/03	2025-03-05 2025-03-05	Mid-Flood Mid-Flood	Fine	CS(Mf)5 CS(Mf)5	08:37:53 08:37:35	1.0 6.3	Surface Middle	1 2 2	2	18.15 17.81	8.08 8.07	32.08 33.23	90.00 86.60	6.2 6.0	2.1 2.4	3.0 2.8
HKLR	HY/2011/03 HY/2011/03	2025-03-05 2025-03-05	Mid-Flood Mid-Flood	Fine	CS(Mf)5 CS(Mf)5	08:36:50 08:36:38	6.3 11.5	Middle Bottom	3	2	17.81 17.81	8.06 8.05	33.22 33.34	86.90 85.20	6.0 5.9	2.4 2.7	3.2 3.9
HKLR	HY/2011/03 HY/2011/03	2025-03-05 2025-03-07	Mid-Flood Mid-Ebb	Fine Cloudy	CS(Mf)5 IS5	08:37:23 18:22:26	11.5 1.0	Bottom Surface	3	2	17.82 18.03	8.06 7.96	33.40 30.85	84.50 89.80	5.8 5.8	2.8 3.4	3.2 2.1
HKLR	HY/2011/03 HY/2011/03	2025-03-07 2025-03-07	Mid-Ebb Mid-Ebb	Cloudy Cloudy	155 155	18:23:11 18:22:16	1.0 4.1	Surface Middle	2	2	18.03 18.00	7.96 7.98	30.92 31.36	90.40 89.10	5.9 5.8	3.5 3.5	2.4 1.6
HKLR	HY/2011/03 HY/2011/03	2025-03-07 2025-03-07	Mid-Ebb Mid-Ebb	Cloudy Cloudy	IS5 IS5	18:22:51 18:21:59	4.1 7.2	Middle Bottom	2	2	17.96 18.05	7.95 7.97	30.81 31.35	90.10 89.00	5.8 5.8	3.5 3.6	1.9 2.8
HKLR	HY/2011/03 HY/2011/03	2025-03-07 2025-03-07	Mid-Ebb Mid-Ebb	Cloudy Cloudy	IS5 IS(Mf)6	18:22:40 18:32:02	7.2	Bottom Surface	3	2	17.73 18.03	7.96 7.94	31.31 30.80	90.10 91.20	5.9 5.9	3.5 3.4	3.4 2.3
HKLR HKLR	HY/2011/03 HY/2011/03	2025-03-07 2025-03-07	Mid-Ebb Mid-Ebb	Cloudy Cloudy	IS(Mf)6 IS(Mf)6	18:32:25 18:31:45	1.0 2.0	Surface Bottom	1 3	2	18.02 18.00	7.94 7.93	30.85 31.33	91.00 91.00	5.9 5.9	3.5 3.4	3.1 2.2
HKLR HKLR	HY/2011/03 HY/2011/03	2025-03-07 2025-03-07	Mid-Ebb Mid-Ebb	Cloudy Cloudy	IS(Mf)6 IS7	18:32:14 18:43:41	2.0	Bottom Surface	3	2	17.97 17.95	7.93 7.93	31.01 30.80	90.90 89.80	5.9 5.8	3.4 3.4	3.2 3.9
HKLR HKLR	HY/2011/03 HY/2011/03	2025-03-07 2025-03-07	Mid-Ebb Mid-Ebb	Cloudy Cloudy	1S7 1S7	18:43:56 18:43:25	1.0 2.0	Surface Bottom	1 3	2	17.95 17.81	7.93 7.93	30.79 31.03	90.10 89.70	5.8 5.8	3.4 3.4	2.9 1.9
HKLR HKLR	HY/2011/03 HY/2011/03	2025-03-07 2025-03-07	Mid-Ebb Mid-Ebb	Cloudy Cloudy	IS7 IS8(N)	18:43:49 19:16:27	2.0 1.0	Bottom Surface	3	2	17.85 18.05	7.93 7.98	31.00 30.95	89.40 90.40	5.8 5.8	3.5 3.4	1.6 2.2
HKLR HKLR	HY/2011/03 HY/2011/03	2025-03-07 2025-03-07	Mid-Ebb Mid-Ebb	Cloudy	IS8(N) IS8(N)	19:16:51 19:16:10	1.0	Surface Bottom	1	2	18.06 17.98	7.98 7.97	30.96 31.16	90.20 90.20	5.8 5.8	3.5 3.4	3.4 3.8
HKLR	HY/2011/03 HY/2011/03	2025-03-07 2025-03-07	Mid-Ebb Mid-Ebb	Cloudy Cloudy	IS8(N) IS(Mf)9	19:16:39 18:56:16	2.8	Bottom Surface	3	2	18.01 17.99	7.98 7.96	31.22 30.92	90.10 90.80	5.8 5.9	3.4 3.4	4.4 2.6
HKLR HKLR	HY/2011/03 HY/2011/03	2025-03-07 2025-03-07	Mid-Ebb Mid-Ebb	Cloudy Cloudy	IS(Mf)9 IS(Mf)9	18:56:54 18:56:06	1.0	Surface Bottom	1 3	2	18.06	7.97	30.88 31.16	91.00 91.00	5.9	3.4	2.5
HKLR	HY/2011/03 HY/2011/03 HY/2011/03	2025-03-07 2025-03-07 2025-03-07	Mid-Ebb Mid-Ebb	Cloudy Fine	IS(MI)9 IS(Mf)9 IS10(N)	18:56:24 19:45:28	2.6	Bottom Surface	3	2	17.89 18.00	7.96	31.15 31.94	90.90 89.20	5.9	3.5	3.9
HKLR	HY/2011/03 HY/2011/03 HY/2011/03	2025-03-07 2025-03-07 2025-03-07	Mid-Ebb Mid-Ebb	Fine Fine	IS10(N) IS10(N)	19:45:28 19:46:12 19:45:15	1.0	Surface Middle	1 2	2	18.00 18.02 17.85	8.09 8.09 8.07	31.94 31.92 32.78	89.20 89.70 88.30	6.1 6.2 6.1	2.3 2.2 2.6	3.6 3.0
HKLR	HY/2011/03 HY/2011/03 HY/2011/03	2025-03-07 2025-03-07 2025-03-07	Mid-Ebb Mid-Ebb	Fine Fine	IS10(N) IS10(N) IS10(N)	19:45:58 19:45:03	5.3 5.3 9.6	Middle	2 3	2	17.85 17.85 17.85	8.07 8.07 8.07	32.78 32.78 32.89	88.00 88.00	6.0 6.0	2.6	3.0 3.1 2.4
HKLR	HY/2011/03	2025-03-07	Mid-Ebb	Fine	IS10(N)	19:45:45	9.6	Bottom	3	1 2 1	17.86	8.07	32.86	87.70	6.0	2.8	2.7
HKLR	HY/2011/03 HY/2011/03	2025-03-07 2025-03-07	Mid-Ebb Mid-Ebb	Cloudy Cloudy	SR3(N) SR3(N)	18:11:28 18:11:51	1.0	Surface Surface	1	2	17.94 17.94	7.96	30.78 30.78	88.80 88.80	5.8	3.4 3.4	3.3 4.1
HKLR	HY/2011/03 HY/2011/03	2025-03-07 2025-03-07	Mid-Ebb Mid-Ebb	Cloudy Cloudy	SR3(N) SR3(N)	18:11:12 18:11:35	2.0	Bottom	3	1 2	17.87 17.91	7.95 7.96	30.95 31.04	88.40 89.40	5.7 5.8	3.4 3.4	3.4 2.2
HKLR	HY/2011/03 HY/2011/03	2025-03-07 2025-03-07	Mid-Ebb Mid-Ebb	Cloudy Cloudy	SR4(N3) SR4(N3)	19:07:04 19:07:35	1.0	Surface Surface	1	1 2	17.99 17.98	7.94	30.84 30.84	91.10 90.90	5.9 5.9	3.5 3.5	3.3 2.2
HKLR	HY/2011/03 HY/2011/03	2025-03-07 2025-03-07	Mid-Ebb Mid-Ebb	Cloudy Cloudy	SR4(N3) SR4(N3)	19:06:43 19:07:14	2.8 2.8	Bottom Bottom	3	1	17.96 17.93	7.94 7.94	30.99 31.03	91.00 91.10	5.9 5.9	3.5 3.4	3.0 2.0
HKLR HKLR	HY/2011/03 HY/2011/03	2025-03-07 2025-03-07	Mid-Ebb Mid-Ebb	Fine	SR5(N) SR5(N)	19:35:52 19:35:12	1.0 1.0	Surface Surface	1 1	1 2	18.02 17.99	8.08 8.09	31.91 31.93	90.20 89.90	6.2 6.2	2.0 2.0	2.1 2.5
HKLR HKLR	HY/2011/03 HY/2011/03	2025-03-07 2025-03-07	Mid-Ebb Mid-Ebb	Fine	SR5(N) SR5(N)	19:35:38 19:34:58	4.8 4.8	Middle Middle	2	1 2	17.87 17.86	8.07 8.08	32.69 32.69	88.70 89.00	6.1 6.1	2.3 2.4	1.8 1.6
HKLR HKLR	HY/2011/03 HY/2011/03	2025-03-07 2025-03-07	Mid-Ebb Mid-Ebb	Fine	SR5(N) SR5(N)	19:35:26 19:34:46	8.6 8.6	Bottom Bottom	3	1 2	17.86 17.85	8.07 8.08	32.90 32.91	88.50 88.70	6.1 6.1	2.8	2.6 2.5
HKLR HKLR	HY/2011/03 HY/2011/03	2025-03-07 2025-03-07	Mid-Ebb Mid-Ebb	Fine Fine	SR10A(N) SR10A(N)	20:39:15 20:40:01	1.0	Surface Surface	1	1 2	18.05 18.04	8.09 8.08	32.70 32.72	90.40 90.50	6.2 6.2	2.2 2.2	2.7
HKLR HKLR	HY/2011/03 HY/2011/03	2025-03-07 2025-03-07	Mid-Ebb Mid-Ebb	Fine Fine	SR10A(N) SR10A(N)	20:38:58 20:39:42	6.5 6.5	Middle Middle	2	1 2	17.86 17.88	8.08 8.07	33.53 33.47	88.30 87.20	6.0 5.9	2.5	2.4 3.2
HKLR	HY/2011/03 HY/2011/03	2025-03-07 2025-03-07	Mid-Ebb Mid-Ebb	Fine	SR10A(N) SR10A(N)	20:38:45 20:39:31	12.0 12.0	Bottom Bottom	3	1 2	17.87 17.90	8.09 8.08	33.57 33.51	87.70 87.20	6.0 5.9	2.6 2.6	2.0 2.5
HKLR HKLR	HY/2011/03 HY/2011/03	2025-03-07 2025-03-07	Mid-Ebb Mid-Ebb	Fine	SR10B(N2) SR10B(N2)	20:50:13 20:50:51	1.0 1.0	Surface Surface	1	1 2	18.05 18.05	8.09 8.09	32.76 32.78	88.40 88.60	6.0 6.0	2.0 2.1	2.5 3.2
HKLR	HY/2011/03 HY/2011/03	2025-03-07 2025-03-07	Mid-Ebb Mid-Ebb	Fine	SR10B(N2) SR10B(N2)	20:50:01 20:50:39	3.7 3.7	Middle Middle	2	1	17.94 17.94	8.08 8.08	33.19 33.15	87.30 87.30	5.9 5.9	2.2	2.2
HKLR	HY/2011/03 HY/2011/03	2025-03-07 2025-03-07	Mid-Ebb Mid-Ebb	Fine	SR10B(N2) SR10B(N2)	20:49:50 20:50:26	6.4 6.4	Bottom Bottom	3	1 2	17.93	8.08	33.40 33.36	87.60 87.50	6.0 6.0	2.5	1.8
HKLR	HY/2011/03 HY/2011/03	2025-03-07 2025-03-07	Mid-Ebb Mid-Ebb	Fine	CS2(A) CS2(A)	18:39:00 18:39:33	1.0	Surface Surface	1	1 2	17.91	8.10 8.09	31.94 31.90	93.00 92.60	6.4 6.4	2.3	2.8
HKLR	HY/2011/03 HY/2011/03 HY/2011/03	2025-03-07 2025-03-07 2025-03-07	Mid-Ebb Mid-Ebb	Fine	CS2(A) CS2(A) CS2(A)	18:39:22 18:38:51	3.4	Middle	2	1 2	17.95	8.09	32.58 32.58	90.30 90.90	6.2	2.7	3.4
HKLR	HY/2011/03 HY/2011/03 HY/2011/03	2025-03-07 2025-03-07 2025-03-07	Mid-Ebb Mid-Ebb	Fine	CS2(A) CS2(A)	18:38:40 18:39:12	5.7	Bottom	3	1 2	17.81 17.81 17.83	8.10	32.81 32.74	90.40 90.20	6.2	2.9 3.0	2.6
HKLR	HY/2011/03 HY/2011/03 HY/2011/03	2025-03-07 2025-03-07 2025-03-07	Mid-Ebb Mid-Ebb	Cloudy	CS(Mf)5 CS(Mf)5	19:59:55 20:00:37	1.0	Surface	1	1 2	17.95 18.02	7.95	30.80 30.93	88.30 88.50	5.7	3.5	4.6
HKLR	HY/2011/03	2025-03-07	Mid-Ebb	Cloudy Cloudy	CS(Mf)5	19:59:38	5.8	Surface Middle	1 2	1	17.75	7.94	31.40	88.20	5.7	3.4	4.8
HKLR	HY/2011/03 HY/2011/03	2025-03-07 2025-03-07	Mid-Ebb Mid-Ebb	Cloudy Cloudy	CS(Mf)5 CS(Mf)5	20:00:23 19:59:19	5.8 10.6	Middle Bottom	2	2	17.77 17.73	7.94 7.94	31.41 31.34	87.90 87.90	5.7 5.7	3.4 3.4	3.8 3.7
HKLR	HY/2011/03 HY/2011/03	2025-03-07 2025-03-07	Mid-Ebb Mid-Flood	Cloudy Cloudy	CS(Mf)5 IS5	20:00:05 06:38:59	10.6	Bottom Surface	3	2	17.74 17.87	7.94 7.96	31.39 30.65	87.50 92.50	5.7 6.0	3.5 3.4	3.2 4.2
HKLR	HY/2011/03 HY/2011/03	2025-03-07 2025-03-07	Mid-Flood Mid-Flood	Cloudy Cloudy	IS5 IS5	06:39:44	1.0	Surface Middle	2	2	17.99 18.01	7.97	30.79 31.24	92.90 91.50	6.0 6.0	3.3 3.4	4.6 3.3
HKLR	HY/2011/03 HY/2011/03	2025-03-07 2025-03-07	Mid-Flood Mid-Flood	Cloudy Cloudy	IS5 IS5	06:39:23 06:38:21	4.2 7.4	Middle Bottom	2	2	17.99 17.73	7.96 7.96	31.25 31.29	92.80 91.00	6.0 5.9	3.4 3.4	2.4 4.0
HKLR	HY/2011/03 HY/2011/03	2025-03-07 2025-03-07	Mid-Flood Mid-Flood	Cloudy Cloudy	IS5 IS(Mf)6	06:39:11 06:29:08	7.4 1.0	Bottom Surface	3	2	17.91 17.98	7.96 8.00	31.29 30.65	92.70 90.30	6.0 5.9	3.4 3.5	3.0 5.0
HKLR	HY/2011/03 HY/2011/03	2025-03-07 2025-03-07	Mid-Flood Mid-Flood	Cloudy Cloudy	IS(Mf)6 IS(Mf)6	06:29:31 06:28:55	1.0 2.2	Surface Bottom	1 3	2	18.00 17.89	8.00 7.99	30.64 30.97	90.30 89.90	5.9 5.9	3.6 3.6	4.1 4.8
HKLR HKLR	HY/2011/03 HY/2011/03	2025-03-07 2025-03-07	Mid-Flood Mid-Flood	Cloudy Cloudy	IS(Mf)6 IS7	06:29:21 06:19:58	2.2	Bottom Surface	3	2	17.93 18.06	8.00 7.97	30.92 30.79	90.20 90.90	5.9 5.9	3.5 3.4	4.4 2.6
HKLR	HY/2011/03 HY/2011/03	2025-03-07 2025-03-07	Mid-Flood Mid-Flood	Cloudy Cloudy	IS7 IS7	06:20:25 06:19:34	1.0 2.0	Surface Bottom	1 3	2	18.05 17.99	7.97 7.96	30.71 31.04	90.70 90.80	5.9 5.9	3.4 3.4	2.2 2.8
HKLR HKLR	HY/2011/03 HY/2011/03	2025-03-07 2025-03-07	Mid-Flood Mid-Flood	Cloudy Cloudy	IS7 IS8(N)	06:20:08 05:48:02	2.0 1.0	Bottom Surface	3	2	17.99 17.75	7.96 7.98	31.00 30.63	90.50 89.80	5.9 5.8	3.4 3.4	2.8 3.5
HKLR	HY/2011/03 HY/2011/03	2025-03-07 2025-03-07	Mid-Flood Mid-Flood	Cloudy Cloudy	IS8(N) IS8(N)	05:48:28 05:47:46	1.0 2.8	Surface Bottom	1 3	2	17.76 17.77	7.98 7.97	30.64 30.83	89.70 89.70	5.8 5.8	3.5 3.4	2.6 3.2
HKLR	HY/2011/03 HY/2011/03	2025-03-07 2025-03-07	Mid-Flood Mid-Flood	Cloudy Cloudy	IS8(N) IS(Mf)9	05:48:12 06:10:02	2.8 1.0	Bottom Surface	3	2	17.95 18.07	7.97 7.95	30.89 30.68	89.50 89.70	5.8 5.8	3.4 3.6	3.2 2.2
HKLR HKLR	HY/2011/03 HY/2011/03	2025-03-07 2025-03-07	Mid-Flood Mid-Flood	Cloudy Cloudy	IS(Mf)9 IS(Mf)9	06:10:25 06:09:38	1.0 2.6	Surface Bottom	1 3	2	18.09 17.96	7.95 7.94	30.66 31.00	89.70 88.90	5.8 5.8	3.5 3.6	3.2 2.4
HKLR	HY/2011/03 HY/2011/03	2025-03-07 2025-03-07	Mid-Flood Mid-Flood	Cloudy Fine	IS(Mf)9 IS10(N)	06:10:12 06:16:31	2.6	Bottom Surface	3	2	17.96	7.94 8.09	31.01 32.15	89.90 90.60	5.9	3.5	2.6
HKLR	HY/2011/03 HY/2011/03	2025-03-07 2025-03-07	Mid-Flood Mid-Flood	Fine	IS10(N) IS10(N)	06:15:50 06:15:33	1.0	Surface Middle	1 2	2	17.86	8.09 8.07	32.19 32.89	90.90 88.90	6.3 6.1	2.3	2.2
HKLR	HY/2011/03 HY/2011/03 HY/2011/03	2025-03-07 2025-03-07 2025-03-07	Mid-Flood Mid-Flood	Fine	IS10(N) IS10(N)	06:16:14	5.4	Middle Bottom	2	2	17.76	8.07 8.07	32.91 32.95	88.60 88.50	6.1 6.1	2.6	1.8
HKLR	HY/2011/03 HY/2011/03 HY/2011/03	2025-03-07 2025-03-07 2025-03-07	Mid-Flood Mid-Flood	Fine Cloudy	IS10(N) SR3(N)	06:15:24 06:49:41	9.7	Bottom Surface	3	2	17.76	8.08	32.95 32.97 30.75	88.70 90.70	6.1	3.0 3.4	2.3
HKLR	HY/2011/03 HY/2011/03 HY/2011/03	2025-03-07 2025-03-07 2025-03-07	Mid-Flood Mid-Flood	Cloudy Cloudy Cloudy	SR3(N) SR3(N)	06:50:13 06:49:10	1.0	Surface Bottom	1 3	2	17.72	7.96	30.75 30.71 31.03	91.00 90.60	5.9	3.5	3.5
HKLR	HY/2011/03	2025-03-07	Mid-Flood	Cloudy	SR3(N)	06:49:54	2.0 2.0 1.0	Bottom	3	1 2 1	17.94	7.97	30.86	90.30	5.9	3.5 3.4 3.4	3.0
HKLR	HY/2011/03 HY/2011/03	2025-03-07 2025-03-07	Mid-Flood Mid-Flood	Cloudy Cloudy	SR4(N3) SR4(N3)	05:59:02	1.0	Surface Surface	1	2	17.89 17.94	7.99 7.99	30.73 30.70	89.90 89.70	5.8	3.5	3.2 2.6
HKLR	HY/2011/03 HY/2011/03	2025-03-07 2025-03-07	Mid-Flood Mid-Flood	Cloudy Cloudy	SR4(N3) SR4(N3)	05:58:47 05:59:12	2.6	Bottom Bottom	3	1 2	17.82	7.98 7.98	31.01 30.96	89.90 89.60	5.8 5.8	3.4 3.4	3.0 2.5
HKLR	HY/2011/03 HY/2011/03	2025-03-07 2025-03-07	Mid-Flood Mid-Flood	Fine	SR5(N) SR5(N)	06:26:51 06:26:05	1	Surface Surface	1	1	17.88 17.89	8.09 8.09	32.17 32.20	89.30 89.30	6.1 6.1	2.4	3.4 2.2
HKLR	HY/2011/03 HY/2011/03	2025-03-07 2025-03-07	Mid-Flood Mid-Flood	Fine	SR5(N) SR5(N)	06:26:36 06:25:50	4.9 4.9	Middle	2	1	17.77 17.78	8.08 8.07	32.80 32.83	88.10 87.80	6.1 6.0	2.7	3.0 2.4
HKLR HKLR	HY/2011/03 HY/2011/03	2025-03-07 2025-03-07	Mid-Flood Mid-Flood	Fine	SR5(N) SR5(N)	06:25:38 06:26:24	8.7 8.7	Bottom Bottom	3	1 2	17.76 17.77	8.07 8.07	32.98 32.95	87.80 88.10	6.0 6.1	2.8 3.0	2.5 2.0
HKLR HKLR	HY/2011/03 HY/2011/03	2025-03-07 2025-03-07	Mid-Flood Mid-Flood	Fine Fine	SR10A(N) SR10A(N)	05:23:05 05:23:51	1	Surface Surface	1	1 2	18.04 18.04	8.07 8.07	32.44 32.44	88.70 88.80	6.1 6.1	2.2 2.1	2.8 2.2
HKLR	HY/2011/03	2025-03-07	Mid-Flood	Fine	SR10A(N)	05:22:47	6.6	Middle	2	1	17.87	8.06	33.21	87.30	6.0	2.5	2.8

Norm Norm <th< th=""><th></th><th></th><th></th><th></th><th></th><th></th><th>_</th><th></th><th></th><th></th><th></th><th></th><th></th><th></th><th></th><th></th><th></th><th>-</th></th<>							_											-
Desc. Desc. <th< td=""><td></td><td></td><td>DO, mg/L 5.9</td><td></td><td>Salinity, ppt 33.21</td><td>pH 8.06</td><td>Temperature, °C 17.87</td><td>Replicate 2</td><td>Level_Code 2</td><td>Level Middle</td><td>Depth, m 6.6</td><td>Time 05:23:33</td><td>Station SR10A(N)</td><td>Weather Condition Fine</td><td>Tide Mid-Flood</td><td>Date (yyyy-mm-dd) 2025-03-07</td><td>Works HY/2011/03</td><td>Project HKLR</td></th<>			DO, mg/L 5.9		Salinity, ppt 33.21	pH 8.06	Temperature, °C 17.87	Replicate 2	Level_Code 2	Level Middle	Depth, m 6.6	Time 05:23:33	Station SR10A(N)	Weather Condition Fine	Tide Mid-Flood	Date (yyyy-mm-dd) 2025-03-07	Works HY/2011/03	Project HKLR
bit bit <td>2.4 2.6</td> <td>2.4</td> <td>6.1</td> <td>88.80</td> <td>32.95</td> <td>8.06</td> <td>17.93</td> <td>2</td> <td>2</td> <td>Middle</td> <td>3.8</td> <td>05:12:39</td> <td>SR10B(N2)</td> <td>Fine</td> <td>Mid-Flood</td> <td>2025-03-07</td> <td>HY/2011/03</td> <td>HKLR</td>	2.4 2.6	2.4	6.1	88.80	32.95	8.06	17.93	2	2	Middle	3.8	05:12:39	SR10B(N2)	Fine	Mid-Flood	2025-03-07	HY/2011/03	HKLR
Image Decked Decked <thdecked< th=""> <thdecked< th=""> <thdecked< td="" th<=""><td></td><td></td><td></td><td></td><td></td><td></td><td></td><td></td><td></td><td></td><td></td><td></td><td>SR10B(N2) SR10B(N2)</td><td></td><td></td><td></td><td></td><td></td></thdecked<></thdecked<></thdecked<>													SR10B(N2) SR10B(N2)					
max max <td>2.5 5.9</td> <td>2.5</td> <td>6.2</td> <td>90.00</td> <td>32.13</td> <td>8.10</td> <td>17.85</td> <td>1</td> <td>1</td> <td>Surface</td> <td>1</td> <td>07:18:41</td> <td>CS2(A)</td> <td>Fine</td> <td>Mid-Flood</td> <td>2025-03-07</td> <td>HY/2011/03</td> <td>HKLR</td>	2.5 5.9	2.5	6.2	90.00	32.13	8.10	17.85	1	1	Surface	1	07:18:41	CS2(A)	Fine	Mid-Flood	2025-03-07	HY/2011/03	HKLR
Image Deck Deck <thdeck< th=""> Deck Deck <th< td=""><td>3.1 3.6</td><td>3.1</td><td>6.1</td><td>89.20</td><td>32.61</td><td>8.10</td><td>17.77</td><td></td><td>2</td><td>Middle</td><td>3.3</td><td>07:17:48</td><td>CS2(A)</td><td>Fine</td><td>Mid-Flood</td><td>2025-03-07</td><td>HY/2011/03</td><td>HKLR</td></th<></thdeck<>	3.1 3.6	3.1	6.1	89.20	32.61	8.10	17.77		2	Middle	3.3	07:17:48	CS2(A)	Fine	Mid-Flood	2025-03-07	HY/2011/03	HKLR
No. No. <td></td>																		
Norm Norm <th< td=""><td>3.4 2.3</td><td>3.4</td><td>5.9</td><td>91.10</td><td></td><td>7.98</td><td>17.94</td><td>1</td><td>1</td><td>Surface</td><td>1.0</td><td>05:04:03</td><td>CS(Mf)5</td><td>Cloudy</td><td>Mid-Flood</td><td>2025-03-07</td><td>HY/2011/03</td><td></td></th<>	3.4 2.3	3.4	5.9	91.10		7.98	17.94	1	1	Surface	1.0	05:04:03	CS(Mf)5	Cloudy	Mid-Flood	2025-03-07	HY/2011/03	
Name Name Name Control Contro Contro Control </td <td></td>																		
No.100 Subble No.100 Subble No.100 Subble No.100 Subble No.100								1										
IDD PRUID Desc. Dist Desc. Dist Dist <thdist< th=""> Dist Dist <thd< td=""><td></td><td></td><td></td><td></td><td></td><td></td><td></td><td>-</td><td></td><td></td><td></td><td></td><td></td><td></td><td></td><td></td><td></td><td></td></thd<></thdist<>								-										
Ins. Proc. Bit																		
No. No. <td></td>																		
Number																		
Bit Bit <td></td> <td></td> <td></td> <td>93.50</td> <td>32.78</td> <td>8.08</td> <td>18.51</td> <td></td> <td></td> <td></td> <td>1.0</td> <td>11:44:51</td> <td></td> <td></td> <td>Mid-Ebb</td> <td>2025-03-10</td> <td></td> <td>HKLR</td>				93.50	32.78	8.08	18.51				1.0	11:44:51			Mid-Ebb	2025-03-10		HKLR
Inst. Model Disol Model Model <th< td=""><td></td><td></td><td></td><td></td><td></td><td></td><td></td><td>2</td><td></td><td></td><td></td><td></td><td></td><td></td><td></td><td></td><td></td><td></td></th<>								2										
Inst. Proc. Proc. <th< td=""><td></td><td></td><td></td><td></td><td></td><td></td><td></td><td>2</td><td></td><td></td><td></td><td></td><td></td><td></td><td></td><td></td><td></td><td></td></th<>								2										
NEX PROX 00 DESCRIP DESCRIP J. Left H Description Description <thdescription< th=""> <thdescription< th=""> <thd< td=""><td></td><td></td><td>6.3</td><td></td><td></td><td></td><td></td><td></td><td></td><td></td><td></td><td></td><td></td><td></td><td></td><td></td><td></td><td></td></thd<></thdescription<></thdescription<>			6.3															
IND. DISE.00 DISE.00 <thdise.00< th=""> <thdise.00< th=""> <thdise< td=""><td></td><td></td><td></td><td></td><td></td><td></td><td></td><td></td><td></td><td></td><td></td><td></td><td></td><td></td><td></td><td></td><td></td><td></td></thdise<></thdise.00<></thdise.00<>																		
Int. (P)1103 (P)2104 (P)2104 <th(p)2104< th=""> <th(p)2104< th=""> <th(p)2< td=""><td></td><td></td><td></td><td></td><td></td><td></td><td></td><td></td><td></td><td></td><td></td><td></td><td></td><td></td><td></td><td></td><td></td><td></td></th(p)2<></th(p)2104<></th(p)2104<>																		
No. PR21100 200:00 Addits Profile Babe Line Babba Line Babe Line Babe																		
Int. Problem Dec. Prob Prob Dist Dist <thdist< th=""> Dist Dist</thdist<>	2.5 2.9	2.5	6.3	92.50	33.02	8.07	18.42			Bottom	3.0	11:03:59	IS8(N)		Mid-Ebb	2025-03-10	HY/2011/03	
IND. PRIME Description Description <thdescription< th=""> Description <thdescript< td=""><td></td><td></td><td></td><td></td><td></td><td></td><td></td><td>1</td><td></td><td></td><td></td><td></td><td></td><td></td><td></td><td></td><td></td><td></td></thdescript<></thdescription<>								1										
Intel (P)21100 202-30-30 Me90 Intel Intel Intel	2.2 3.0	2.2	6.3	92.60	32.75	8.09	18.51	-		Surface	1.0	11:26:01	IS(Mf)9	Fine	Mid-Ebb	2025-03-10		
Int. Prior Bill Prior Bill Bill Dist Bill <	2.4 3.6	2.4	6.3	91.70	32.93	8.09	18.42				2.5	11:25:51	IS(Mf)9	Fine	Mid-Ebb	2025-03-10	HY/2011/03	HKLR
INDE (1) 2010 2010 2010 10 10 800 6.1 2.1 INDE (1) 2010	2.1 2.9	2.1	6.2			8.09			1	Surface	1.0	11:15:22	IS10(N)	Fine	Mid-Ebb	2025-03-10	HY/2011/03	
Inst. Privalling Decision Method Free State Number of the second s	2.1 3.2	2.1	6.1	88.60	33.31	8.08	18.16	1	2	Middle	5.4	11:15:06	IS10(N)	Fine	Mid-Ebb	2025-03-10	HY/2011/03	HKLR
INER INVESTIGN INV	2.3 4.9		6.1			8.08					5.4	11:14:27				2025-03-10		
BADE WYDD1100 2026-03-00 Me84 bit Free 53801 1284 stress 1 2 14.00 14.00 12.00	2.3 3.8	2.3	6.1	89.00	33.38	8.08	18.16		3	Bottom	9.8	11:14:16	IS10(N)	Fine	Mid-Ebb	2025-03-10	HY/2011/03	HKLR
NBME PY/2011/03 2026-03-00 Me64b Free SSM0 12.08 3 1 1 18.47 8.00 12.2 9.40 6.2 2.4 MEA PY/2011/03 2025-03-0 Me64b Free SSM01 1111/07 10 SSM02 11 2 14.40 4.00 22.27 20.0 6.3 2.4 REA PY/2011/03 2025-03-0 Me64b Free SSM01 11.11/2 1.5 Beton 3 2 15.84 8.07 13.02 53.0 6.3 2.4 REA PY/2011/03 2025-03.0 Me64b Free SSM(1 13.53 1.4 Meda 2 1.5 1.5 1.4 Meda 2.0 1.5 1.5 1.5 1.5 1								1										
IEEE IVPODI_IDS 2026-03-D Med Bb Free 14401 1 1 14.64 807 37.7 97.10 6.3 2.2 IREE IVPODI_ID 2025-0.0 Med Bb Free 54.00 11.12 2.0 14.00 10.0 31.0 2.0 13.0 10.0 13.0 10.0 13.0 10.0 13.0 10.0 13.0 10.0 13.0 10.0 13.0 10.0 13.0 10.0 13.0 10.0 13.0 10.0 13.0 10.0<																		
IREA IMPORTING 2020-01-0 Method Frage Selfee 1 2 18.40 670 37.7 92.00 6.3 1.2 IRIA IMPORTING 2025-01-0 Method Frage Selfee 3 1 18.44 6.07 33.20 6.3 2.2 IRIA IMPORTING 2025-01-0 Method Frage Selfee 1.13.21 2.0 Bottom 3 1.2 1.8.81 6.07 3.2.6 8.8.00 6.1 2.2 IRIA IMPORTING 2025-01-0 Method Frage SE(N) 1.13.23 4.8 Medde 2 1 1.0.0 6.0 3.1.1 8.8.0 6.1 2.2 IRIA IMPORTING 2025-01-0 Method Frage SS(N) 1.1.2.0 4.0 Medde 2 1.1.1.2.0 8.0 6.1 2.2 1.0 0.0 3.2.2 1.0.0 3.2.2 1.0.0 3.2.2 1.0.0 3.2.1 1.0.0 3.2.1 <td></td>																		
INCR INTODE 100 205-03-10 Med. bit Intra 210 29 Bate 1.0 1.00 1.0 <td>2.2 2.7</td> <td>2.2</td> <td>6.3</td> <td></td> <td></td> <td>8.09</td> <td></td> <td></td> <td></td> <td></td> <td></td> <td></td> <td>SR4(N3)</td> <td></td> <td></td> <td></td> <td></td> <td></td>	2.2 2.7	2.2	6.3			8.09							SR4(N3)					
INCR INVOLLING 2005-03-10 Med-80 Free 56(0) 11.03-36 10 Surface 11 13.36 10.0 12.00																		
INKA IV/2011/03 2025-03-10 Metebb Fine Strip 1126.0 4.8 Medebb 2 1 18.00 6.08 33.18 88.00 6.1 22.3 IRLA IV/2011/03 2025-03.10 Melebb Fine Strip 1.3 1.3 1.3 1.3 1.3 8.00 3.3.8 8.00 6.1 1.5 IRLA IV/2011/03 2025-03.10 Melebb Fine Strip 1.3 1.0 1.1 1.6 1.0 1.1 1.6 1.0 <	2.2 2.8	2.2	6.1	89.70	32.66	8.09	18.36	1			1.0	11:26:36	SR5(N)	Fine	Mid-Ebb	2025-03-10	HY/2011/03	HKLR
NRAR PM72011/08 2025-03-10 MeEbb Prine SSKIM 1123-27 4.8 Medde 2 18.07 8.08 8.32.1 88.30 6.0 2.4 MRAR MY72011/03 2025-03.10 MeEbb Friee SSKIM 112.60 8.6 Bettom 3 1 1.1								2										
IRKR III/2011/03 D22:05:0:10 Md-Eb Fine StellAN(10:200 8.6 Bottom 1 1 18.18 8.00 13.34 88.00 6.1 15.8 MKR III/2011/30 202:50:10 Md-Eb Fine StIDAN(10:20 10 Suffee 1 1 18.00 0.0 13.5 89.00 6.1 15.8 MKR III/2011/30 202:50:10 Md-Eb Fine StIDAN(10:22 6.6 Md/H 2 1 11.8 10.9 13.57 87.00 6.0 23.3 MKR III/2013 202:50:10 Md-Eb Fine StIDAN(10:218 12.2 Bottom 3 2 18.22 6.0 33.16 13.5 14.0 14.33 33.6 87.50 6.0 23.3 MKR III/2013 202:50:10 Md-Eb Fine StIDAN(10:218 13.5 86.0 13.3 88.00 13.7 10:80:80:10 10:80	2.4 3.2	2.4	6.0	88.30	33.21	8.08	18.20		2	Middle	4.8	11:25:37	SR5(N)	Fine	Mid-Ebb	2025-03-10	HY/2011/03	HKLR
INKE IMV/2011/03 D225-03-10 MM-ED Free SHLAMN D2-148 L0 Surke I I BE48 8.09 D.235 BS0 G.1 1.18 IRKL IMV/2011/03 D225-03-10 MM-ED Free SHLAMN 10.210 L0 SUF4e 1 2 18.21 6.08 33.57 F7.00 6.0 2.0 IAU																		
INLR IV/2011/03 2025-03-00 Mode bb Fine StillAM(n) 10.2045 6.6 Mode 2 1 18.21 8.08 33.57 87.00 6.0 2.0 IRKR HV/2011/03 2025-03-10 Mode bb Fine StillAM(n) 10.2036 1.2 Bettom 3 1 18.22 8.09 33.66 87.50 6.0 2.3 IRKR HV/2011/03 2025-03-10 Mode bb Fine StillAM(n) 10.2038 1.0 Stafes 1 1 18.32 8.10 33.80 6.6 1.2 IRKR HV/2011/03 2025-03-10 Mode bb Fine St010N(2) 10.0513 3.8 Model 2 1 18.32 8.09 33.30 0.6.1 2.2 IRKR HV/2011/03 2025-03-10 Mode bb Fine St010N(2) 10.052 8.8 Model 2 1 8.13 8.80 6.1 2.2 IRKR HV/2011/03 2025-0	1.8 3.5	1.8	6.1	89.60	32.85	8.09	18.49	1	1	Surface	1.0	10:21:48	SR10A(N)	Fine	Mid-Ebb	2025-03-10	HY/2011/03	HKLR
HKLR HY/2011/33 2025-03-10 Mid-Ebb Fine \$\$10,M N 102.129 6.6 Midde 2 2 18.21 8.09 33.27 87.00 5.9 21. HKLR HY/2011/3 2025-03-10 Mid-Ebb Fine \$\$10,M N 102.18 2 18.25 8.08 33.66 87.50 6.0 23. HKLR HY/2011/3 2025-03-10 Mid-Ebb Fine \$\$10,M N 10.21.8 10.22.9 8.02 8.03 8.09 33.20 6.4 1.9 HKLR HY/2011/3 2025-03-10 Mid-Ebb Fine \$\$10,8 N 2 10.093.1 0.8 Midelb 2 1.83.2 6.09 33.2.8 6.80 6.1 2.2 1.81.2 6.00 33.2.8 6.80 6.1 2.2 1.81.2 8.00 6.1 2.2 1.81.2 8.00 8.00 6.1 2.2 1.81.2 8.00 8.00 6.1 2.2 1.81.2 8.00 8.00 6.1 2.2																		
HKLR HY/201/03 2025-03-10 Md-Ebb Fine State(N) 102-11 12.2 Bottom 3 2 18.25 8.08 33.86 F7.50 6.0 23.3 HKLR HY/2011/03 2025-03-10 Md-Ebb Fine State(N) 1006820 1.0 Surface 1 1 18.52 8.08 33.30 6.4 1.9 HKLR HY/2011/03 2025-03-10 Md-Ebb Fine State(N) 1006820 3.8 Mdde 2 1.852 8.08 33.36 8.7 6.0 2.2 1.852 8.08 33.36 8.7 6.0 2.2 1.852 8.08 33.36 8.7 6.6 2.2 1.1 1.822 8.00 33.26 8.7 6.6 2.2 1.1 1.834 8.10 33.26 8.7 6.0 2.2 1.1 1.834 8.11 2.368 6.0 6.1 2.2 1.8 1.8 1.0 3.1 1.8 1.1 1.8.52	2.1 2.8	2.1	5.9	87.00	33.57	8.09	18.21	2	2	Middle	6.6	10:21:29	SR10A(N)	Fine	Mid-Ebb	2025-03-10	HY/2011/03	HKLR
HKR.R HY/201/03 2025-03-10 Mid-Ebb Fine S108(N2) 10.9 S10 Surface 1 1 18.52 8.10 32.33 92.20 6.3 19 HKR.R HY/201/03 2025-03-10 Mid-Ebb Fine SK108(N2) 10.0852 3.8 Middle 2 1 18.29 8.09 33.30 90.20 6.2 2.1 HKR.R HY/201/03 2025-03-10 Mid-Ebb Fine SK108(N2) 1009919 3.8 Middle 2 18.21 8.09 8.10 6.1 2.3 HKR.R HY/201/03 2025-03-10 Mid-Ebb Fine SK108(N2) 10.0950 6.6 Bottom 3 1 18.34 6.01 3.3 8.80 6.1 2.3 HKR HY/201/03 2025-03-10 Mid-Ebb Fine CS2(A) 12.212.3 3.1 18.66 8.10 3.3.7 89.30 6.1 2.2.3 HKR HY/201/03 2025-03-10 M																		
HKGR HY/2011/03 2025-03-10 Md-Ebb Fine SR108(RV) 10.0832 3.8 Middle 2 1 18.29 8.80 33.30 90.20 6.2 2.1 HKGR HY/2011/03 2025-03-10 Md-Ebb Fine SR108(RV2) 100.905 6.6 Bottom 3 1 18.28 8.08 33.26 85.0 6.1 2.2 HKGR HY/2011/03 2025-03-10 Md-Ebb Fine SR108(RV2) 100.820 6.6 Bottom 3 1 18.28 8.08 33.26 85.0 6.1 2.2 HKGR HY/2011/03 2025-03-10 Md-Ebb Fine CS1/A 12.210.4 1.0 Surface 1 1 18.12 8.10 33.0 6.1 2.2 HKGR HY/2011/03 2025-03-10 Md-Ebb Fine CS1/A1 12.20-18 5.6 Bottom 3 1 18.18 8.00 33.29 83.0 6.1 2.2 <					32.83	8.10	18.52	1							Mid-Ebb			
HKR HY/201/03 2025-03-10 Md-bb Fine SR108(RV) 1009-19 3.8 Model 2 2 18.32 8.09 33.26 89.70 6.1 22.0 HKR HY/201/03 2025-03-10 Md-bb Fine SK108(RV) 100820 6.6 Bottom 3 2 18.21 8.07 33.26 9.04 6.2 2.2 HKR HY/201/03 2025-03-10 Md-bbb Fine CS1(A) 122.11 1.0 Surface 1 1 18.34 8.11 32.68 90.50 6.2 2.2 HKR HY/201/03 2025-03-10 Md-bbb Fine CS1(A) 122.018 3.0 Mdole 2 1 18.22 8.10 33.07 83.30 6.1 2.2 HKR HY/201/03 2025-03-10 Md-bbb Fine CS1(M1 12.20.16 6.6 Bottom 3 1 18.10 8.00 3.28 9.10 6.1 2.2.1																		
HHGR HY/201/03 2025-03-10 Mide Ebb Fine SSL08(N2) 10.008:20 6.6 Bettom 3 2 118.21 8.07 33.26 88.80 6.1 2.2 HHGR HY/2011/03 2025-03-10 Mide Ebb Fine CS2(A) 1221:01 1.0 Surface 1 1.8.34 8.10 32.68 90.40 6.2 2.2 HKGR HY/2011/03 2025-03-10 Mide Ebb Fine CS2(A) 122.048 3.3 Middle 2 1.8.22 8.10 33.07 89.30 6.1 2.2. HKGR HY/2011/03 2025-03-10 Mide Ebb Fine CS2(A) 122.216 5.6 Bottom 3 2 18.18 8.09 33.29 89.10 6.1 2.4 HKGR HY/2011/03 2025-03-10 Mide Ebb Fine CSIM/15 10.26:11 1 18.58 8.08 32.84 91.0 6.1 2.1 HKGR HY/2011/03 2025-03-10	2.0 6.2	2.0	6.1	89.70	33.26	8.09	18.32			Middle	3.8	10:09:19	SR10B(N2)	Fine	Mid-Ebb	2025-03-10	HY/2011/03	
HKR.R HY/2011/03 2025 03-10 Mid-Ebb Fine CS2(A) 12:21:41 10 Surface 1 1 18.34 8.10 22.68 90.40 6.2 22.2 HKR.R HY/2011/03 2025:03-10 Mid-Ebb Fine CS2(A) 12:21:28 3.3 Middle 2 18.22 8.10 33.07 89.30 6.1 2.2 HKR.R HY/2011/03 2025:03-10 Mid-Ebb Fine CS2(A) 12:20:36 5.6 Bottom 3 1 18.16 8.10 33.29 89.30 6.1 2.4 HKR.R HY/2011/03 2025:03-10 Mid-Ebb Fine CS(MI)5 10.27:01 1.0 Surface 1 1 18.38 8.02 8.4 1.0 3.0 1.0 Middle 2 1 18.18 8.01 3.27 8.30 6.1 2.1 1 1.8.18 8.01 3.28 8.30 6.1 2.1 1 1.8.18 8.01 3.27																		
HKR.R HY/2011/03 2025 03-10 Mide Ebb Fine GS2(A) 12:228 3.3 Middle 2 1 18:22 8.10 33:07 89:30 6.1 2.3 HKR.R HY/2011/03 2025 03-10 Mide Ebb Fine GS2(A) 12:20:36 5.6 Bottom 3 1 18:12 8:10 33:07 89:30 6.1 2.4 HKR.R HY/2011/03 2025 03-10 Mide Ebb Fine CS2(A) 12:21:6 5.6 Bottom 3 2 18:18 8:09 33:29 89:10 6.1 2.4 HKR.R HY/2011/03 2025 03:10 Mide Ebb Fine CS(MI) 10:26:42 6.3 Midele 2 18:18 8.08 33:65 89:10 6.1 2:1 HKR.R HY/2011/03 2025 03:10 Mide Ebb Fine CS(MI) 10:25:46 1.6 Bottom 3 1 18:18 8.07 33:75 88:20 6.0 2:1 <t< td=""><td>2.2 2.7</td><td>2.2</td><td>6.2</td><td>90.40</td><td>32.68</td><td>8.10</td><td>18.34</td><td></td><td></td><td>Surface</td><td>1.0</td><td>12:21:41</td><td>CS2(A)</td><td>Fine</td><td>Mid-Ebb</td><td>2025-03-10</td><td>HY/2011/03</td><td></td></t<>	2.2 2.7	2.2	6.2	90.40	32.68	8.10	18.34			Surface	1.0	12:21:41	CS2(A)	Fine	Mid-Ebb	2025-03-10	HY/2011/03	
HKR.R HY/2011/03 2025 03-10 Mid-Ebb Fine GS2(A) 12:048 3.3 Middle 2 2 18:22 8:10 33:07 89:30 6.1 22.4 HKR.R HY/2011/03 2025:03-10 Mid-Ebb Fine GS2(A) 12:20:16 5.6 Bottom 3 1 18:16 8:10 33:29 89:30 6.1 22.4 HKR.R HY/2011/03 2025:03:10 Mid-Ebb Fine CS(M)5 10:26:42 6.3 Middle 2 18:48 8:08 33:65 89:10 6.1 21.1 HKR.R HY/2011/03 2025:03:10 Mid-Ebb Fine CS(M)5 10:26:42 6.3 Middle 2 18:18 8.07 33:65 89:60 6.1 21.1 HKR.R HY/2011/03 2025:03:10 Mid-Ebb Fine CS(M)5 10:26:30 11.6 Bottom 3 1 18:19 80:7 33:6 89:60 6.1 22.1 HKR																		
HH(R. HY/2011/03 2025-03-10 Mid-Ebb Fine CS(M) 122:11.6 5.6 Bottom 3 2 18.18 0.09 32.29 89.10 6.1 2.4 HKR. HY/2011/03 2025-03-10 Mid-Ebb Fine CS(M) 102:642 6.3 Niddle 2 1 18.18 8.08 32.24 91.70 6.3 2.0 HKR. HY/2011/03 2025-03-10 Mid-Ebb Fine CS(M) 102:642 6.3 Middle 2 1 18.18 8.08 32.65 89.10 6.1 2.1 HKR. HY/2011/03 2025-03-10 Mid-Ebb Fine CS(M) 102:546 1.6 Bottom 3 2 18.18 8.07 33.76 82.02 6.0 2.23 HKR HY/2011/03 2025-03-10 Mid-Flood Fine CS(M) 102:62.0 1.6 Bottom 3 2 18.18 8.07 33.76 82.00 6.5 2.22.0	2.2 2.5	2.2	6.1	89.30	33.07	8.10	18.22	2		Middle	3.3		CS2(A)	Fine	Mid-Ebb	2025-03-10	HY/2011/03	
HH/R HY/2011/03 2025-03:10 Mid-Ebb Fine CS(Mf)5 1026:12 10 Surface 1 2 18.48 8.08 32.84 91.70 6.3 2.0 HKR HY/2011/03 2025-03:10 Mid-Ebb Fine CS(Mf)5 10.25:58 6.3 Middle 2 1 18.18 8.07 33.65 89.00 6.1 2.1 HKR HY/2011/03 2025-03:10 Mid-Ebb Fine CS(Mf)5 10.25:48 1.6 Bottom 3 1 18.19 8.07 33.75 88.20 6.0 2.3 HKR HY/2011/03 2025-03:10 Mid-Flood Fine 155 15.28:47 1.0 Surface 1 2 18.59 8.09 32.80 93.70 6.5 2.2 HKR HY/2011/03 2025-03:10 Mid-Flood Fine 155 15.28:23 4.3 Middle 2 1 18.38 8.07 33.34 92.60 6.4 2.4 <td>2.4 1.9 2.4 2.5</td> <td>2.4</td> <td>6.1 6.1</td> <td></td> <td>33.29 33.29</td> <td>8.10 8.09</td> <td>18.16</td> <td>1 2</td> <td>3</td> <td></td> <td>5.6 5.6</td> <td>12:20:36 12:21:16</td> <td>CS2(A) CS2(A)</td> <td>Fine</td> <td></td> <td>2025-03-10 2025-03-10</td> <td>HY/2011/03 HY/2011/03</td> <td>HKLR HKLR</td>	2.4 1.9 2.4 2.5	2.4	6.1 6.1		33.29 33.29	8.10 8.09	18.16	1 2	3		5.6 5.6	12:20:36 12:21:16	CS2(A) CS2(A)	Fine		2025-03-10 2025-03-10	HY/2011/03 HY/2011/03	HKLR HKLR
HH/R HY/2011/03 2025-03:10 Mid-Ebb Fine CS(Mf)5 102642 6.3 Middle 2 1 18.18 8.08 33.65 99.10 6.1 2.1 HKR HY/2011/03 2025-03:10 Mid-Ebb Fine CS(Mf)5 1025:86 6.3 Midel b2 2 18.18 8.07 33.35 882.0 6.0 2.3 HKR HY/2011/03 2025-03:10 Mid-Ebb Fine CS(Mf)5 1025:46.0 11.6 Bottom 3 1 18.15 8.08 32.80 87.0 6.0 2.4 HKR HY/2011/03 2025-03:10 Mid-Flood Fine 155 15.28.0 1.0 Surface 1 2 18.58 8.09 32.80 94.20 6.5 2.2 HKR HY/2011/03 2025-03:10 Mid-Flood Fine 155 15.28.23 7.6 Bottom 3 1 18.39 8.07 33.45 92.30 6.4 2.5																		
HHX HY/2011/03 2025-03-10 Mid-Ebb Fine CS(MM5) 1025546 11.6 Bottom 3 1 18.18 8.07 33.85 89.60 6.1 2.1 HKR HY/2011/03 2025-03-10 Mid-Ebb Fine CS(MM5) 102536 11.6 Bottom 3 2 18.18 8.07 33.78 87.70 6.0 2.4 HKR HY/2011/03 2025-03-10 Mid-Hood Fine IS5 15.284.81 10 Surface 1 1 18.55 8.08 32.20 65.2 2.2 HKR HY/2011/03 2025-03-10 Mid-Hood Fine 155 15.282.37 4.3 Middle 2 1 18.38 8.07 33.34 92.50 6.4 2.4 HKR HY/2011/03 2025-03-10 Mid-Hood Fine 155 15.282.3 7.6 Bottom 3 1 18.39 8.07 33.45 92.50 6.4 2.5 HKR H																		
HH/R HY/2011/03 2025-03:10 Mid-Hood Fine CS/M15 102:63:0 11.6 Bottom 3 2 18.18 8.07 33.78 87.70 6.0 2.4 HH/R HY/2011/03 2025-03:10 Mid-Hood Fine HS 15:28:08 10. Surface 1 1 18:55 8.08 32:20 94:20 6.5 2.2 HKR HY/2011/03 2025-03:10 Mid-Hood Fine IS5 15:28:37 4.3 Middle 2 1 18:38 8.07 33:34 92:50 6.6 4 2.4 HKR HY/2011/03 2025-03:10 Mid-Hood Fine IS5 15:28:23 7.6 Bottom 3 1 18:37 8.07 33:34 92:50 6.4 2.25 HKR HY/2011/03 2025-03:10 Mid-Hood Fine IS 15:29:27 7.6 Bottom 3 1 18:37 8.07 33:34 92:00 6.4 2.5	2.1 2.3		6.1	89.60	33.65	8.07	18.18							Fine	Mid-Ebb			HKLR
HKR HY/2011/03 2025-03-10 Mid-Hood Fine IS5 IS2804 1.0 Surface 1 1 1855 8.08 32.80 93.70 6.5 2.2 HKR HY/2011/03 2025-03-10 Mid-Hood Fine IS5 152.8747 1.0 Surface 1 2 18.59 8.09 32.80 93.20 6.6 2.2 HKR HY/2011/03 2025-03-10 Mid-Hood Fine IS5 15.22.83 4.3 Middle 2 1 18.39 8.07 33.42 92.50 6.4 2.4 HKR HY/2011/03 2025-03-10 Mid-Hood Fine IS5 15.27.47 7.6 Bottom 3 1 18.89 8.07 33.42 92.50 6.4 2.5 HKR HY/2011/03 2025-03-10 Mid-Hood Fine IS/MI/6 15.37.08 1.0 Surface 1 2 18.57 8.09 32.80 95.00 6.6 2.1 <	2.4 2.4	2.4		87.70	33.78	8.07	18.18	2	3	Bottom	11.6	10:26:30	CS(Mf)5	Fine	Mid-Ebb	2025-03-10	HY/2011/03	HKLR
HHX.R HY/2011/03 2025-03-10 Mid-Hood Fine ISS 15:27:57 4.3 Middle 2 1 18.38 8.07 33.36 92.50 6.4 2.4 HHX.R HY/2011/03 2025-03-10 Mid-Hood Fine ISS 15:28:33 4.3 Middle 2 18.40 8.07 33.34 92.50 6.4 2.4 HKR.R HY/2011/03 2025-03-10 Mid-Hood Fine ISS 15:28:37 7.6 Bottom 3 1 18.37 8.07 33.44 92.50 6.4 2.5 MKR HY/2011/03 2025-03-10 Mid-Hood Fine IS/16 1.0 Surface 1 1 18.60 8.09 32.81 95.00 6.6 2.1 HKR HY/2011/03 2025-03-10 Mid-Hood Fine IS/17.16 1.0 Surface 1 2 18.50 8.09 32.80 95.00 6.6 2.1 HKR HY/2011/03	2.2 2.3	2.2	6.5	93.70		8.08	18.55			Surface	1.0	15:28:08	IS5	Fine	Mid-Flood	2025-03-10		
HKR. HY/2011/03 2025-03-10 Mid-Hood Fine ISS IS2833 4.3 Middle 2 2 18.40 8.07 33.34 92.60 6.4 2.4 HKR. HY/2011/03 2025-03-10 Mid-Hood Fine ISS IS2823 7.6 Bottom 3 1 18.39 8.07 33.45 92.30 6.4 2.5 HKR. HY2011/03 2025-03-10 Mid-Hood Fine IS/Mf6 153:716 1.0 Surface 1 1 18.60 8.09 32.81 96.60 6.7 2.1 HKR. HY2011/03 2025-03-10 Mid-Hood Fine IS/Mf6 153:07.8 2.2 Bottom 3 1 18.57 8.09 32.80 95.70 6.6 2.1 HKR HY2011/03 2025-03-10 Mid-Hood Fine IS/Mf6 153:455.6 1.0 Surface 1 1 18.61 8.09 32.20 95.00 6.6 7.2.1	2.4 3.4	2.4		92.50				1	2				IS5					
HKR HY/2011/03 2025-03-10 Mid-Hood Fine IS 15:27:47 7.6 Bottm 3 2 18:37 8.07 33:45 92:30 6.4 2.5 HKR HY/2011/03 2025-03-10 Mid-Hood Fine IS/M16 15:37:16 1.0 Surface 1 1 18:60 8.09 32:81 96:60 6.7 2.1 HKR HY/2011/03 2025-03-10 Mid-Hood Fine IS/M16 15:37:08 2.2 Bottom 3 1 18:57 8.09 32:20 95:00 6.6 2.2 HKR HY/2011/03 2025-03:10 Mid-Hood Fine IS/M16 15:3:45:6 1.0 Surface 1 1 18:51 8.09 32:81 95:80 6.6 2.2 HKR HY/2011/03 2025-03:10 Mid-Hood Fine 157 15:45:40 1.0 Surface 1 1 18:56 8.09 32:81 95:80 6.6 2.2 <td>2.4 2.8</td> <td>2.4</td> <td>6.4</td> <td>92.60</td> <td>33.34</td> <td>8.07</td> <td>18.40</td> <td></td> <td>2</td> <td></td> <td>4.3</td> <td>15:28:33</td> <td>IS5</td> <td>Fine</td> <td>Mid-Flood</td> <td>2025-03-10</td> <td>HY/2011/03</td> <td></td>	2.4 2.8	2.4	6.4	92.60	33.34	8.07	18.40		2		4.3	15:28:33	IS5	Fine	Mid-Flood	2025-03-10	HY/2011/03	
HHX.R HY/2011/03 2025-03:10 Mid-Hood Fine IS/MI/6 15:37:16 10 Surface 1 1 18.60 8.09 32.81 96.60 6.7 2.1 HHX.R HY/2011/03 2025-03:10 Mid-Hood Fine IS/MI/6 15:36:58 10 Surface 1 2 18.58 8.09 32.20 95:00 6.6 2.1 HKIR HY/2011/03 2025-03:10 Mid-Hood Fine IS/MI/6 15:36:58 10 Surface 1 18.52 8.09 32.20 95:00 6.6 2.1 HKIR HY/2011/03 2025-03:10 Mid-Hood Fine 157 15:45:56 1.0 Surface 1 2 18.50 8.09 32.81 95.30 6.6 2.2 HKIR HY/2011/03 2025-03:10 Mid-Hood Fine 157 15:45:40 1.0 Surface 1 1 18.50 8.09 32.80 95:30 6.6 2.2.3 <	2.5 3.4	2.5	6.4	92.30	33.45	8.07	18.37	2	3	Bottom	7.6	15:27:47	IS5	Fine	Mid-Flood	2025-03-10	HY/2011/03	HKLR
HHX HY/2011/03 2025-03-10 Mid-Hood Fine IS/Mf6 15:37:08 2.2 Bottom 3 1 118:57 8.09 32:90 95:00 6.6 2.4 HKR HY/2011/03 2025-03:10 Mid-Hood Fine IS/Mf6 15:36:50 2.2 Bottom 3 2 18:52 8.09 32:20 96:10 6.6 2.4 HKR HY/2011/03 2025-03:10 Mid-Hood Fine IS7 15:45:40 1.0 Surface 1 2 18:56 8.09 32:81 95:80 6.6 2.2 HKR HY/2011/03 2025-03:10 Mid-Hood Fine IS7 15:45:40 1.0 Surface 1 1 18:55 8.09 32:81 95:30 6.6 2.2 HKR HY/2011/03 2025-03:10 Mid-Hood Fine IS7 15:45:46 2.3 Bottom 3 2 18:57 8.09 32:30 95:30 6.6 2.3	2.1 3.1	2.1		96.60	32.81	8.09	18.60	1	1	Surface	1.0	15:37:16	IS(Mf)6	Fine	Mid-Flood	2025-03-10	HY/2011/03	
HKR HY/2011/03 2025-03-10 Mid-Hood Fine IS/M6 15:36:50 2.2 Bottom 3 2 18:52 8.09 32:22 94:10 6.5 2.4 HKR HY/2011/03 2025-03:10 Mid-Hood Fine IS7 15:45:56 1.0 Surface 1 1 18:61 8.09 32:80 95:80 6.6 2.2 HKR HY/2011/03 2025-03:10 Mid-Hood Fine IS7 15:45:30 1.0 Surface 1 2 18:58 8.09 32:81 95:80 6.6 2.2 HKR HY/2011/03 2025-03:10 Mid-Hood Fine IS7 15:45:36 2.3 Bottom 3 2 18:57 8.09 32:20 95:80 6.6 2.23 HKR HY/2011/03 2025-03:10 Mid-Hood Fine IS8(N) 16:20:49 1.0 Surface 1 1 18:56 8.09 32:26 94:40 6.6 2.3	2.4 3.7	2.4	6.6	95.00	32.90	8.09	18.57	1	3	Bottom	2.2	15:37:08	IS(Mf)6	Fine	Mid-Flood	2025-03-10	HY/2011/03	HKLR
HKR.R HY/2011/03 2025-03-10 Mid-Hood Fine 157 15:45:30 1.0 Surface 1 2 18:58 8.09 32:81 95:80 6.6 2.2 HKR.R HY/2011/03 2025-03-10 Mid-Hood Fine 157 15:45:31 2.3 Bottom 3 1 18:55 8.09 32:33 95:30 6.6 2.2 HKR.R HY/2011/03 2025-03:10 Mid-Hood Fine 157 15:45:31 2.3 Bottom 3 2 18:57 8.09 32:39 95:50 6.6 2.2 HKR.R HY/2011/03 2025-03:10 Mid-Hood Fine 158(N) 16:20:39 1.0 Surface 1 2 18:58 8.10 22:76 0:40 6.6 2.3 HKR.R HY/2011/03 2025-03:10 Mid-Hood Fine 158(N) 16:20:29 3.0 Bottom 3 1 18:55 8.09 32:20 6.5 2.2	2.4 3.1	2.4	6.5	94.10		8.09				Bottom	2.2	15:36:50	IS(Mf)6		Mid-Flood	2025-03-10	HY/2011/03	
HKR, HY/2011/03 2025-03-10 Mid-Hood Fine IS7 IS45/46 2.3 Bottom 3 2 18.57 8.09 32.90 95.50 6.6 2.2 HKR, HY/2011/03 2025-03-10 Mid-Hood Fine ISR(N) 15:20:30 1.0 Surface 1 1 18.55 8.09 32.76 94.40 6.6 2.3 HKR, HY/2011/03 2025-03-10 Mid-Hood Fine ISR(N) 16:20:39 1.0 Surface 1 2 18.58 8.10 32.76 94.40 6.6 2.3 HKR, HY/2011/03 2025-03-10 Mid-Hood Fine ISR(N) 16:20:39 3.0 Bottom 3 2 18.45 8.09 32.28 93.20 6.5 2.4 HKR, HY/2011/03 2025-03-10 Mid-Hood Fine ISR(N) 16:20:22 3.0 Bottom 3 2 18.49 8.08 32.29 95.07 6.6 2.2 HKR HY/2011/03 2025-0	2.2 2.4	2.2	6.6	95.80	32.81	8.09	18.58	2	1	Surface	1.0	15:45:40	IS7	Fine	Mid-Flood	2025-03-10	HY/2011/03	HKLR
HKR HY/2011/03 2025-03-10 Mid-Hood Fine 158/N 16:20:39 1.0 Surface 1 11 18:56 8.09 32:78 93:80 6.5 2.3 HKR HY/2011/03 2025-03-10 Mid-Hood Fine 158/N 16:20:39 1.0 Surface 1 2 18:58 8.10 32:76 94:40 6.6 2.3 HKR HY/2011/03 2025-03:10 Mid-Hood Fine 158/N 16:20:39 3.0 Bottom 3 1 18:55 8.09 32:89 93:80 6.5 2.4 HKR HY/2011/03 2025-03:10 Mid-Hood Fine 158/N 16:20:39 3.0 Bottom 3 2 18:49 8.08 32:89 93:20 6.5 2.4 HKR HY/2011/03 2025-03:10 Mid-Hood Fine 15/M/9 15:57:29 1.0 Surface 1 2 18:59 8.08 32:80 95:20 6.6 2.1																		
HKLR HY/2011/03 2025-03-10 Mid-Hood Fine ISS(N) 16:20:39 3.0 Bottom 3 1 18:55 8.09 32:89 93:80 6.5 2.4 HKLR HY/2011/03 2025-03-10 Mid-Hood Fine ISS(N) 16:20:32 3.0 Bottom 3 1 18:55 8.09 32:89 93:80 6.5 2.4 HKLR HY/2011/03 2025-03-10 Mid-Hood Fine ISS(N) 16:20:27 3.0 Bottom 3 2 18:49 8.08 32:29 93:20 6.5 6 2.1 HKLR HY/2011/03 2025-03-10 Mid-Hood Fine IS(MIP) 15:57:28 1.0 Surface 1 2 18:59 8.08 32:80 95:20 6.6 2.2.1 HKLR HY/2011/03 2025-03:10 Mid-Hood Fine IS(MIP) 15:57:08 2.6 Bottom 3 2 18:54 8.08 32:93 95:20 6.6 </td <td>2.3 3.2</td> <td>2.3</td> <td>6.5</td> <td>93.80</td> <td>32.78</td> <td>8.09</td> <td>18.56</td> <td>1</td> <td>1</td> <td>Surface</td> <td>1.0</td> <td>16:20:30</td> <td>IS8(N)</td> <td>Fine</td> <td>Mid-Flood</td> <td>2025-03-10</td> <td>HY/2011/03</td> <td>HKLR</td>	2.3 3.2	2.3	6.5	93.80	32.78	8.09	18.56	1	1	Surface	1.0	16:20:30	IS8(N)	Fine	Mid-Flood	2025-03-10	HY/2011/03	HKLR
HKR HY/2011/03 2025-03-10 Mid-Hood Fine ISS/IN 16:20:22 3.0 Bottom 3 2 18:49 8.08 32:98 93:20 6.5 2.5 HKR HY/2011/03 2025-03-10 Mid-Hood Fine ISS/IV 5:97:29 1.0 Surface 1 1.8:60 8.09 32:80 93:20 6.5 2.5 HKR HY/2011/03 2025-03-10 Mid-Hood Fine ISS/IV 5:57:29 1.0 Surface 1 2 18:59 8.08 32:80 95:20 6.6 2.2 HKR HY/2011/03 2025-03-10 Mid-Hood Fine IS(MI) 15:57:08 1.0 Surface 1 1.8:57 8.08 32:80 95:20 6.6 2.2 HKR HY/2011/03 2025-03-10 Mid-Hood Fine IS(MI) 15:57:00 2.6 Bottom 3 1 18:57 8.08 32:93 95:00 6.6 2.2 HKR																		
HKR HY/2011/03 2025-03-10 Mid-Hood Fine IS/M/9 15:57:08 1.0 Surface 1 2 18:59 8.08 32:80 95:20 6.6 2.2 HKR HY/2011/03 2025-03-10 Mid-Hood Fine IS/M/9 15:57:18 2.6 Bottom 3 1 18:57 8.08 32:29 95:20 6.6 2.2 HKR HY/2011/03 2025-03-10 Mid-Hood Fine IS/M/9 15:57:00 2.6 Bottom 3 2 18:54 8.08 32:93 95:00 6.6 2.2 HKIR HY/2011/03 2025-03-10 Mid-Hood Fine IS/M/9 15:57:80 2.6 Bottom 3 2 18:54 8.08 32:93 95:00 6.6 2.2 HKIR HY/2011/03 2025-03-10 Mid-Hood Fine IS10(N) 16:23:15 1.0 Surface 1 1 18:46 8.09 32:37 89:60 6.1 2.1	2.5 3.2	2.5	6.5	93.20	32.98	8.08	18.49	2	3	Bottom	3.0	16:20:22	IS8(N)	Fine	Mid-Flood	2025-03-10	HY/2011/03	HKLR
HKIR HY/2011/03 2025-03-10 Mid-Flood Fine IS(Mf)9 15:57:18 2.6 Bottom 3 1 18:57 8.08 32:93 95:20 6.6 2.3 HKIR HY/2011/03 2025-03:10 Mid-Flood Fine IS(Mf)9 15:57:08 2.6 Bottom 3 2 18:54 8.08 32:93 95:00 6.6 2.2 HKIR HY/2011/03 2025-03:10 Mid-Flood Fine IS10(N) 16:22:35 1.0 Surface 1 1 18:46 8.09 32:37 89:60 6.1 2.1 HKIR HY/2011/03 2025-03:10 Mid-Flood Fine IS10(N) 16:22:35 1.0 Surface 1 1 18:46 8.09 32:37 89:60 6.1 2.1 HKIR HY/2011/03 2025-03:10 Mid-Flood Fine IS10(N) 16:23:15 1.0 Surface 1 2 18:50 8.09 32:37 89:03 6.2																		
HKIR HY/2011/03 2025-03-10 Mid-Flood Fine IS10[N) 16:22:35 1.0 Surface 1 1 18.46 8.09 32.37 89.60 6.1 2.1 HKIR HY/2011/03 2025-03-10 Mid-Flood Fine IS10[N) 16:23:15 1.0 Surface 1 2 18:50 8.09 32.35 90.30 6.2 2.1	2.3 5.2	2.3	6.6	95.20	32.93	8.08	18.57	1	3	Bottom	2.6	15:57:18	IS(Mf)9	Fine	Mid-Flood	2025-03-10	HY/2011/03	HKLR
HKLR HY/2011/03 2025-03-10 Mid-Flood Fine IS10(N) 16:23:15 1.0 Surface 1 2 18:50 8:09 32:35 90:30 6:2 2:1																		
	2.1 4.0	2.1	6.2	90.30	32.35	8.09	18.50	2	1	Surface	1.0	16:23:15	IS10(N)	Fine	Mid-Flood	2025-03-10	HY/2011/03	HKLR
HIKIR HY/2011/03 2025/03-10 Mid-Hood Fine ISIO(N) 16:23:01 5.3 Middle 2 2 18:26 8:08 33:20 88:70 6.1 2.3			6.1				18.25				5.3	16:22:21	IS10(N)		Mid-Flood	2025-03-10	HY/2011/03	
HKLR HY/2011/03 2025-03-10 Mid-Flood Fine IS10(N) 16:22:50 9.6 Bottom 3 1 18:29 8.08 33:25 88:50 6.1 2.4	2.4 2.2	2.4	6.1	88.50	33.25	8.08	18.29	1	3	Bottom	9.6	16:22:50	IS10(N)	Fine	Mid-Flood	2025-03-10	HY/2011/03	HKLR
HKIR HY/2011/03 2025-03-10 Mid-Flood Fine IS10(N) 16:22:10 9.6 Bottom 3 2 18:24 8.07 33.31 88:50 6.0 2.4 HKIR HY/2011/03 2025-03-10 Mid-Flood Fine SR3(N) 15:13:39 1.0 Surface 1 1 18:60 8.09 32:77 96:10 6.7 2.3																		
HKLR HY/2011/03 2025-03-10 Mid-Flood Fine SR3(N) 15:13:56 1.0 Surface 1 2 18:61 8.09 32:77 97.00 6.7 2.3	2.3 12.0	2.3	6.7	97.00	32.77	8.09	18.61	2	1	Surface	1.0	15:13:56	SR3(N)	Fine	Mid-Flood	2025-03-10	HY/2011/03	HKLR
HKR HY/2011/03 2025-03-10 Mid-Hood Fine SR(N) 15:13:42 2.3 Bottom 3 1 18:59 8.09 32.82 95.50 6.6 2.4 HKR HY/2011/03 2025-03-10 Mid-Hood Fine SR(N) 15:13:28 2.3 Bottom 3 1 18:59 8.09 32.82 95.50 6.6 2.4 HKR HY/2011/03 2025-03-10 Mid-Hood Fine SR(N) 15:13:28 2.3 Bottom 3 2 18.55 8.09 32.82 95.50 6.6 2.4																		
HKLR HY/2011/03 2025-03-10 Mid-Flood Fine SR4(N3) 16:11:35 1.0 Surface 1 18:57 8:10 32.78 94.20 6.5 2.3	2.3 3.1	2.3	6.5	94.20	32.78	8.10	18.57	1	1	Surface	1.0	16:11:35	SR4(N3)	Fine	Mid-Flood	2025-03-10	HY/2011/03	HKLR
HKR HY/2011/03 2025-03-10 Mid-Hood Fine SR4(N3) 16:11:19 1.0 Surface 1 2 18.57 8.09 32.78 93.90 6.5 2.3 HKR HY/2011/03 2025-03-10 Mid-Hood Fine SR4(N3) 16:11:12 2.9 Bottom 3 1 18.55 8.09 32.78 93.60 6.5 2.4																		
HKLR HY/2011/03 2025-03-10 Mid-Flood Fine SR4(N3) 16:11:10 2.9 Bottom 3 2 18.43 8.08 32.93 93.00 6.5 2.4	2.4 2.6	2.4	6.5	93.00	32.93	8.08	18.43	2	3	Bottom	2.9	16:11:10	SR4(N3)	Fine	Mid-Flood	2025-03-10	HY/2011/03	HKLR
HKIR HY/2011/03 2025-03-10 Mid-Flood Fine SRS(N) 16:14:14 1 Surface 1 1 18.49 8.09 32.36 90.80 6.2 2.0 HKIR HY/2011/03 2025-03-10 Mid-Flood Fine SRS(N) 16:13:36 1 Surface 1 2 18.45 8.09 32.38 90.40 6.2 2.0																		

Project	Works	Date (yyyy-mm-dd)		Weather Condition	Station	Time	Depth, m	Level	Level_Code	Replicate	Temperature, °C	pН	Salinity, ppt	DO, %	DO, mg/L	Turbidity, NTU	SS, mg/L
HKLR HKLR	HY/2011/03 HY/2011/03	2025-03-10 2025-03-10	Mid-Flood Mid-Flood	Fine	SR5(N) SR5(N)	16:14:01 16:13:22	4.8 4.8	Middle Middle	2	1 2	18.29 18.28	8.08 8.08	33.08 33.07	89.20 89.40	6.1 6.1	2.1 2.2	2.6 4.1
HKLR HKLR	HY/2011/03 HY/2011/03	2025-03-10 2025-03-10	Mid-Flood Mid-Flood	Fine	SR5(N) SR5(N)	16:13:50 16:13:11	8.5 8.5	Bottom Bottom	3	1 2	18.28 18.26	8.08 8.09	33.28 33.29	89.40 89.40	6.1 6.1	2.4	1.8 3.0
HKLR HKLR	HY/2011/03 HY/2011/03	2025-03-10 2025-03-10	Mid-Flood Mid-Flood	Fine	SR10A(N) SR10A(N)	17:16:03 17:15:17	1	Surface Surface	1	1 2	18.45 18.45	8.09 8.10	33.18 33.14	90.60 90.20	6.2 6.2	2.0	2.6 3.6
HKLR	HY/2011/03	2025-03-10	Mid-Flood	Fine	SR10A(N)	17:15:00	6.7	Middle	2	1	18.23	8.09	33.87	88.20	6.0	2.2	3.4
HKLR	HY/2011/03 HY/2011/03	2025-03-10 2025-03-10	Mid-Flood Mid-Flood	Fine Fine	SR10A(N) SR10A(N)	17:15:44 17:14:47	6.7 12.3	Middle Bottom	2 3	2	18.23 18.24	8.08 8.10	33.85 33.92	87.50 88.10	6.0 6.0	2.2 2.2	3.8 1.9
HKLR HKLR	HY/2011/03 HY/2011/03	2025-03-10 2025-03-10	Mid-Flood Mid-Flood	Fine	SR10A(N) SR10B(N2)	17:15:33 17:26:39	12.3 1.0	Bottom Surface	3	2	18.24 18.47	8.09 8.09	33.88 33.21	87.70 89.00	6.0 6.1	2.2	2.8 4.2
HKLR	HY/2011/03 HY/2011/03	2025-03-10 2025-03-10	Mid-Flood Mid-Flood	Fine Fine	SR10B(N2) SR10B(N2)	17:26:04 17:25:51	1.0 3.8	Surface Middle	1 2	2	18.45 18.31	8.09 8.09	33.20 33.58	88.90 88.00	6.1 6.0	1.9 2.0	2.5 2.3
HKLR	HY/2011/03 HY/2011/03	2025-03-10 2025-03-10	Mid-Flood Mid-Flood	Fine	SR10B(N2) SR10B(N2)	17:26:28	3.8	Middle	2	2	18.31 18.31	8.09 8.09	33.52 33.73	87.80 88.40	6.0	2.0	2.9
HKLR	HY/2011/03	2025-03-10	Mid-Flood	Fine	SR10B(N2)	17:26:16	6.5 6.5	Bottom	3	1 2	18.30	8.08	33.72	88.10	6.0	2.2	2.8
HKLR	HY/2011/03 HY/2011/03	2025-03-10 2025-03-10	Mid-Flood Mid-Flood	Fine	CS2(A) CS2(A)	15:20:46 15:21:17	1	Surface Surface	1	1 2	18.41 18.42	8.10 8.09	32.48 32.46	92.70 92.40	6.4 6.3	2.1 2.0	3.0 4.4
HKLR HKLR	HY/2011/03 HY/2011/03	2025-03-10 2025-03-10	Mid-Flood Mid-Flood	Fine	CS2(A) CS2(A)	15:21:07 15:20:36	3.3 3.3	Middle Middle	2	1 2	18.27 18.25	8.09 8.10	33.08 33.08	90.60 90.80	6.2 6.2	2.3	3.2 3.0
HKLR	HY/2011/03 HY/2011/03	2025-03-10 2025-03-10	Mid-Flood Mid-Flood	Fine	CS2(A) CS2(A)	15:20:26 15:20:58	5.6 5.6	Bottom Bottom	3	1 2	18.23 18.29	8.10 8.09	33.34 33.25	90.70 90.70	6.2 6.2	2.4	3.4 3.0
HKLR	HY/2011/03	2025-03-10	Mid-Flood	Fine	CS(Mf)5	17:01:21	1.0	Surface	1	1	18.58	8.10	32.91	90.60	6.3	2.1	2.8
HKLR HKLR	HY/2011/03 HY/2011/03	2025-03-10 2025-03-10	Mid-Flood Mid-Flood	Fine	CS(Mf)5 CS(Mf)5	17:02:02 17:01:48	1.0 6.4	Surface Middle	1 2	2	18.57 18.19	8.10 8.06	32.92 33.79	91.10 88.20	6.3 6.1	2.0 2.2	2.4 2.3
HKLR HKLR	HY/2011/03 HY/2011/03	2025-03-10 2025-03-10	Mid-Flood Mid-Flood	Fine	CS(Mf)5 CS(Mf)5	17:01:07 17:01:38	6.4 11.7	Middle Bottom	2	2	18.18 18.19	8.07 8.07	33.79 33.38	88.30 87.10	6.1 6.0	2.2	2.8 3.6
HKLR	HY/2011/03	2025-03-10 2025-03-12	Mid-Flood Mid-Ebb	Fine	CS(Mf)5	17:00:55 11:31:43	11.7 1.0	Bottom Surface	3	2	18.15	8.07 8.11	33.91 33.06	87.10 92.80	6.0	2.3	3.3 3.2
HKLR	HY/2011/03 HY/2011/03	2025-03-12	Mid-Ebb	Fine	IS5 IS5	11:31:08	1.0	Surface	1	2	18.46 18.44	8.11	33.06	92.30	6.9 6.8	2.5	2.8
HKLR HKLR	HY/2011/03 HY/2011/03	2025-03-12 2025-03-12	Mid-Ebb Mid-Ebb	Fine Fine	IS5 IS5	11:30:57 11:31:31	4.2	Middle Middle	2	1 2	18.36 18.37	8.10 8.10	33.34 33.34	91.90 92.10	6.8 6.8	2.6	4.0 3.5
HKLR HKLR	HY/2011/03 HY/2011/03	2025-03-12 2025-03-12	Mid-Ebb Mid-Ebb	Fine	IS5 IS5	11:30:48 11:31:22	7.4 7.4	Bottom Bottom	3	1 2	18.35 18.36	8.09 8.10	33.39 33.38	91.80 92.00	6.8 6.8	2.5	4.7 3.1
HKLR	HY/2011/03	2025-03-12	Mid-Ebb	Fine	IS(Mf)6	11:41:02	1.0	Surface	1	1	18.54	8.11	33.04	95.10	7.0	2.8	3.0
HKLR	HY/2011/03 HY/2011/03	2025-03-12 2025-03-12	Mid-Ebb Mid-Ebb	Fine Fine	IS(Mf)6 IS(Mf)6	11:40:42 11:40:53	1.0 2.2	Surface Bottom	1 3	2	18.54 18.53	8.11 8.11	33.01 33.07	94.50 94.20	7.0 6.9	2.7 3.3	2.3 2.7
HKLR HKLR	HY/2011/03 HY/2011/03	2025-03-12 2025-03-12	Mid-Ebb Mid-Ebb	Fine	IS(Mf)6 IS7	11:40:32 11:51:49	2.2	Bottom Surface	3	2	18.50 18.56	8.11 8.10	33.08 33.03	93.40 95.40	6.9 7.0	3.3 2.0	3.2 3.4
HKLR HKLR	HY/2011/03 HY/2011/03	2025-03-12 2025-03-12	Mid-Ebb Mid-Ebb	Fine	IS7 IS7	11:51:34 11:51:41	1.0 2.4	Surface Bottom	1	2	18.54 18.54	8.10 8.10	33.04 33.09	95.20 95.00	7.0 7.0	2.1 2.2	4.4 3.3
HKLR	HY/2011/03 HY/2011/03 HY/2011/03	2025-03-12	Mid-Ebb Mid-Ebb	Fine	IS7	11:51:23	2.4	Bottom	3	2	18.54 18.51 18.56	8.10	33.10 32.98	94.80	7.0	2.3	3.8
HKLR	HY/2011/03	2025-03-12 2025-03-12	Mid-Ebb	Fine	IS8(N) IS8(N)	12:22:14 12:22:35	1.0	Surface	1	2	18.59	8.08 8.09	32.96	92.50 92.80	6.8 6.8	2.3	3.3 3.4
HKLR HKLR	HY/2011/03 HY/2011/03	2025-03-12 2025-03-12	Mid-Ebb Mid-Ebb	Fine	IS8(N) IS8(N)	12:22:24 12:22:05	2.9 2.9	Bottom Bottom	3	1 2	18.55 18.52	8.07 8.07	33.03 33.08	92.30 92.20	6.8 6.8	2.6 2.7	3.0 4.6
HKLR HKLR	HY/2011/03 HY/2011/03	2025-03-12 2025-03-12	Mid-Ebb Mid-Ebb	Fine Fine	IS(Mf)9 IS(Mf)9	12:01:06 12:00:49	1.0 1.0	Surface Surface	1	1 2	18.54 18.54	8.09 8.09	33.03 33.03	95.00 94.80	7.0 7.0	2.5 2.6	4.3 2.8
HKLR HKLR	HY/2011/03 HY/2011/03	2025-03-12 2025-03-12	Mid-Ebb Mid-Ebb	Fine	IS(Mf)9 IS(Mf)9	12:00:56 12:00:41	2.4 2.4	Bottom Bottom	3	1 2	18.53 18.51	8.09 8.08	33.10 33.10	94.80 94.70	7.0 7.0	2.6 2.6	5.1 4.0
HKLR	HY/2011/03	2025-03-12	Mid-Ebb	Fine	IS10(N)	12:31:35	1.0	Surface	1	1	18.34	8.09	32.13	87.40	6.4	2.2	2.3
HKLR	HY/2011/03 HY/2011/03	2025-03-12 2025-03-12	Mid-Ebb Mid-Ebb	Fine	IS10(N) IS10(N)	12:30:53 12:30:38	1.0 5.4	Surface Middle	1 2	2	18.36 18.13	8.09 8.08	32.12 32.62	87.20 86.50	6.4 6.3	2.3	2.4 1.8
HKLR HKLR	HY/2011/03 HY/2011/03	2025-03-12 2025-03-12	Mid-Ebb Mid-Ebb	Fine	IS10(N) IS10(N)	12:31:20 12:30:26	5.4 9.7	Middle Bottom	2	2	18.13 18.14	8.08 8.08	32.61 32.67	86.40 86.60	6.3 6.3	2.4	2.4
HKLR	HY/2011/03 HY/2011/03	2025-03-12 2025-03-12	Mid-Ebb Mid-Ebb	Fine	IS10(N) SR3(N)	12:31:08 11:15:31	9.7 1.0	Bottom Surface	3	2	18.15 18.47	8.08 8.09	32.65 33.03	86.40 92.80	6.3 6.8	2.6	2.4
HKLR	HY/2011/03	2025-03-12	Mid-Ebb	Fine	SR3(N)	11:15:48	1.0	Surface	1	2	18.47	8.10	33.04	93.60	6.9	2.7	3.3
HKLR	HY/2011/03 HY/2011/03	2025-03-12 2025-03-12	Mid-Ebb Mid-Ebb	Fine Fine	SR3(N) SR3(N)	11:15:24 11:15:38	2.5 2.5	Bottom Bottom	3	1 2	18.46 18.46	8.09 8.10	33.07 33.07	92.20 92.80	6.8 6.8	2.7 2.6	3.2 2.3
HKLR HKLR	HY/2011/03 HY/2011/03	2025-03-12 2025-03-12	Mid-Ebb Mid-Ebb	Fine	SR4(N3) SR4(N3)	12:14:53 12:14:39	1.0	Surface Surface	1	1 2	18.56 18.56	8.09 8.08	32.98 32.98	92.20 91.80	6.8 6.8	1.9 2.0	3.8 2.2
HKLR HKLR	HY/2011/03 HY/2011/03	2025-03-12 2025-03-12	Mid-Ebb Mid-Ebb	Fine	SR4(N3) SR4(N3)	12:14:48 12:14:32	2.8 2.8	Bottom Bottom	3	1 2	18.56 18.49	8.08 8.07	33.04 33.05	91.70 91.50	6.8 6.7	2.1 2.1	4.7 3.2
HKLR HKLR	HY/2011/03 HY/2011/03	2025-03-12 2025-03-12	Mid-Ebb Mid-Ebb	Fine	SR5(N) SR5(N)	12:16:54 12:17:38	1.0 1.0	Surface Surface	1	1	18.29 18.40	8.08 8.09	32.16 32.10	87.50 88.00	6.4 6.4	2.5 2.4	1.7 2.2
HKLR	HY/2011/03	2025-03-12	Mid-Ebb	Fine	SR5(N)	12:17:19	4.5	Middle	2	1	18.14	8.08	32.54	86.70	6.4	2.6	3.1
HKLR	HY/2011/03 HY/2011/03	2025-03-12 2025-03-12	Mid-Ebb Mid-Ebb	Fine Fine	SR5(N) SR5(N)	12:16:42 12:17:06	4.5 7.9	Middle Bottom	2 3	2	18.14 18.17	8.08 8.08	32.53 32.65	86.90 86.80	6.4 6.4	2.7 2.7	2.3 3.4
HKLR HKLR	HY/2011/03 HY/2011/03	2025-03-12 2025-03-12	Mid-Ebb Mid-Ebb	Fine	SR5(N) SR10A(N)	12:16:28 13:20:07	7.9 1.0	Bottom Surface	3	2	18.13 18.44	8.09 8.08	32.68 33.10	86.90 86.10	6.4 6.2	2.8 2.0	3.2 1.8
HKLR	HY/2011/03 HY/2011/03	2025-03-12 2025-03-12	Mid-Ebb Mid-Ebb	Fine Fine	SR10A(N) SR10A(N)	13:19:24 13:19:04	1.0 6.4	Surface Middle	1 2	2	18.45 18.31	8.09 8.08	33.06 33.48	86.20 85.10	6.3 6.2	2.0 2.2	2.3 2.0
HKLR	HY/2011/03	2025-03-12	Mid-Ebb Mid-Ebb	Fine	SR10A(N) SR10A(N)	13:19:52 13:18:52	6.4 11.8	Middle Bottom	2	2	18.31 18.32	8.07	33.46 33.50	84.50 85.20	6.1	2.1	2.5
HKLR	HY/2011/03	2025-03-12	Mid-Ebb	Fine	SR10A(N)	13:19:42	11.8	Bottom	3	1 2	18.32	8.08	33.47	84.60	6.1	2.4	3.8
HKLR	HY/2011/03 HY/2011/03	2025-03-12 2025-03-12	Mid-Ebb Mid-Ebb	Fine	SR10B(N2) SR10B(N2)	13:31:32 13:30:56	1.0	Surface Surface	1	1 2	18.44 18.43	8.07 8.07	33.12 33.12	85.10 85.00	6.2 6.2	2.3 2.3	2.1 3.9
HKLR HKLR	HY/2011/03 HY/2011/03	2025-03-12 2025-03-12	Mid-Ebb Mid-Ebb	Fine	SR10B(N2) SR10B(N2)	13:30:45 13:31:18	3.8 3.8	Middle Middle	2	1 2	18.35 18.36	8.07 8.07	33.33 33.29	84.50 84.40	6.1 6.1	2.3	2.6
HKLR	HY/2011/03	2025-03-12	Mid-Ebb Mid-Ebb	Fine	SR10B(N2) SR10B(N2)	13:30:35	6.5	Bottom	3	1 2	18.35	8.07	33.43	84.70 84.50	6.1	2.3	2.5
HKLR	HY/2011/03	2025-03-12 2025-03-12 2025 03 12	Mid-Ebb	Fine	CS2(A)	13:31:09 11:23:23	1.0	Surface	1	1	18.35	8.09	33.40 32.17	88.60	6.1	2.1	3.0
HKLR	HY/2011/03 HY/2011/03	2025-03-12 2025-03-12	Mid-Ebb Mid-Ebb	Fine Fine	CS2(A) CS2(A)	11:22:48 11:23:13	1.0 3.3	Surface Middle	1 2	2	18.29 18.13	8.09 8.08	32.22 32.54	88.20 87.40	6.4 6.4	2.0 2.6	2.1 3.0
HKLR HKLR	HY/2011/03 HY/2011/03	2025-03-12 2025-03-12	Mid-Ebb Mid-Ebb	Fine	CS2(A) CS2(A)	11:22:39 11:23:04	3.3 5.6	Middle Bottom	2	2	18.12 18.16	8.08 8.08	32.56 32.66	86.70 87.40	6.4 6.4	2.5	1.8 3.3
HKLR	HY/2011/03 HY/2011/03	2025-03-12 2025-03-12	Mid-Ebb Mid-Ebb	Fine	CS2(A) CS(Mf)5	11:22:28 13:01:14	5.6 1.0	Bottom Surface	3	2	18.13 18.60	8.11 8.11	32.72 33.26	86.10 88.50	6.3 6.5	2.3	2.3
HKLR	HY/2011/03	2025-03-12	Mid-Ebb	Fine	CS(Mf)5	13:00:37	1.0	Surface	1	2	18.60	8.11	33.27	88.40	6.5	2.2	5.3
HKLR	HY/2011/03 HY/2011/03	2025-03-12 2025-03-12	Mid-Ebb Mid-Ebb	Fine	CS(Mf)5 CS(Mf)5	13:01:00 13:00:26	6.4 6.4	Middle	2	1 2	18.37 18.37	8.06 8.05	33.88 33.88	87.60 87.70	6.4 6.4	2.5	2.4
HKLR HKLR	HY/2011/03 HY/2011/03	2025-03-12 2025-03-12	Mid-Ebb Mid-Ebb	Fine	CS(Mf)5 CS(Mf)5	13:00:52 13:00:14	11.7 11.7	Bottom Bottom	3	1 2	18.38 18.37	8.08 8.05	33.65 33.92	87.50 88.10	6.4 6.5	2.4 2.4	2.7 4.3
HKLR HKLR	HY/2011/03	2025-03-12	Mid-Flood Mid-Flood	Fine	IS5 IS5	07:02:34 07:01:54	1.0 1.0	Surface Surface	1	1 2	18.37 18.40	8.12 8.13	33.09 33.09	89.90 91.00	6.6 6.7	2.1 2.0	2.4 3.1
	HY/2011/03	2025-03-17			155	07:01:41	4.2	Middle	2	1	18.25	8.09	33.42 33.42	89.00	6.5	2.2	2.6
HKLR	HY/2011/03 HY/2011/03	2025-03-12 2025-03-12 2025-03-13	Mid-Flood	Fine										89.20	6.6		
HKLR HKLR HKLR	HY/2011/03 HY/2011/03 HY/2011/03	2025-03-12 2025-03-12 2025-03-12	Mid-Flood Mid-Flood Mid-Flood	Fine Fine Fine	IS5 IS5	07:02:22 07:02:06	4.2	Middle Bottom	3	2	18.24 18.22	8.10 8.09	33.49	88.80	6.5	2.1 2.2	4.4 2.8
HKLR HKLR	HY/2011/03 HY/2011/03 HY/2011/03 HY/2011/03 HY/2011/03	2025-03-12 2025-03-12	Mid-Flood Mid-Flood Mid-Flood Mid-Flood Mid-Flood	Fine	IS5 IS5 IS5 IS(Mf)6	07:02:22	7.4 7.4 1.0		3 3 1	1 2 1							
HKLR HKLR HKLR HKLR	HY/2011/03 HY/2011/03 HY/2011/03 HY/2011/03	2025-03-12 2025-03-12 2025-03-12 2025-03-12 2025-03-12 2025-03-12	Mid-Flood Mid-Flood Mid-Flood Mid-Flood Mid-Flood Mid-Flood	Fine Fine Fine Fine Fine Fine	IS5 IS5 IS5 IS(Mf)6 IS(Mf)6	07:02:22 07:02:06 07:01:32	7.4 7.4	Bottom Bottom Surface Surface	3	1 2	18.22 18.24 18.40 18.41	8.09 8.09 8.11 8.10	33.49 33.48 33.06 33.06	88.80 88.10 91.00 91.80	6.5 6.7 6.7	2.2 2.3 2.1 2.1	2.8 3.4 3.8 2.7
HKLR HKLR HKLR HKLR HKLR HKLR HKLR	HY/2011/03 HY/2011/03 HY/2011/03 HY/2011/03 HY/2011/03 HY/2011/03 HY/2011/03	2025-03-12 2025-03-12 2025-03-12 2025-03-12 2025-03-12 2025-03-12 2025-03-12 2025-03-12	Mid-Flood Mid-Flood Mid-Flood Mid-Flood Mid-Flood Mid-Flood Mid-Flood	Fine Fine Fine Fine Fine Fine Fine Fine	IS5 IS5 IS(Mf)6 IS(Mf)6 IS(Mf)6 IS(Mf)6	07:02:22 07:02:06 07:01:32 06:51:29 06:51:46 06:51:19 06:51:37	7.4 7.4 1.0 2.3 2.3	Bottom Bottom Surface Surface Bottom Bottom	3 3 1 3 3 3	1 2 1 2 1 2	18.22 18.24 18.40 18.41 18.38 18.39	8.09 8.09 8.11 8.10 8.10 8.10	33.49 33.48 33.06 33.06 33.14 33.12	88.80 88.10 91.00 91.80 90.90 90.70	6.5 6.7 6.7 6.7 6.7 6.6	2.2 2.3 2.1 2.1 2.2 2.2 2.2	2.8 3.4 3.8 2.7 3.0 1.5
HKLR HKLR HKLR HKLR HKLR HKLR HKLR HKLR	HY/2011/03 HY/2011/03 HY/2011/03 HY/2011/03 HY/2011/03 HY/2011/03 HY/2011/03 HY/2011/03 HY/2011/03	2025-03-12 2025-03-12 2025-03-12 2025-03-12 2025-03-12 2025-03-12 2025-03-12 2025-03-12 2025-03-12 2025-03-12	Mid-Flood Mid-Flood Mid-Flood Mid-Flood Mid-Flood Mid-Flood Mid-Flood Mid-Flood Mid-Flood	Fine Fine Fine Fine Fine Fine Fine Fine	155 155 155 15(Mf)6 15(Mf)6 15(Mf)6 15(Mf)6 157 157	07:02:22 07:02:06 07:01:32 06:51:29 06:51:46 06:51:19 06:51:37 06:42:45 06:42:30	7.4 7.4 1.0 2.3 2.3 1.0 1.0	Bottom Bottom Surface Bottom Bottom Surface Surface	3 3 1 3 3 1 1	1 2 1 2 1 2 1 2 1 2	18.22 18.24 18.40 18.41 18.38 18.39 18.42 18.42	8.09 8.09 8.11 8.10 8.10 8.10 8.10 8.12 8.13	33.49 33.48 33.06 33.06 33.14 33.12 33.04 33.07	88.80 88.10 91.00 91.80 90.90 90.70 91.60 91.40	6.5 6.7 6.7 6.7 6.6 6.7 6.7 6.7	2.2 2.3 2.1 2.1 2.2 2.2 1.9 1.9	2.8 3.4 3.8 2.7 3.0 1.5 3.0 3.6
HKLR HKLR HKLR HKLR HKLR HKLR HKLR HKLR	HY/2011/03 HY/2011/03 HY/2011/03 HY/2011/03 HY/2011/03 HY/2011/03 HY/2011/03 HY/2011/03 HY/2011/03 HY/2011/03 HY/2011/03	2025-03-12 2025-03-12 2025-03-12 2025-03-12 2025-03-12 2025-03-12 2025-03-12 2025-03-12 2025-03-12 2025-03-12 2025-03-12 2025-03-12	Mid-Flood Mid-Flood Mid-Flood Mid-Flood Mid-Flood Mid-Flood Mid-Flood Mid-Flood Mid-Flood Mid-Flood Mid-Flood	Fine Fine Fine Fine Fine Fine Fine Fine	155 155 155 15(Mf)6 15(Mf)6 15(Mf)6 15(Mf)6 157 157 157 157	07:02:22 07:02:06 07:01:32 06:51:29 06:51:46 06:51:19 06:51:37 06:42:45 06:42:30 06:42:37 06:42:23	7.4 7.4 1.0 2.3 2.3 1.0 1.0 2.3 2.3 2.3	Bottom Bottom Surface Bottom Bottom Surface Surface Bottom Bottom	3 3 1 3 3 1 1 3 3 3 3	1 2 1 2 1 2 1 2 1 2 2	18.22 18.24 18.40 18.41 18.38 18.39 18.42 18.42 18.42 18.41 18.40	8.09 8.09 8.11 8.10 8.10 8.10 8.10 8.12 8.13 8.11 8.11	33.49 33.48 33.06 33.06 33.14 33.12 33.04 33.07 33.11 33.12	88.80 91.00 91.80 90.90 90.70 91.60 91.40 91.30 91.10	6.5 6.7 6.7 6.7 6.7 6.7 6.7 6.7 6.7 6.7 6.7	2.2 2.3 2.1 2.2 2.2 1.9 1.9 2.1 2.1	2.8 3.4 3.8 2.7 3.0 1.5 3.0 3.6 2.8 2.6
HKLR HKLR HKLR HKLR HKLR HKLR HKLR HKLR	HY/2011/03 HY/2011/03 HY/2011/03 HY/2011/03 HY/2011/03 HY/2011/03 HY/2011/03 HY/2011/03 HY/2011/03 HY/2011/03	2025-03-12 2025-03-12 2025-03-12 2025-03-12 2025-03-12 2025-03-12 2025-03-12 2025-03-12 2025-03-12 2025-03-12 2025-03-12	Mid-Flood Mid-Flood Mid-Flood Mid-Flood Mid-Flood Mid-Flood Mid-Flood Mid-Flood Mid-Flood Mid-Flood	Fine Fine Fine Fine Fine Fine Fine Fine	155 155 155 15(Mf)6 15(Mf)6 15(Mf)6 157 157 157	07:02:22 07:02:06 07:01:32 06:51:29 06:51:46 06:51:19 06:51:37 06:42:45 06:42:30	7.4 7.4 1.0 2.3 2.3 1.0 1.0 2.3	Bottom Bottom Surface Surface Bottom Surface Surface Bottom	3 3 1 3 3 1 1 3	1 2 1 2 1 2 1 2 1 2 1	18.22 18.24 18.40 18.41 18.38 18.39 18.42 18.42 18.41	8.09 8.09 8.11 8.10 8.10 8.10 8.12 8.13 8.11	33.49 33.48 33.06 33.06 33.14 33.12 33.04 33.07 33.11	88.80 88.10 91.00 91.80 90.90 90.70 91.60 91.40 91.30	6.5 6.7 6.7 6.7 6.7 6.6 6.7 6.7 6.7 6.7	2.2 2.3 2.1 2.2 2.2 1.9 1.9 2.1	2.8 3.4 3.8 2.7 3.0 1.5 3.0 3.6 2.8
HKLR HKLR HKLR HKLR HKLR HKLR HKLR HKLR	HY/2011/03 HY/2011/03 HY/2011/03 HY/2011/03 HY/2011/03 HY/2011/03 HY/2011/03 HY/2011/03 HY/2011/03 HY/2011/03 HY/2011/03 HY/2011/03 HY/2011/03	2025-03-12 2025-03-12 2025-03-12 2025-03-12 2025-03-12 2025-03-12 2025-03-12 2025-03-12 2025-03-12 2025-03-12 2025-03-12 2025-03-12 2025-03-12 2025-03-12	Mid-Flood Mid-Flood Mid-Flood Mid-Flood Mid-Flood Mid-Flood Mid-Flood Mid-Flood Mid-Flood Mid-Flood Mid-Flood Mid-Flood Mid-Flood Mid-Flood Mid-Flood	Fine Fine	IS5 IS5 IS(Mf)6 IS(Mf)6 IS(Mf)6 IS(Mf)6 IS7 IS7 IS7 IS7 IS7 IS8(N) IS8(N) IS8(N)	07:02:22 07:02:06 07:01:32 06:51:29 06:51:46 06:51:19 06:51:37 06:42:45 06:42:30 06:42:33 06:09:48 06:10:10 06:09:54	7.4 7.4 1.0 2.3 2.3 1.0 1.0 2.3 2.3 1.0 1.0 1.0 3.0	Bottom Bottom Surface Bottom Bottom Surface Bottom Bottom Surface Surface Bottom	3 3 1 3 3 1 1 3 3 3 1 1 3 3 1 1 3	1 2 1 2 1 2 1 2 1 2 1 2 1 2 1 2 1	18.22 18.24 18.40 18.41 18.38 18.39 18.42 18.42 18.41 18.40 18.42 18.39 18.39 18.39	8.09 8.09 8.11 8.10 8.10 8.10 8.12 8.13 8.11 8.11 8.11 8.10 8.10 8.09	33.49 33.48 33.06 33.06 33.14 33.12 33.04 33.07 33.11 33.12 33.00 33.00 33.00 33.02 33.17	88.80 91.00 91.80 90.90 90.70 91.60 91.40 91.30 91.10 91.20 92.00 90.90	6.5 6.7 6.7 6.7 6.7 6.7 6.7 6.7 6.7 6.7 6.7	2.2 2.3 2.1 2.1 2.2 1.9 1.9 2.1 2.1 2.1 2.1 2.1 2.1 2.2 2.2 2.2	2.8 3.4 3.8 2.7 3.0 1.5 3.0 3.6 2.8 2.6 2.9 3.7 2.4
HKLR HKLR HKLR HKLR HKLR HKLR HKLR HKLR	HY/2011/03 HY/2011/03 HY/2011/03 HY/2011/03 HY/2011/03 HY/2011/03 HY/2011/03 HY/2011/03 HY/2011/03 HY/2011/03 HY/2011/03 HY/2011/03 HY/2011/03 HY/2011/03	2025-03-12 2025-03-12 2025-03-12 2025-03-12 2025-03-12 2025-03-12 2025-03-12 2025-03-12 2025-03-12 2025-03-12 2025-03-12 2025-03-12 2025-03-12 2025-03-12 2025-03-12	Mid-Flood Mid-Flood Mid-Flood Mid-Flood Mid-Flood Mid-Flood Mid-Flood Mid-Flood Mid-Flood Mid-Flood Mid-Flood Mid-Flood Mid-Flood Mid-Flood Mid-Flood Mid-Flood	Fine Fine Fine Fine Fine Fine Fine Fine	155 155 15(Mf)6 15(Mf)6 15(Mf)6 15(Mf)6 15(Mf)6 157 157 157 157 158(N) 158(N) 158(N) 158(N) 158(N) 158(N)	07:02:22 07:02:06 07:01:32 06:51:99 06:51:46 06:51:19 06:42:45 06:42:45 06:42:23 06:42:23 06:09:48 06:10:10 06:09:37 06:32:49	7.4 7.4 1.0 2.3 2.3 1.0 1.0 2.3 2.3 2.3 1.0 1.0 3.0 3.0 1.0	Bottom Bottom Surface Surface Bottom Bottom Surface Surface Surface Surface Surface Surface Surface Surface Surface	3 3 1 1 3 3 1 1 3 3 1 1 1 3 3 1 1 1 3 1 1	1 2 1 2 1 2 1 2 1 2 1 2 1 2 1 2 1 2 1	18.22 18.24 18.40 18.41 18.38 18.38 18.39 18.42 18.42 18.41 18.40 18.42 18.39 18.38 18.38 18.34 18.42	8.09 8.09 8.11 8.10 8.10 8.10 8.12 8.13 8.11 8.11 8.10 8.10 8.09 8.11 8.11	33.49 33.48 33.06 33.06 33.14 33.12 33.04 33.07 33.11 33.12 33.00 33.02 33.02 33.02 33.04	88.80 88.10 91.00 90.90 90.70 91.60 91.40 91.30 91.20 92.00 90.90 90.90 91.30	6.5 6.7 6.7 6.7 6.7 6.7 6.7 6.7 6.7 6.7 6.7	2.2 2.3 2.1 2.2 2.2 1.9 2.1 2.1 2.1 2.1 2.1 2.2 2.2 2.2 2.3 2.0	2.8 3.4 3.8 2.7 3.0 1.5 3.0 3.6 2.8 2.6 2.9 3.7 2.4 4.2 2.0
HKLR HKLR HKLR HKLR HKLR HKLR HKLR HKLR	HY/2011/03 HY/2011/03 HY/2011/03 HY/2011/03 HY/2011/03 HY/2011/03 HY/2011/03 HY/2011/03 HY/2011/03 HY/2011/03 HY/2011/03 HY/2011/03 HY/2011/03 HY/2011/03 HY/2011/03	2025-03-12 2025-03-12 2025-03-12 2025-03-12 2025-03-12 2025-03-12 2025-03-12 2025-03-12 2025-03-12 2025-03-12 2025-03-12 2025-03-12 2025-03-12 2025-03-12 2025-03-12 2025-03-12 2025-03-12 2025-03-12 2025-03-12	Mid-Flood Mid-Flood Mid-Flood Mid-Flood Mid-Flood Mid-Flood Mid-Flood Mid-Flood Mid-Flood Mid-Flood Mid-Flood Mid-Flood Mid-Flood Mid-Flood Mid-Flood Mid-Flood Mid-Flood Mid-Flood Mid-Flood Mid-Flood	Fine Fine Fine Fine Fine Fine Fine Fine	155 155 155 15(Mf)6 15(Mf)6 15(Mf)6 15(Mf)6 157 157 157 157 158(N) 158(N) 158(N) 158(N) 158(N) 158(N) 158(N) 158(N) 15(Mf)9 15(Mf)9	07:02:22 07:02:06 07:01:32 06:51:29 06:51:46 06:51:19 06:51:37 06:42:30 06:42:37 06:42:23 06:09:48 06:09:48 06:09:54 06:09:54 06:30:33 06:32:49 06:32:55	7.4 7.4 1.0 2.3 2.3 1.0 1.0 2.3 2.3 1.0 1.0 3.0 3.0 1.0 1.0 2.5	Bottom Bottom Surface Bottom Bottom Bottom Bottom Surface Surface Surface Bottom Bottom Bottom Bottom	3 3 1 1 3 3 1 1 3 3 1 1 3 3 1 1 3 3 3 1 1 3 3	1 2 1 2 1 2 1 2 1 2 1 2 1 2 1 2 1 2 1	18.22 18.24 18.40 18.41 18.38 18.39 18.42 18.42 18.42 18.41 18.40 18.42 18.39 18.38 18.38 18.38 18.34 18.42 18.43 18.43	8.09 8.09 8.11 8.10 8.10 8.10 8.12 8.13 8.11 8.11 8.11 8.11 8.11 8.11 8.11	33.49 33.48 33.06 33.06 33.14 33.12 33.04 33.04 33.07 33.11 33.12 33.00 33.11 33.12 33.00 33.02 33.17 33.20	88.80 88.10 91.00 90.90 90.70 91.60 91.40 91.40 91.20 92.00 90.90 90.90 91.30 90.90 91.30 90.90 91.30	6.5 6.7 6.7 6.7 6.7 6.7 6.7 6.7 6.7 6.7 6.7	2.2 2.3 2.1 2.1 2.2 1.9 1.9 2.1 2.1 2.1 2.1 2.1 2.2 2.2 2.3 2.0 2.1 2.2	2.8 3.4 3.8 2.7 3.0 1.5 3.0 3.6 2.8 2.6 2.9 3.7 2.4 4.2 2.0 3.3 3.4
HKLR HKLR HKLR HKLR HKLR HKLR HKLR HKLR	HY/2011/03 HY/2011/03 HY/2011/03 HY/2011/03 HY/2011/03 HY/2011/03 HY/2011/03 HY/2011/03 HY/2011/03 HY/2011/03 HY/2011/03 HY/2011/03 HY/2011/03 HY/2011/03	2025-03-12 2025-03-12 2025-03-12 2025-03-12 2025-03-12 2025-03-12 2025-03-12 2025-03-12 2025-03-12 2025-03-12 2025-03-12 2025-03-12 2025-03-12 2025-03-12 2025-03-12 2025-03-12 2025-03-12 2025-03-12 2025-03-12	Mid-Flood Mid-Flood Mid-Flood Mid-Flood Mid-Flood Mid-Flood Mid-Flood Mid-Flood Mid-Flood Mid-Flood Mid-Flood Mid-Flood Mid-Flood Mid-Flood Mid-Flood Mid-Flood Mid-Flood Mid-Flood Mid-Flood	Fine Fine Fine Fine Fine Fine Fine Fine	IS5 IS5 IS(Mf)6 IS(Mf)6 IS(Mf)6 IS(Mf)6 IS(Mf)6 IS7 IS7 IS7 IS7 IS8(N) IS8(N) IS8(N) IS8(N) IS8(N) IS8(N) IS8(N)	07:02:22 07:02:22 06:51:29 06:51:19 06:51:19 06:51:19 06:51:17 06:42:45 06:42:30 06:42:37 06:42:32 06:09:48 06:10:10 06:09:34 06:30:34 06:32:49	7.4 7.4 1.0 2.3 2.3 1.0 1.0 2.3 2.3 2.3 1.0 1.0 3.0 3.0 1.0 1.0 1.0	Bottom Bottom Surface Surface Bottom Bottom Surface Bottom Surface Bottom Surface Surface Surface Surface Surface	3 3 1 3 3 1 1 3 3 1 3 3 3 1 1 3 1 1	1 2 1 2 1 2 1 2 1 2 1 2 1 2 1 2 1 2 2 1 2 2	18.22 18.24 18.40 18.41 18.39 18.42 18.42 18.42 18.41 18.42 18.41 18.42 18.41 18.42 18.38 18.34 18.34 18.42 18.43 18.40 18.35	8.09 8.09 8.11 8.11 8.10 8.10 8.10 8.10 8.12 8.13 8.11 8.11 8.11 8.11 8.11 8.11 8.11	33.49 33.48 33.06 33.06 33.14 33.12 33.07 33.11 33.12 33.00 33.07 33.11 33.12 33.00 33.02 33.17 33.20 33.04 33.02 33.12 33.14	88.80 88.10 91.00 90.90 90.90 91.60 91.40 91.40 91.10 92.00 90.90 90.90 90.90 91.30 91.50 90.90 90.90	6.5 6.7 6.7 6.7 6.7 6.7 6.7 6.7 6.7 6.7 6.7	2.2 2.3 2.1 2.2 1.9 2.1 2.1 2.1 2.1 2.1 2.1 2.1 2.1 2.2 2.2	2.8 3.4 3.8 2.7 3.0 1.5 3.0 3.6 2.8 2.6 2.9 3.7 2.4 4.2 2.0 3.3
HKLR HKLR HKLR HKLR HKLR HKLR HKLR HKLR	HY/2011/03 HY/2011/03 HY/2011/03 HY/2011/03 HY/2011/03 HY/2011/03 HY/2011/03 HY/2011/03 HY/2011/03 HY/2011/03 HY/2011/03 HY/2011/03 HY/2011/03 HY/2011/03 HY/2011/03 HY/2011/03 HY/2011/03	2025-03-12 2025-03-12	Mid-Flood Mid-Flood	Fine Fine Fine Fine Fine Fine Fine Fine	155 155 155 155 155 15(Mf)6 15(Mf)6 157 157 157 157 157 157 157 157 157 157	07:02:22 07:02:22 06:51:29 06:51:46 06:51:37 06:42:45 06:42:30 06:42:32 06:09:48 06:42:23 06:09:48 06:09:48 06:09:48 06:09:54 06:32:49 06:32:49 06:32:49 06:32:49 06:32:49 06:32:49 06:32:40	7.4 7.4 1.0 1.0 2.3 1.0 2.3 1.0 1.0 2.3 2.3 1.0 1.0 1.0 2.3 2.3 1.0 1.0 2.5 2.5 2.5 1.0	Bottom Bottom Surface Surface Bottom Surface Bottom Bottom Surface Surface Bottom Bottom Bottom Surface Surface Surface Surface Surface	3 3 1 1 3 3 1 1 3 3 1 1 1 3 3 1 1 1 3 3 3 1 1 1 1 1 1 1 1 3 3 1 1 1 1 1 3 1 1 1 1 3 1 1 1 1 3 1 1 1 1 1 1 3 1	1 2 1 2 1 2 1 2 1 2 1 2 1 2 1 2 1 2 1 2	18.22 18.24 18.40 18.41 18.39 18.42 18.42 18.42 18.42 18.41 18.42 18.44 18.42 18.38 18.34 18.34 18.44 18.43 18.44 18.43 18.44 18.45 18.43 18.40 18.35 18.18 18.21	8.09 8.09 8.11 8.11 8.10 8.10 8.10 8.10 8.10 8.12 8.13 8.11 8.11 8.10 8.10 8.10 8.11 8.11 8.11	33.49 33.48 33.06 33.06 33.12 33.04 33.12 33.04 33.07 33.11 33.12 33.00 33.07 33.07 33.07 33.02 33.02 33.02 33.02 33.04 33.02 33.04 33.02 33.12 33.14 33.14	88.80 88.10 91.00 90.90 90.90 91.60 91.40 91.30 91.30 91.30 91.20 90.90 90.90 90.90 91.50 90.90 90.90 87.60 87.40	6.5 6.7 6.7 6.7 6.7 6.7 6.7 6.7 6.7 6.7 6.7	2.2 2.3 2.1 2.1 2.2 2.2 1.9 2.1 2.1 2.1 2.1 2.1 2.2 2.2 2.3 2.0 2.1 2.2 2.2 2.2 2.2 2.2 2.2 2.2 2.2 2.2	2.8 3.4 3.8 2.7 3.0 3.6 2.8 2.6 2.9 3.7 2.4 4.2 2.0 3.3 4.4 4.6 2.5 2.4
HKLR HKLR HKLR HKLR HKLR HKLR HKLR HKLR	HY/2011/03 HY/2011/03 HY/2011/03 HY/2011/03 HY/2011/03 HY/2011/03 HY/2011/03 HY/2011/03 HY/2011/03 HY/2011/03 HY/2011/03 HY/2011/03 HY/2011/03 HY/2011/03 HY/2011/03 HY/2011/03 HY/2011/03 HY/2011/03	2025-03-12 2025-03-12	Mid-Flood Mid-Flood	Fine Fine Fine Fine Fine Fine Fine Fine	155 155 155 155 155 150 150 150 157 157 157 157 157 157 157 157 157 157	07:02:22 07:02:26 07:02:26 06:51:29 06:51:29 06:51:40 06:51:40 06:51:47 06:51:47 06:42:45 06:42:30 06:42:30 06:42:32 06:42:31 06:42:32 06:42:32 06:42:42 06:32:49 06:32:49 06:32:40 06:32:55 06:32:40 06:32:55 06:32:40 06:32:55 06:32:40 06:32:55 06:32:40 06:32:55 06:32:40 06:32:55 06:32:40 06:32:55 06:32:40 06:32:55 06:32:40 06:32:55 06:32:40 05:30 06:32:55 05 05 05 05 05 05 05 05 05 05 05 05 0	7.4 7.4 1.0 2.3 2.3 1.0 2.3 1.0 1.0 1.0 1.0 2.3 2.3 1.0 1.0 1.0 2.3 2.3 1.0 1.0 1.0 1.0 1.0 2.5 2.5 2.5 1.0 1.0 2.5 2.5 2.5 2.5 2.5 2.5 2.5 2.5 2.5 2.5	Bottom Bottom Surface Bottom Bottom Surface Surface Bottom Bottom Surface Surface Bottom Surface Bottom Surface Bottom Surface Bottom Surface Bottom	3 3 1 1 3 3 3 1 1 3 3 1 1 3 3 1 1 1 3 3 1 1 1 2 2	1 2 1 2 1 2 1 2 1 2 1 2 1 2 1 2 1 2 1 2	18.22 18.24 18.40 18.40 18.41 18.38 18.39 18.42 18.42 18.42 18.41 18.42 18.41 18.42 18.38 18.34 18.34 18.42 18.34 18.42 18.34 18.43 18.40 18.35 18.18 18.19 18.21 18.08	8.09 8.09 8.11 8.11 8.10 8.10 8.10 8.10 8.10 8.11 8.11	33.49 33.48 33.06 33.06 33.01 33.02 33.04 33.04 33.04 33.04 33.04 33.07 33.01 33.02 33.03 33.04 33.04 33.04 33.12 33.14 32.43 32.43 32.43	88.80 88.10 91.00 91.80 90.70 91.40 91.40 91.40 91.20 92.00 90.90 90.90 90.90 91.30 91.50 90.90 90.90 90.90 90.90 90.90 90.90 90.90 90.90 90.90 90.90 90.90 90.90 90.90 90.90 90.90 90.90 91.00 90.90 87.60 87.60 87.60 86.80 80.80 80	$\begin{array}{c} 6.5\\ 6.5\\ 6.7\\ 6.7\\ 6.7\\ 6.7\\ 6.7\\ 6.7\\ 6.7\\ 6.7$	2.2 2.3 2.1 2.1 2.2 2.2 2.2 1.9 1.9 2.1 2.1 2.1 2.1 2.2 2.2 2.2 2.3 2.3 2.3 2.1 2.1 2.2 2.2 2.2 2.2 2.2 2.1 2.1 2.1	2.8 3.4 3.8 3.7 3.0 1.5 3.0 3.6 2.8 2.6 2.9 3.7 2.4 4.2 2.0 3.3 4.6 2.5 2.4 4.6 2.5 2.4 3.4 3.4 3.4 3.4 3.2
HKLR HKLR HKLR HKLR HKLR HKLR HKLR HKLR	HY/2011/03 HY/2011/03 HY/2011/03 HY/2011/03 HY/2011/03 HY/2011/03 HY/2011/03 HY/2011/03 HY/2011/03 HY/2011/03 HY/2011/03 HY/2011/03 HY/2011/03 HY/2011/03 HY/2011/03 HY/2011/03 HY/2011/03 HY/2011/03 HY/2011/03	2025-03-12 2025-03-12	Mid-Flood Mid-Flood	Fine Fine Fine Fine Fine Fine Fine Fine	155 155 155 155 155 154 154 154 157 157 157 157 157 157 157 157 157 157	07:02:22 07:02:26 07:02:26 07:02:26 06:51:29 06:51:46 06:51:19 06:51:46 06:51:37 06:42:45 06:42:30 06:42:30 06:42:30 06:42:30 06:42:30 06:42:30 06:42:30 06:42:30 06:42:30 06:42:30 06:42:40 06:42:40 06:42:40 06:32:40 06:32:40 06:32:40 06:32:40 06:32:40 06:32:40 06:32:40 06:32:40 06:32:40 06:32:40 06:32:50 06:32:40 06:32:51 06:32:31 06:32:31 06:32:32 06:32:31 06:32:32 05:32 05:32 05:32 05:32 05:32 05:32 05:32 05:32 05:32 05:32 05:32	7.4 7.4 1.0 1.0 2.3 2.3 1.0 1.0 2.3 1.0 1.0 2.3 1.0 1.0 2.3 1.0 1.0 2.3 2.3 1.0 1.0 2.3 1.0 1.0 2.5 2.5 2.5 1.0 1.0 2.5 2.5 2.5 2.5 1.0 1.0 2.3 2.3 2.3 2.3 2.3 2.3 2.3 2.3 2.3 2.3	Bottom Bottom Surface Surface Bottom Surface Surface Bottom Bottom Bottom Surface Surface Surface Surface Surface Surface Middle Bottom	3 3 1 1 3 3 3 1 1 3 3 1 1 3 3 1 1 1 3 3 1 1 1 2 2 2 3 3	1 2 1 2 1 2 1 2 1 2 1 2 1 2 1 2 1 2 1 2	18.22 18.24 18.40 18.40 18.41 18.38 18.39 18.42 18.42 18.41 18.42 18.41 18.42 18.38 18.34 18.34 18.34 18.34 18.42 18.34 18.42 18.35 18.15 18.15 18.06 18.10 18.00 18	8.09 8.09 8.11 8.10 8.10 8.10 8.10 8.10 8.12 8.13 8.11 8.11 8.11 8.11 8.10 8.09 8.09 8.09 8.09 8.09 8.09	33.49 33.48 33.06 33.06 33.04 33.14 33.14 33.14 33.14 33.14 33.14 33.14 33.11 33.02 33.12 33.02 33.03 33.04 33.04 33.04 33.12 32.81 </td <td>88.80 88.10 91.00 91.00 91.70 91.70 91.40 91.40 91.40 91.20 92.00 90.90 90.90 90.90 90.90 90.90 90.90 90.90 90.90 90.90 87.60 86.80 86.60</td> <td>$\begin{array}{c} 6.5\\ 6.5\\ 6.7\\ 6.7\\ 6.7\\ 6.7\\ 6.7\\ 6.7\\ 6.7\\ 6.7$</td> <td>2.2 2.3 2.1 2.1 2.2 2.2 2.2 2.2 2.1 2.1 2.1 2.1</td> <td>2.8 3.4 3.8 2.7 3.0 1.5 3.0 3.6 2.8 2.6 2.9 3.7 2.4 4.2 2.0 3.3 4.2 2.0 3.3 4.2 2.5 2.4 3.4 3.4 3.2 2.0 3.4 2.5 2.4 3.2 2.0 3.4 3.4 3.4 3.4 3.4 3.4 3.4 3.6 3.6 3.6 3.6 3.6 3.6 3.6 3.6 3.6 3.6</td>	88.80 88.10 91.00 91.00 91.70 91.70 91.40 91.40 91.40 91.20 92.00 90.90 90.90 90.90 90.90 90.90 90.90 90.90 90.90 90.90 87.60 86.80 86.60	$\begin{array}{c} 6.5\\ 6.5\\ 6.7\\ 6.7\\ 6.7\\ 6.7\\ 6.7\\ 6.7\\ 6.7\\ 6.7$	2.2 2.3 2.1 2.1 2.2 2.2 2.2 2.2 2.1 2.1 2.1 2.1	2.8 3.4 3.8 2.7 3.0 1.5 3.0 3.6 2.8 2.6 2.9 3.7 2.4 4.2 2.0 3.3 4.2 2.0 3.3 4.2 2.5 2.4 3.4 3.4 3.2 2.0 3.4 2.5 2.4 3.2 2.0 3.4 3.4 3.4 3.4 3.4 3.4 3.4 3.6 3.6 3.6 3.6 3.6 3.6 3.6 3.6 3.6 3.6
HKLR HKLR HKLR HKLR HKLR HKLR HKLR HKLR	HY/2011/03 HY/2011/03 HY/2011/03 HY/2011/03 HY/2011/03 HY/2011/03 HY/2011/03 HY/2011/03 HY/2011/03 HY/2011/03 HY/2011/03 HY/2011/03 HY/2011/03 HY/2011/03 HY/2011/03 HY/2011/03 HY/2011/03	2025-03-12 2025-03-12	Mid-Flood Mid-Flood	Fine Fine Fine Fine Fine Fine Fine Fine	155 155 155 155 155 150 150 150 150 151 151 157 157 157 157 158(M) 158(N) 150(N) 150(N) 1510(N) 1510(N)	07:02:22 07:02:26 07:02:26 05:51:29 06:51:29 06:51:46 06:51:37 06:42:45 06:42:37 06:42:37 06:42:37 06:42:37 06:42:38 06:09:54 06:09:54 06:32:49 06:33:03 06:32:49 06:32:30 06:32:40 06:32:40 06:32:40 06:32:40 06:32:40 06:32:40 06:32:41 06:32:40 06:32:41 06:32:42 06:32:41 06:32:42 06:	7.4 7.4 1.0 1.0 2.3 2.3 1.0 2.3 1.0 1.0 2.3 1.0 1.0 1.0 2.3 1.0 1.0 1.0 2.5 1.0 1.0 2.5 1.0 1.0 2.5 1.0 2.5 1.0 2.5 1.0 2.5 2.5 1.0 2.5 2.5 2.5 2.5 2.5 2.5 2.5 2.5 2.5 2.5	Bottom Bottom Surface Surface Bottom Surface Bottom Surface Surface Bottom Bottom Surface Bottom Bottom Surface Bottom Surface Bottom Bottom Surface Bottom	3 3 1 1 3 1 3 1 3 1 3 1 3 1 3 1 3 1 3 1 2 2 3	1 2 1 2 1 1 2 2 1 2 2 2 1 2 2 2 1 2 2 2 2 1 2	18.22 18.24 18.24 18.40 18.41 18.38 18.39 18.42 18.42 18.42 18.42 18.42 18.43 18.39 18.38 18.34 18.34 18.43 18.43 18.43 18.43 18.43 18.43 18.43 18.43 18.44 18.35 18.42 18.42 18.36 18.06 18.10	8.09 8.09 8.11 8.11 8.10 8.10 8.10 8.10 8.10 8.13 8.11 8.11 8.11 8.11 8.10 8.09 8.11 8.11 8.11 8.11 8.11 8.11 8.11 8.1	33.49 33.48 33.06 33.06 33.06 33.14 33.12 33.07 33.13 33.07 33.13 33.07 33.12 33.07 33.12 33.07 33.12 33.00 33.01 33.02 33.12 33.14 32.43 32.79 32.80	88.80 88.10 91.00 90.90 90.90 91.80 91.40 91.40 91.30 91.20 92.00 90.90 90.90 91.30 91.50 90.90 91.50 90.90 87.60 87.40 86.40 86.60	6.5 6.7 6.7 6.7 6.7 6.7 6.7 6.7 6.7 6.7 6.7	2.2 2.3 2.1 2.1 2.2 2.2 1.9 2.1 2.1 2.1 2.1 2.1 2.2 2.2 2.3 2.0 2.1 2.2 2.2 2.2 2.2 2.2 2.2 2.2 2.2 2.2	2.8 3.4 3.8 2.7 3.0 1.5 3.0 1.5 3.6 2.8 2.9 3.7 2.4 4.2 2.0 3.3 3.4 4.6 2.5 2.4 2.4 3.3 3.4 4.6 2.5 2.4 2.4 2.2 2.0

Project	Works	Date (yyyy-mm-dd)	Tide	Weather Condition	Station	Time	Depth, m	Level Level	ode Rep	olicate	Temperature, °C	рН	Salinity, ppt	DO, %	DO, mg/L	Turbidity, NTU	SS, mg/L
HKLR HKLR	HY/2011/03 HY/2011/03	2025-03-12 2025-03-12	Mid-Flood Mid-Flood	Fine	SR3(N) SR4(N3)	07:13:34 06:19:39	2.6	Bottom 3 Surface 1		2	18.38 18.40	8.12 8.11	33.13 33.02	89.50 91.20	6.6 6.7	2.5	2.5 4.5
HKLR	HY/2011/03 HY/2011/03	2025-03-12 2025-03-12	Mid-Flood Mid-Flood	Fine	SR4(N3) SR4(N3)	06:19:59 06:19:49	1.0 2.8	Surface 1 Bottom 3		2	18.42 18.37	8.11 8.09	33.02 33.18	91.20 90.90	6.7 6.7	1.8 2.0	3.8 2.2
HKLR HKLR	HY/2011/03 HY/2011/03	2025-03-12 2025-03-12	Mid-Flood Mid-Flood	Fine	SR4(N3) SR5(N)	06:19:30 06:38:44	2.8	Bottom 3 Surface 1		2	18.34 18.20	8.09 8.09	33.20 32.45	91.10 86.80	6.7 6.4	1.9 2.2	2.2 5.7
HKLR	HY/2011/03 HY/2011/03	2025-03-12 2025-03-12	Mid-Flood Mid-Flood	Fine	SR5(N) SR5(N)	06:37:57 06:38:29	1 4.6	Surface 1 Middle 2		2	18.19 18.11	8.09	32.46	86.90 86.10	6.4 6.3	2.3	2.9
HKLR	HY/2011/03	2025-03-12	Mid-Flood	Fine	SR5(N)	06:37:43	4.6	Middle 2		2	18.10	8.08	32.74	86.10	6.3	2.7	3.4
HKLR HKLR	HY/2011/03 HY/2011/03	2025-03-12 2025-03-12	Mid-Flood Mid-Flood	Fine	SR5(N) SR5(N)	06:38:16 06:37:31	8.1 8.1	Bottom 3 Bottom 3		2	18.09 18.09	8.08 8.08	32.82 32.82	86.10 86.20	6.3 6.3	2.5 2.4	2.7
HKLR	HY/2011/03 HY/2011/03	2025-03-12 2025-03-12	Mid-Flood Mid-Flood	Fine	SR10A(N) SR10A(N)	05:38:43 05:39:25	1	Surface 1 Surface 1		1	18.37 18.37	8.09 8.09	32.87 32.87	85.10 85.40	6.2 6.2	2.4	3.7 2.9
HKLR	HY/2011/03 HY/2011/03	2025-03-12 2025-03-12	Mid-Flood Mid-Flood	Fine	SR10A(N) SR10A(N)	05:39:09	6.5 6.5	Middle 2 Middle 2		1	18.23 18.23	8.09 8.09	33.26 33.26	84.00 84.20	6.1 6.1	2.7 2.8	4.4 3.4
HKLR	HY/2011/03	2025-03-12	Mid-Flood	Fine	SR10A(N)	05:38:58	12.0	Bottom 3		1	18.25	8.08	33.32	84.20	6.1	2.9	2.4
HKLR	HY/2011/03 HY/2011/03	2025-03-12 2025-03-12	Mid-Flood Mid-Flood	Fine	SR10A(N) SR10B(N2)	05:38:20 05:29:35	12.0	Bottom 3 Surface 1		2	18.23 18.39	8.09 8.09	33.30 32.86	84.30 87.30	6.1 6.3	3.0 2.1	2.4 2.0
HKLR HKLR	HY/2011/03 HY/2011/03	2025-03-12 2025-03-12	Mid-Flood Mid-Flood	Fine	SR10B(N2) SR10B(N2)	05:28:51 05:28:34	1.0	Surface 1 Middle 2		2	18.39 18.27	8.08 8.07	32.83 33.11	87.60 86.30	6.4 6.3	2.1 2.2	2.1
HKLR	HY/2011/03 HY/2011/03	2025-03-12 2025-03-12	Mid-Flood Mid-Flood	Fine	SR10B(N2) SR10B(N2)	05:29:17 05:29:03	3.8	Middle 2 Bottom 3		2	18.29 18.27	8.08 8.08	33.07 33.22	85.60 85.30	6.2 6.2	2.2	3.0
HKLR	HY/2011/03 HY/2011/03	2025-03-12 2025-03-12	Mid-Flood Mid-Flood	Fine	SR10B(N2) CS2(A)	05:28:22 07:33:21	6.5 1	Bottom 3 Surface 1		2	18.23 18.12	8.06	33.27 32.30	86.10 87.30	6.3 6.4	2.4	2.0
HKLR	HY/2011/03	2025-03-12	Mid-Flood	Fine	CS2(A)	07:32:49	1	Surface 1		2	18.12	8.10	32.30	87.70	6.4	2.4	2.3
HKLR	HY/2011/03 HY/2011/03	2025-03-12 2025-03-12	Mid-Flood Mid-Flood	Fine	CS2(A) CS2(A)	07:33:11 07:32:37	3.4 3.4	Middle 2 Middle 2		1	18.05 18.05	8.09 8.10	32.52 32.51	86.80 87.10	6.4 6.4	2.5 2.4	3.7 2.8
HKLR HKLR	HY/2011/03 HY/2011/03	2025-03-12 2025-03-12	Mid-Flood Mid-Flood	Fine	CS2(A) CS2(A)	07:32:26 07:33:01	5.7 5.7	Bottom 3 Bottom 3		2	18.01 18.03	8.10 8.09	32.65 32.64	87.40 86.70	6.4 6.4	2.5	3.1 2.5
HKLR HKLR	HY/2011/03 HY/2011/03	2025-03-12 2025-03-12	Mid-Flood Mid-Flood	Fine	CS(Mf)5 CS(Mf)5	05:34:52 05:34:08	1.0	Surface 1 Surface 1		1	18.40 18.39	8.12 8.10	33.07 33.09	91.90 92.00	6.7 6.8	2.2	2.4 2.0
HKLR	HY/2011/03 HY/2011/03	2025-03-12	Mid-Flood	Fine	CS(Mf)5	05:34:36	6.3	Middle 2		1 2	18.22	8.10	33.51	90.70 91.30	6.7	2.4	3.2
HKLR	HY/2011/03	2025-03-12 2025-03-12	Mid-Flood Mid-Flood	Fine	CS(Mf)5 CS(Mf)5	05:33:56 05:33:46	11.6	Bottom 3		1	18.23 18.23	8.08 8.08	33.51 33.56	91.20	6.7 6.7	2.4 2.5	2.4
HKLR	HY/2011/03 HY/2011/03	2025-03-12 2025-03-14	Mid-Flood Mid-Ebb	Fine Fine	CS(Mf)5 IS5	05:34:24 12:28:52	11.6 1.0	Bottom 3 Surface 1		2	18.23 18.68	8.09 8.10	33.58 32.08	90.50 90.80	6.6 6.8	2.4 2.6	2.9 4.0
HKLR HKLR	HY/2011/03 HY/2011/03	2025-03-14 2025-03-14	Mid-Ebb Mid-Ebb	Fine	IS5 IS5	12:29:31 12:29:16	1.0 4.3	Surface 1 Middle 2		2	18.70 18.52	8.10 8.06	32.07 32.57	90.50 89.00	6.8 6.7	2.5 2.9	4.1 3.1
HKLR	HY/2011/03 HY/2011/03	2025-03-14 2025-03-14	Mid-Ebb Mid-Ebb	Fine	IS5 IS5	12:28:40	4.3	Middle 2 Bottom 3		2	18.50	8.06	32.60	88.70 87.50	6.7	2.7	2.6
HKLR	HY/2011/03	2025-03-14	Mid-Ebb	Fine	IS5	12:29:08	7.5	Bottom 3		2	18.49	8.06	32.66	88.80	6.7	2.8	4.0
HKLR	HY/2011/03 HY/2011/03	2025-03-14 2025-03-14	Mid-Ebb Mid-Ebb	Fine	IS(Mf)6 IS(Mf)6	12:38:09 12:37:51	1.0	Surface 1 Surface 1		1	18.72 18.72	8.09 8.09	32.05 32.03	92.10 92.60	6.9 6.9	2.4 2.5	3.0 3.0
HKLR HKLR	HY/2011/03 HY/2011/03	2025-03-14 2025-03-14	Mid-Ebb Mid-Ebb	Fine	IS(Mf)6 IS(Mf)6	12:38:00 12:37:41	2.2 2.2	Bottom 3 Bottom 3		1 2	18.71 18.68	8.09 8.09	32.10 32.10	90.20 89.20	6.8 6.7	2.9 3.0	3.7 4.5
HKLR	HY/2011/03 HY/2011/03	2025-03-14 2025-03-14	Mid-Ebb Mid-Ebb	Fine	IS7 IS7	12:48:25 12:48:09	1.0	Surface 1 Surface 1		1	18.85 18.80	8.09 8.10	32.28 32.30	95.00 92.70	7.1 6.9	2.1	5.4 4.4
HKLR	HY/2011/03	2025-03-14 2025-03-14 2025-03-14	Mid-Ebb Mid-Ebb	Fine	IS7 IS7	12:48:09 12:47:58 12:48:16	2.3	Bottom 3 Bottom 3		1 2	18.80 18.79 18.80	8.10 8.10 8.10	32.32	92.70 90.10 90.90	6.7	2.4	2.8
HKLR	HY/2011/03 HY/2011/03	2025-03-14	Mid-Ebb	Fine	IS8(N)	13:18:38	2.3	Surface 1		1	18.82	8.09	32.32 32.22	90.30	6.8 6.8	2.4 2.5	2.9
HKLR HKLR	HY/2011/03 HY/2011/03	2025-03-14 2025-03-14	Mid-Ebb Mid-Ebb	Fine	IS8(N) IS8(N)	13:18:57 13:18:28	1.0 2.9	Surface 1 Bottom 3		2	18.84 18.78	8.09 8.09	32.21 32.28	92.20 88.10	6.9 6.6	2.4 2.7	3.1 2.6
HKLR	HY/2011/03 HY/2011/03	2025-03-14 2025-03-14	Mid-Ebb Mid-Ebb	Fine	IS8(N) IS(Mf)9	13:18:47 12:57:10	2.9	Bottom 3 Surface 1		2	18.80 18.72	8.08 8.09	32.26 32.22	89.70 90.70	6.7 6.8	2.6	3.1 2.2
HKLR	HY/2011/03	2025-03-14	Mid-Ebb	Fine	IS(Mf)9	12:56:54	1.0	Surface 1		2	18.72	8.09	32.21	90.40	6.8	2.7	2.7
HKLR	HY/2011/03 HY/2011/03	2025-03-14 2025-03-14	Mid-Ebb Mid-Ebb	Fine	IS(Mf)9 IS(Mf)9	12:57:01 12:56:45	2.5 2.5	Bottom 3 Bottom 3		1	18.72 18.70	8.09 8.09	32.26 32.28	90.10 90.80	6.8 6.8	2.7	4.6 4.8
HKLR	HY/2011/03 HY/2011/03	2025-03-14 2025-03-14	Mid-Ebb Mid-Ebb	Fine	IS10(N) IS10(N)	13:26:11 13:26:51	1.0	Surface 1 Surface 1		2	18.60 18.64	8.09 8.10	31.57 31.51	88.20 88.10	6.1 6.1	2.3	3.6
HKLR HKLR	HY/2011/03 HY/2011/03	2025-03-14 2025-03-14	Mid-Ebb Mid-Ebb	Fine	IS10(N) IS10(N)	13:25:56 13:26:35	5.4 5.4	Middle 2 Middle 2		1	18.25 18.26	8.05 8.05	32.56 32.55	85.00 86.00	5.9 6.0	2.8	2.8
HKLR	HY/2011/03 HY/2011/03	2025-03-14 2025-03-14	Mid-Ebb Mid-Ebb	Fine	IS10(N) IS10(N)	13:26:23 13:25:45	9.7 9.7	Bottom 3 Bottom 3		1	18.33 18.25	8.06 8.05	32.56 32.61	85.60 84.80	5.9 5.9	3.1 3.0	2.9 4.0
HKLR	HY/2011/03	2025-03-14	Mid-Ebb	Fine	SR3(N)	12:12:38	1.0	Surface 1		1	18.75	8.09	32.04	90.40	6.8	2.7	2.7
HKLR	HY/2011/03 HY/2011/03	2025-03-14 2025-03-14	Mid-Ebb Mid-Ebb	Fine Fine	SR3(N) SR3(N)	12:12:55 12:12:30	1.0 2.3	Surface 1 Bottom 3		2	18.74 18.64	8.08 8.10	32.02 32.15	90.80 87.20	6.8 6.3	2.6 2.8	3.7
HKLR HKLR	HY/2011/03 HY/2011/03	2025-03-14 2025-03-14	Mid-Ebb Mid-Ebb	Fine	SR3(N) SR4(N3)	12:12:45 13:10:31	2.3	Bottom 3 Surface 1		2	18.74 18.79	8.08 8.09	32.08 32.09	89.10 93.50	6.7 7.0	2.6	3.7 4.2
HKLR HKLR	HY/2011/03 HY/2011/03	2025-03-14 2025-03-14	Mid-Ebb Mid-Ebb	Fine	SR4(N3) SR4(N3)	13:10:15 13:10:07	1.0	Surface 1 Bottom 3		2	18.83 18.68	8.09 8.08	31.63 32.26	91.60 89.40	6.9 6.7	2.3 2.5	3.0 4.3
HKLR	HY/2011/03	2025-03-14	Mid-Ebb	Fine	SR4(N3)	13:10:23	2.9	Bottom 3		2	18.81	8.09	32.17	90.00	6.7	2.5	3.4
HKLR	HY/2011/03 HY/2011/03	2025-03-14 2025-03-14	Mid-Ebb Mid-Ebb	Fine	SR5(N) SR5(N)	13:16:37 13:17:19	1.0	Surface 1 Surface 1		1	18.55 18.64	8.09 8.10	31.66 31.55	87.70 88.40	6.1 6.1	2.5 2.5	2.5 3.2
HKLR HKLR	HY/2011/03 HY/2011/03	2025-03-14 2025-03-14	Mid-Ebb Mid-Ebb	Fine	SR5(N) SR5(N)	13:16:26 13:17:02	4.5	Middle 2 Middle 2		2	18.29 18.27	8.05 8.05	32.37 32.44	84.90 85.20	5.9 5.9	3.0	4.0
HKLR	HY/2011/03 HY/2011/03	2025-03-14 2025-03-14	Mid-Ebb Mid-Ebb	Fine	SR5(N) SR5(N)	13:16:50 13:16:12	8.0 8.0	Bottom 3 Bottom 3		1	18.30 18.24	8.05 8.03	32.55 32.64	85.40 83.90	5.9 5.8	3.2 3.1	3.8 3.8
HKLR	HY/2011/03	2025-03-14	Mid-Ebb Mid-Ebb	Fine	SR10A(N) SR10A(N)	14:15:54	1.0	Surface 1 Surface 1		1	18.67	8.12	32.51	89.60 90.20	6.1	2.2	3.4
HKLR	HY/2011/03 HY/2011/03	2025-03-14 2025-03-14	Mid-Ebb	Fine	SR10A(N) SR10A(N)	14:15:02	6.7	Middle 2		2	18.72 18.39	8.13 8.07	32.39 33.33	90.20 87.10	6.2 6.0	2.4 2.4	2.8
HKLR HKLR	HY/2011/03 HY/2011/03	2025-03-14 2025-03-14	Mid-Ebb Mid-Ebb	Fine	SR10A(N) SR10A(N)	14:14:42 14:14:18	6.7 12.3	Middle 2 Bottom 3		2	18.38 18.39	8.09 8.11	33.40 33.39	87.30 87.30	6.0 6.0	2.4	3.2
HKLR HKLR	HY/2011/03 HY/2011/03	2025-03-14	Mid-Ebb Mid-Ebb	Fine	SR10A(N) SR10B(N2)	14:15:25 14:25:31	12.3 1.0	Bottom 3 Surface 1		2	18.37 18.75	8.07 8.09	33.39 32.29	86.80 89.90	6.0 6.2	3.0 2.1	3.0 2.9
HKLR	HY/2011/03 HY/2011/03 HY/2011/03	2025-03-14 2025-03-14 2025-03-14	Mid-Ebb Mid-Ebb	Fine	SR10B(N2) SR10B(N2)	14:26:07 14:25:19	1.0	Surface 1 Middle 2		2	18.70 18.38	8.09 8.07	32.34 33.33	90.10 86.90	6.2	2.2 2.2	3.6
HKLR	HY/2011/03	2025-03-14	Mid-Ebb	Fine	SR10B(N2)	14:25:55	3.9	Middle 2		2	18.43	8.07	33.18	88.00	6.0	2.1	3.4
HKLR	HY/2011/03 HY/2011/03	2025-03-14 2025-03-14	Mid-Ebb Mid-Ebb	Fine Fine	SR10B(N2) SR10B(N2)	14:25:46	6.7 6.7	Bottom 3 Bottom 3		1	18.36 18.39	8.07 8.07	33.48 33.39	86.50 86.80	5.9 6.0	2.7 2.8	3.3 2.9
HKLR HKLR	HY/2011/03 HY/2011/03	2025-03-14 2025-03-14	Mid-Ebb Mid-Ebb	Fine Fine	CS2(A) CS2(A)	12:22:02 12:21:31	1.0	Surface 1 Surface 1		1	18.53 18.54	8.09 8.10	31.74 31.72	89.00 89.20	6.2 6.2	2.2 2.0	2.0 2.9
HKLR	HY/2011/03 HY/2011/03	2025-03-14 2025-03-14	Mid-Ebb Mid-Ebb	Fine	CS2(A) CS2(A)	12:21:21 12:21:53	3.2	Middle 2 Middle 2		1 2	18.30 18.31	8.06	32.33 32.27	86.00 87.10	6.0 6.1	2.6	2.2 3.0
HKLR	HY/2011/03 HY/2011/03 HY/2011/03	2025-03-14 2025-03-14 2025-03-14	Mid-Ebb Mid-Ebb	Fine	CS2(A) CS2(A)	12:21:33	5.3	Bottom 3 Bottom 3		1 2	18.34 18.28	8.06	32.38	86.10 85.00	6.0	2.9 2.7	3.7
HKLR	HY/2011/03	2025-03-14	Mid-Ebb	Fine	CS(Mf)5	11:41:41	1.0	Surface 1		1	18.14	8.09	31.75	87.30	6.6	1.8	3.2
HKLR HKLR	HY/2011/03 HY/2011/03	2025-03-14 2025-03-14	Mid-Ebb Mid-Ebb	Fine	CS(Mf)5 CS(Mf)5	14:01:19 14:01:42	1.0 6.4	Surface 1 Middle 2		2	18.69 18.30	8.10 8.04	32.84 34.02	87.50 85.50	6.5 6.4	2.1 2.3	3.7 5.1
HKLR HKLR	HY/2011/03 HY/2011/03	2025-03-14 2025-03-14	Mid-Ebb Mid-Ebb	Fine	CS(Mf)5 CS(Mf)5	14:01:06 14:01:33	6.4 11.8	Middle 2 Bottom 3		2	18.30 18.36	8.04 8.05	34.03 33.88	86.00 84.30	6.4 6.3	2.3 2.4	4.9 4.9
HKLR	HY/2011/03 HY/2011/03 HY/2011/03	2025-03-14	Mid-Ebb Mid-Flood	Fine	CS(Mf)5 IS5	14:00:55	11.8	Bottom 3 Surface 1		2	18.30	8.04 8.10	34.13	84.20 87.30	6.3	2.4	4.5
HKLR	HY/2011/03	2025-03-14 2025-03-14	Mid-Flood	Fine	IS5	08:41:39 08:41:00	1.0	Surface 1		2	18.56 18.57	8.11	32.10 32.10	88.90	6.1 6.2	2.4	4.5
HKLR	HY/2011/03 HY/2011/03	2025-03-14 2025-03-14	Mid-Flood Mid-Flood	Fine	IS5 IS5	08:40:46 08:41:25	4.3	Middle 2 Middle 2		1	18.36 18.37	8.05 8.05	32.79 32.76	84.20 84.50	5.9 5.9	2.7 2.6	4.2
HKLR HKLR	HY/2011/03 HY/2011/03	2025-03-14 2025-03-14	Mid-Flood Mid-Flood	Fine	IS5 IS5	08:41:13 08:40:37	7.6 7.6	Bottom 3 Bottom 3		1	18.35 18.35	8.05 8.05	32.82 32.90	81.90 81.90	5.7 5.7	2.7 2.8	3.7 3.8
HKLR	HY/2011/03 HY/2011/03	2025-03-14 2025-03-14	Mid-Flood Mid-Flood	Fine	IS(Mf)6 IS(Mf)6	08:32:17 08:32:00	1.0	Surface 1 Surface 1		1 2	18.58	8.09 8.10	32.21 32.21	92.70	6.4 6.3	2.8	3.5
HKLR	HY/2011/03	2025-03-14	Mid-Flood	Fine	IS(Mf)6	08:31:49	2.3	Bottom 3		1	18.52	8.08	32.33	90.10	6.2	2.9	4.0
HKLR	HY/2011/03 HY/2011/03	2025-03-14 2025-03-14	Mid-Flood Mid-Flood	Fine Fine	IS(Mf)6 IS7	08:32:08 08:22:28	2.3 1.0	Bottom 3 Surface 1		2	18.54 18.60	8.08 8.10	32.31 32.25	89.50 90.70	6.2 6.3	2.9 2.4	2.8 4.4
HKLR HKLR	HY/2011/03 HY/2011/03	2025-03-14 2025-03-14	Mid-Flood Mid-Flood	Fine Fine	IS7 IS7	08:22:09 08:22:17	1.0 2.3	Surface 1 Bottom 3		2	18.60 18.55	8.11 8.08	32.24 32.39	89.20 88.70	6.2 6.1	2.4 2.6	3.8 3.9
HKLR	HY/2011/03 HY/2011/03	2025-03-14 2025-03-14 2025-03-14	Mid-Flood Mid-Flood	Fine	IS7 IS8(N)	08:22:00 07:50:57	2.3	Bottom 3 Surface 1		2	18.53 18.58	8.08 8.09	32.46 32.13	87.50 89.30	6.1 6.2	2.6	3.8
HKLR	HY/2011/03	2025-03-14	Mid-Flood	Fine	IS8(N)	07:50:34	1.0	Surface 1		2	18.57	8.09	32.17	89.90	6.2	2.6	4.2
HKLR HKLR	HY/2011/03 HY/2011/03	2025-03-14 2025-03-14	Mid-Flood Mid-Flood	Fine	IS8(N) IS8(N)	07:50:41 07:50:24	3.1 3.1	Bottom 3 Bottom 3		1 2	18.49 18.48	8.06 8.08	32.42 32.43	88.20 89.80	6.1 6.2	2.7 2.9	4.7 3.8
HKLR HKLR	HY/2011/03 HY/2011/03	2025-03-14 2025-03-14	Mid-Flood Mid-Flood	Fine	IS(Mf)9 IS(Mf)9	08:13:05 08:12:45	1.0 1.0	Surface 1 Surface 1		1 2	18.58 18.58	8.10 8.10	32.24 32.25	90.10 88.50	6.2 6.1	2.2 2.2	4.3 3.5
LN		2025-03-14	Mid-Flood	Fine	IS(Mf)9	08:12:54	2.6	Bottom 3		1	18.51	8.07	32.43	87.90	6.1	2.4	3.1
HKLR	HY/2011/03 HY/2011/03	2025-03-14	Mid-Flood	Fine	IS(Mf)9	08:12:35	2.6	Bottom 3		2	18.47	8.06	32.47	86.90	6.0	2.5	3.4

	Project Works HKLR HY/2011/03	Date (yyyy-mm-dd) 2025-03-14	Tide Mid-Flood	Weather Condition Fine	Station IS10(N)	Time 08:14:51	Depth, m 5.3	Level Level_Code Middle 2	Replicate	Temperature, °C 18.11	pH 8.06	Salinity, ppt 33.23		L Turbidity, NTU 2.7	SS, mg/L 3.0
Im Desc Sec Sec Sec Sec Sec <td>HKLR HY/2011/03</td> <td>2025-03-14</td> <td>Mid-Flood</td> <td>Fine</td> <td>IS10(N)</td> <td>08:15:29</td> <td>5.3</td> <td>Middle 2</td> <td></td> <td>18.12</td> <td>8.06</td> <td>33.25</td> <td>82.50 5.7</td> <td>2.8</td> <td>2.9</td>	HKLR HY/2011/03	2025-03-14	Mid-Flood	Fine	IS10(N)	08:15:29	5.3	Middle 2		18.12	8.06	33.25	82.50 5.7	2.8	2.9
Image Desc Desc <thdesc< th=""> Desc Desc D</thdesc<>		2025-03-14		Fine	IS10(N)	08:15:17	9.6			18.14	8.06	33.15	81.90 5.7	2.9	3.0
Dist Dist <thdist< th=""> Dist Dist <thd< td=""><td>HKLR HY/2011/03</td><td>2025-03-14</td><td>Mid-Flood</td><td>Fine</td><td>SR3(N)</td><td>08:54:22</td><td>2.4</td><td>Bottom 3</td><td></td><td>18.52</td><td>8.09</td><td>32.23</td><td>88.40 6.1</td><td>2.7</td><td>3.7</td></thd<></thdist<>	HKLR HY/2011/03	2025-03-14	Mid-Flood	Fine	SR3(N)	08:54:22	2.4	Bottom 3		18.52	8.09	32.23	88.40 6.1	2.7	3.7
Image Description Description <t< td=""><td>HKLR HY/2011/03</td><td>2025-03-14</td><td>Mid-Flood</td><td>Fine</td><td>SR4(N3)</td><td>07:58:38</td><td>1.0</td><td>Surface 1</td><td>1</td><td>18.56</td><td>8.09</td><td>32.11</td><td>89.30 6.2</td><td>2.3</td><td>4.0</td></t<>	HKLR HY/2011/03	2025-03-14	Mid-Flood	Fine	SR4(N3)	07:58:38	1.0	Surface 1	1	18.56	8.09	32.11	89.30 6.2	2.3	4.0
	HKLR HY/2011/03	2025-03-14	Mid-Flood		SR4(N3)	07:58:48	2.9	Bottom 3	1	18.46	8.05	32.52	87.30 6.1	2.5	5.8
	HKLR HY/2011/03	2025-03-14	Mid-Flood	Fine	SR5(N)	08:24:21	4.7	Middle 2	2	18.14	8.06	33.08	82.90 5.8	2.5	2.7
mod mod mod mod mod j j j j<	HKLR HY/2011/03	2025-03-14	Mid-Flood	Fine	SR5(N)	08:24:10	8.4	Bottom 3	2	18.12	8.05	33.26	81.70 5.7	2.8	3.4
mi	HKLR HY/2011/03	2025-03-14	Mid-Flood	Fine	SR10A(N)	07:21:23		Middle 2		18.17	8.05	33.52	82.20 5.7	2.1	3.8
	HKLR HY/2011/03	2025-03-14	Mid-Flood	Fine	SR10A(N)	07:20:16	12.6	Bottom 3	1	18.18	8.05	33.54	82.00 5.7	2.6	3.2
mi min min<	HKLR HY/2011/03	2025-03-14	Mid-Flood	Fine	SR10B(N2)	07:08:32	1.0	Surface 1	1	18.44	8.09	32.64	89.60 6.2	2.1	4.2
mi mi< mi mi< mi< <															
	HKLR HY/2011/03	2025-03-14	Mid-Flood	Fine	SR10B(N2)	07:08:17	3.9			18.29	8.05	33.10	86.80 6.0	2.2	2.8
mi bit bit bit bit bit	HKLR HY/2011/03	2025-03-14	Mid-Flood	Fine	SR10B(N2)	07:08:03	6.7	Bottom 3	2	18.25	8.05	33.41	84.40 5.8	2.7	3.4
Image Series Series </td <td>HKLR HY/2011/03</td> <td>2025-03-14</td> <td>Mid-Flood</td> <td>Fine</td> <td>CS2(A)</td> <td>09:15:56</td> <td>1</td> <td>Surface 1</td> <td>2</td> <td>18.29</td> <td>8.10</td> <td>32.41</td> <td>85.10 5.9</td> <td>1.8</td> <td>3.8</td>	HKLR HY/2011/03	2025-03-14	Mid-Flood	Fine	CS2(A)	09:15:56	1	Surface 1	2	18.29	8.10	32.41	85.10 5.9	1.8	3.8
mis mis <td></td>															
mi min min <td>HKLR HY/2011/03</td> <td>2025-03-14</td> <td>Mid-Flood</td> <td>Fine</td> <td>CS(Mf)5</td> <td>07:11:52</td> <td>1.0</td> <td>Surface 1</td> <td>1</td> <td>18.57</td> <td>8.10</td> <td>32.32</td> <td>87.00 6.0</td> <td>2.2</td> <td>3.3</td>	HKLR HY/2011/03	2025-03-14	Mid-Flood	Fine	CS(Mf)5	07:11:52	1.0	Surface 1	1	18.57	8.10	32.32	87.00 6.0	2.2	3.3
mi bit bit <td>HKLR HY/2011/03</td> <td>2025-03-14</td> <td>Mid-Flood</td> <td>Fine</td> <td>CS(Mf)5</td> <td>07:12:18</td> <td>6.3</td> <td>Middle 2</td> <td>1</td> <td>18.23</td> <td>8.05</td> <td>33.26</td> <td>84.90 5.9</td> <td>2.4</td> <td>3.2</td>	HKLR HY/2011/03	2025-03-14	Mid-Flood	Fine	CS(Mf)5	07:12:18	6.3	Middle 2	1	18.23	8.05	33.26	84.90 5.9	2.4	3.2
mat mat <td></td> <td>2025-03-14</td> <td></td>		2025-03-14													
image and and bit bit<	HKLR HY/2011/03	2025-03-14	Mid-Flood	Fine	CS(Mf)5	07:12:06	11.5	Bottom 3		18.31	8.05	33.82	81.90 5.7	2.4	4.4
mod mod <td>HKLR HY/2011/03</td> <td>2025-03-17</td> <td>Mid-Ebb</td> <td>Fine</td> <td>IS5</td> <td>13:34:42</td> <td>1.0</td> <td>Surface 1</td> <td>2</td> <td>18.85</td> <td>8.09</td> <td>32.11</td> <td>94.10 6.9</td> <td>2.7</td> <td>4.9</td>	HKLR HY/2011/03	2025-03-17	Mid-Ebb	Fine	IS5	13:34:42	1.0	Surface 1	2	18.85	8.09	32.11	94.10 6.9	2.7	4.9
1000 100000 200000 1000000 1000000 1000000 1000000 1000000 1000000 1000000 1000000 1000000 1000000 1000000 1000000 10000000 10000000 10000000 100000000000000000 1000000000000000000000000000000000000	HKLR HY/2011/03	2025-03-17	Mid-Ebb	Fine	IS5	13:33:51	4.3	Middle 2	2	18.68	8.06	32.61	92.50 6.8	3.4	3.9
Image Market Markt Markt Markt	HKLR HY/2011/03	2025-03-17	Mid-Ebb	Fine	IS5	13:34:19	7.5		2	18.68	8.06	32.66	92.50 6.8	3.3	4.9
mod mod <td></td>															
mms mms <td>HKLR HY/2011/03</td> <td>2025-03-17</td> <td>Mid-Ebb</td> <td>Fine</td> <td>IS(Mf)6</td> <td>13:42:08</td> <td>2.2</td> <td>Bottom 3</td> <td>1</td> <td>18.86</td> <td>8.09</td> <td>32.16</td> <td>94.60 7.0</td> <td>3.3</td> <td>4.5</td>	HKLR HY/2011/03	2025-03-17	Mid-Ebb	Fine	IS(Mf)6	13:42:08	2.2	Bottom 3	1	18.86	8.09	32.16	94.60 7.0	3.3	4.5
me	HKLR HY/2011/03	2025-03-17	Mid-Ebb	Fine	IS7	13:50:51	1.0	Surface 1	1	18.94	8.09	32.23	97.40 7.2	1.8	5.4
me me<															
mode								Bottom 3							
no. no. <td>HKLR HY/2011/03</td> <td>2025-03-17</td> <td>Mid-Ebb</td> <td>Fine</td> <td>IS8(N)</td> <td>14:27:55</td> <td>1.0</td> <td>Surface 1</td> <td></td> <td>18.94</td> <td>8.08</td> <td>32.16</td> <td>95.10 7.0</td> <td>2.3</td> <td>5.8</td>	HKLR HY/2011/03	2025-03-17	Mid-Ebb	Fine	IS8(N)	14:27:55	1.0	Surface 1		18.94	8.08	32.16	95.10 7.0	2.3	5.8
NBM NBM <td>HKLR HY/2011/03</td> <td>2025-03-17</td> <td>Mid-Ebb</td> <td>Fine</td> <td>IS8(N)</td> <td>14:27:46</td> <td>2.9</td> <td>Bottom 3</td> <td>2</td> <td>18.90</td> <td>8.07</td> <td>32.24</td> <td>93.60 6.9</td> <td>3.1</td> <td>5.3</td>	HKLR HY/2011/03	2025-03-17	Mid-Ebb	Fine	IS8(N)	14:27:46	2.9	Bottom 3	2	18.90	8.07	32.24	93.60 6.9	3.1	5.3
No. No. <td></td>															
IMM Imm <td></td>															
Inst PR2000 2000017 Media Free 5100 1220 1100 1000 1200 <	HKLR HY/2011/03	2025-03-17	Mid-Ebb	Fine	IS10(N)	14:29:34	1.0	Surface 1	1		8.10		88.90 6.3	2.3	4.0
NHX NY211103 2025 04:77 Metho Firm 6100 1220 16.0 1000 12.00 16.0 15.00 <th< td=""><td>HKLR HY/2011/03</td><td>2025-03-17</td><td>Mid-Ebb</td><td>Fine</td><td>IS10(N)</td><td>14:29:58</td><td>5.4</td><td>Middle 2</td><td>1</td><td>18.53</td><td>8.07</td><td>32.62</td><td>87.30 6.2</td><td>3.0</td><td>5.5</td></th<>	HKLR HY/2011/03	2025-03-17	Mid-Ebb	Fine	IS10(N)	14:29:58	5.4	Middle 2	1	18.53	8.07	32.62	87.30 6.2	3.0	5.5
NR.N. NY201103 2020-017 MedB0 Free 98.00 10.10 Series 1.1 1.0 1.877 6.00 10.11 97.00 7.00 </td <td></td> <td>2025-03-17</td> <td>Mid-Ebb</td> <td></td> <td></td> <td>14:29:48</td> <td>9.8</td> <td>Bottom 3</td> <td>1</td> <td>18.58</td> <td>8.08</td> <td>32.66</td> <td>87.00 6.1</td> <td>3.4</td> <td>4.5</td>		2025-03-17	Mid-Ebb			14:29:48	9.8	Bottom 3	1	18.58	8.08	32.66	87.00 6.1	3.4	4.5
NHM NY2011/9 2026 9:17 Media Free 58.00 13.12 13.0 13.0 14.0 15.00 <t< td=""><td></td><td></td><td></td><td></td><td></td><td></td><td></td><td></td><td></td><td></td><td></td><td></td><td></td><td></td><td></td></t<>															
NEX NY201102 205:03-17 Metbo Frie 58(0) 1318.40 2.3 188.0 8.08 2.10 9.960 6.0 3.10 2.4 NRX NY201101 2055:01.1 Metbo Frie 58(0) 1.0 5.0 7.0 2.2 4.3 NRX NY201101 2055:01.1 Metbo Frie 58(0) 1.0 5.0 7.0 2.21 4.50 7.0 2.21 4.50 7.0 2.21 4.50 7.0 2.21 4.50 7.0 2.21 4.50 7.0 2.21 4.50 7.0 2.21 4.50 7.0 2.21 4.50 7.0 2.21 4.50 7.0 2.21 4.50 7.0 2.21 4.50 7.0 2.21 4.50 7.0 2.21 7.0 2.21 7.0 2.21 7.0 2.21 7.0 2.21 7.0 2.21 7.0 2.21 7.0 2.21 7.0 2.21 2.0 2.0 2.0	HKLR HY/2011/03	2025-03-17	Mid-Ebb	Fine	SR3(N)	13:18:37	1.0	Surface 1		18.88	8.08	32.14	94.60 7.0	3.0	5.9
NER PMCP3DL03 D350-37 M640 Free SH(R) 10.1 Surface 1 11.2 11.2 11.2 12.0 6.0 21.0 6.0 21.0 6.0 21.0 6.0 21.0 6.0 22.0 6.8	HKLR HY/2011/03	2025-03-17	Mid-Ebb	Fine	SR3(N)	13:18:43	2.3	Bottom 3	2	18.86	8.08	32.19	93.60 6.9	3.1	4.6
HKB HY/2D1/D SOLTO-JT Metho Free SMUE J.12 J.2 J.2 <thj.2< th=""> <thj.2< th=""> J.2</thj.2<></thj.2<>	HKLR HY/2011/03	2025-03-17	Mid-Ebb		SR4(N3)	14:18:15	1.0	Surface 1	2	18.93	8.08	31.87	94.40 6.9	2.1	5.0
NRA NY/201YO 2025-03-17 Metho Fine SSN() 1.21 1.0 5.00 1.00 1.00 0.10															
HIGR HY/2D11/03 J225-35-17 Mid-Ebb Fine SR(N) 14:21.02 4.5 Midde 2 1 15:55 8.68 32.49 86:00 6.1 3.2 4.2 HIGR HY/2D11/03 2025-3517 Mid-Ebb Fine SSR(N) 14:21.8 6.0 15:55 8.60 12:10 13:53 8.07 12:07 12:0 14:0 14:07 1															
INDER INV/2211/03 2025/03-12 Mole Eb Frine 58(N) 1.2123 8.07 2.16 7.10 2.16 7.10 2.17 8.06 0.1 3.1 7.1 1.81 8.07 2.17 8.06 0.1 3.1 7.1 1.81 8.07 2.17 8.06 0.1 3.1 7.1 8.08 8.12 2.17 8.06 0.1 3.	HKLR HY/2011/03	2025-03-17	Mid-Ebb		SR5(N)	14:21:02				18.55					
HKR HY/2011/03 2023:03-17 Md-Ebb Fine Stalow 152:38 1.0 Starke 1.1 18.80 8.12 2.275 900 6.3 2.1 4.0 HKR HY/2011/03 2025:03-17 Md-Ebb Fine Stalow Starke 1.2 1.882 8.0 3.338 87.90 6.3 2.3 4.0 HKR HY/2011/03 2025:03-17 Md-Ebb Fine Stalow 1.2 6.0 Md 2.2 1.8 8.10 3.338 8.10 6.2 2.7 4.3 HKR HY/2011/03 2025:03-17 Md-Ebb Fine Stalow 1.0 Starke 1.1 1.8	HKLR HY/2011/03	2025-03-17	Mid-Ebb		SR5(N)	14:21:28				18.55					
HKB HY/2011/03 2025-03-27 Mid-Ebb Fine STLA(N) 15.28.28 6.6 Mide 2 1 18.60 8.10 33.39 F50 6.1 2.9 4.4 HKR HY/2011/03 2025-03.17 Mid-Ebb Fine STLA(N) 15.28.8 6.6 Mide 2 18.60 8.10 33.46 82.0 6.2 3.1 3.2 HKR HY/2011/03 2025-03.17 Mid-Ebb Fine STLA(N) 15.2905 12.2 Bottom 3 1 18.62 8.09 3.42 8.0 3.22 4.1 HKR HY/2011/03 2025-03.17 Mid-Ebb Fine STL0(N) 15.403.8 3.8 Mide 2 18.64 8.09 3.3.0 87.0 6.1 2.2 4.1 HKR HY/2011/03 2025-03.17 Mid-Ebb Fine STL0(N) 15.33.3 8.6 8.00 3.1 18.61 8.09 3.3.0 5.2 2.5 3.8	, , , ,														
HKR HY/2011/03 2025-03-17 Mid-Ebb Fine S1LA(N) 15/281 6.6 Mide 2 2 18.00 8.10 8.20 6.2 2.7 4.3 HKR HY/2011/03 2025-03-17 Mid-Ebb Fine S1LA(N) 15/2305 12.2 Botton 3 1 18.64 8.10 32.65 8.80 6.3 2.2 4.0 HKR HY/2011/03 2025-03-17 Mid-Ebb Fine S108(N2) 15/3635 3.8 Midde 2 18.63 8.00 3.34 6.3 2.2 4.0 HKR HY/2011/03 2025-03-17 Mid-Ebb Fine S108(N2) 15/363 3.8 Mide 2 1 18.63 8.09 3.32 6.30 6.34 6.30 3.34 6.30 3.34 6.30 3.34 6.30 3.34 6.30 3.34 6.30 3.32 6.30 3.32 6.30 3.32 6.30 3.22 4.30 3.34 <th< td=""><td>HKLR HY/2011/03</td><td>2025-03-17</td><td></td><td>Fine</td><td></td><td></td><td></td><td>Surface 1</td><td></td><td></td><td>8.12</td><td>32.68</td><td>90.60 6.3</td><td>2.3</td><td></td></th<>	HKLR HY/2011/03	2025-03-17		Fine				Surface 1			8.12	32.68	90.60 6.3	2.3	
HKR HY/201/03 2025 03-17 Mid-bb Fine SR10(N) 15.205 10. Surfac 1 18.62 8.09 33.42 87.00 6.1 3.22 4.0 HKR HY/201/03 2025 03-17 Mid-bb Fine SK108(N2) 15.903 3.8 Mide 2 1 18.63 8.09 3.34 87.00 6.1 2.22 4.0 HKR HY/201/03 2025 03-17 Mid-bb Fine SK108(N2) 15.943 3.8 Mide 2 1 18.64 8.09 33.4 87.0 6.1 2.22 4.8 HKR HY/201/03 2025 03-17 Mid-bb Fine SK108(N2) 15.943 6.6 Botom 3 2 18.64 8.09 33.46 87.0 6.1 2.0 3.8 HKR HY/201/03 2025 03-17 Mid-bb Fine C5.40 13.210 3.3 Midre 2 1 18.62 8.08 3.2.5 8.0	HKLR HY/2011/03	2025-03-17	Mid-Ebb	Fine	SR10A(N)	15:28:28	6.6	Middle 2	2	18.60	8.10	33.45	88.10 6.2	2.7	4.3
HKLR HY/201/03 2025-03-17 Mid-Ebb Fine SR106(N2) 15:40-45 Sufface 1 2 18.22 8.10 32.88 89.00 6.3 2.2 4.1 HKLR HY/201/03 2025-03-17 Mid-Ebb Fine SR108(N2) 15:3433 3.8 Middle 2 18.64 8.09 33.40 87.10 6.1 2.2 4.8 HKLR HY/201/03 2025-03-17 Mid-Ebb Fine SR108(N2) 15:40:13 6.6 Bottom 3 2 18.64 8.09 33.40 87.0 6.1 2.9 3.8 HKR HY/201/03 2025-03-17 Mid-Ebb Fine CS1/A 13.204 1.0 Sufface 1 1.8 8.00 3.2.2 8.9 6.3 3.0 4.7 HKR HY/201/03 2025-03-17 Mid-Ebb Fine CS2/A 13.202 5.5 Bottom 3 2 18.47 8.08 3.2.5 8.00 6.3 <	HKLR HY/2011/03	2025-03-17	Mid-Ebb	Fine	SR10A(N)	15:29:05	12.2	Bottom 3	2	18.62	8.09	33.42	87.40 6.1	3.2	4.5
HKLR HY/201/03 2025-0317 Mid-Ebb Fine SR108(V2) 15.393 3.8 Midde 2 1 18.64 8.09 33.4 87.0 6.1 2.2 4.0 HKLR HY/201/03 2025-0317 Mid-Ebb Fine SR108(V2) 15.394 6.6 Botton 3.1 18.64 8.09 33.4 87.0 6.1 2.0 3.8 HKLR HY/201/03 2025-0317 Mid-Ebb Fine SS21(4) 1.32.1 1.0 Surface 1.1 18.62 8.10 3.10 6.5 2.5 3.8 HKLR HY/201/03 2025-0317 Mid-Ebb Fine CS2(A) 13.207 3.3 Mide 2.2 18.47 8.08 2.25 8.20 6.3 3.0 4.5 HKLR HY/201/03 2025-0317 Mid-Ebb Fine CS2(A) 13.20 5.5 Botton 3.1 18.48 8.08 2.25 8.20 6.3 3.0 4.21	HKLR HY/2011/03	2025-03-17	Mid-Ebb	Fine	SR10B(N2)	15:40:45	1.0	Surface 1	2	18.82	8.10	32.68	89.60 6.3	2.2	4.1
HKR HY/2011/03 2025-03-17 Mid-Ebb Fine SR10B(N2) 15:39/43 6.6 Bottom 3 1 18.61 8.09 33.46 87.10 6.1 3.0 3.8 HKR HY/2011/03 2025-03-17 Mid-Ebb Fine GS2(A) 13:01 0 Surface 1 18.64 8.09 33.40 87.20 6.1 2.9 3.8 HKR HY/2011/03 2025-03-17 Mid-Ebb Fine CS2(A) 13:20:37 3.3 Midde 2 18.46 8.00 32.55 88.90 6.3 3.0 4.7 HKR HY/2011/03 2025-03-17 Mid-Ebb Fine CS2(A) 13:2101 5.5 80tom 3 2 18.45 8.08 32.65 88.00 6.2 3.0 4.6 HKR HY/2011/03 2025-03-17 Mid-Ebb Fine CS(MI) 15:1131 1.0 Surface 1 18.84 8.09 32.61 90.0 6.5	HKLR HY/2011/03	2025-03-17		Fine		15:39:53	3.8			18.63	8.09	33.34	87.30 6.1		4.0
HKLR HY/2011/03 2025/03-17 Mid-Ebb Fine CS2(A) 132.118 1.0 Surface 1 1 18.62 8.10 31.9 91.30 6.5 2.5 3.8 HKLR HY/2011/03 2025/03-17 Mid-Ebb Fine CS2(A) 132.097 3.3 Middle 2 1 18.46 8.08 32.55 8.90 6.3 3.0 4.7 HKLR HY/2011/03 2025/03-17 Mid-Ebb Fine CS2(A) 132.109 3.3 Middle 2 2 18.47 8.08 32.55 8.80 6.3 3.0 4.5 HKLR HY/2011/03 2025/03-17 Mid-Ebb Fine CS2(A) 13.20.26 5.5 Bottom 3 1 18.54 8.08 32.61 90.00 6.6 2.0 5.8 HKLR HY/2011/03 2025/03-17 Mid-Ebb Fine CSIMJ5 15.11.31 1.0 Surface 1 18.54 8.03 33.61	HKLR HY/2011/03	2025-03-17	Mid-Ebb	Fine	SR10B(N2)	15:39:43	6.6	Bottom 3	1	18.61	8.09	33.46	87.10 6.1	3.0	3.8
HKR. HY/2011/03 2025-03-17 MileFab Fine CS2(A) 13:20:37 3.3 Midde 2 1 18:46 8.08 32:55 88:00 6.3 3.0 4.7 HKR. HY/2011/03 2025-03-17 MileFab Fine CS2(A) 13:21:09 3.3 Midde 2 18:47 8.08 32:55 88:00 6.3 3.0 4.5 HKR. HY/2011/03 2025-03-17 MileFab Fine CS2(A) 13:21:01 5.5 Bortom 3 1 18:48 8.08 32:25 88:00 6.6 2.0 5.6 HKR. HY/2011/03 2025-03-17 MideEab Fine CSIMJ5 15:11:31 1.0 Surface 1 1 18:53 8.09 32:61 90:00 6.6 2.0 5.8 HKR. HY/2011/03 2025-03-17 MideEbb Fine CSIMJ5 15:11:23 11.8 Bortom 3 1 18:57 8.00 33:61	HKLR HY/2011/03	2025-03-17	Mid-Ebb	Fine	CS2(A)	13:21:18	1.0	Surface 1	1	18.62	8.10	31.99	91.30 6.5	2.5	3.8
HKLR HY/2011/03 2025-03-17 Mid-Ebb Fine CS2(A) 13:2101 5.5 Bottom 3 1 18.48 8.08 22.65 88.00 6.2 3.00 4.5 HKLR HY/2011/03 2025-03-17 Mid-Ebb Fine CS(M) 15:11:08 1.00 Surface 1 1 18.53 8.09 32.61 9.00 6.67 2.1 5.5 HKLR HY/2011/03 2025-03-17 Mid-Ebb Fine CS(M)5 15:11:08 1.00 Surface 1 1 15:31 8.00 32.63 9.00 6.5 2.23 5.4 HKLR HY/2011/03 2025-03-17 Mid-Ebb Fine CS(M)5 15:11:23 11.8 Bottom 3 1 18:57 8.04 33.62 87.00 6.4 2.27 4.4 HKLR HY/2011/03 2025-03-17 Mid-Flood Fine CS(M)5 15:10:43 11.8 Bottom 3 1 18:57 8.03	HKLR HY/2011/03	2025-03-17	Mid-Ebb	Fine	CS2(A)	13:20:37	3.3	Middle 2	1	18.46	8.08	32.55	88.90 6.3	3.0	4.7
HKLR HY/2011/03 2025:03-17 Mid-Ebb Fine CSIMD 31:20:26 55. Bottom 3 2 18.45 8.08 32:75 8.80 6.2 3.0 4.6 HKLR HY/2011/03 2025:03-17 Mid-Ebb Fine CSIMDS 15:11:11 1.0 Surface 1 1 18.53 8.09 32:61 90:00 6.6 2.0 5.8 HKLR HY/2011/03 2025:03-17 Mid-Ebb Fine CSIMDS 15:11:11 6.4 Middle 2 1 18.54 8.03 33:61 89:00 6.5 2.3 4.2 HKLR HY/2011/03 2025:03-17 Mid-Ebb Fine CSIMJS 15:10:34 1.18 Bottom 3 1 18:57 6.03 33:61 89:00 6.4 2.7 4.4 HKLR HY/2011/03 2025:03-17 Mid-Flood Fine CSIMJS 15:10:34 1.18 Bottom 3 2.2 18:57 8.01															
HKLR HY/2011/03 2025 03-17 Mid-Ebb Fine CSIMDS 15:11:08 10. Surface 1 2 18.88 0.90 32.63 90.70 6.6 2.0 5.8 HKLR HY/2011/03 2025 03-17 Mid-Ebb Fine CSIMDS 15:11:31 6.4 Middle 2 1 18.54 8.03 33.61 8.70 6.5 2.3 4.2 HKLR HY/2011/03 2025 03-17 Mid-Ebb Fine CSIMDS 15:11:31 11.8 Bottom 3 1 18.57 8.04 33.66 8.70 6.4 2.7 4.4 HKLR HY/2011/03 2025 03-17 Mid-Flood Fine CSIMDS 15:10:43 11.8 Bottom 3 2 18.54 8.03 33.68 8.70 6.5 2.3 5.3 HKLR HY/2011/03 2025 03-17 Mid-Flood Fine 55 09:00.91 4.3 Middle 2 1 18.52 8.06	HKLR HY/2011/03	2025-03-17	Mid-Ebb	Fine	CS2(A)	13:20:26	5.5	Bottom 3	2	18.45	8.08	32.75	88.10 6.2	3.0	4.6
HKLR HY/2011/03 2025/03-17 Mide Ebb Fine CS(MI)5 15:10:54 6.4 Midde 2 2 18:54 8.03 33.62 89.00 6.5 2.3 4.2 HKLR HY/2011/03 2025/03-17 Mide Ebb Fine CS(MI)5 15:10:34 11.8 Bottom 3 1 18:57 8.04 33.26 87.00 6.4 2.6 4.2 HKLR HY/2011/03 2025/03-17 Mide Flood Fine CS(MI)5 15:10:43 11.8 Bottom 3 2 18:51 8.03 33.68 87.20 6.4 2.6 4.2 HKLR HY/2011/03 2025/03-17 Mide Flood Fine 55 09:00:97 4.3 Midele 2 1 18:57 8.06 32.83 8.80 6.2 2.8 8.51 HKLR HY/2011/03 2025/03-17 Mide Flood Fine 55 09:00:23 7.6 Bottom 3 2 18:57 8.06	HKLR HY/2011/03	2025-03-17	Mid-Ebb	Fine	CS(Mf)5	15:11:08	1.0	Surface 1	2	18.88	8.09	32.63	90.70 6.6	2.0	5.8
HKLR HY/2011/03 2025/03-17 Mid-Ebb Fine CSM(7) 15:10/43 11.8 Bottom 3 2 18:54 8.03 33.68 87.80 6.4 2.6 4.2 HKLR HY/2011/03 2025/03-17 Mid-Flood Fine 155 09:00:91 1.0 Surface 1 1 18:69 8.10 32.23 9.20 6.5 2.3 5.3 HKLR HY/2011/03 2025/03-17 Mid-Flood Fine 155 09:00:91 4.3 Middle 2 1 18:52 8.06 32.83 8.840 6.2 2.8 6.4 4.2 5.4 HKLR HY/2011/03 2025/03-17 Mid-Flood Fine 155 08:00:23 7.6 Bottom 3 1 1 18:57 8.06 32.89 8.00 6.1 3.2 5.8 HKLR HY/2011/03 2025/03-17 Mid-Flood Fine 15/MI6 08:50:57 1.0 Surface 1 <td< td=""><td>HKLR HY/2011/03</td><td>2025-03-17</td><td>Mid-Ebb</td><td>Fine</td><td>CS(Mf)5</td><td>15:10:54</td><td>6.4</td><td>Middle 2</td><td>2</td><td>18.54</td><td>8.03</td><td>33.62</td><td>89.00 6.5</td><td>2.3</td><td>4.2</td></td<>	HKLR HY/2011/03	2025-03-17	Mid-Ebb	Fine	CS(Mf)5	15:10:54	6.4	Middle 2	2	18.54	8.03	33.62	89.00 6.5	2.3	4.2
HKR HY/2011/03 2025-03-17 Mid-Flood Fine ISS 09:00:91 10 Surface 1 18.69 8.10 32.23 91.20 6.4 2.3 5.3 HKR HY/2011/03 2025-03-17 Mid-Flood Fine ISS 09:00.90 1.0 Surface 1 2 18.71 8.11 32.23 9.20 6.5 2.3 5.4 HKR HY/2011/03 2025-03-17 Mid-Flood Fine ISS 08:59:55 4.3 Middle 2 1 18.52 8.06 32.83 88.40 6.2 2.8 4.8 HKR HY/2011/03 2025-03-17 Mid-Flood Fine ISS 09:00.23 7.6 Bottom 3 1 18.49 8.06 32.89 8.00 6.1 3.2 6.4 HKR HY/2011/03 2025-03-17 Mid-Flood Fine ISIMf0 085:15 1.0 Surface 1 18.72 8.10 32.24 93.40 <		2025-03-17 2025-03-17													
HKLR HY/2011/03 2025/03-17 Mid-Flood Fine ISS 05:955 4.3 Middle 2 1 18.52 8.06 32.83 8.840 6.2 2.8 5.4 HKLR HY/2011/03 2025/03-17 Mid-Flood Fine 155 09:00:37 4.3 Middle 2 2 18.52 8.06 32.82 8.80 6.2 2.8 5.4 HKLR HY/2011/03 2025/03-17 Mid-Flood Fine 155 09:0237 7.6 Bottom 3 1 18.49 8.06 32.89 82.0 6.2 2.8 5.8 HKLR HY/2011/03 2025/03-17 Mid-Flood Fine 155 08:51:15 1.0 Surface 1 1.8:72 8.10 32.28 93.00 6.6 2.4 7.2 HKLR HY/2011/03 2025/03-17 Mid-Flood Fine 15(Mf)6 08:50.45 2.3 Bottom 3 1 18.68 8.09 32.41	HKLR HY/2011/03	2025-03-17	Mid-Flood	Fine	IS5	09:00:51	1.0	Surface 1	1	18.69	8.10	32.23	91.20 6.4	2.3	5.4
HKLR HY/2011/03 2025-03-17 Mid-Flood Fine 155 09:00:23 7.6 Bottom 3 1 18.49 8.06 32.89 87:00 6.1 3.2 6.4 HKLR HY/2011/03 2025-03-17 Mid-Flood Fine 55 08:59.46 7.6 Bottom 3 1 18.49 8.06 32.89 87:00 6.1 3.2 5.8 HKLR HY/2011/03 2025-03-17 Mid-Flood Fine 65(Mif) 08:50:57 1.0 Surface 1 18:72 8.10 32.28 93:00 6.6 2.4 7.2 HKLR HY/2011/03 2025-03-17 Mid-Flood Fine ES(Mif) 08:50:45 2.3 Bottom 3 1 18:62 8.09 32.41 93:40 6.5 2.9 6.9 HKLR HY/2011/03 2025-03-17 Mid-Flood Fine 157 08:39:56 1.0 Surface 1 1 18:69 8.09 32.41	HKLR HY/2011/03	2025-03-17	Mid-Flood	Fine	IS5	08:59:55	4.3	Middle 2	1	18.52	8.06	32.83	88.40 6.2	2.8	5.4
HKIR HY/2011/03 2025-03-17 Mid-Flood Fine ISIMIF6 085:115 1.0 Surface 1 1 18.72 8.10 32.28 95.00 6.6 2.4 7.2 HKLR HY/2011/03 2025-03-17 Mid-Flood Fine ISIMIF6 085:057 1.0 Surface 1 1 18.72 8.10 32.29 93.00 6.6 2.4 6.1 HKLR HY/2011/03 2025-03-17 Mid-Flood Fine ISIMIF6 08:50.45 2.3 Bottom 3 1 18.60 8.09 32.41 93.40 6.5 2.9 6.9 HKLR HY/2011/03 2025-03-17 Mid-Flood Fine IST 08:39:56 1.0 Surface 1 18.73 8.10 32.31 93.00 6.5 2.0 6.5 HKLR HY/2011/03 2025-03-17 Mid-Flood Fine IST 08:39:47 2.3 Bottom 3 1 18.73 8.11 32.31 </td <td>HKLR HY/2011/03</td> <td>2025-03-17</td> <td>Mid-Flood</td> <td>Fine</td> <td>IS5</td> <td>09:00:23</td> <td>7.6</td> <td>Bottom 3</td> <td>1</td> <td>18.49</td> <td>8.06</td> <td>32.89</td> <td>87.00 6.1</td> <td>3.2</td> <td>6.4</td>	HKLR HY/2011/03	2025-03-17	Mid-Flood	Fine	IS5	09:00:23	7.6	Bottom 3	1	18.49	8.06	32.89	87.00 6.1	3.2	6.4
HKLR HY/2011/03 2025-03-17 Mid-Flood Fine ISIMIF 08:50:57 1.0 Surface 1 2 18:72 8.10 32.29 93.80 6.6 2.4 6.1 HKLR HY/2011/03 2025-03-17 Mid-Flood Fine ISIMIF 08:50:57 2.3 Bottom 3 1 18:68 8.09 32.41 93.40 6.5 2.9 6.6 2.0 7.2 HKLR HY/2011/03 2025-03-17 Mid-Flood Fine ISIMIF 08:51.05 2.3 Bottom 3 2 18:69 8.09 32.38 93.00 6.5 2.9 6.6 2.0 7.7 HKLR HY/2011/03 2025-03-17 Mid-Flood Fine IS7 08:39:39 1.0 Surface 1 2 18:73 8.11 32.31 93.00 6.5 2.0 6.5 HKLR HY/2011/03 2025-03-17 Mid-Flood Fine IS7 08:39:31 2.3 Bottom															
HKLR HY/2011/03 2025-03-17 Mid-Flood Fine ISM(f) 0.8:105 2.3 Bottom 3 2 18.69 8.09 2.38 9.300 6.5 2.9 6.9 HKLR HY/2011/03 2025-03-17 Mid-Flood Fine 157 08:39:56 1.0 Surface 1 1 18.73 8.10 32.31 9.300 6.6 2.0 6.5 HKLR HY/2011/03 2025-03-17 Mid-Flood Fine 157 08:39:47 2.3 Bottom 3 1 18.69 8.09 32.24 9.26 6.5 2.0 6.5 HKLR HY/2011/03 2025-03-17 Mid-Flood Fine 157 08:39:31 2.3 Bottom 3 1 18.69 8.09 32.47 9.06 6.5 2.6 7.8 HKLR HY/2011/03 2025-03-17 Mid-Flood Fine 157 08:39:31 2.3 Bottom 3 2 18.68 8.09 3	HKLR HY/2011/03	2025-03-17	Mid-Flood	Fine	IS(Mf)6	08:50:57	1.0	Surface 1	2	18.72	8.10	32.29	93.80 6.6	2.4	6.1
HKLR HY/2011/03 2025-03-17 Mid-Flood Fine 157 08:39:39 1.0 Surface 1 2 18.73 8.11 32.31 92.90 6.5 2.0 6.5 HKLR HY/2011/03 2025-03-17 Mid-Flood Fine 157 08:39:31 2.3 Bottom 3 1 1.869 8.09 32.42 92.60 6.5 2.6 7.8 HKLR HY/2011/03 2025-03-17 Mid-Flood Fine 157 08:39:31 2.3 Bottom 3 2 18.69 8.09 32.47 91.90 6.4 2.4 7.0 HKLR HY/2011/03 2025-03-17 Mid-Flood Fine 158(N) 08:08:06 1.0 5urface 1 1 18.71 8.09 32.47 91.70 6.6 2.1 5.8 HKLR HY/2011/03 2025-03-17 Mid-Flood Fine 158(N) 08:08:06 1.0 5urface 1 1 18.71 8.09	HKLR HY/2011/03	2025-03-17	Mid-Flood	Fine	IS(Mf)6	08:51:05	2.3	Bottom 3	2	18.69	8.09	32.38	93.00 6.5	2.9	6.9
HKIR HY/2011/03 2025-03-17 Mid-Flood Fine 157 08:39:47 2.3 Bottom 3 1 18:69 8.09 32.42 92.60 6.5 2.6 7.8 HKIR HY/2011/03 2025-03-17 Mid-Flood Fine 157 08:39:31 2.3 Bottom 3 2 18:68 8.09 32.47 91.90 6.4 2.4 7.0 HKIR HY/2011/03 2025-03-17 Mid-Flood Fine 158(N) 08:80:6 1.0 Surface 1 18:71 8.09 32.42 93.70 6.6 2.1 5.8 HKIR HY/2011/03 2025-03-17 Mid-Flood Fine 158(N) 08:80:73 1.0 Surface 1 18:71 8.09 32.26 93.50 6.6 2.1 5.8 HKIR HY/2011/03 2025-03-17 Mid-Flood Fine 158(N) 08:80:73 1.0 Surface 1 2 18:71 8.09 32.26 93.50	HKLR HY/2011/03	2025-03-17	Mid-Flood	Fine	IS7	08:39:39	1.0	Surface 1	2	18.73	8.11	32.31	92.90 6.5	2.0	6.5
HKLR HY/2011/03 2025-03-17 Mid-Flood Fine IS8(N) 08:08:06 1.0 Surface 1 1 18.71 8.09 32.24 93.70 6.6 2.1 5.8 HKLR HY/2011/03 2025-03-17 Mid-Flood Fine IS8(N) 08:07:34 1.0 Surface 1 2 18.71 8.09 32.24 93.70 6.6 2.1 5.8 HKLR HY/2011/03 2025-03-17 Mid-Flood Fine IS8(N) 08:07:34 1.0 Surface 1 2 18.71 8.09 32.26 93.50 6.6 2.1 5.2	HKLR HY/2011/03	2025-03-17	Mid-Flood	Fine			2.3		1	18.69	8.09	32.42	92.60 6.5	2.6	7.8
	HKLR HY/2011/03	2025-03-17	Mid-Flood	Fine	IS8(N)	08:08:06	1.0	Surface 1	1	18.71	8.09	32.24	93.70 6.6	2.1	5.8
					IS8(N) IS8(N)										

Project Works HKLR HY/2011/03	Date (yyyy-mm-dd) 2025-03-17	Tide Mid-Flood	Weather Condition Fine	Station IS8(N)	Time Depth, 1 08:07:24 3.1	h Level Level_Code Bottom 3	Replicate 2	Temperature, °C 18.64	pH 8.08	Salinity, ppt 32.51	DO, % DO, mg/L 92.90 6.5	Turbidity, NTU 2.8	SS, mg/L 5.7
HKLR HY/2011/03 HKLR HY/2011/03 HKLR HY/2011/03	2025-03-17 2025-03-17 2025-03-17	Mid-Flood Mid-Flood	Fine	IS(Mf)9 IS(Mf)9	08:31:03 1.0 08:30:46 1.0	Surface 1 Surface 1	1 2	18.73	8.10 8.10	32.29 32.31	93.40 6.5 92.50 6.5	1.9	4.6
HKLR HY/2011/03 HKLR HY/2011/03	2025-03-17 2025-03-17 2025-03-17	Mid-Flood Mid-Flood	Fine	IS(Mf)9 IS(Mf)9	08:30:53 2.6 08:30:35 2.6	Bottom 3 Bottom 3	1 2	18.68 18.64	8.08	32.46	92.00 6.5 91.30 6.4	2.7	4.5 3.5 4.0
HKLR HY/2011/03 HKLR HY/2011/03 HKLR HY/2011/03	2025-03-17	Mid-Flood Mid-Flood	Fine	IS10(N) IS10(N)	08:33:23 1.0	Surface 1 Surface 1	1 2	18.51	8.10	32.42	88.40 6.2	2.3	4.0
HKLR HY/2011/03	2025-03-17 2025-03-17	Mid-Flood	Fine	IS10(N)	08:33:10 5.4	Middle 2	1	18.53 18.40	8.10 8.08	32.39 33.02	86.20 6.1	2.2 2.8	4.4
HKLR HY/2011/03 HKLR HY/2011/03	2025-03-17 2025-03-17	Mid-Flood Mid-Flood	Fine Fine	IS10(N) IS10(N)	08:33:48 5.4 08:33:36 9.8	Middle 2 Bottom 3	2	18.41 18.43	8.08 8.08	33.04 33.00	85.90 6.1 85.30 6.0	2.7 3.5	3.6 4.2
HKLR HY/2011/03 HKLR HY/2011/03	2025-03-17 2025-03-17	Mid-Flood Mid-Flood	Fine	IS10(N) SR3(N)	08:32:59 9.8 09:12:46 1.0	Bottom 3 Surface 1	2	18.42 18.71	8.08 8.10	33.04 32.27	85.40 6.0 92.90 6.5	3.4 2.1	4.5 4.6
HKLR HY/2011/03 HKLR HY/2011/03	2025-03-17 2025-03-17	Mid-Flood Mid-Flood	Fine	SR3(N) SR3(N)	09:12:29 1.0 09:12:20 2.4	Surface 1 Bottom 3	2	18.70 18.66	8.10 8.09	32.28 32.39	92.60 6.5 91.30 6.4	2.4 3.0	4.1 4.8
HKLR HY/2011/03 HKLR HY/2011/03	2025-03-17 2025-03-17	Mid-Flood Mid-Flood	Fine	SR3(N) SR4(N3)	09:12:36 2.4 08:16:34 1.0	Bottom 3 Surface 1	2	18.69 18.70	8.10 8.09	32.35 32.23	91.60 6.4 92.80 6.5	3.1 1.9	6.0 4.7
HKLR HY/2011/03 HKLR HY/2011/03	2025-03-17 2025-03-17	Mid-Flood Mid-Flood	Fine	SR4(N3) SR4(N3)	08:16:54 1.0 08:16:44 2.9	Surface 1 Bottom 3	2	18.71 18.63	8.09 8.06	32.24 32.55	92.90 6.5 91.60 6.4	2.0	4.9 4.8
HKLR HY/2011/03 HKLR HY/2011/03	2025-03-17 2025-03-17	Mid-Flood Mid-Flood	Fine	SR4(N3) SR5(N)	08:16:23 2.9 08:43:49 1	Bottom 3 Surface 1	2	18.61 18.55	8.07 8.11	32.62 32.44	91.50 6.4 86.90 6.1	2.0	4.3 4.7
HKLR HY/2011/03 HKLR HY/2011/03	2025-03-17 2025-03-17	Mid-Flood Mid-Flood	Fine	SR5(N) SR5(N)	08:43:05 1 08:43:34 4.6	Surface 1 Middle 2	2	18.55	8.11 8.08	32.44	87.20 6.2 85.30 6.0	2.1 2.7	4.3
HKLR HY/2011/03	2025-03-17	Mid-Flood	Fine	SR5(N)	08:42:52 4.6	Middle 2	2	18.43	8.08	32.94	85.50 6.0	2.7	3.7
HKLR HY/2011/03 HKLR HY/2011/03	2025-03-17 2025-03-17	Mid-Flood Mid-Flood	Fine	SR5(N) SR5(N)	08:42:40 8.2 08:43:23 8.2	Bottom 3 Bottom 3	2	18.41 18.42	8.08 8.07	33.08 33.06	85.00 6.0 84.70 6.0	3.3	5.2 5.7
HKLR HY/2011/03 HKLR HY/2011/03	2025-03-17 2025-03-17	Mid-Flood Mid-Flood	Fine	SR10A(N) SR10A(N)	07:41:14 1 07:40:24 1	Surface 1 Surface 1	2	18.63 18.65	8.09 8.09	32.72 32.68	87.20 6.1 87.40 6.2	2.0 2.0	4.8 4.7
HKLR HY/2011/03 HKLR HY/2011/03	2025-03-17 2025-03-17	Mid-Flood Mid-Flood	Fine	SR10A(N) SR10A(N)	07:40:58 6.7 07:40:08 6.7	Middle 2 Middle 2	1	18.47 18.48	8.06 8.06	33.34 33.35	84.50 5.9 85.00 6.0	2.2 2.1	4.4 4.9
HKLR HY/2011/03 HKLR HY/2011/03	2025-03-17 2025-03-17	Mid-Flood Mid-Flood	Fine	SR10A(N) SR10A(N)	07:39:58 12.4 07:40:48 12.4	Bottom 3 Bottom 3	1 2	18.49 18.49	8.06 8.06	33.37 33.39	84.90 6.0 84.10 5.9	3.0 2.7	4.6
HKLR HY/2011/03 HKLR HY/2011/03	2025-03-17 2025-03-17	Mid-Flood Mid-Flood	Fine Fine	SR10B(N2) SR10B(N2)	07:31:49 1.0 07:31:07 1.0	Surface 1 Surface 1	1	18.65 18.66	8.09 8.07	32.67 32.67	91.00 6.4 90.80 6.4	2.1 2.1	6.0 5.2
HKLR HY/2011/03 HKLR HY/2011/03	2025-03-17 2025-03-17	Mid-Flood Mid-Flood	Fine	SR10B(N2) SR10B(N2)	07:30:53 3.8 07:31:33 3.8	Middle 2 Middle 2	1	18.54 18.55	8.07 8.06	33.07 33.05	88.90 6.2 87.60 6.2	2.3 2.1	5.1 4.2
HKLR HY/2011/03 HKLR HY/2011/03	2025-03-17	Mid-Flood Mid-Flood	Fine	SR10B(N2) SR10B(N2)	07:30:42 6.5	Bottom 3 Bottom 3	1 2	18.46	8.07	33.31	86.30 6.1	3.0	5.2
HKLR HY/2011/03	2025-03-17 2025-03-17 2025-03-17	Mid-Flood Mid-Flood	Fine Fine Fine	CS2(A)	09:40:19 1	Surface 1	1 2	18.53 18.45 18.45	8.06 8.11 8.12	33.29 32.39 32.42	86.30 6.1 88.20 6.3 88.40 6.3	2.8 2.3 2.4	3.8 5.2 4.9
HKLR HY/2011/03	2025-03-17	Mid-Flood	Fine	CS2(A) CS2(A)	09:39:31 3.3	Middle 2	1	18.36	8.10	32.82	87.30 6.2	3.3	4.0
HKLR HY/2011/03 HKLR HY/2011/03	2025-03-17 2025-03-17	Mid-Flood Mid-Flood	Fine	CS2(A) CS2(A)	09:40:08 3.3 09:39:20 5.6	Middle 2 Bottom 3	2	18.36 18.33	8.10 8.10	32.82 33.02	87.10 6.2 86.40 6.1	3.3 3.4	5.5 5.3
HKLR HY/2011/03 HKLR HY/2011/03	2025-03-17 2025-03-17	Mid-Flood Mid-Flood	Fine Fine	CS2(A) CS(Mf)5	09:39:58 5.6 07:26:02 1.0	Bottom 3 Surface 1	2	18.34 18.72	8.09 8.09	33.00 32.40	86.00 6.1 91.90 6.5	3.4 2.1	4.4 4.0
HKLR HY/2011/03 HKLR HY/2011/03	2025-03-17 2025-03-17	Mid-Flood Mid-Flood	Fine	CS(Mf)5 CS(Mf)5	07:26:46 1.0 07:26:29 6.3	Surface 1 Middle 2	2	18.72 18.46	8.09 8.05	32.39 33.17	92.30 6.5 89.60 6.3	2.2 2.5	5.0 5.0
HKLR HY/2011/03 HKLR HY/2011/03	2025-03-17 2025-03-17	Mid-Flood Mid-Flood	Fine	CS(Mf)5 CS(Mf)5	07:25:48 6.3 07:25:36 11.5	Middle 2 Bottom 3	2	18.48 18.46	8.05 8.05	33.14 33.44	89.60 6.3 88.50 6.2	2.5	6.0 6.0
HKLR HY/2011/03 HKLR HY/2011/03	2025-03-17 2025-03-19	Mid-Flood Mid-Ebb	Fine	CS(Mf)5 IS5	07:26:17 11.5 14:55:53 1.0	Bottom 3 Surface 1	2	18.50 18.97	8.05 8.08	33.48 32.40	87.60 6.2 87.60 6.2	2.9 3.1	6.6 3.1
HKLR HY/2011/03 HKLR HY/2011/03	2025-03-19 2025-03-19 2025-03-19	Mid-Ebb Mid-Ebb	Fine	IS5 IS5	14:56:34 1.0 14:56:19 4.3	Surface 1 Middle 2	2	18.98 18.68	8.08	32.40 33.52	86.60 6.2 85.60 6.1	3.2 3.3	3.5
HKLR HY/2011/03	2025-03-19 2025-03-19 2025-03-19	Mid-Ebb Mid-Ebb	Fine	IS5 IS5	14:55:38 4.3 14:55:30 7.5	Middle 2 Bottom 3	2	18.65 18.64	8.05	33.43 33.91	86.00 6.1 85.00 6.0	3.2	2.8 2.2
HKLR HY/2011/03	2025-03-19	Mid-Ebb	Fine	IS5	14:56:07 7.5	Bottom 3	2	18.66	8.05	33.87	84.90 6.0	3.6	3.1
HKLR HY/2011/03 HKLR HY/2011/03	2025-03-19 2025-03-19	Mid-Ebb Mid-Ebb	Fine	IS(Mf)6 IS(Mf)6	15:03:56 1.0 15:04:13 1.0	Surface 1 Surface 1	1	18.99 18.99	8.08 8.08	32.21 32.24	88.80 6.3 88.70 6.3	3.1 3.0	2.4 3.3
HKLR HY/2011/03 HKLR HY/2011/03	2025-03-19 2025-03-19	Mid-Ebb Mid-Ebb	Fine	IS(Mf)6 IS(Mf)6	15:04:04 2.2 15:03:45 2.2	Bottom 3 Bottom 3	1	18.92 18.91	8.08 8.09	32.47 32.48	87.90 6.2 88.00 6.2	3.4 3.4	3.0 3.6
HKLR HY/2011/03 HKLR HY/2011/03	2025-03-19 2025-03-19	Mid-Ebb Mid-Ebb	Fine	IS7 IS7	15:15:51 1.0 15:15:33 1.0	Surface 1 Surface 1	1 2	19.01 18.98	8.08 8.08	32.44 32.46	88.60 6.3 88.30 6.2	2.4 2.7	2.9 3.6
HKLR HY/2011/03 HKLR HY/2011/03	2025-03-19 2025-03-19	Mid-Ebb Mid-Ebb	Fine	IS7 IS7	15:15:40 2.3 15:15:24 2.3	Bottom 3 Bottom 3	1 2	18.92 18.89	8.08 8.08	32.58 32.63	87.40 6.2 87.70 6.2	3.1 3.0	2.8 2.7
HKLR HY/2011/03 HKLR HY/2011/03	2025-03-19 2025-03-19	Mid-Ebb Mid-Ebb	Fine	IS8(N) IS8(N)	15:57:10 1.0 15:56:51 1.0	Surface 1 Surface 1	1	19.03 19.01	8.07 8.07	32.38 32.42	87.20 6.2 86.90 6.1	3.0 3.2	3.7 4.0
HKLR HY/2011/03 HKLB HY/2011/03	2025-03-19 2025-03-19	Mid-Ebb Mid-Ebb	Fine	IS8(N) IS8(N)	15:57:00 3.0 15:56:40 3.0	Bottom 3 Bottom 3	1 2	18.95 18.89	8.06 8.06	32.56 32.63	86.40 6.1 85.80 6.1	3.4 3.3	3.1 2.8
HKLR HY/2011/03 HKLR HY/2011/03	2025-03-19 2025-03-19	Mid-Ebb Mid-Ebb	Fine	IS(Mf)9 IS(Mf)9	15:25:16 1.0 15:24:56 1.0	Surface 1 Surface 1	1 2	18.98	8.07	32.45	86.80 6.1 87.00 6.2	3.0 3.1	2.5
HKLR HY/2011/03	2025-03-19	Mid-Ebb	Fine	IS(Mf)9	15:25:05 2.7	Bottom 3	1	18.88	8.07	32.64	86.60 6.1	3.4	2.9
HKLR HY/2011/03 HKLR HY/2011/03	2025-03-19 2025-03-19	Mid-Ebb Mid-Ebb	Fine	IS(Mf)9 IS10(N)	15:24:46 2.7 16:06:00 1.0	Bottom 3 Surface 1	2	18.87 19.09	8.07 8.08	32.63 28.31	87.00 6.1 97.20 6.8	3.3	3.0 3.2
HKLR HY/2011/03 HKLR HY/2011/03	2025-03-19 2025-03-19	Mid-Ebb Mid-Ebb	Fine Fine	IS10(N) IS10(N)	16:06:41 1.0 16:05:46 5.4	Surface 1 Middle 2	2	19.15 18.69	8.08 8.06	28.21 30.09	98.50 6.9 80.20 5.6	2.5 3.1	2.2 3.0
HKLR HY/2011/03 HKLR HY/2011/03	2025-03-19 2025-03-19	Mid-Ebb Mid-Ebb	Fine	IS10(N) IS10(N)	16:06:25 5.4 16:05:35 9.7	Middle 2 Bottom 3	2	18.70 18.67	8.08 8.06	30.06 30.75	80.90 5.7 81.30 5.7	3.3 3.3	3.1 3.0
HKLR HY/2011/03 HKLR HY/2011/03	2025-03-19 2025-03-19	Mid-Ebb Mid-Ebb	Fine	IS10(N) SR3(N)	16:06:15 9.7 14:41:54 1.0	Bottom 3 Surface 1	2	18.73 18.98	8.07 8.06	30.37 32.32	81.60 5.7 89.90 6.4	3.3 3.1	2.9 3.0
HKLR HY/2011/03 HKLR HY/2011/03	2025-03-19 2025-03-19	Mid-Ebb Mid-Ebb	Fine	SR3(N) SR3(N)	14:41:38 1.0 14:41:28 2.3	Surface 1 Bottom 3	2	18.99 18.91	8.07 8.07	32.30 32.86	88.90 6.3 87.70 6.2	3.1 3.2	2.4 2.8
HKLR HY/2011/03 HKLR HY/2011/03	2025-03-19 2025-03-19	Mid-Ebb Mid-Ebb	Fine	SR3(N) SR4(N3)	14:41:44 2.3 15:40:07 1.0	Bottom 3 Surface 1	2	18.96 18.97	8.06 8.06	32.72 32.41	88.30 6.3 86.20 6.1	3.2	2.9
HKLR HY/2011/03 HKLR HY/2011/03 HKLR HY/2011/03	2025-03-19 2025-03-19 2025-03-19	Mid-Ebb Mid-Ebb	Fine Fine	SR4(N3) SR4(N3) SR4(N3)	15:39:49 1.0 15:39:59 2.9	Surface 1 Bottom 3	2	18.97 19.01 18.91	8.06	32.25 32.58	85.70 6.0 85.00 6.0	2.6	3.0
HKLR HY/2011/03 HKLR HY/2011/03 HKLR HY/2011/03	2025-03-19 2025-03-19 2025-03-19	Mid-Ebb Mid-Ebb	Fine	SR4(N3) SR4(N3) SR5(N)	15:39:39 2.9 15:58:39 1.0	Bottom 3 Surface 1	2	18.91 18.85 19.08	8.05	32.57 28.34	85.20 6.0 98.30 6.9	2.9 2.2	4.2 4.5 3.4
HKLR HY/2011/03	2025-03-19	Mid-Ebb	Fine	SR5(N)	15:58:02 1.0	Surface 1	2	19.06	8.09	28.33	98.10 6.9	2.1	2.5
HKLR HY/2011/03 HKLR HY/2011/03	2025-03-19 2025-03-19	Mid-Ebb Mid-Ebb	Fine	SR5(N) SR5(N)	15:57:49 4.2 15:58:26 4.2	Middle 2 Middle 2	1 2	18.74 18.73	8.06 8.05	29.83 29.86	81.00 5.7 81.20 5.7	2.8	3.3 2.2
HKLR HY/2011/03 HKLR HY/2011/03	2025-03-19 2025-03-19	Mid-Ebb Mid-Ebb	Fine	SR5(N) SR5(N)	15:58:15 7.3 15:57:36 7.3	Bottom 3 Bottom 3	1 2	18.74 18.71	8.05 8.07	30.39 30.51	82.30 5.8 82.00 5.7	3.2 3.0	3.2 4.4
HKLR HY/2011/03 HKLR HY/2011/03	2025-03-19 2025-03-19	Mid-Ebb Mid-Ebb	Fine	SR10A(N) SR10A(N)	17:01:52 1.0 17:01:05 1.0	Surface 1 Surface 1	1	18.76 18.75	8.10 8.11	31.29 31.28	97.90 6.8 97.40 6.8	2.8 3.0	3.6 3.4
HKLR HY/2011/03 HKLR HY/2011/03	2025-03-19 2025-03-19	Mid-Ebb Mid-Ebb	Fine	SR10A(N) SR10A(N)	17:00:49 6.7 17:01:33 6.7	Middle 2 Middle 2	1	18.43 18.44	8.10 8.08	32.96 32.98	81.50 5.7 80.60 5.6	2.9 3.0	3.2 2.5
HKLR HY/2011/03 HKLR HY/2011/03	2025-03-19 2025-03-19	Mid-Ebb Mid-Ebb	Fine	SR10A(N) SR10A(N)	17:00:36 12.3 17:01:22 12.3	Bottom 3 Bottom 3	1 2	18.44 18.46	8.10 8.08	33.06 33.01	81.80 5.7 81.10 5.6	3.0 3.0	2.6 3.6
HKLR HY/2011/03 HKLR HY/2011/03	2025-03-19 2025-03-19	Mid-Ebb Mid-Ebb	Fine	SR10B(N2) SR10B(N2)	17:12:35 1.0 17:13:11 1.0	Surface 1 Surface 1	1 2	18.76 18.75	8.09 8.09	31.27 31.26	96.70 6.7 96.50 6.7	2.7 2.6	2.5 2.2
HKLR HY/2011/03 HKLR HY/2011/03	2025-03-19 2025-03-19	Mid-Ebb Mid-Ebb	Fine	SR10B(N2) SR10B(N2)	17:12:24 3.7	Middle 2 Middle 2	1 2	18.53 18.54	8.08 8.08	32.34 32.27	80.70 5.6 81.10 5.6	3.1 3.1	4.0
HKLR HY/2011/03 HKLR HY/2011/03 HKLR HY/2011/03	2025-03-19 2025-03-19 2025-03-19	Mid-Ebb Mid-Ebb	Fine	SR10B(N2) SR10B(N2) SR10B(N2)	17:12:14 6.4 17:12:48 6.4	Bottom 3 Bottom 3	1 2	18.54 18.46 18.52	8.07	32.88 32.79	80.90 5.6 81.20 5.6	3.2 3.3	3.7
HKLR HY/2011/03 HKLR HY/2011/03 HKLR HY/2011/03	2025-03-19 2025-03-19 2025-03-19	Mid-Ebb Mid-Ebb	Fine	CS2(A) CS2(A)	17:12:48 6.4 14:57:08 1.0 14:57:48 1.0	Surface 1 Surface 1	1 2	18.52 18.96 18.96	8.07 8.11 8.09	28.49	81.20 5.6 100.30 7.1 99.70 7.0	3.3 3.2 3.0	2.4 2.7 2.2
HKLR HY/2011/03	2025-03-19	Mid-Ebb	Fine	CS2(A)	14:56:58 3.3	Middle 2	1	18.56	8.10	30.52	83.30 5.9	3.3	2.6
HKLR HY/2011/03 HKLR HY/2011/03	2025-03-19 2025-03-19	Mid-Ebb Mid-Ebb	Fine	CS2(A) CS2(A)	14:57:37 3.3 14:56:48 5.5	Middle 2 Bottom 3	2	18.61 18.50	8.08 8.10	30.84 31.34	83.40 5.9 82.10 5.8	3.2 3.3	3.0 4.3
HKLR HY/2011/03 HKLR HY/2011/03	2025-03-19 2025-03-19	Mid-Ebb Mid-Ebb	Fine	CS2(A) CS(Mf)5	14:57:25 5.5 16:41:43 1.0	Bottom 3 Surface 1	2	18.45 18.95	8.08 8.08	31.53 33.22	82.20 5.8 84.60 6.0	3.4 2.6	3.0 2.9
HKLR HY/2011/03 HKLR HY/2011/03	2025-03-19 2025-03-19	Mid-Ebb Mid-Ebb	Fine	CS(Mf)5 CS(Mf)5	16:40:59 1.0 16:40:42 6.4	Surface 1 Middle 2	2	18.97 18.50	8.08 8.04	33.21 34.62	84.90 5.9 82.80 5.8	2.5 2.7	2.2 3.8
HKLR HY/2011/03 HKLR HY/2011/03	2025-03-19 2025-03-19	Mid-Ebb Mid-Ebb	Fine Fine	CS(Mf)5 CS(Mf)5	16:41:24 6.4 16:41:14 11.7	Middle 2 Bottom 3	2	18.50 18.54	8.03 8.02	34.71 34.01	83.00 5.8 82.10 5.7	2.8 3.1	2.7
HKLR HY/2011/03 HKLR HY/2011/03	2025-03-19 2025-03-19	Mid-Ebb Mid-Flood	Fine	CS(Mf)5 IS5	16:40:30 11.7 09:45:51 1.0	Bottom 3 Surface 1	2	18.51 18.92	8.04 8.08	34.99 32.36	81.80 5.7 85.40 5.9	3.0 2.8	3.0
HKLR HY/2011/03	2025-03-19	Mid-Flood	Fine	IS5	09:45:08 1.0	Surface 1	2	18.93	8.09	32.28	87.80 6.1	2.8	2.2
HKLR HY/2011/03	2025-03-19 2025-03-19	Mid-Flood Mid-Flood	Fine Fine	IS5 IS5	09:44:52 4.3 09:45:35 4.3	Middle 2 Middle 2	2	18.69 18.70	8.05	33.83 33.84	84.00 5.8 83.20 5.8	3.3 3.4	2.8 3.1
HKLR HY/2011/03 HKLR HY/2011/03	2025-03-19 2025-03-19	Mid-Flood Mid-Flood	Fine	IS5 IS5	09:45:23 7.5 09:44:43 7.5	Bottom 3 Bottom 3	1	18.68 18.68	8.04 8.05	34.02 34.07	82.60 5.7 83.30 5.8	3.4 3.3	3.2 2.9
HKLR HY/2011/03 HKLR HY/2011/03	2025-03-19 2025-03-19	Mid-Flood Mid-Flood	Fine Fine	IS(Mf)6 IS(Mf)6	09:33:31 1.0 09:33:49 1.0	Surface 1 Surface 1	1 2	18.93 18.93	8.08 8.08	32.36 32.36	86.60 6.0 86.60 6.0	2.8 2.7	2.6 3.6
HKLR HY/2011/03 HKLR HY/2011/03	2025-03-19 2025-03-19	Mid-Flood Mid-Flood	Fine	IS(Mf)6 IS(Mf)6	09:33:19 2.3 09:33:40 2.3	Bottom 3 Bottom 3	1	18.84 18.86	8.07 8.07	32.68 32.66	86.60 6.0 85.90 5.9	3.2 3.2	3.7 2.4
	00 10							-0.00	0.07				

Project HKLR	Works HY/2011/03	Date (yyyy-mm-dd) 2025-03-19	Tide Mid-Flood	Weather Condition	Station IS7	Time 09:24:19	Depth, m 1.0	Level Surface	Level_Code 1	Replicate	Temperature, °C 18.92	рН 8.08	Salinity, ppt 32,38	DO, % 87.40	DO, mg/L 6.0	Turbidity, NTU 2.5	SS, mg/L 2.6
	HY/2011/03 HY/2011/03	2025-03-19 2025-03-19	Mid-Flood Mid-Flood	Fine	IS7 IS7	09:24:00 09:24:07	1.0	Surface Bottom	1 3	2	18.87	8.09 8.07	32.42	87.60 87.00	6.0 6.0	2.6	1.9
HKLR	HY/2011/03 HY/2011/03	2025-03-19 2025-03-19	Mid-Flood Mid-Flood	Fine	IS7 IS8(N)	09:23:44 08:53:11	2.3	Bottom Surface	3	2	18.81 18.94	8.08 8.08	32.58 32.40	88.00 87.00	6.1 6.0	2.8	2.1 3.1
HKLR	HY/2011/03 HY/2011/03	2025-03-19 2025-03-19	Mid-Flood Mid-Flood	Fine	IS8(N) IS8(N)	08:53:39 08:53:21	1.0	Surface Bottom	1 3	2	18.92	8.08	32.49 33.61	86.40 85.90	6.0 6.0	2.6	2.4
HKLR	HY/2011/03 HY/2011/03 HY/2011/03	2025-03-19 2025-03-19 2025-03-19	Mid-Flood Mid-Flood	Fine Fine	IS8(N) IS(Mf)9	08:52:59 09:14:42	3.1	Bottom Surface	3	2	18.76 18.93	8.07	33.55	86.80 86.50	6.0	3.1 2.5	1.7
HKLR	HY/2011/03	2025-03-19	Mid-Flood Mid-Flood	Fine	IS(Mf)9	09:15:00	1.0	Surface	1	2	18.94	8.08	32.44	86.60	6.0	2.4	2.2
HKLR	HY/2011/03 HY/2011/03	2025-03-19 2025-03-19	Mid-Flood	Fine Fine	IS(Mf)9 IS(Mf)9	09:14:31 09:14:50	2.7 2.7	Bottom Bottom	3	1 2	18.82 18.83	8.07 8.07	32.70 32.77	86.40 86.10	6.0 5.9	2.8 2.9	3.0 2.9
HKLR	HY/2011/03 HY/2011/03	2025-03-19 2025-03-19	Mid-Flood Mid-Flood	Fine Fine	IS10(N) IS10(N)	09:11:49 09:11:10	1.0	Surface Surface	1	2	18.98 18.98	8.09 8.08	29.81 29.80	97.70 97.50	6.8 6.8	2.6 2.8	2.3 2.9
	HY/2011/03 HY/2011/03	2025-03-19 2025-03-19	Mid-Flood Mid-Flood	Fine Fine	IS10(N) IS10(N)	09:10:58 09:11:35	5.3 5.3	Middle Middle	2	1 2	18.73 18.75	8.08 8.08	31.03 31.05	81.50 81.10	5.7 5.7	3.0 2.9	2.6 2.5
HKLR HKLR	HY/2011/03 HY/2011/03	2025-03-19 2025-03-19	Mid-Flood Mid-Flood	Fine Fine	IS10(N) IS10(N)	09:10:47 09:11:23	9.6 9.6	Bottom Bottom	3	1 2	18.68 18.77	8.07 8.08	31.34 31.31	79.70 79.60	5.6 5.6	3.3 3.4	2.4 2.6
HKLR HKLR	HY/2011/03 HY/2011/03	2025-03-19 2025-03-19	Mid-Flood Mid-Flood	Fine Fine	SR3(N) SR3(N)	10:00:39 10:01:00	1.0 1.0	Surface Surface	1	1 2	18.92 18.93	8.07 8.07	32.23 32.17	88.00 87.80	6.1 6.1	2.7 2.5	2.2 3.0
HKLR	HY/2011/03 HY/2011/03	2025-03-19 2025-03-19	Mid-Flood Mid-Flood	Fine Fine	SR3(N) SR3(N)	10:00:48 10:00:29	2.4 2.4	Bottom Bottom	3	1 2	18.87 18.85	8.07 8.06	32.65 32.54	87.20 87.70	6.1 6.1	3.3 3.2	3.3 2.1
HKLR	HY/2011/03 HY/2011/03	2025-03-19 2025-03-19	Mid-Flood Mid-Flood	Fine Fine	SR4(N3) SR4(N3)	09:01:05 09:01:25	1.0 1.0	Surface Surface	1	1	18.94 18.94	8.07 8.06	32.76 32.80	86.70 87.10	6.0 6.0	2.6	3.1 3.4
HKLR	HY/2011/03 HY/2011/03	2025-03-19 2025-03-19	Mid-Flood Mid-Flood	Fine	SR4(N3) SR4(N3)	09:01:15	2.9	Bottom	3	1 2	18.81 18.76	8.04	33.33 33.46	85.30 85.60	5.9	2.8	4.0
HKLR	HY/2011/03	2025-03-19	Mid-Flood	Fine	SR5(N)	09:20:43	1	Surface	1	1	18.98	8.10	29.85	97.40	6.8	2.3	3.0
HKLR	HY/2011/03 HY/2011/03	2025-03-19 2025-03-19	Mid-Flood Mid-Flood	Fine Fine	SR5(N) SR5(N)	09:20:05 09:20:31	1 4.3	Surface Middle	1 2	2	19.01 18.79	8.10 8.08	29.87 30.89	97.60 81.60	6.8 5.7	2.4 2.9	2.5 2.9
	HY/2011/03 HY/2011/03	2025-03-19 2025-03-19	Mid-Flood Mid-Flood	Fine Fine	SR5(N) SR5(N)	09:19:52 09:19:42	4.3 7.5	Middle Bottom	2	2	18.80 18.75	8.08 8.08	30.83 31.22	81.50 81.70	5.7 5.7	2.9 3.2	2.5 4.2
HKLR HKLR	HY/2011/03 HY/2011/03	2025-03-19 2025-03-19	Mid-Flood Mid-Flood	Fine	SR5(N) SR10A(N)	09:20:21 08:20:52	7.5	Bottom Surface	3	2	18.82 18.90	8.08 8.09	31.07 31.32	81.70 97.00	5.7 6.7	3.3 2.0	3.2
HKLR HKLR	HY/2011/03 HY/2011/03	2025-03-19 2025-03-19	Mid-Flood Mid-Flood	Fine Fine	SR10A(N) SR10A(N)	08:21:48 08:20:36	1 6.0	Surface Middle	1 2	2	18.77 18.51	8.08 8.06	31.83 33.42	95.70 79.70	6.7 5.5	2.1 2.4	2.1 2.8
HKLR	HY/2011/03 HY/2011/03	2025-03-19 2025-03-19	Mid-Flood Mid-Flood	Fine	SR10A(N) SR10A(N)	08:21:30 08:21:20	6.0 11.0	Middle Bottom	2	2	18.53 18.53	8.06 8.06	33.32 33.39	79.10 79.00	5.5 5.5	2.3 2.9	3.4 4.5
HKLR	HY/2011/03 HY/2011/03	2025-03-19 2025-03-19 2025-03-19	Mid-Flood Mid-Flood	Fine	SR10A(N) SR10B(N2)	08:20:24 08:08:49	11.0 11.0	Bottom Surface	3	2	18.55 18.51 18.74	8.06 8.08	33.47 32.14	80.30 97.20	5.6	3.0 2.1	3.3
HKLR	HY/2011/03 HY/2011/03 HY/2011/03	2025-03-19 2025-03-19 2025-03-19	Mid-Flood Mid-Flood	Fine	SR10B(N2) SR10B(N2) SR10B(N2)	08:08:07 08:07:53	1.0	Surface	1 2	2	18.77 18.60	8.07	32.06	98.80 82.40	6.8	2.2	2.5
HKLR	HY/2011/03	2025-03-19	Mid-Flood Mid-Flood Mid-Flood	Fine	SR10B(N2)	08:08:33	3.7	Middle	2	2	18.58	8.06	33.07	81.20	5.6	2.2	3.3
HKLR	HY/2011/03 HY/2011/03	2025-03-19 2025-03-19	Mid-Flood	Fine Fine	SR10B(N2) SR10B(N2)	08:07:36 08:08:21	6.3 6.3	Bottom Bottom	3	2	18.51 18.55	8.05 8.06	33.39 33.32	81.60 80.80	5.7 5.6	3.1 3.0	3.9
	HY/2011/03 HY/2011/03	2025-03-19 2025-03-19	Mid-Flood Mid-Flood	Fine Fine	CS2(A) CS2(A)	10:11:26 10:10:52	1	Surface Surface	1	1 2	19.07 19.07	8.11 8.13	29.76 29.73	98.10 97.30	6.9 6.8	3.0 2.8	3.8 2.9
HKLR HKLR	HY/2011/03 HY/2011/03	2025-03-19 2025-03-19	Mid-Flood Mid-Flood	Fine Fine	CS2(A) CS2(A)	10:10:40 10:11:15	3.4 3.4	Middle Middle	2	1 2	18.57 18.56	8.10 8.09	32.03 32.01	81.30 81.70	5.7 5.7	2.9 2.9	2.7 2.8
HKLR	HY/2011/03 HY/2011/03	2025-03-19 2025-03-19	Mid-Flood Mid-Flood	Fine	CS2(A) CS2(A)	10:10:29 10:11:05	5.7	Bottom Bottom	3	1 2	18.54	8.11 8.09	32.28 32.26	81.60 81.80	5.7	3.3	2.2 2.9
HKLR	HY/2011/03 HY/2011/03	2025-03-19 2025-03-19 2025-03-19	Mid-Flood Mid-Flood	Fine	CS(Mf)5 CS(Mf)5	08:12:05	1.0	Surface	1	1 2	18.83 18.89	8.08	31.76 31.71	86.80 87.20	6.0 6.0	2.4	2.2
HKLR	HY/2011/03	2025-03-19	Mid-Flood	Fine	CS(Mf)5	08:12:35	6.2	Middle	2	1 2	18.44	8.04	33.38	84.40	5.8	2.8	2.4
HKLR	HY/2011/03 HY/2011/03	2025-03-19 2025-03-19	Mid-Flood Mid-Flood	Fine	CS(Mf)5 CS(Mf)5	08:11:51 08:11:38	6.2 11.3	Middle Bottom	2	1	18.45 18.41	8.05 8.04	33.25 33.63	85.20 83.40	5.9 5.8	2.8	3.3 4.4
	HY/2011/03 HY/2011/03	2025-03-19 2025-03-21	Mid-Flood Mid-Ebb	Fine Fine	CS(Mf)5 IS5	08:12:22 16:13:11	1.0	Bottom Surface	3	2	18.44 18.84	8.04 8.09	33.64 32.88	82.50 90.30	5.7 6.5	3.2 3.0	3.4 4.8
HKLR HKLR	HY/2011/03 HY/2011/03	2025-03-21 2025-03-21	Mid-Ebb Mid-Ebb	Fine Fine	IS5 IS5	16:13:50 16:13:36	1.0 4.3	Surface Middle	2	2	18.85 18.67	8.09 8.07	32.83 33.51	89.70 88.70	6.5 6.4	3.0 3.2	4.6 5.1
HKLR HKLR	HY/2011/03 HY/2011/03	2025-03-21 2025-03-21	Mid-Ebb Mid-Ebb	Fine Fine	IS5 IS5	16:12:59 16:12:50	4.3 7.6	Middle Bottom	2	2	18.66 18.65	8.07 8.07	33.51 33.77	88.90 88.10	6.4 6.3	3.2 3.3	5.0 5.1
	HY/2011/03 HY/2011/03	2025-03-21 2025-03-21	Mid-Ebb Mid-Ebb	Fine	IS5 IS(Mf)6	16:13:25 16:31:56	7.6 1.0	Bottom Surface	3	2	18.67 18.84	8.07 8.10	33.74 32.69	88.20 92.90	6.3 6.7	3.4 2.9	4.4 5.0
HKLR	HY/2011/03 HY/2011/03	2025-03-21 2025-03-21	Mid-Ebb Mid-Ebb	Fine	IS(Mf)6 IS(Mf)6	16:31:39 16:31:47	1.0	Surface Bottom	1 3	2	18.84 18.81	8.10 8.10	32.67 32.84	92.20 91.60	6.6 6.6	3.0	4.5
HKLR	HY/2011/03	2025-03-21	Mid-Ebb	Fine	IS(Mf)6	16:31:28	2.2	Bottom	3	2	18.79	8.11	32.87	91.20	6.5	3.2	5.1
HKLR	HY/2011/03 HY/2011/03	2025-03-21 2025-03-21	Mid-Ebb Mid-Ebb	Fine	IS7 IS7	16:43:00 16:42:41	1.0	Surface Surface	1	1 2	18.87 18.85	8.11 8.10	32.79 32.79	93.20 92.60	6.7 6.6	2.8 2.9	4.9 5.1
HKLR HKLR	HY/2011/03 HY/2011/03	2025-03-21 2025-03-21	Mid-Ebb Mid-Ebb	Fine Fine	IS7 IS7	16:42:49 16:42:31	2.3 2.3	Bottom Bottom	3	2	18.82 18.79	8.10 8.11	32.87 32.91	92.10 91.60	6.6 6.6	3.1 3.0	3.3 4.3
	HY/2011/03 HY/2011/03	2025-03-21 2025-03-21	Mid-Ebb Mid-Ebb	Fine Fine	IS8(N) IS8(N)	17:20:46 17:21:04	1.0	Surface Surface	1	1 2	18.90 18.91	8.09 8.09	32.91 32.89	89.80 90.20	6.4 6.5	2.9 2.8	4.8
HKLR HKLR	HY/2011/03 HY/2011/03	2025-03-21 2025-03-21	Mid-Ebb Mid-Ebb	Fine	IS8(N) IS8(N)	17:20:55 17:20:35	3.0 3.0	Bottom Bottom	3	1 2	18.86 18.82	8.09 8.09	33.05 33.10	89.50 88.90	6.4 6.4	3.1 3.1	4.7
HKLR	HY/2011/03	2025-03-21 2025-03-21	Mid-Ebb Mid-Ebb	Fine	IS(Mf)9 IS(Mf)9	16:52:45 16:52:24	1.0	Surface Surface	1	1 2	18.86 18.86	8.10 8.11	32.92 32.90	90.80 90.60	6.5 6.5	2.8 2.9	4.3 4.4
HKLR	HY/2011/03 HY/2011/03	2025-03-21 2025-03-21	Mid-Ebb Mid-Ebb	Fine	IS(Mf)9 IS(Mf)9	16:52:34 16:52:14	2.7	Bottom Bottom	3	1	18.81 18.80	8.10 8.11	33.08 33.07	90.30 90.20	6.5 6.5	3.1 3.1	5.5 4.4
HKLR	HY/2011/03	2025-03-21	Mid-Ebb	Fine	IS10(N)	17:11:28	1.0	Surface	1	1	18.91	8.09	31.56	95.50	6.7	2.8	4.5
HKLR	HY/2011/03 HY/2011/03	2025-03-21 2025-03-21	Mid-Ebb Mid-Ebb	Fine Fine	IS10(N) IS10(N)	17:12:06 17:11:14	1.0 5.4	Surface Middle	2	2	18.96 18.63	8.09 8.07	31.49 32.95	96.40 86.60	6.7 6.0	3.1	5.6 4.4
HKLR	HY/2011/03 HY/2011/03	2025-03-21 2025-03-21	Mid-Ebb Mid-Ebb	Fine	IS10(N) IS10(N)	17:11:51 17:11:04	5.4 9.7	Middle Bottom	2	2	18.64 18.62	8.08 8.07	32.93 33.36	87.00 87.20	6.1 6.1	3.2 3.2	5.0 5.0
	HY/2011/03 HY/2011/03	2025-03-21 2025-03-21	Mid-Ebb Mid-Ebb	Fine Fine	IS10(N) SR3(N)	17:11:42 15:58:56	9.7 1.0	Bottom Surface	3	2	18.66 18.87	8.07 8.08	33.13 32.73	87.20 93.20	6.1 6.7	3.3 3.0	3.8 4.6
HKLR	HY/2011/03 HY/2011/03	2025-03-21 2025-03-21	Mid-Ebb Mid-Ebb	Fine Fine	SR3(N) SR3(N)	15:58:37 15:58:26		Surface Bottom	1 3	2	18.87 18.82	8.09 8.09	32.65 32.97	91.20 90.00	6.6 6.4	3.0 3.1	5.0 5.9
	HY/2011/03 HY/2011/03	2025-03-21 2025-03-21	Mid-Ebb Mid-Ebb	Fine Fine	SR3(N) SR4(N3)	15:58:45 17:09:03	2.4 1.0	Bottom Surface	3	2	18.84 18.84	8.08 8.09	32.93 32.85	90.90 90.00	6.6 6.4	3.1 2.7	4.9
HKLR	HY/2011/03 HY/2011/03	2025-03-21 2025-03-21	Mid-Ebb Mid-Ebb	Fine	SR4(N3) SR4(N3)	17:08:46	1.0	Surface Bottom	1 3	2	18.86	8.09	32.77 33.01	89.50 89.00	6.4	2.7	4.3
HKLR	HY/2011/03 HY/2011/03 HY/2011/03	2025-03-21	Mid-Ebb Mid-Ebb	Fine	SR4(N3) SR4(N3) SR5(N)	17:08:36		Bottom	3	2	18.78 18.91	8.08	33.02	89.00 88.70 96.70	6.4	2.9	3.5
HKLR	HY/2011/03	2025-03-21 2025-03-21	Mid-Ebb	Fine	SR5(N)	17:00:33	1.0	Surface Surface	1	2	18.89	8.10	31.55	96.40	6.8 6.7	2.5	4.6
HKLR	HY/2011/03 HY/2011/03	2025-03-21 2025-03-21	Mid-Ebb Mid-Ebb	Fine	SR5(N) SR5(N)	17:00:20 17:00:57		Middle Middle	2	1 2	18.66 18.66	8.07 8.06	32.74 32.77	87.10 87.30	6.1 6.1	2.9	4.2
HKLR	HY/2011/03 HY/2011/03	2025-03-21 2025-03-21	Mid-Ebb Mid-Ebb	Fine Fine	SR5(N) SR5(N)	17:00:46 17:00:08	7.9	Bottom Bottom	3	1 2	18.66 18.63	8.06 8.08	33.16 33.23	87.80 87.70	6.1 6.1	3.3 3.2	4.6 3.8
HKLR HKLR	HY/2011/03 HY/2011/03	2025-03-21 2025-03-21	Mid-Ebb Mid-Ebb	Fine Fine	SR10A(N) SR10A(N)	17:59:31 18:00:18	1.0 1.0	Surface Surface	1	1 2	18.72 18.72	8.11 8.10	32.39 32.40	96.30 96.70	6.7 6.7	2.6 2.6	5.0 4.3
HKLR	HY/2011/03 HY/2011/03	2025-03-21 2025-03-21	Mid-Ebb Mid-Ebb	Fine	SR10A(N) SR10A(N)	17:59:58 17:59:16	6.7	Middle Middle	2	1 2	18.48 18.46	8.09 8.10	33.53 33.58	86.70 87.60	6.0	2.8	5.3
	HY/2011/03 HY/2011/03	2025-03-21 2025-03-21	Mid-Ebb Mid-Ebb	Fine	SR10A(N) SR10A(N)	17:59:03 17:59:47	12.3 12.3	Bottom Bottom	3	1 2	18.47 18.51	8.10 8.09	33.64 33.55	87.70 86.90	6.1 6.0	2.8	4.5
HKLR	HY/2011/03 HY/2011/03	2025-03-21 2025-03-21 2025-03-21	Mid-Ebb Mid-Ebb Mid-Ebb	Fine	SR10B(N2) SR10B(N2)	18:15:24 18:16:03	1.0	Surface	1	1 2	18.72 18.71	8.10 8.10	32.41 32.42	95.60 95.20	6.6	2.5	3.1
HKLR	HY/2011/03	2025-03-21	Mid-Ebb Mid-Ebb	Fine	SR10B(N2)	18:15:12	3.7	Middle	2	1	18.56	8.09	33.12	86.60	6.0	2.8	4.9
HKLR	HY/2011/03 HY/2011/03	2025-03-21 2025-03-21	Mid-Ebb	Fine	SR10B(N2) SR10B(N2)	18:15:51 18:15:01	3.7 6.4	Bottom	2	2	18.55 18.51	8.09 8.08	33.08 33.47	86.80 86.60	6.0 6.0	2.8	5.4
	HY/2011/03 HY/2011/03	2025-03-21 2025-03-21	Mid-Ebb Mid-Ebb	Fine Fine	SR10B(N2) CS2(A)	18:15:35 16:03:14		Bottom Surface	3	2	18.55 18.79	8.08 8.11	33.39 31.40	86.70 99.50	6.0 7.0	3.0 2.9	3.8 3.5
HKLR	HY/2011/03 HY/2011/03	2025-03-21 2025-03-21	Mid-Ebb Mid-Ebb	Fine Fine	CS2(A) CS2(A)	16:03:51 16:03:05	1.0 3.4	Surface Middle	1 2	2	18.80 18.53	8.10 8.09	31.40 32.83	98.90 89.90	6.9 6.3	2.8 3.2	4.5 4.1
HKLR	HY/2011/03 HY/2011/03	2025-03-21 2025-03-21	Mid-Ebb Mid-Ebb	Fine	CS2(A) CS2(A)	16:03:40 16:02:54	3.4 5.7	Middle Bottom	2	2	18.57 18.50	8.09 8.09	33.00 33.39	89.60 89.10	6.3 6.2	3.1 3.3	4.3 4.5
HKLR	HY/2011/03 HY/2011/03	2025-03-21 2025-03-21 2025-03-21	Mid-Ebb Mid-Ebb Mid-Ebb	Fine	CS2(A) CS2(A) CS(Mf)5	16:03:29 18:01:09	5.7	Bottom Surface	3	2	18.50	8.05 8.10	33.49 33.33	89.10 88.00	6.2	3.4	4.9
HKLR	HY/2011/03	2025-03-21	Mid-Ebb	Fine	CS(Mf)5	18:00:18	1.0	Surface	1	2	18.86	8.10	33.34	88.30	6.3	2.4	4.6
HKLR HKLR	HY/2011/03 HY/2011/03	2025-03-21 2025-03-21	Mid-Ebb Mid-Ebb	Fine Fine	CS(Mf)5 CS(Mf)5	18:00:02 18:00:44	6.4 6.4	Middle	2	2	18.57 18.59	8.07 8.06	34.34 34.37	86.20 86.20	6.2 6.2	2.8	5.4 4.3
	HY/2011/03	2025-03-21	Mid-Ebb Mid-Ebb	Fine Fine	CS(Mf)5 CS(Mf)5	18:00:34 17:59:50		Bottom Bottom	3	1 2	18.57 18.56	8.06 8.07	33.96 34.58	85.70 85.10	6.1 6.1	3.0 3.0	5.2 5.5
HKLR HKLR	HY/2011/03	2025-03-21															
HKLR HKLR	HY/2011/03 HY/2011/03 HY/2011/03	2025-03-21 2025-03-21 2025-03-21	Mid-Flood Mid-Flood	Fine	IS5 IS5	10:18:21 10:17:38	1.0 1.0	Surface Surface	1	1 2	18.77 18.78	8.09 8.10	32.71 32.64	88.10 89.90	6.3 6.4	2.9 2.8	5.0

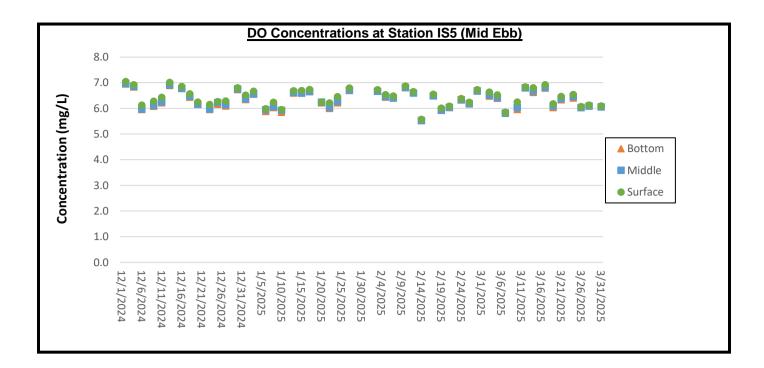
Image Mark Mark Mark Mark M	Project Works HKLR HY/2011/03	Date (yyyy-mm-dd) 2025-03-21	Tide Mid-Flood	Weather Condition Fine	Station IS5	Time Depth, m 10:18:06 4.3	Level Level_Code Middle 2	Replicate 2	Temperature, °C 18.64	рН 8.06	Salinity, ppt 33.63	DO, % DO, mg/L 86.20 6.1	Turbidity, NTU 3,2	SS, mg/L 5.0
D D	HKLR HY/2011/03	2025-03-21	Mid-Flood	Fine	IS5	10:17:52 7.5	Bottom 3	1	18.62	8.06	33.73	85.60 6.1	3.2	5.5
	HKLR HY/2011/03	2025-03-21	Mid-Flood	Fine	IS(Mf)6	10:06:45 1.0	Surface 1		18.79	8.09	32.67	90.40 6.4	2.8	5.2
Image State No.	HKLR HY/2011/03	2025-03-21	Mid-Flood	Fine	IS(Mf)6	10:06:35 2.2	Bottom 3	1	18.75	8.09	32.86	89.70 6.3	3.0	5.6
max max max max max <td>HKLR HY/2011/03</td> <td>2025-03-21</td> <td>Mid-Flood</td> <td>Fine</td> <td>IS7</td> <td>09:57:37 1.0</td> <td>Surface 1</td> <td>1</td> <td>18.81</td> <td>8.09</td> <td>32.66</td> <td>89.80 6.4</td> <td>2.8</td> <td>4.4</td>	HKLR HY/2011/03	2025-03-21	Mid-Flood	Fine	IS7	09:57:37 1.0	Surface 1	1	18.81	8.09	32.66	89.80 6.4	2.8	4.4
	HKLR HY/2011/03	2025-03-21	Mid-Flood	Fine	IS7	09:57:26 2.3	Bottom 3	1	18.76	8.09	32.80	89.30 6.3	3.1	3.7
	HKLR HY/2011/03	2025-03-21	Mid-Flood	Fine	IS8(N)	09:21:03 1.0	Surface 1	1	18.80	8.09	32.70	90.20 6.4	2.5	4.2
	HKLR HY/2011/03	2025-03-21	Mid-Flood	Fine	IS8(N)	09:20:42 3.1	Bottom 3	1	18.73	8.08	33.35	89.50 6.4	2.8	4.5
	HKLR HY/2011/03	2025-03-21	Mid-Flood	Fine	IS(Mf)9	09:48:13 1.0	Surface 1	1	18.81	8.10	32.72	90.10 6.4	2.6	4.6
		2025-03-21	Mid-Flood							8.09		90.00 6.4	2.8	4.6
mat mat </td <td></td> <td>2025-03-21</td> <td></td> <td></td> <td></td> <td></td> <td></td> <td></td> <td></td> <td>8.09</td> <td>33.00</td> <td>87.60 6.1</td> <td>3.0</td> <td>5.1</td>		2025-03-21								8.09	33.00	87.60 6.1	3.0	5.1
min min <td>HKLR HY/2011/03</td> <td>2025-03-21</td> <td>Mid-Flood</td> <td>Fine</td> <td>IS10(N)</td> <td>09:35:59 9.7</td> <td>Bottom 3</td> <td></td> <td>18.59</td> <td>8.08</td> <td>33.19</td> <td>86.70 6.0</td> <td></td> <td>4.1</td>	HKLR HY/2011/03	2025-03-21	Mid-Flood	Fine	IS10(N)	09:35:59 9.7	Bottom 3		18.59	8.08	33.19	86.70 6.0		4.1
mi bit bit bit bit bit <td>HKLR HY/2011/03</td> <td>2025-03-21</td> <td>Mid-Flood</td> <td>Fine</td> <td>SR3(N)</td> <td>10:33:20 1.0</td> <td>Surface 1</td> <td>2</td> <td>18.78</td> <td>8.08</td> <td>32.57</td> <td>89.60 6.4</td> <td>2.6</td> <td>5.7</td>	HKLR HY/2011/03	2025-03-21	Mid-Flood	Fine	SR3(N)	10:33:20 1.0	Surface 1	2	18.78	8.08	32.57	89.60 6.4	2.6	5.7
	HKLR HY/2011/03	2025-03-21	Mid-Flood	Fine	SR3(N)	10:33:10 2.2	Bottom 3	2	18.76	8.08	32.89	88.90 6.3	3.0	4.6
mod mod mod mod mod <td>HKLR HY/2011/03</td> <td>2025-03-21</td> <td>Mid-Flood</td> <td>Fine</td> <td>SR4(N3)</td> <td>09:30:38 1.0</td> <td>Surface 1</td> <td>2</td> <td>18.81</td> <td>8.08</td> <td>32.88</td> <td>90.60 6.4</td> <td>2.5</td> <td>4.2</td>	HKLR HY/2011/03	2025-03-21	Mid-Flood	Fine	SR4(N3)	09:30:38 1.0	Surface 1	2	18.81	8.08	32.88	90.60 6.4	2.5	4.2
mode symple Symple Symple <td>HKLR HY/2011/03</td> <td>2025-03-21</td> <td>Mid-Flood</td> <td>Fine</td> <td>SR4(N3)</td> <td>09:30:08 2.9</td> <td>Bottom 3</td> <td>2</td> <td>18.71</td> <td>8.07</td> <td>33.29</td> <td>89.30 6.3</td> <td>2.6</td> <td>5.2</td>	HKLR HY/2011/03	2025-03-21	Mid-Flood	Fine	SR4(N3)	09:30:08 2.9	Bottom 3	2	18.71	8.07	33.29	89.30 6.3	2.6	5.2
mais matrix matrix </td <td>HKLR HY/2011/03</td> <td>2025-03-21</td> <td>Mid-Flood</td> <td>Fine</td> <td>SR5(N)</td> <td>09:46:26 1</td> <td>Surface 1</td> <td>2</td> <td>18.80</td> <td>8.11</td> <td>32.21</td> <td>95.50 6.7</td> <td>2.6</td> <td>4.2</td>	HKLR HY/2011/03	2025-03-21	Mid-Flood	Fine	SR5(N)	09:46:26 1	Surface 1	2	18.80	8.11	32.21	95.50 6.7	2.6	4.2
min min <td>HKLR HY/2011/03</td> <td>2025-03-21</td> <td>Mid-Flood</td> <td>Fine</td> <td>SR5(N)</td> <td>09:46:13 4.5</td> <td>Middle 2</td> <td>2</td> <td>18.66</td> <td>8.09</td> <td>32.89</td> <td>87.10 6.1</td> <td>2.9</td> <td>4.0</td>	HKLR HY/2011/03	2025-03-21	Mid-Flood	Fine	SR5(N)	09:46:13 4.5	Middle 2	2	18.66	8.09	32.89	87.10 6.1	2.9	4.0
mix mix <td></td> <td>2025-03-21</td> <td></td> <td>Fine</td> <td></td> <td>09:46:02 7.9</td> <td></td> <td></td> <td>18.62</td> <td>8.09</td> <td>33.15</td> <td>87.20 6.1</td> <td>3.2</td> <td></td>		2025-03-21		Fine		09:46:02 7.9			18.62	8.09	33.15	87.20 6.1	3.2	
	HKLR HY/2011/03	2025-03-21	Mid-Flood	Fine	SR10A(N)	08:38:53 1	Surface 1	1	18.69	8.09	32.46	94.70 6.6	2.1	5.1
mod mod Sides line Jia	HKLR HY/2011/03	2025-03-21	Mid-Flood	Fine	SR10A(N)	08:37:48 6.4	Middle 2	1	18.52	8.07	33.49	86.20 6.0	2.4	5.8
image State State <t< td=""><td>HKLR HY/2011/03</td><td>2025-03-21</td><td>Mid-Flood</td><td>Fine</td><td>SR10A(N)</td><td>08:38:26 11.7</td><td>Bottom 3</td><td>1</td><td>18.55</td><td>8.07</td><td>33.49</td><td>85.60 5.9</td><td>2.8</td><td>4.3</td></t<>	HKLR HY/2011/03	2025-03-21	Mid-Flood	Fine	SR10A(N)	08:38:26 11.7	Bottom 3	1	18.55	8.07	33.49	85.60 5.9	2.8	4.3
min Min <td>HKLR HY/2011/03</td> <td>2025-03-21</td> <td>Mid-Flood</td> <td>Fine</td> <td>SR10B(N2)</td> <td>08:28:51 1.0</td> <td>Surface 1</td> <td>1</td> <td>18.70</td> <td>8.09</td> <td>32.60</td> <td>98.00 6.8</td> <td>2.1</td> <td>4.6</td>	HKLR HY/2011/03	2025-03-21	Mid-Flood	Fine	SR10B(N2)	08:28:51 1.0	Surface 1	1	18.70	8.09	32.60	98.00 6.8	2.1	4.6
min min below min below 1 min min<	HKLR HY/2011/03	2025-03-21	Mid-Flood	Fine	SR10B(N2)	08:27:54 3.8	Middle 2	1	18.59	8.06	33.19	89.10 6.2	2.3	5.3
max mode mode <th< td=""><td>HKLR HY/2011/03</td><td>2025-03-21</td><td>Mid-Flood</td><td>Fine</td><td>SR10B(N2)</td><td>08:28:24 6.5</td><td>Bottom 3</td><td>1</td><td>18.56</td><td>8.06</td><td>33.41</td><td>87.30 6.0</td><td>2.7</td><td>4.4</td></th<>	HKLR HY/2011/03	2025-03-21	Mid-Flood	Fine	SR10B(N2)	08:28:24 6.5	Bottom 3	1	18.56	8.06	33.41	87.30 6.0	2.7	4.4
max max <td></td>														
mai mai <td></td>														
Imat Mint Mint <t< td=""><td>HKLR HY/2011/03</td><td></td><td></td><td></td><td></td><td></td><td></td><td></td><td></td><td></td><td></td><td>88.00 6.1</td><td></td><td></td></t<>	HKLR HY/2011/03											88.00 6.1		
NIM PURULY PURULY PURULY PURULY	HKLR HY/2011/03	2025-03-21	Mid-Flood	Fine	CS2(A)	10:40:45 5.8	Bottom 3		18.51	8.10	33.71	88.00 6.1	3.4	5.1
IME PROLE PROPE P	HKLR HY/2011/03	2025-03-21	Mid-Flood	Fine	CS(Mf)5	08:37:54 1.0	Surface 1	2	18.74	8.07	32.31	89.20 6.3	2.3	4.0
Nat. Nat. <th< td=""><td>HKLR HY/2011/03</td><td>2025-03-21</td><td>Mid-Flood</td><td>Fine</td><td>CS(Mf)5</td><td>08:37:39 6.2</td><td>Middle 2</td><td>2</td><td>18.52</td><td>8.05</td><td>33.29</td><td>87.60 6.2</td><td>2.6</td><td>3.9</td></th<>	HKLR HY/2011/03	2025-03-21	Mid-Flood	Fine	CS(Mf)5	08:37:39 6.2	Middle 2	2	18.52	8.05	33.29	87.60 6.2	2.6	3.9
NML NP011/01 20250344 Models Pree 65 20290 4.0 2.0 1.0.1 1.0.1 1.0.1 NULL NV01101 20250344 Models Pree 0.0 20290 4.0 Models 1.0 1.0.1 </td <td>HKLR HY/2011/03</td> <td>2025-03-21</td> <td>Mid-Flood</td> <td>Fine</td> <td>CS(Mf)5</td> <td>08:38:10 11.4</td> <td>Bottom 3</td> <td>2</td> <td>18.51</td> <td>8.05</td> <td>33.59</td> <td>86.00 6.1</td> <td>2.9</td> <td>4.1</td>	HKLR HY/2011/03	2025-03-21	Mid-Flood	Fine	CS(Mf)5	08:38:10 11.4	Bottom 3	2	18.51	8.05	33.59	86.00 6.1	2.9	4.1
NRXNY2D1UDN	HKLR HY/2011/03	2025-03-24	Mid-Ebb	Fine	IS5	20:29:19 1.0	Surface 1	2	18.74	8.09	32.69	88.70 6.5	3.1	1.8
HELE PURCE	HKLR HY/2011/03	2025-03-24	Mid-Ebb	Fine	IS5	20:28:31 4.3	Middle 2		18.56	8.05	33.17	87.60 6.4	3.2	2.1
NEM NY201103 205-03-34 Media Free Selfe 1 1 1								1 2						
IND. NUML NUML <th< td=""><td>HKLR HY/2011/03</td><td>2025-03-24</td><td>Mid-Ebb</td><td></td><td></td><td>20:42:48 1.0</td><td>Surface 1</td><td></td><td></td><td></td><td></td><td></td><td></td><td></td></th<>	HKLR HY/2011/03	2025-03-24	Mid-Ebb			20:42:48 1.0	Surface 1							
NEX NY2D1Y0 2050-34 MeD5 Free 97 25323 1.0 Surke 1 1.878 8.10 1.271 9.20 6.3 0.24 1.3 MEA MY2D1Y0 20250-34 MeD6 Free 5.9 2.3 2.4 Batter 1.4 1.3 1.3 1.4 1.3 1.3 1.4 1.3 1.3 1.4 1.3 1.3 1.4 1.3 </td <td>HKLR HY/2011/03</td> <td>2025-03-24</td> <td>Mid-Ebb</td> <td>Fine</td> <td>IS(Mf)6</td> <td>20:42:38 2.2</td> <td>Bottom 3</td> <td></td> <td>18.71</td> <td>8.09</td> <td>32.80</td> <td>90.00 6.6</td> <td>3.1</td> <td>2.1</td>	HKLR HY/2011/03	2025-03-24	Mid-Ebb	Fine	IS(Mf)6	20:42:38 2.2	Bottom 3		18.71	8.09	32.80	90.00 6.6	3.1	2.1
HKR HY/7211/03 2052 50-24 Metbb Fine 57 2052 2.4 Botto 3.2 1 1.50 3.27 8.00 6.5 2.9 3.2 HKR HY/7211/03 2052 50-34 Metbb Fine 6.01 2.17 8.00 6.25 2.93 3.0 3.2 8.00 6.25 2.93 3.0 <td>HKLR HY/2011/03</td> <td>2025-03-24</td> <td>Mid-Ebb</td> <td>Fine</td> <td>IS7</td> <td>20:52:53 1.0</td> <td>Surface 1</td> <td>1</td> <td>18.78</td> <td>8.10</td> <td>32.71</td> <td>92.40 6.8</td> <td>2.7</td> <td>4.1</td>	HKLR HY/2011/03	2025-03-24	Mid-Ebb	Fine	IS7	20:52:53 1.0	Surface 1	1	18.78	8.10	32.71	92.40 6.8	2.7	4.1
HKR HY/7011/0 2025-03-24 Mebb Fine BSN 12.32 1.0 Surface 1.1 1.0 <th1.0< th=""> <th1.0< th=""> 1.0</th1.0<></th1.0<>	HKLR HY/2011/03	2025-03-24	Mid-Ebb	Fine	IS7	20:52:27 2.4	Bottom 3	1	18.73	8.10	32.79	89.00 6.5	2.9	3.8
HKR HY/2011/03 2025 03-24 M6 (bb) Free SIRN 21.292 3.0 etcom 3 1 18.76 8.88 12.288 87.0 6.5 3.0 4.7 HKR HY72011/03 2025-03-24 M6 (bb) Free 6.0MP 21.02 1.0 Strike 1 1 1.8.74 8.00 3.288 87.0 6.6 2.7 2.0 HKR HY72011/03 2025-03-24 M6 (bb) Free 5.0MP 2.10 Strike 1 2 1.8.7.4 8.00 3.2.5 8.0 6.5 2.3 6.5 2.3 6.5 2.3 6.5 2.3 6.5 2.3 1.5 HKR HY72011/03 2025-03-24 M6 (bb) Free 5100 21.3 5.4 M6 deb 2 1 1.8.7.8 8.05 3.3.6 6.0 3.3 2.3 1.6 1.8.3 8.05 3.3.6 8.0 3.3 1.3 1.6 1.6 1.0 1	HKLR HY/2011/03	2025-03-24	Mid-Ebb	Fine	IS8(N)	21:29:19 1.0	Surface 1	1	18.78	8.09	32.73	88.80 6.5	2.9	2.3
NEAR PM72011/03 D202-03-24 MeTeb Fine SMMP 10.272 10.5 Surface 1 1 18.74 8.00 3.28.1 88.00 6.6 2.7 2.0 HIRA HY72011/03 2025-03.4 Meteb Fine SMMP 210.27 2.6 Bottom 3 1 18.71 6.00 3.12.1 8.80 6.5 2.6 2.6 HIRA HY72011/03 2025-03.4 Meteb Fine S10(N 21.31 2.6 Bottom 3 1 18.73 6.00 31.0 2.6 2.0 1.5 1.6 1.0 1.0 1.0 1.0 2.0 1.0 2.0 1.0 2.0 1.0 2.0 2.0 1.0 2.0 2.0 1.0 2.0 2.0 1.0 2.0 2.0 1.0 2.0 2.0 1.0 2.0 2.0 1.0 2.0 2.0 1.0 2.0 2.0 2.0 2.0 2.0 2.0	HKLR HY/2011/03	2025-03-24	Mid-Ebb	Fine	IS8(N)	21:29:28 3.0	Bottom 3	1	18.76	8.08	32.84	88.70 6.5	3.0	2.7
HKR HV/2011/03 2025-03-24 Me4bb Fine B/MP 210218 2.6 Bottom 3 1 18.73 8.09 18.27 8.83 6.5 2.9 2.5 HKR HV/2011/03 2025-03-24 Me4bb Fine 510(N) 213310 5.4 Botto 3 2 18.71 8.10 6.3 2.6 1.5 HKR HV/2011/03 2025-03-24 Me4bb Fine 510(N) 213315 5.4 Medde 2 1.879 8.60 23.29 8.40 5.9 2.0 1.5 MKR HV/2011/03 2025-03-24 Me4bb Fine 510(N) 213317 5.4 Medde 2 1.879 8.00 313.6 8.50 5.9 2.0 1.5 MKR HV/2011/03 2025-03-24 Me4bb Fine 581(N) 201454 1.0 Surface 1 1.877 8.09 32.57 89.30 6.6 2.17 1.6 MK	HKLR HY/2011/03	2025-03-24	Mid-Ebb	Fine	IS(Mf)9	21:02:47 1.0	Surface 1	1	18.74	8.09	32.85	89.20 6.6	2.7	2.0
HKRHV7011/920250-32MdebbFrierF100/921021821.0Bord01118.718.1018.728.806.501.201.50HKRHV7011/920250-32MdebbFrier5100/121.3111.0Surke111.01.008.001.120.001.520.001.520.000.120.12 </td <td>HKLR HY/2011/03</td> <td>2025-03-24</td> <td>Mid-Ebb</td> <td>Fine</td> <td>IS(Mf)9</td> <td>21:02:37 2.6</td> <td>Bottom 3</td> <td>1</td> <td>18.73</td> <td>8.09</td> <td>32.87</td> <td>88.70 6.5</td> <td>2.9</td> <td>2.6</td>	HKLR HY/2011/03	2025-03-24	Mid-Ebb	Fine	IS(Mf)9	21:02:37 2.6	Bottom 3	1	18.73	8.09	32.87	88.70 6.5	2.9	2.6
HKR HV/20103 2025-03-24 Mid-Bb Fine F300N 21.335 5.5.4 Midde 2 11.879 8.07 32.88 85.00 2.5 <	HKLR HY/2011/03	2025-03-24	Mid-Ebb		IS(Mf)9 IS10(N)	21:02:18 2.6 21:33:30 1.0	Bottom 3 Surface 1	1	18.71 19.05			88.30 6.5		1.5
HKLR HY/201/03 2025 03-24 Mid-bb Fine IS1(N) 21.33:17 S-4 Middle 2 18.78 8.06 33.16 65.00 5.9 3.0 2.3 HKLR HY/201/03 2025-03-24 Mid-bb Fine IS1(N) 21.33:45 9.7 Boton 3 1 18.76 8.06 33.16 85.00 5.9 3.1 2.2 HKLR HY/201/03 2025-03-24 Mid-bb Fine 583(N) 20.1435 1.0 Surface 1 1.8 8.09 32.57 8.90 6.6 3.1.1 2.2 HKLR HY/201/03 2025-03-24 Mid-bb Fine 584(N) 20.1443 2.3 Boton 3 1 1.8 8.09 32.55 8.930 6.6 2.7 1.5 HKLR HY/201/03 2025-03-24 Mid-bb Fine 584(N) 21.18 2.9 Boton 3 1 1.59 8.03 3.16 6.6 2.7	HKLR HY/2011/03	2025-03-24	Mid-Ebb	Fine	IS10(N)	21:34:11 1.0	Surface 1	2	19.09	8.09	31.48	91.10 6.3	2.6	1.1
HKR. HY/2011/03 2025-03-24 Mid-Ebb Fine IS10(N) 21:33:45 9.7 Bottom 3 2 18.82 8.06 33:04 85:10 5.9 3.1 2.2 HKR. HY/2011/03 2025-03:24 Mid-Ebb Fine SR3(N) 20:14:35 1.0 Surface 1 1.87.6 8.09 32:257 89:90 6.6 3.1 2.9 HKR. HY/2011/03 2025-03:24 Mid-Ebb Fine SR3(N) 20:14:42 2.3 Bottom 3 2 18.75 8.09 32:58 89:30 6.6 2.7 2.5 HKR HY/2011/03 2025-03:24 Mid-Ebb Fine SR4(N3) 21:18:52 1.0 Surface 1 1.87.7 8.09 32:23 89:30 6.6 2.7 1.8 HKR HY/2011/03 2025-03:24 Mid-Ebb Fine SR4(N3) 21:18:10 Surface 1 1.0 1.0 1.0 1.0 1.0 1.0 <td>HKLR HY/2011/03</td> <td>2025-03-24</td> <td>Mid-Ebb</td> <td>Fine</td> <td>IS10(N)</td> <td>21:33:17 5.4</td> <td>Middle 2</td> <td>2</td> <td>18.78</td> <td>8.06</td> <td>32.90</td> <td>84.80 5.9</td> <td>2.9</td> <td>1.6</td>	HKLR HY/2011/03	2025-03-24	Mid-Ebb	Fine	IS10(N)	21:33:17 5.4	Middle 2	2	18.78	8.06	32.90	84.80 5.9	2.9	1.6
HKLR HY/2011/03 2025-03-24 Mid-Ebb Fine \$R4(N) 20.1435 1.0 Surface 1 2 18.57 8.09 32.57 89.0 6.6 3.1 2.9 HKLR HY/2011/03 2025-03-34 Mid-Ebb Fine \$R4(N) 20.1443 2.3 Bottom 3 1 18.57 8.09 32.58 89.30 6.6 3.1 1.5 HKLR HY/2011/03 2025-03-34 Mid-Ebb Fine \$R4(N3) 21.1852 1.0 Surface 1 1 1.874 8.09 32.66 9.40 6.6 2.7 2.5 HKLR HY/2011/03 2025-03-34 Mid-Ebb Fine \$R4(N3) 21.18-12 1.0 Surface 1 1 1.980 8.00 3.22 8.70 6.63 2.6 2.40 1.4 1.4 1.990 8.10 1.151 Mid 1.5 1.63 2.6 2.4 1.4 1.4 1.4 1.4 1.4 1.4 1.4 1.4 1.4 1.4 1.4 1.4 1.4 1.4	HKLR HY/2011/03	2025-03-24	Mid-Ebb	Fine	IS10(N)	21:33:45 9.7	Bottom 3	2	18.82	8.06	33.04	85.10 5.9	3.1	2.2
HKR HY/2011/03 2025:03:24 MideEbb Fine SR(N) 20:14:43 2.3 Botom 3 2 18:75 8.09 32:58 89:30 6.6 3.1 15 HKR HY/2011/03 2025:03:24 MideEbb Fine SR(N3) 21:18:52 1.0 Surface 1 1 18:74 8.09 32:58 9.00 6.6 2.7 1.5 HKR HY/2011/03 2025:03:24 MideEbb Fine SR(N3) 21:19:01 2.9 Botom 3 1 17:98 8.08 32:81 8.70 6.5 2.9 2.0 1.1 11 19:06 31:50 9:10 6.3 2.6 1.2 1.2 18:07 8.00 31:50 9:10 6.3 2.6 1.5 1.2 1.0 Surface 1 1 18:82 8.07 3:53 9:10 6.3 2.6 1.5 1.6 1.5 1.5 1.5 1.5 1.5 1.5 1.5 <td>HKLR HY/2011/03</td> <td>2025-03-24</td> <td>Mid-Ebb</td> <td>Fine</td> <td>SR3(N)</td> <td>20:14:35 1.0</td> <td>Surface 1</td> <td>2</td> <td>18.75</td> <td>8.09</td> <td>32.57</td> <td>89.90 6.6</td> <td>3.1</td> <td>2.9</td>	HKLR HY/2011/03	2025-03-24	Mid-Ebb	Fine	SR3(N)	20:14:35 1.0	Surface 1	2	18.75	8.09	32.57	89.90 6.6	3.1	2.9
HYZ HYZ Product Starbar 1.11 2 18.77 8.09 32.33 89.30 6.6 2.7 1.8 HKR HYZ011/03 2025.03.24 Mid-Ebb Fine SM4(N3) 21.1842 2.9 Bottom 3 2 18.73 8.08 32.281 88.70 6.5 2.9 2.1 HKR HYZ011/03 2025.03.24 Mid-Ebb Fine SK(N) 21.23.11 1.0 Surface 1 1.9.06 8.10 31.53 91.00 6.3 2.6 2.4 HKR HYZ011/03 2025.03.24 Mid-Ebb Fine SK(N) 21.23.11 1.0 Surface 1 1.9.06 8.10 31.53 91.0 6.3 2.6 1.5 HKR HYZ011/03 2025.03.24 Mid-Ebb Fine SK(N) 21.23.39 4.6 Middeb 2 1.8.81 8.06 33.07 85.0 5.9 3.2 1.5 HKR HYZ011/03 2025.03.2	HKLR HY/2011/03	2025-03-24	Mid-Ebb	Fine	SR3(N)	20:14:43 2.3	Bottom 3	2	18.75	8.09	32.58	89.30 6.6	3.1	1.5
HKR HY/2011/03 2025-03-24 Mid-Ebb Fine SR4(N) 21:19:01 2.9 Bottom 3 2 18:73 8.08 32.81 88.70 6.5 2.9 2.0 HKR HY/2011/03 2025-03-24 Mid-Ebb Fine SR5(N) 21:23:51 1.0 Surface 1 1 19:06 8.10 31:50 91:00 6.3 2.6 1.5 HKR HY/2011/03 2025-03-24 Mid-Ebb Fine SR5(N) 21:22:59 4.6 Midele 2 1 18:82 8.07 32:02 8:0 5.9 3.0 1.9 HKR HY/2011/03 2025-03:24 Mid-Ebb Fine SR5(N) 12:32:0 8.1 Bottom 3 1 18:8 8.06 33:10 8:00 5.9 3.2 1.5 HKR HY/2011/03 2025:03:24 Mid-Ebb Fine SR10A(N) 22:21:5 1.0 Surface 1 1 18:4 8.11 32:0	HKLR HY/2011/03	2025-03-24	Mid-Ebb	Fine	SR4(N3)	21:18:52 1.0	Surface 1	2	18.77	8.09	32.53	89.30 6.6	2.7	1.8
HKIR HY/2011/03 2025-03-24 Mid-Ebb Fine SHS(N) 212:25 4.6 Midele 2 10.3 8.10 31.53 91.00 6.3 2.6 15 HKIR HY/2011/03 2025-03-24 Mid-Ebb Fine SHS(N) 212:25 4.6 Midele 2 1 18.82 8.07 32.72 85.00 5.9 2.2 2 1 18.82 8.06 32.74 85.00 5.9 2.2 2 2 18.82 8.06 33.07 85.00 5.9 3.2 2 2 18.78 8.06 33.07 85.00 5.9 3.2 1.5 HKIR HY/2011/03 2025-03-24 Mid-Ebb Fine SR10A(N) 2221214 1.0 Surface 1 1 18.94 8.11 32.40 91.00 6.3 2.4 1.8 HKIR HY/2011/03 2025-03.24 Mid-Ebb Fine SR10A(N) 2221:55 6.8 Midele 2	HKLR HY/2011/03	2025-03-24	Mid-Ebb	Fine	SR4(N3)	21:19:01 2.9	Bottom 3	2	18.73	8.08	32.81	88.70 6.5	2.9	2.0
HKIR HY/2011/03 2025-03-24 Mid-Ebb Fine SRS(N) 212239 4.6 Middle 2 1 18.82 8.07 32.72 85.00 5.9 3.0 1.9 HKIR HY/2011/03 2025-03-24 Mid-Ebb Fine SRS(N) 212339 4.6 Midelb 2 18.82 8.06 32.74 85.00 5.9 2.3 2.8 HKIR HY/2011/03 2025-03-24 Mid-Ebb Fine SRS(N) 212247 8.1 Bottom 3 1 18.81 8.06 33.01 8.50 5.9 2.3 1.5 HKIR HY/2011/03 2025-03-24 Mid-Ebb Fine SR10A/N 22.2125 1.0 Surface 1 1 18.96 8.11 32.44 92.00 6.3 2.4 1.8 HKIR HY/2011/03 2025-03-24 Mid-Ebb Fine SR10A/N 22.2155 6.8 Middle 2 1 18.70 8.10 33.05 <t< td=""><td>HKLR HY/2011/03</td><td>2025-03-24</td><td>Mid-Ebb</td><td>Fine</td><td>SR5(N)</td><td>21:23:12 1.0</td><td>Surface 1</td><td>2</td><td>19.03</td><td>8.10</td><td>31.53</td><td>91.10 6.3</td><td></td><td>1.5</td></t<>	HKLR HY/2011/03	2025-03-24	Mid-Ebb	Fine	SR5(N)	21:23:12 1.0	Surface 1	2	19.03	8.10	31.53	91.10 6.3		1.5
HKIR HY/2011/03 2025-03-24 Mid-Ebb Fine SR5(N) 21:23:76 8.1 Bottom 3 1 18.81 8.06 33.07 8.50 5.9 3.3 2.8 HKIR HY/2011/03 2025-03-24 Mid-Ebb Fine SR5(N) 21:22:47 8.1 Bottom 3 2 18.78 8.06 33.13 85:00 5.9 3.2 1.5 HKIR HY/2011/03 2025-03-24 Mid-Ebb Fine SR10A(N) 22:21:5 1.0 Surface 1 1 18.96 8.11 32:44 92:00 6.3 2.4 1.8 HKIR HY/2011/03 2025-03-24 Mid-Ebb Fine SR10A(N) 22:21:55 6.8 Middle 2 1 18.70 8.10 33:50 5:9 2.6 2.0 HKIR HY/2011/03 2025-03-24 Mid-Ebb Fine SR10A(N) 2:21:05 1.2.5 Bottom 3 1 18.73 8.109 33:60	HKLR HY/2011/03	2025-03-24	Mid-Ebb	Fine	SR5(N)	21:22:59 4.6			18.82	8.07	32.72	85.00 5.9	3.0	1.9
HKIR HY/2011/03 2025-03-24 Mid-Ebb Fine SR10A(N) 222:12 10. Surface 1 1 18.94 8.11 32.44 92.00 6.3 2.4 18.94 HKIR HY/2011/03 2025-03-24 Mid-Ebb Fine SR10A(N) 222:125 10. Surface 1 2 18.96 8.12 32.40 91.80 6.3 2.4 18.9 HKIR HY/2011/03 2025-03-24 Mid-Ebb Fine SR10A(N) 222:125 6.8 Middle 2 1 18.70 8.10 33.65 86.10 5.9 2.6 2.1 HKIR HY/2011/03 2025-03-24 Mid-Ebb Fine SR10A(N) 22:21:35 12.5 Bottom 3 1 18.71 8.11 33.67 85.00 5.9 2.8 3.0 HKIR HY/2011/03 2025-03-24 Mid-Ebb Fine SR10B(N) 2.23:456 1.0 Surface 1 1 18.96 8.11<	HKLR HY/2011/03	2025-03-24	Mid-Ebb	Fine	SR5(N)	21:23:26 8.1	Bottom 3	1	18.81	8.06	33.07	85.60 5.9	3.3	2.8
HKR HY/2011/03 2025-03-24 Mid-Ebb Fine SR10A(N) 222155 6.8 Middle 2 1 18.72 8.09 33.53 85.00 5.9 2.6 2.0 HKR HY/2011/03 2025-03-24 Mid-Ebb Fine SR10A(N) 222150 6.8 Middle 2 2 18.70 8.10 33.65 86.10 5.9 2.6 2.1 HKR HY/2011/03 2025-03-24 Mid-Ebb Fine SR10A(N) 22.21:18 8.00 3.1 18.71 8.11 33.67 86.10 5.9 2.7 2.2 HKR HY/2011/03 2025-03-24 Mid-Ebb Fine SR108(N) 22.21:43 1.0 Surface 1 18.73 8.09 33.60 85.00 5.9 2.8 3.0 HKR HY/2011/03 2025-03-24 Mid-Ebb Fine SR108(N) 22.324:36 1.0 Surface 1 1.8.78 8.09 33.10 85.0 5.9 2.5	HKLR HY/2011/03	2025-03-24	Mid-Ebb	Fine	SR10A(N)	22:22:14 1.0	Surface 1	1	18.94	8.11	32.44	92.00 6.3	2.4	1.8
HKIR HY/2011/03 2025-03-24 Mid-Ebb Fine SR108(N) 22:2134 12.5 Bottom 3 1 18:71 8.11 33.67 8.60 5.9 2.7 2.2 HKIR HY/2011/03 2025-03-24 Mid-Ebb Fine SR108(N) 22:2143 12.5 Bottom 3 2 18:73 8.09 33.60 85.0 5.9 2.8 3.6 HKLR HY/2011/03 2025-03-24 Mid-Ebb Fine SR108(N2) 22:34:24 1.0 Surface 1 1 18:96 8.11 32:49 91:10 6.3 2.3 2.4 HKLR HY/2011/03 2025-03-24 Mid-Ebb Fine SR108(N2) 22:34:24 3.8 Midele 2 18:78 8.09 33.16 85:0 5.9 2.5 3.1 HKLR HY/2011/03 2025-03-24 Mid-Ebb Fine SR108(N2) 22:34:13 6.5 Bottom 3 1 18:78 8.09 33.1	HKLR HY/2011/03	2025-03-24	Mid-Ebb	Fine	SR10A(N)	22:21:55 6.8	Middle 2	1	18.72	8.09	33.53	85.50 5.9	2.6	2.0
HKIR HY/2011/03 2025-03-24 Mid-Ebb Fine SR108(N2) 22:34:13 1.0 Surface 1 1 18:96 8.11 32:39 9:10 6.3 2.3 3.6 HKIR HY/2011/03 2025-03-24 Mid-Ebb Fine SR108(N2) 22:35:16 1.0 Surface 1 2 18:95 8.11 32:44 9:10 6.3 2.3 3.6 HKIR HY/2011/03 2025-03:24 Mid-Ebb Fine SR108(N2) 22:35:16 1.0 Surface 1 2 18:78 8.09 33:10 85:00 5.9 2.5 3.1 HKIR HY/2011/03 2025-03:24 Mid-Ebb Fine SR108(N2) 22:34:13 6.5 Bottom 3 1 18:73 8.08 33:50 85:20 5.9 2.7 7.7 HKIR HY/2011/03 2025-03:24 Mid-Ebb Fine SR108(N2) 22:34:13 6.5 Bottom 3 2 18:77 8.	HKLR HY/2011/03	2025-03-24	Mid-Ebb	Fine	SR10A(N)	22:20:53 12.5	Bottom 3	1	18.71	8.11	33.67	86.10 5.9	2.7	2.2
HKIR HY/2011/03 2025-03-24 Mid-Ebb Fine SR100[N2] 22:34:04 3.8 Middle 2 1 18.78 8.09 33.21 85.50 5.9 2.5 3.1 HKIR HY/2011/03 2025-03-24 Mid-Ebb Fine SR100[N2] 22:34:03 3.8 Middle 2 1 18.78 8.09 33.16 85.00 5.9 2.5 3.1 HKIR HY/2011/03 2025-03-24 Mid-Ebb Fine SR100[N2] 22:34:13 6.5 Bottom 3 1 18.73 8.08 33.50 85.20 5.9 2.7 1.7 HKIR HY/2011/03 2025-03-24 Mid-Ebb Fine SR100[N2] 22:34:48 6.5 Bottom 3 2 18.77 8.08 33.40 85.00 5.9 2.7 1.7 HKIR HY/2011/03 2025-03-24 Mid-Ebb Fine CS2(A) 202:057 1.0 Surface 1 1 18.96 8.11 </td <td>HKLR HY/2011/03</td> <td>2025-03-24</td> <td>Mid-Ebb</td> <td>Fine</td> <td>SR10B(N2)</td> <td>22:34:36 1.0</td> <td>Surface 1</td> <td>1</td> <td>18.96</td> <td>8.11</td> <td>32.39</td> <td>91.10 6.3</td> <td>2.3</td> <td>3.6</td>	HKLR HY/2011/03	2025-03-24	Mid-Ebb	Fine	SR10B(N2)	22:34:36 1.0	Surface 1	1	18.96	8.11	32.39	91.10 6.3	2.3	3.6
HKIR HY/2011/03 2025-03-24 Mid-Ebb Fine SR108(N2) 22-3413 6.5 Bottom 3 1 18.73 8.08 33.50 85.20 5.9 2.7 1.7 HKLR HY/2011/03 2025-03-24 Mid-Ebb Fine SR108(N2) 22-34.48 6.5 Bottom 3 2 18.77 8.08 33.43 85.30 5.9 2.7 1.7 HKLR HY/2011/03 2025-03-24 Mid-Ebb Fine CS2(A) 20:057 1.0 Surface 1 18.96 8.11 31.50 94.00 6.5 2.7 1.9 HKLR HY/2011/03 2025-03-24 Mid-Ebb Fine CS2(A) 20:130 1.0 Surface 1 1 18.96 8.11 31.50 93.00 6.5 2.7 1.9 HKLR HY/2011/03 2025-03-24 Mid-Ebb Fine CS2(A) 20:14 3.3 Midele 1 18.76 8.08 32.69 87.50	HKLR HY/2011/03	2025-03-24	Mid-Ebb	Fine	SR10B(N2)	22:34:24 3.8	Middle 2	1	18.78	8.09	33.21	85.50 5.9	2.5	3.1
HKIR HY/2011/03 2025-03-24 Mid-Ebb Fine SX108(N2) 22:34:48 6.5 Bottom 3 2 18.77 8.08 33.43 85.30 5.9 2.8 2.0 HKIR HY/2011/03 2025-03-24 Mid-Ebb Fine CS2(A) 20:20:57 1.0 Surface 1 1 18.96 8.11 31.50 93.00 6.5 2.7 2.3 HKIR HY/2011/03 2025-03-24 Mid-Ebb Fine CS2(A) 20:20:47 1.0 Surface 1 2 18.97 8.10 31.50 93.00 6.5 2.7 2.3 HKIR HY/2011/03 2025-03:24 Mid-Ebb Fine CS2(A) 20:20:44 3.3 Midele 2 1 18.76 8.08 32.76 6.1 3.1 2.1 HKIR HY/2011/03 2025-03:24 Mid-Ebb Fine CS2(A) 20:21:19 3.3 Midde 2 18.79 8.08 32.78 6.70	HKLR HY/2011/03 HKLR HY/2011/03		Mid-Ebb		SR10B(N2) SR10B(N2)	22:34:13 6.5	Bottom 3	1				85.20 5.9		
HKIR HY/2011/03 2025-03-24 Mid-Ebb Fine G22(A) 2021:0 1.0 Surface 1 2 18.97 8.10 31.50 93.60 6.5 2.7 2.3 HKIR HY/2011/03 2025-03-24 Mid-Ebb Fine G2(A) 20.02.04 3.3 Middle 2 1 18.67 8.08 32.69 87.50 6.1 3.1 2.1 HKIR HY/2011/03 2025-03-24 Mid-Ebb Fine G2(A) 20.21:19 3.3 Middle 2 2 18.79 8.08 32.78 87.70 6.1 3.0	HKLR HY/2011/03	2025-03-24	Mid-Ebb	Fine	SR10B(N2)	22:34:48 6.5	Bottom 3		18.77	8.08	33.43	85.30 5.9		
HKIR HY/2011/03 2025-03-24 Mid-Ebb Fine C52(Å) 2021-19 3.3 Middle 2 2 18.79 8.08 32.78 87.70 6.1 3.0 3.0 HKIR HY/2011/03 2025-03-24 Mid-Ebb Fine C52(Å) 202-03-4 5.6 Bottom 3 1 18.73 8.09 33.17 86.80 3.2 1.5 HKIR HY/2011/03 2025-03-24 Mid-Ebb Fine C52(Å) 20:2:10 5.6 Bottom 3 1 18.73 8.09 33.17 86.20 6.0 3.2 1.1 HKIR HY/2011/03 2025-03-24 Mid-Ebb Fine C52(Å) 20:1:10 5.6 Bottom 3 2 18.75 8.08 33.17 87.20 6.0 3.3 1.1	HKLR HY/2011/03	2025-03-24	Mid-Ebb	Fine	CS2(A)	20:21:30 1.0	Surface 1	2	18.97	8.10	31.50	93.60 6.5	2.7	2.3
HKLR HY/2011/03 2025-03-24 Mid-Ebb Fine CS2(A) 20:21:10 5.6 Bottom 3 2 18.75 8.08 33.17 87.20 6.0 3.3 1.1	HKLR HY/2011/03	2025-03-24	Mid-Ebb	Fine	CS2(A)	20:21:19 3.3	Middle 2	2	18.79	8.08	32.78	87.70 6.1	3.0	3.0
TINE T1/2011/05 2025/05/24 MID-EDD FINE CS(WIDS 22:10:21 1.0 SUTIACE 1 1 1 18.73 8.09 33.10 87.50 6.4 2.5 3.3	HKLR HY/2011/03	2025-03-24	Mid-Ebb	Fine	CS2(A)	20:21:10 5.6	Bottom 3	2	18.75	8.08	33.17	87.20 6.0	3.3	1.1
HKIR HY/2011/03 2025-03-24 Mid-Ebb Fine CS(Mf)5 22:09-36 1.0 Surface 1 2 18.73 8.09 33.10 87.10 6.4 2.5 3.6														

Project Works	Date (yyyy-mm-dd)	Tide	Weather Condition	Station	Time	Depth, m		el_Code	Replicate	Temperature, °C	pH	Salinity, ppt		DO, mg/L	Turbidity, NTU	SS, mg/L
HKLR HY/2011/03 HKLR HY/2011/03	2025-03-24 2025-03-24	Mid-Ebb Mid-Ebb	Fine	CS(Mf)5 CS(Mf)5	22:09:21 22:10:02	6.4 6.4	Middle Middle	2	1 2	18.41 18.43	8.04 8.03	34.28 34.28	85.10 84.80	6.3 6.2	2.8 2.7	2.6
HKLR HY/2011/03 HKLR HY/2011/03	2025-03-24 2025-03-24	Mid-Ebb Mid-Ebb	Fine	CS(Mf)5 CS(Mf)5	22:09:52 22:09:10	11.8 11.8	Bottom Bottom	3	1 2	18.43 18.41	8.04 8.04	34.00 34.49	83.60 82.90	6.1 6.1	2.9 2.9	3.0 2.0
HKLR HY/2011/03 HKLR HY/2011/03	2025-03-24 2025-03-24	Mid-Flood Mid-Flood	Fine	IS5 IS5	09:38:07 09:37:23	1.0	Surface Surface	1	1	18.66 18.67	8.09 8.09	32.57 32.54	86.60 87.80	6.0 6.1	3.0 2.9	3.3 2.4
HKLR HY/2011/03	2025-03-24	Mid-Flood	Fine	IS5	09:37:10	4.3	Middle	2	1	18.47	8.04	33.49	83.70	5.8	3.3	2.5
HKLR HY/2011/03 HKLR HY/2011/03	2025-03-24 2025-03-24	Mid-Flood Mid-Flood	Fine	IS5 IS5	09:37:53 09:37:37	4.3 7.5	Middle Bottom	2 3	2	18.48 18.47	8.04 8.04	33.48 33.42	83.70 82.10	5.8 5.7	3.3 3.3	3.5 2.5
HKLR HY/2011/03 HKLR HY/2011/03	2025-03-24 2025-03-24	Mid-Flood Mid-Flood	Fine	IS5 IS(Mf)6	09:36:59 09:27:40	7.5	Bottom Surface	3	2	18.47 18.68	8.04 8.09	33.46 32.48	82.30 89.50	5.7 6.2	3.3 2.9	3.4 2.2
HKLR HY/2011/03 HKLR HY/2011/03	2025-03-24 2025-03-24	Mid-Flood Mid-Flood	Fine	IS(Mf)6 IS(Mf)6	09:27:58	1.0 2.3	Surface Bottom	1	2	18.67 18.63	8.09 8.08	32.59 32.80	89.90 88.70	6.2 6.1	2.9	3.4
HKLR HY/2011/03	2025-03-24	Mid-Flood	Fine	IS(Mf)6	09:27:27	2.3	Bottom	3	2	18.62	8.07	32.82	88.60	6.1	3.1	1.7
HKLR HY/2011/03 HKLR HY/2011/03	2025-03-24 2025-03-24	Mid-Flood Mid-Flood	Fine	IS7 IS7	09:18:54 09:18:36	1.0 1.0	Surface Surface	1	1 2	18.69 18.67	8.08 8.09	32.66 32.65	88.60 88.00	6.1 6.1	2.9 3.0	2.4 1.6
HKLR HY/2011/03 HKLR HY/2011/03	2025-03-24 2025-03-24	Mid-Flood Mid-Flood	Fine	IS7 IS7	09:18:43 09:18:26	2.3	Bottom	3	1 2	18.65 18.62	8.07 8.07	32.63 32.85	87.80 87.20	6.1	3.1 3.1	2.4
HKLR HY/2011/03 HKLR HY/2011/03	2025-03-24 2025-03-24	Mid-Flood Mid-Flood	Fine	IS8(N) IS8(N)	08:45:15 08:44:29	1.0	Surface Surface	1	1 2	18.68 18.68	8.08 8.08	32.71 32.72	88.70 88.50	6.1 6.1	2.8 2.9	2.4 2.0
HKLR HY/2011/03	2025-03-24	Mid-Flood	Fine	IS8(N)	08:44:37	3.1	Bottom	3	1	18.61	8.06	33.02	87.60	6.1	3.0	1.7
HKLR HY/2011/03 HKLR HY/2011/03	2025-03-24 2025-03-24	Mid-Flood Mid-Flood	Fine	IS8(N) IS(Mf)9	08:44:18 09:10:11	3.1 1.0	Bottom Surface	3	2	18.59 18.69	8.06 8.09	33.21 32.51	87.60 89.10	6.1 6.2	3.2 2.7	1.4 1.2
HKLR HY/2011/03 HKLR HY/2011/03	2025-03-24 2025-03-24	Mid-Flood Mid-Flood	Fine	IS(Mf)9 IS(Mf)9	09:09:54 09:10:02	1.0 2.6	Surface Bottom	1 3	2	18.68 18.62	8.09 8.07	32.69 32.90	88.00 87.90	6.1 6.1	2.8	1.8
HKLR HY/2011/03 HKLR HY/2011/03	2025-03-24 2025-03-24	Mid-Flood Mid-Flood	Fine	IS(Mf)9 IS10(N)	09:09:44 09:03:33	2.6 1.0	Bottom Surface	3	2	18.60 18.91	8.06 8.10	32.75 32.10	87.20 90.60	6.0 6.3	2.9 2.5	1.8 1.6
HKLR HY/2011/03	2025-03-24	Mid-Flood	Fine	IS10(N)	09:02:53	1.0	Surface	1 2	2	18.89	8.09	32.11	90.40	6.3	2.5	1.6
HKLR HY/2011/03 HKLR HY/2011/03	2025-03-24 2025-03-24	Mid-Flood Mid-Flood	Fine	IS10(N) IS10(N)	09:03:20 09:02:40	5.4 5.4	Middle Middle	2	1 2	18.75 18.74	8.08 8.07	33.13 33.12	84.60 84.90	5.9 5.9	2.8 2.8	1.8 2.5
HKLR HY/2011/03 HKLR HY/2011/03	2025-03-24 2025-03-24	Mid-Flood Mid-Flood	Fine	IS10(N) IS10(N)	09:03:09 09:02:28	9.7 9.7	Bottom	3	1 2	18.76 18.73	8.07 8.07	33.24 33.26	84.00 84.00	5.8 5.8	3.1 3.1	1.6 2.2
HKLR HY/2011/03 HKLR HY/2011/03	2025-03-24 2025-03-24	Mid-Flood Mid-Flood	Fine	SR3(N) SR3(N)	09:51:12 09:50:55	1.0 1.0	Surface Surface	1	1 2	18.68 18.67	8.08 8.08	32.38 32.59	89.00 88.40	6.2 6.1	2.7	1.6 2.0
HKLR HY/2011/03	2025-03-24	Mid-Flood	Fine	SR3(N)	09:50:46	2.3	Bottom	3	1	18.64	8.08	32.58	87.80	6.1	3.1	2.1
HKLR HY/2011/03 HKLR HY/2011/03	2025-03-24 2025-03-24	Mid-Flood Mid-Flood	Fine	SR3(N) SR4(N3)	09:51:03 08:53:38	2.3	Bottom Surface	3	2	18.65 18.68	8.08 8.08	32.72 32.60	87.90 88.40	6.1 6.1	3.0	1.7
HKLR HY/2011/03 HKLR HY/2011/03	2025-03-24 2025-03-24	Mid-Flood Mid-Flood	Fine	SR4(N3) SR4(N3)	08:53:56 08:53:47	1.0 2.9	Surface Bottom	1 3	2	18.67 18.58	8.08 8.05	32.73 33.11	88.20 86.90	6.1 6.0	2.7 2.9	1.9 1.6
HKLR HY/2011/03 HKLR HY/2011/03	2025-03-24 2025-03-24	Mid-Flood Mid-Flood	Fine	SR4(N3) SR5(N)	08:53:26 09:14:01	2.9	Bottom Surface	3	2	18.56 18.89	8.05 8.10	33.27 32.15	86.80 89.50	6.0 6.2	2.8 2.4	2.1 2.7
HKLR HY/2011/03 HKLR HY/2011/03	2025-03-24 2025-03-24	Mid-Flood Mid-Flood	Fine	SR5(N) SR5(N)	09:13:20	1 4.6	Surface Middle	1 2	2	18.90	8.10 8.08	32.13 32.14 32.97	89.70 84.30	6.2 5.8	2.4	2.2
HKLR HY/2011/03	2025-03-24	Mid-Flood	Fine	SR5(N)	09:13:06	4.6	Middle	2	2	18.77	8.08	32.99	84.40	5.8	2.7	1.1
HKLR HY/2011/03 HKLR HY/2011/03	2025-03-24 2025-03-24	Mid-Flood Mid-Flood	Fine	SR5(N) SR5(N)	09:12:56 09:13:36	8.2 8.2	Bottom Bottom	3 3	1 2	18.74 18.76	8.07 8.07	33.26 33.19	84.20 84.10	5.8 5.8	3.0 3.0	1.7 1.8
HKLR HY/2011/03 HKLR HY/2011/03	2025-03-24 2025-03-24	Mid-Flood Mid-Flood	Fine	SR10A(N) SR10A(N)	08:10:57 08:10:07	1	Surface Surface	1	1 2	18.87 18.92	8.09 8.09	32.43 32.26	89.30 89.70	6.2 6.2	2.1 2.2	2.5 1.7
HKLR HY/2011/03	2025-03-24 2025-03-24	Mid-Flood Mid-Flood	Fine	SR10A(N)	08:10:40 08:09:51	6.6 6.6	Middle	2	1 2	18.70	8.06	33.56 33.58	83.30	5.7	2.3	2.3
HKLR HY/2011/03	2025-03-24	Mid-Flood	Fine Fine	SR10A(N) SR10A(N)	08:10:30	12.1	Middle Bottom	3	1	18.73	8.06	33.64	83.70 83.10	5.7	2.7	1.3
HKLR HY/2011/03 HKLR HY/2011/03	2025-03-24 2025-03-24	Mid-Flood Mid-Flood	Fine	SR10A(N) SR10B(N2)	08:09:40 08:01:41	12.1 1.0	Bottom Surface	3	2	18.71 18.89	8.06 8.09	33.67 32.49	83.80 93.20	5.8 6.4	2.7	1.7
HKLR HY/2011/03 HKLR HY/2011/03	2025-03-24 2025-03-24	Mid-Flood Mid-Flood	Fine	SR10B(N2) SR10B(N2)	08:01:00 08:00:45	1.0 3.8	Surface Middle	1	2	18.90 18.77	8.07 8.05	32.46 33.16	93.20 87.20	6.4 6.0	2.2	1.9 3.0
HKLR HY/2011/03	2025-03-24	Mid-Flood Mid-Flood	Fine	SR10B(N2)	08:01:26	3.8	Middle Bottom	2	2	18.77	8.06	33.14	86.10	5.9	2.3	2.2
HKLR HY/2011/03 HKLR HY/2011/03	2025-03-24 2025-03-24	Mid-Flood	Fine	SR10B(N2) SR10B(N2)	08:01:16 08:00:32	6.5 6.5	Bottom	3	2	18.75 18.54	8.05 8.04	33.47 33.53	85.10 85.20	5.9 5.9	2.7 2.7	1.5 2.0
HKLR HY/2011/03 HKLR HY/2011/03	2025-03-24 2025-03-24	Mid-Flood Mid-Flood	Fine	CS2(A) CS2(A)	10:12:14 10:11:37	1	Surface Surface	1	2	18.90 18.89	8.10 8.11	32.10 32.12	90.40 90.20	6.3 6.3	2.6	2.2 2.0
HKLR HY/2011/03 HKLR HY/2011/03	2025-03-24 2025-03-24	Mid-Flood Mid-Flood	Fine Fine	CS2(A) CS2(A)	10:12:02 10:11:26	3.4 3.4	Middle Middle	2	1 2	18.71 18.72	8.09 8.10	33.16 33.16	85.50 85.30	5.9 5.9	2.7 2.8	1.5 1.8
HKLR HY/2011/03 HKLR HY/2011/03	2025-03-24 2025-03-24	Mid-Flood Mid-Flood	Fine	CS2(A) CS2(A)	10:11:14 10:11:53	5.7 5.7	Bottom Bottom	3 3	1 2	18.69 18.71	8.09 8.09	33.49 33.47	85.00 85.00	5.9 5.9	3.0 3.1	2.7
HKLR HY/2011/03	2025-03-24	Mid-Flood	Fine	CS(Mf)5	07:52:34	1.0	Surface	1	1	18.67	8.07	32.36	87.50	6.1	2.6	2.4
HKLR HY/2011/03 HKLR HY/2011/03	2025-03-24 2025-03-24	Mid-Flood Mid-Flood	Fine	CS(Mf)5 CS(Mf)5	07:51:49 07:52:17	1.0 6.3	Surface Middle	1	2	18.66 18.40	8.07 8.02	32.38 33.50	86.70 84.30	6.0 5.8	2.6	1.6
HKLR HY/2011/03 HKLR HY/2011/03	2025-03-24 2025-03-24	Mid-Flood Mid-Flood	Fine	CS(Mf)5 CS(Mf)5	07:51:34 07:51:22	6.3 11.5	Middle Bottom	2	2	18.41 18.40	8.02 8.01	33.45 33.72	83.90 82.40	5.8 5.7	2.8 3.0	2.1
HKLR HY/2011/03 HKLR HY/2011/03	2025-03-24 2025-03-26	Mid-Flood Mid-Ebb	Fine Sunny	CS(Mf)5	07:52:05 10:29:19	11.5	Bottom Surface	3	2	18.44 19.72	8.03 8.00	33.77 32.02	81.80 91.10	5.6 6.1	3.1	2.0
HKLR HY/2011/03	2025-03-26	Mid-Ebb	Sunny	IS5	10:30:04	1.0	Surface	1	2	19.72	8.00	31.95	90.50	6.0	3.3	3.4
HKLR HY/2011/03 HKLR HY/2011/03	2025-03-26 2025-03-26	Mid-Ebb Mid-Ebb	Sunny Sunny	IS5 IS5	10:29:08 10:29:44	4.1 4.1	Middle Middle	2	1 2	19.65 19.69	7.99 8.02	31.91 32.46	90.80 89.80	6.1 6.0	3.3 3.2	3.7 3.5
HKLR HY/2011/03 HKLR HY/2011/03	2025-03-26 2025-03-26	Mid-Ebb Mid-Ebb	Sunny Sunny	IS5 IS5	10:28:52 10:29:33	7.2	Bottom	3	1 2	19.42 19.74	8.00 8.01	32.41 32.45	90.80 89.70	6.1 6.0	3.3 3.3	3.8 3.3
HKLR HY/2011/03 HKLR HY/2011/03	2025-03-26 2025-03-26	Mid-Ebb Mid-Ebb	Sunny Sunny	IS(Mf)6 IS(Mf)6	10:40:55	1.0	Surface Surface	1	1 2	19.64 19.64	7.97	31.90 31.89	90.50 90.80	6.0 6.0	3.3 3.3	3.9 4.0
HKLR HY/2011/03	2025-03-26	Mid-Ebb	Sunny	IS(Mf)6	10:40:38	2.0	Bottom	3	1	19.50	7.97	32.13	90.40	6.0	3.3	3.6
HKLR HY/2011/03 HKLR HY/2011/03	2025-03-26 2025-03-26	Mid-Ebb Mid-Ebb	Sunny Sunny	IS(Mf)6 IS7	10:41:07 10:49:34	2.0	Bottom Surface	3	2	19.54 19.68	7.97 8.00	32.10 32.02	90.10 91.50	6.0 6.1	3.3 3.2	3.4 4.7
HKLR HY/2011/03 HKLR HY/2011/03	2025-03-26 2025-03-26	Mid-Ebb Mid-Ebb	Sunny Sunny	IS7 IS7	10:49:49 10:49:16	1.0 2.0	Surface Bottom	1	2	19.75 19.57	8.01 7.99	31.98 32.26	91.70 91.70	6.1 6.1	3.3 3.2	3.6 2.6
HKLR HY/2011/03 HKLR HY/2011/03	2025-03-26	Mid-Ebb Mid-Ebb	Sunny Sunny	IS7 IS8(N)	10:49:42 11:24:30	2.0	Bottom Surface	3	2	19.58	8.00	32.25 31.90	91.60 91.90	6.1 6.2	3.3	3.0
HKLR HY/2011/03	2025-03-26	Mid-Ebb	Sunny	IS8(N)	11:24:54	1.0	Surface	1	2	19.71	7.98	31.95	91.70	6.1	3.2	5.4
HKLR HY/2011/03 HKLR HY/2011/03	2025-03-26 2025-03-26	Mid-Ebb Mid-Ebb	Sunny Sunny	IS8(N) IS8(N)	11:24:13 11:24:42	2.8 2.8	Bottom Bottom	3	1 2	19.69 19.66	7.97 7.97	32.43 32.11	91.70 91.60	6.1 6.1	3.2 3.2	4.0 4.8
HKLR HY/2011/03 HKLR HY/2011/03	2025-03-26 2025-03-26	Mid-Ebb Mid-Ebb	Sunny Sunny	IS(Mf)9 IS(Mf)9	11:01:19 11:01:57	1.0 1.0	Surface Surface	1	1 2	19.68 19.67	7.98 7.98	31.94 31.94	91.80 91.60	6.1 6.1	3.2 3.4	4.0 5.0
HKLR HY/2011/03 HKLR HY/2011/03	2025-03-26	Mid-Ebb Mid-Ebb	Sunny Sunny	IS(Mf)9 IS(Mf)9	11:01:09 11:01:28	2.6	Bottom	3	1 2	19.65 19.62	7.98	32.09 32.13	91.70 91.80	6.1 6.1	3.3	2.6
HKLR HY/2011/03	2025-03-26	Mid-Ebb	Sunny	IS10(N)	11:17:03	1.0	Surface	1	1	19.51	8.11	32.10	82.90	6.0	3.3	4.0
HKLR HY/2011/03 HKLR HY/2011/03	2025-03-26 2025-03-26	Mid-Ebb Mid-Ebb	Sunny Sunny	IS10(N) IS10(N)	11:17:47 11:16:49	4.5	Surface Middle	1 2	2	19.51 19.26	8.11 8.10	32.11 32.14	82.60 82.80	5.9 6.0	3.3 3.2	3.2 3.4
HKLR HY/2011/03 HKLR HY/2011/03	2025-03-26 2025-03-26	Mid-Ebb Mid-Ebb	Sunny Sunny	IS10(N) IS10(N)	11:17:32 11:16:37	4.5 8.0	Middle Bottom	2 3	2	19.22 19.30	8.10 8.10	32.13 31.66	82.30 83.60	5.9 6.0	3.3 3.2	4.3 4.3
HKLR HY/2011/03 HKLR HY/2011/03	2025-03-26 2025-03-26	Mid-Ebb Mid-Ebb	Sunny Sunny	IS10(N) SR3(N)	11:17:24 10:16:21	8.0	Bottom Surface	3	2	19.29 19.41	8.10 8.00	31.69 31.85	82.10 91.40	5.9 6.1	3.3 3.2	4.5
HKLR HY/2011/03	2025-03-26	Mid-Ebb	Sunny	SR3(N)	10:16:44	1.0	Surface	1	2	19.44	8.00	31.81	91.70	6.1	3.4	4.0
HKLR HY/2011/03 HKLR HY/2011/03	2025-03-26 2025-03-26	Mid-Ebb Mid-Ebb	Sunny Sunny	SR3(N) SR3(N)	10:16:05 10:16:28		Bottom Bottom	3	1 2	19.43 19.63	8.00 8.01	32.13 31.96	91.30 91.00	6.1 6.1	3.2 3.3	3.6 3.4
HKLR HY/2011/03 HKLR HY/2011/03	2025-03-26 2025-03-26	Mid-Ebb Mid-Ebb	Sunny Sunny	SR4(N3) SR4(N3)	11:15:07 11:15:37	1.0	Surface Surface	1	1 2	19.74 19.75	8.02 8.02	32.05 32.06	91.10 90.90	6.1 6.1	3.3 3.3	3.8 3.2
HKLR HY/2011/03 HKLR HY/2011/03	2025-03-26 2025-03-26	Mid-Ebb Mid-Ebb	Sunny Sunny	SR4(N3) SR4(N3)	11:14:46 11:15:17	2.6 2.6	Bottom Bottom	3 3	1	19.67 19.70	8.01 8.02	32.26 32.32	90.90 90.80	6.1 6.0	3.3 3.3	3.7 3.0
HKLR HY/2011/03	2025-03-26	Mid-Ebb	Sunny	SR5(N)	11:06:02	1.0	Surface	1	1	19.44	8.10	31.99	82.90	6.0	3.2	3.3
HKLR HY/2011/03 HKLR HY/2011/03	2025-03-26 2025-03-26	Mid-Ebb Mid-Ebb	Sunny Sunny	SR5(N) SR5(N)	11:06:30 11:05:54		Surface Middle	1	2	19.45 19.18	8.11 8.10	31.97 31.61	82.40 82.60	5.9 5.9	3.4 3.3	4.3 3.0
HKLR HY/2011/03 HKLR HY/2011/03	2025-03-26 2025-03-26	Mid-Ebb Mid-Ebb	Sunny Sunny	SR5(N) SR5(N)	11:06:21 11:05:43	4.5 8.0	Middle Bottom	2	2	19.19 19.23	8.10 8.10	31.60 32.09	82.10 81.90	5.9 5.9	3.3 3.2	3.1 3.3
HKLR HY/2011/03 HKLR HY/2011/03	2025-03-26	Mid-Ebb Mid-Ebb	Sunny Sunny	SR5(N) SR10A(N)	11:06:13 12:09:34		Bottom Surface	3	2	19.25	8.10 8.11	31.97 31.71	81.80 82.80	5.9	3.4	3.5
HKLR HY/2011/03	2025-03-26	Mid-Ebb	Sunny	SR10A(N)	12:10:07	1.0	Surface	1	2	19.36	8.11	31.66	82.40	5.9	3.3	3.1
HKLR HY/2011/03 HKLR HY/2011/03	2025-03-26 2025-03-26	Mid-Ebb Mid-Ebb	Sunny Sunny	SR10A(N) SR10A(N)	12:09:24 12:09:56	5.7 5.7	Middle Middle	2	1 2	19.10 19.10	8.11 8.11	32.15 32.15	82.70 82.30	5.9 5.9	3.3 3.3	3.4 4.0
HKLR HY/2011/03 HKLR HY/2011/03	2025-03-26 2025-03-26	Mid-Ebb Mid-Ebb	Sunny Sunny	SR10A(N) SR10A(N)	12:09:06 12:09:46	10.4 10.4	Bottom Bottom	3	1 2	19.12 19.14	8.11 8.10	32.06 32.04	82.00 81.90	5.9 5.9	3.3 3.3	3.8 4.7
HKLR HY/2011/03	2025-03-26	Mid-Ebb	Sunny	SR10B(N2)	12:21:45	1.0	Surface	1	1	19.49	8.10 8.11 8.11	32.15	83.60	6.0	3.1	3.3
HKLR HY/2011/03	2025-03-26 2025-03-26	Mid-Ebb Mid-Ebb	Sunny Sunny	SR10B(N2) SR10B(N2)	12:22:26 12:21:34	3.8	Surface Middle	2	1	19.23	8.10	32.15 32.10	83.40 83.60	6.0 6.0	3.3	3.2
HKLR HY/2011/03 HKLR HY/2011/03	2025-03-26 2025-03-26	Mid-Ebb Mid-Ebb	Sunny Sunny	SR10B(N2) SR10B(N2)	12:22:03 12:21:24	3.8 6.6	Middle Bottom	2	2	19.24 19.31	8.11 8.10	32.09 31.58	83.20 83.00	6.0 6.0	3.2 3.2	3.2 2.8
HKLR HY/2011/03 HKLR HY/2011/03	2025-03-26 2025-03-26	Mid-Ebb Mid-Ebb	Sunny Sunny	SR10B(N2) CS2(A)	12:21:55 10:20:06	6.6 1.0	Bottom Surface	3	2	19.32 19.55	8.11 8.11	31.46 31.56	82.80 83.30	6.0 6.0	3.2 3.1	3.2 3.3
	2023-03-20		Juliny	532(h)	10.20.00	1.0		-	· *	LU.U.	0.11	51.50	00.00	0.0	2.1	2.2

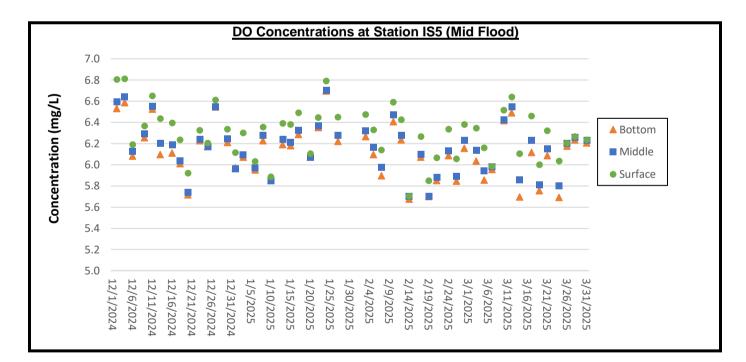
HKLR HY/2011/03 2025-03-26 Mid-Ebb Sunny CS2(A) 10:20:33 1.0 Surface 1 2 19:55 8.11 31:60 83:30 HKLR HY/2011/03 2025-03-26 Mid-Ebb Sunny CS2(A) 10:12:0-33 1.0 Surface 1 2 19:55 8.11 31:60 83:30 HKLR HY/2011/03 2025:03-26 Mid-Ebb Sunny CS2(A) 10:20:23 3.1 Middle 2 1 19:55 8.10 32:07 82:50 HKLR HY/2011/03 2025:03-26 Mid-Ebb Sunny CS2(A) 10:20:23 3.1 Middle 2 2 19:55 8.10 32:07 82:90 HKLR HY/2011/03 2025:03-26 Mid-Ebb Sunny CS2(A) 10:19:45 5.2 Bottom 3 1 19:54 8.11 32:05 82:40	6.0 3.3 6.0 3.1 6.0 3.2	3.6
HKLR HY/2011/03 2025-03-26 Mid-Ebb Sunny CS2(A) 10:19:45 5.2 Bottom 3 1 19:54 8.11 32.05 82.40		3.4 3.6
HKLR HY/2011/03 2025-03-26 Mid-Ebb Sunny CS2(A) 10:20:15 5.2 Bottom 3 2 19.54 8.11 32.11 82.80	6.0 3.1 6.0 3.2	3.9
HKLR HY/2011/03 2025-03-26 Mid-Ebb Sunny CS[MI]5 12:06:28 1.0 Surface 1 19:71 7.98 32:03 89:20 HKLR HY/2011/03 2025-03-26 Mid-Ebb Sunny CS[MI]5 12:07:10 1.0 Surface 1 2 19:64 7:99 31:90 89:00	5.9 3.3 5.9 3.3	4.3
HKLR HY/2011/03 2025-03-26 Mid-Ebb Sunny CS[MI]5 12:06:11 6.0 Middle 2 1 19:46 7:98 32:51 88:60 HKLR HY/2011/03 2025-03-26 Mid-Ebb Sunny CS[MI]5 12:06:11 6.0 Middle 2 1 19:46 7:98 32:51 88:60 HKLR HY/2011/03 2025-03-26 Mid-Ebb Sunny CS[MI]5 12:06:56 6.0 Middle 2 2 19:44 7:98 32:50 88:90	5.9 3.3 5.9 3.2	4.6 4.0
HKIR HY/2011/03 2025-03-26 Mid-Ebb Sunny CS(Mf)5 12:05:56 11.0 Bottom 3 1 19:43 7:98 32:49 88:20 HKIR HY/2011/03 2025-03-26 Mid-Ebb Sunny CS(Mf)5 12:05:56 11.0 Bottom 3 1 19:43 7:98 32:49 88:20 HKIR HY/2011/03 2025-03-26 Mid-Ebb Sunny CS(Mf)5 12:06:38 11.0 Bottom 3 2 19:42 7:98 32:44 88:60	5.9 3.3 5.9 3.3	3.5 3.2
HKIR HY/2011/03 2025-03-26 Mid-Flood Cloudy ISS 06:46:56 1.0 Surface 1 19:68 8:00 31:89 93:60 HKIR HY/2011/03 2025-03-26 Mid-Flood Cloudy ISS 06:47:42 1.0 Surface 1 19:68 8:00 31:89 93:60 HKIR HY/2011/03 2025-03-26 Mid-Flood Cloudy ISS 06:47:42 1.0 Surface 1 2 19:56 8:01 31:75 93:20	6.2 3.2 6.2 3.2	4.4 3.4
HKLR HY/2011/03 2025-03-26 Mid-Flood Cloudy ISS 06:46:37 4.2 Middle 2 1 19:68 8:00 32:35 93:50	6.2 3.2	2.5
HKLR HY/2011/03 2025-03-26 Mid-Flood Cloudy IS5 06:46:19 7.4 Bottom 3 1 19.60 8.00 32.39 93.40	6.2 3.3 6.2 3.2	2.6 3.0
HKIR HY/2011/03 2025-03-26 Mid-Flood Cloudy IS5 06:47:09 7.4 Bottom 3 2 19.42 8.00 32.39 91.70 HKIR HY/2011/03 2025-03-26 Mid-Flood Cloudy IS(Mf)6 06:37:02 1.0 Surface 1 1 19.64 8.02 31.73 90.50	6.1 3.2 6.0 3.3	2.5 4.4
HKIR HY/2011/03 2025-03-26 Mid-Flood Cloudy IS(Mf)6 06:37:29 1.0 Surface 1 2 19.51 8.02 31.74 90.40 HKIR HY/2011/03 2025-03-26 Mid-Flood Cloudy IS(Mf)6 06:36:53 2.2 Bottom 3 1 19.44 8.01 31.93 90.40	6.0 3.4 6.0 3.3	3.0 2.4
HKR HY/2011/03 2025:03-26 Mid-Rood Cloudy ISIMP6 66:37:19 2.2 Bottom 3 2 19.45 8.01 31.99 90.20 HKR HY/2011/03 2025:03-26 Mid-Rlood Cloudy IS7 66:27:56 1.0 Surface 1 19.67 8.04 31.75 91.00	6.0 3.4 6.1 3.2	2.4 3.0
HKIR HY/2011/03 2025-03-26 Mid-Flood Cloudy IS7 06:28:23 1.0 Surface 1 2 19:69 8.04 31.74 91:00 HKIR HY/2011/03 2025-03-26 Mid-Flood Cloudy IS7 06:27:32 2.0 Bettom 3 1 19:58 8.03 32:07 90:60	6.1 3.2 6.1 3.2	3.8 4.3
HKR HY/2011/03 2025-03-26 Mid-Flood Cloudy IS7 06.28:06 2.0 Bottom 3 2 19.62 8.04 32.02 90.90 HKR HY/2011/03 2025-03-26 Mid-Flood Cloudy IS8(N) 05:57:41 1.0 Surface 1 1 19.58 8.03 31.83 90.60	6.1 3.3 6.0 3.4	4.7 2.8
HKLR HY/2011/03 2025-03-26 Mid-Flood Cloudy IS8(N) 05:58:06 1.0 Surface 1 2 19:63 8.03 31:80 90:40 HKLR HY/2011/03 2025-03-26 Mid-Flood Cloudy IS8(N) 05:57:22 3.0 Bottom 3 1 19:36 8.02 32.11 90:60	6.0 3.3 6.0 3.4	2.3 2.6
HKIR HY/2011/03 2025-03-26 Mid-Flood Cloudy ISB(N) 05:57:51 3.0 Bottom 3 2 19:55 8:02 32:06 90:30 HKIR HY/2011/03 2025-03-26 Mid-Flood Cloudy ISB(N) 05:57:51 3.0 Bottom 3 2 19:55 8:02 32:06 90:30 HKIR HY/2011/03 2025-03-26 Mid-Flood Cloudy ISB(N) 05:57:51 3.0 Bottom 3 2 19:55 8:02 32:06 90:30 HKIR HY/2011/03 2025-03-26 Mid-Flood Cloudy IS(M)9 06:18:00 1.0 Surface 1 19:75 8:01 31:89 91:60	6.0 3.3 6.1 3.4	3.2
HKLR HY/2011/03 2025-03-26 Mid-Flood Cloudy IS(Mf)9 06:18:23 1.0 Surface 1 2 19.74 8.01 31.81 91.40	6.1 3.3	2.5
HKLR HY/2011/03 2025-03-26 Mid-Flood Cloudy IS(Mf)9 06:18:12 2.6 Bottom 3 2 19.68 8.00 32.10 91.20	6.1 3.4 6.1 3.3	3.4 3.6
HKLR HY/2011/03 2025-03-26 Mid-Flood Cloudy IS10(N) 05:30:00 1.0 Surface 1 1 19:50 8.12 32:00 83:10 HKLR HY/2011/03 2025-03-26 Mid-Flood Cloudy IS10(N) 05:30:36 1.0 Surface 1 2 19:53 8:12 32:03 83:20	6.0 3.2 6.0 3.2	3.0 3.7
HKIR HY/2011/03 2025-03-26 Mid-Flood Cloudy IS10(N) 05:29:47 4.5 Middle 2 1 19:50 8.11 31.61 82:80 HKIR HY/2011/03 2025-03-26 Mid-Flood Cloudy IS10(N) 05:30:25 4.5 Middle 2 1 19:50 8.11 31.51 82:80	6.0 3.2 6.0 3.2	3.2 3.3
HKIR HY/2011/03 2025-03-26 Mid-Flood Cloudy IS10(N) 05:29:37 8.0 Bottom 3 1 19:46 8.12 32.09 82.40 HKIR HY/2011/03 2025-03-26 Mid-Flood Cloudy IS10(N) 05:30:14 8.0 Bottom 3 2 19:46 8.12 32.08 81.80	6.0 3.2 5.9 3.2	4.5 4.2
HKLR HY/2011/03 2025-03-26 Mid-Flood Cloudy SR3(N) 06:56:33 1.0 Surface 1 19.63 8.00 31.88 89.50 HKLR HY/2011/03 2025-03-26 Mid-Flood Cloudy SR3(N) 06:57:05 1.0 Surface 1 1 19.63 8.00 31.88 89.50	6.0 3.3 6.0 3.3	3.0 2.8
HKLR HY/2011/03 2025-03-26 Mid-Flood Cloudy SR3(N) 06:56:02 2.2 Bottom 3 1 19.56 7.99 32.05 89.10 HKLR HY/2011/03 2025-03-26 Mid-Flood Cloudy SR3(N) 06:56:45 2.2 Bottom 3 1 19.56 7.99 32.05 89.10 HKLR HY/2011/03 2025-03-26 Mid-Flood Cloudy SR3(N) 06:56:45 2.2 Bottom 3 2 19.60 8.00 32.14 90.10	6.0 3.2 6.0 3.4	3.7
HKIR HY/2011/03 2025/03/26 Mid-Flood Cloudy SR4(N3) 06/07/201 1.0 Surface 1 1 19.76 7.99 31.76 90.40 HKIR HY/2011/03 2025/03/26 Mid-Flood Cloudy SR4(N3) 06/07/27 1.0 Surface 1 1 19.76 7.99 31.76 90.40	6.1 3.2 6.1 3.3	2.7 2.8
HKLR HY/2011/03 2025-03-26 Mid-Flood Cloudy SR4[N3) 06:06:45 2.6 Bottom 3 1 19.65 7.98 32.10 89.60	6.0 3.4	2.8
HKLR HY/2011/03 2025-03-26 Mid-Flood Cloudy SR5(N) 05:38:44 1 Surface 1 1 19.54 8.11 32.01 84.00	6.1 3.3 6.0 3.2	3.0 3.0
HKLR HY/2011/03 2025-03-26 Mid-Flood Cloudy SR5(N) 05:38:33 4.6 Middle 2 1 19:25 8.10 31:56 82:90	5.9 3.1 6.0 3.2	4.1
HKIR HY/2011/03 2025-03-26 Mid-Flood Cloudy SR5(N) 05:39:08 4.6 Middle 2 2 19:23 8.10 31.57 82.70 HKIR HY/2011/03 2025-03-26 Mid-Flood Cloudy SR5(N) 05:38:23 8.2 Bottom 3 1 19:31 8.10 31.95 82.50	5.9 3.2 5.9 3.2	5.2 3.3
HKLR HY/2011/03 2025-03-26 Mid-Flood Cloudy SR18(N) 05:38:56 8.2 Bottom 3 2 19:24 8.10 32:09 82:30 HKLR HY/2011/03 2025-03-26 Mid-Flood Cloudy SR10A(N) 05:38:56 Surface 1 1 19:56 8.11 31:54 83:30	5.9 3.2 6.0 3.2	3.3 3.5
HKIR HY/2011/03 2025-03-26 Mid-Flood Cloudy S1DA(N) 04:42:51 1 Surface 1 2 19.57 8.10 31.53 82.80 HKIR HY/2011/03 2025-03-26 Mid-Flood Cloudy S1DA(N) 04:42:52 5.6 Midel 0 1 19.55 8.10 31.53 82.80	6.0 3.3 6.0 3.4	3.6
HKLR HY/2011/03 2025-03-26 Mid-Flood Cloudy SR10A(N) 04:42:42 5.6 Middle 2 2 19.57 8.10 31.98 81.60 HKLR HY/2011/03 2025-03-26 Mid-Flood Cloudy SR10A(N) 04:42:42 5.6 Middle 2 2 19.57 8.10 31.98 81.60	5.9 3.4 6.0 3.4	3.1 2.9
HKIR HY/2011/03 2025-03-26 Mid-Flood Cloudy SR10A(N) 04:42:25 10.2 Bottom 3 2 19:50 8.10 31:95 81:60 HKIR HY/2011/03 2025-03-26 Mid-Flood Cloudy SR108(N2) 04:31:49 1.0 Surface 1 1 19:78 8:12 32:14 83:10	5.9 3.3 6.0 3.2	2.5
HKLR HY/2011/03 2025-03-26 Mid-Flood Cloudy SR108(N2) 04:32:29 1.0 Surface 1 2 19.54 8.12 32.15 83.20	6.0 3.2 5.9 3.2	3.0
HKLR HY/2011/03 2025-03-26 Mid-Flood Cloudy SR108(N2) 04:32:19 3.8 Middle 2 2 19:57 8.11 32:12 83:00	6.0 3.2	3.1
HKLR HY/2011/03 2025-03-26 Mid-Flood Cloudy SR10B(N2) 04:32:02 6.6 Bottom 3 2 19.54 8.11 31.67 83.40	5.9 3.2 6.0 3.3	3.8
HKLR HY/2011/03 2025-03-26 Mid-Flood Cloudy CS2(A) 06:45:11 1 Surface 1 1 19.46 8.14 32.13 83.30 HKLR HY/2011/03 2025-03-26 Mid-Flood Cloudy CS2(A) 06:45:46 1 Surface 1 2 19.41 8.14 32.13 83.30	6.0 3.2 6.0 3.2	3.2 3.0
HKIR HY/2011/03 2025-03-26 Mid-Flood Cloudy CS2(A) 06:45:00 3.2 Middle 2 1 19.23 8.13 32.06 82.90 HKIR HY/2011/03 2025-03-26 Mid-Flood Cloudy CS2(A) 06:45:34 3.2 Middle 2 1 19.23 8.13 32.06 82.90	6.0 3.3 6.0 3.3	2.8 2.9
HKIR HY/2011/03 2025-03-26 Mid-Flood Cloudy CS2(A) 06:44:45 5.4 Bottom 3 1 19.25 8.14 31.61 82.90 HKIR HY/2011/03 2025-03-26 Mid-Flood Cloudy CS2(A) 06:45:27 5.4 Bottom 3 2 19.24 8.14 31.59 82.70	6.0 3.3 6.0 3.4	3.2
HKLR HY/2011/03 2025-03-26 Mid-Flood Cloudy CS[MI]5 05.13:42 1.0 Surface 1 19.46 8.05 31.75 93.40 HKLR HY/2011/03 2025-03-26 Mid-Flood Cloudy CS[MI]5 05.13:42 1.0 Surface 1 1 19.46 8.05 31.75 93.40	6.2 3.2 6.1 3.3	1.8
HKLR HY/2011/03 2025-03-26 Mid-Flood Cloudy CS[MI]5 05.13:26 6.0 Middle 2 1 19.59 8.03 32.36 92.90 HKLR HY/2011/03 2025-03-26 Mid-Flood Cloudy CS[MI]5 05.13:26 6.0 Middle 2 1 19.59 8.03 32.36 92.90 HKLR HY/2011/03 2025-03-26 Mid-Flood Cloudy CS[MI]5 05.14:11 6.0 Middle 2 2 19.35 8.00 32.40 91.60	6.2 3.3 6.1 3.2	3.0
HKLR HY/2011/03 2025-03-26 Mid-Flood Cloudy CS[MI]5 05:13:02 11.0 Bottom 3 1 19:36 8.02 32:37 91:60 HKLR HY/2011/03 2025-03-26 Mid-Flood Cloudy CS[MI]5 05:13:59 11.0 Bottom 3 1 19:36 8.02 32:37 91:60	6.1 3.3 6.0 3.3	4.0
HKLR HY/2011/03 2025-03-28 Mid-Ebb Sunny ISS 11:21:00 1.0 Surface 1 1 19.45 8.01 31.77 91.10	6.1 3.4 6.2 3.4	2.4
HKLR HY/2011/03 2025-03-28 Mid-Ebb Sunny IS5 11:20:49 4.1 Middle 2 1 19:42 8.00 32:28 90:40	6.1 3.4	3.0
HKLR HY/2011/03 2025-03-28 Mid-Ebb Sunny ISS 11:21:25 4.1 Middle 2 2 19:38 8.03 31.73 91.40 HKLR HY/2011/03 2025-03-28 Mid-Ebb Sunny ISS 11:21:25 4.1 Middle 2 2 19:38 8.03 31.73 91.40 HKLR HY/2011/03 2025-03-28 Mid-Ebb Sunny ISS 11:20:33 7.2 Bottom 3 1 19.47 8.01 32.27 90.30	6.1 3.4 6.1 3.4	3.4
HKLR HY/2011/03 2025-03-28 Mid-Ebb Sunny ISS 11:21:14 7.2 Bottom 3 2 19:15 8.02 32.23 91:40 HKLR HY/2011/03 2025-03-28 Mid-Ebb Sunny IS(Mf)6 11:30:36 1.0 Surface 1 1 19:41 8.01 31.84 92.10	6.1 3.4 6.2 3.2	2.6 2.4
HKLR HY/2011/03 2025-03-28 Mid-Ebb Sunny IS(Mf)6 11:30:59 1.0 Surface 1 2 19.48 8.02 31.80 92.30 HKLR HY/2011/03 2025-03-28 Mid-Ebb Sunny IS(Mf)6 11:30:19 2.0 8ottom 3 1 19.30 8.00 32.08 92.30	6.2 3.2 6.2 3.2	2.3 2.4
HKLR HY/2011/03 2025-03-28 Mid-Ebb Sunny IS(Mf)6 11:30:48 2.0 Bottom 3 2 19.31 8.01 32.07 92.20 HKLR HY/2011/03 2025-03-28 Mid-Ebb Sunny IS7 11:40:26 1.0 Surface 1 1 19.41 8.01 31.76 92.40	6.2 3.3 6.2 3.5	3.6 3.4
HKLR HY/2011/03 2025-03-28 Mid-Ebb Sunny IS7 11:40:40 1.0 Surface 1 2 19:40 8.01 31.76 92:20 HKLR HY/2011/03 2025-03-28 Mid-Ebb Sunny IS7 11:40:07 2.0 Bottom 3 1 19:38 8.01 31:9 92:30	6.2 3.4 6.2 3.5	3.4 2.9
HKIR HY/2011/03 2025-03-28 Mid-Ebb Sunny IS7 11:40:33 2.0 Bottom 3 2 19.35 8.01 31.95 28.40 HKIR HY/2011/03 2025-03-28 Mid-Ebb Sunny IS7 11:40:31 2.0 Bottom 3 2 19.35 8.01 31.95 92.40 HKIR HY/2011/03 2025-03-28 Mid-Ebb Sunny IS8(N) 12:12:21 1.0 Surface 1 1 19.37 7.98 31.72 91.10	6.2 3.5 6.1 3.1	3.0
HKR HV/2011/03 2025/03/28 Mid-Ebb Sunny IS8(N) 12:12:45 1.0 Surface 1 2 19:37 7:98 31:71 91:40 HKR HV/2011/03 2025/03/28 Mid-Ebb Sunny IS8(N) 12:12:45 1.0 Surface 1 2 19:37 7:98 31:71 91:40 HKR HV/2011/03 2025-03:28 Mid-Ebb Sunny IS8(N) 12:12:05 2.8 Bottom 3 1 19:23 7:98 31:95 91:00	6.1 3.2 6.1 3.1	3.4
HKLR HY/2011/03 2025/03/28 Mid/Ebb Sunny IS8(N) 12:12/33 2.8 Bottom 3 1 15:23 7.96 5:133 91:00 HKLR HY/2011/03 2025/03/28 Mid/Ebb Sunny IS8(N) 12:12/33 2.8 Bottom 3 2 19.27 7.98 31.92 90.70 HKLR HY/2011/03 2025-03/28 Mid/Ebb Sunny IS8(M) 12:12/33 2.8 Bottom 3 2 19.27 7.98 31.92 90.70	6.1 3.1 6.1 3.2	3.2
HKLR HY/2011/03 2025-03-28 Mid-Ebb Sunny LS(Mf)9 11:49:49 1.0 Surface 1 2 19.48 8.05 31.88 91:50	6.1 3.3	3.2
HKLR HY/2011/03 2025-03-28 Mid-Ebb Sunny IS(Mf)9 11:49:00 2.6 Bottom 3 1 19:40 8.04 32.08 91:50 HKLR HY/2011/03 2025-03-28 Mid-Ebb Sunny IS(Mf)9 11:49:00 2.6 Bottom 3 1 19:40 8.04 32.08 91:50 HKLR HY/2011/03 2025-03-28 Mid-Ebb Sunny IS(Mf)9 11:49:19 2.6 Bottom 3 2 19:43 8.05 32:14 91:40	6.1 3.2 6.1 3.3	2.8
HKLR HY/2011/03 2025-03-28 Mid-Ebb Sunny IS10(N) 12:25:25 1.0 Surface 1 1 19:17 8.07 32.09 83.30 HKLR HY/2011/03 2025-03-28 Mid-Ebb Sunny IS10(N) 12:25:25 1.0 Surface 1 1 19:17 8.07 32.09 83.30 HKLR HY/2011/03 2025-03-28 Mid-Ebb Sunny IS10(N) 12:26:09 1.0 Surface 1 2 19:20 8.07 32.04 82:90	6.0 3.1 6.0 3.1	3.5 3.2
HKIR HY/2011/03 2025-03-28 Mid-Ebb Sunny IS10(N) 12:25:11 4.6 Middle 2 1 18:94 8.07 32:53 83:20 HKIR HY/2011/03 2025-03-28 Mid-Ebb Sunny IS10(N) 12:25:54 4.6 Middle 2 2 18:94 8.07 32:53 83:20	6.0 3.1 6.0 3.2	3.2 3.0
HKLR HY/2011/03 2025-03-28 Mid-Ebb Sunny IS10(N) 12:24:59 8.2 Bottom 3 1 18.96 8.07 32.44 82.50 HKLR HY/2011/03 2025-03-28 Mid-Ebb Sunny IS10(N) 12:25:46 8.2 Bottom 3 1 18.96 8.07 32.44 82.50	6.0 3.1 6.0 3.2	4.0 3.8
HKIR HY/2011/03 2025-03-28 Mid-Ebb Sunny SR3(N) 11:06:32 1.0 Surface 1 19:36 8.02 31:70 90:10 HKIR HY/2011/03 2025-03-28 Mid-Ebb Sunny SR3(N) 11:06:54 1.0 Surface 1 2 19:36 8.02 31:70 90:10	6.0 3.4 6.0 3.3	3.9 3.8
HKIR HY/2011/03 2025-03-28 Mid-Ebb Sunny SR3(N) 11:06:16 2.0 Bottom 3 1 19.29 8.01 31:87 HKIR HY/2011/03 2025-03-28 Mid-Ebb Sunny SR3(N) 11:06:39 2.0 Bottom 3 1 19.29 8.01 31:87 89:70	6.0 3.4 6.1 3.3	2.6
HKIR HY/2011/03 2025-03-28 Mid-Ebb Sunny SR4(N3) 12:02:58 1.0 Surface 1 19:45 8.01 31:72 92:30 HKIR HY/2011/03 2025-03-28 Mid-Ebb Sunny SR4(N3) 12:02:58 1.0 Surface 1 1 19:44 8.01 31:72 92:30	6.2 3.3 6.2 3.2	2.5
HKLR HY/2011/03 2025-03-28 Mid-Ebb Sunny SR4(N3) 12:02:37 2.6 Bottom 3 1 19.42 8.00 32:25 92:30	6.2 3.2	3.1
HKLR HY/2011/03 2025-03-28 Mid-Ebb Sunny SR4(N3) 12:03:08 2.6 Bottom 3 2 19:39 8:00 31:93 92:20 HKLR HY/2011/03 2025-03-28 Mid-Ebb Sunny SR4(N3) 12:03:08 2.6 Bottom 3 2 19:39 8:00 31:93 92:20 HKLR HY/2011/03 2025-03-28 Mid-Ebb Sunny SR5(N) 12:15:24 1.0 Surface 1 1 19:26 8:11 32:39 8:490	6.2 3.2 6.1 3.3	2.7
HKLR HY/2011/03 2025-03-28 Mid-Ebb Sunny SR5(N) 12:15:52 1.0 Surface 1 2 19:26 8.11 32.47 83.70 HKLR HY/2011/03 2025-03-28 Mid-Ebb Sunny SR5(N) 12:15:16 4.5 Middle 2 1 19:01 8.10 31:94 83:80	6.0 3.3 6.1 3.3	4.7 4.4
HKIR HY/2011/03 2025-03-28 Mid-Ebb Sunny SR5(N) 12:15:43 4.5 Middle 2 2 18:97 8.10 31:95 83:60 HKIR HY/2011/03 2025-03-28 Mid-Ebb Sunny SR5(N) 12:15:05 8.0 Bottom 3 1 19:05 8.11 32:33 83:40	6.0 3.3 6.0 3.3	3.9 3.6
HKLR HY/2011/03 2025-03-28 Mid-Ebb Sunny SR5(N) 12:15:35 8.0 Bottom 3 2 19.04 8.11 32.47 83.20 HKLR HY/2011/03 2025-03-28 Mid-Ebb Sunny SR10A(N) 13:16:56 1.0 Surface 1 1 19.33 8.07 32.53 84.10	6.0 3.2 6.1 3.3	2.8 3.8
HKLR HY/2011/03 2025-03-28 Mid-Ebb Sunny SR10A(N) 13:17:29 1.0 Surface 1 2 19.34 8.07 32.53 83.90 HKLR HY/2011/03 2025-03-28 Mid-Ebb Sunny SR10A(N) 13:17:29 1.0 Surface 1 2 19.34 8.07 32.53 83.90 HKLR HY/2011/03 2025-03-28 Mid-Ebb Sunny SR10A(N) 13:16:46 5.6 Middle 2 1 19.07 8.06 32.48 84.10	6.1 3.3 6.1 3.2	2.6
HKIR HY2011/03 2025-03-28 MidEbb Sunny SRIDA(N) 1312/18 5.6 Middle 2 1.00 8.00 32.47 83.70 HKIR HY2011/03 2025-03-28 MidEbb Sunny SRIDA(N) 1312/18 5.6 Middle 2 1.00 8.07 32.47 83.70	6.1 3.2 6.0 3.2	2.6
HKR HY/2011/03 2025-03-28 Mid-Ebb Sunny Sh104(N) 13:17.08 10.2 Bottom 3 1 15:13 8:00 51:50 83:30 HKR HY/2011/03 2025-03-28 Mid-Ebb Sunny SR104(N) 13:17:08 10.2 Bottom 3 2 19:16 8:07 31:84 83:30	6.0 3.3	3.2

HKR HY/2011/03 2025-93-28 Mid-Ebb Sunny SR108(V2) 13:29:25 3.7 Middle 2 1 18:93 8.06 32:52 83:00 6.0 32 HKR HY/2011/03 2025-93-28 Mid-Ebb Sunny SR108(V2) 13:29:25 3.7 Middle 2 18:98 8.06 32:51 83:00 6.0 32 HKR HY/2011/03 2025-93-28 Mid-Ebb Sunny SR108(V2) 13:29:17 6.4 Bottom 3 1 18:98 8.06 32:01 84:00 6.0 32 HKR HY/2011/03 2025-93-28 Mid-Ebb Sunny CS2(A) 11:20:58 1.0 Surface 1 1 19:32 8.07 32:37 83:40 6.0 32 HKR HY/2011/03 2025-93-28 Mid-Ebb Sunny CS2(A) 11:20:38 1.0 Surface 1 19:03 8.07 31:98 82:60 6.0 3 HKIR </th <th>$\begin{array}{cccccccccccccccccccccccccccccccccccc$</th>	$\begin{array}{cccccccccccccccccccccccccccccccccccc$
HKR HY/2011/03 2025-03-28 Mid-Ebb Sunny Sh108[N2] 13.28:46 6.4 Bottom 3 1 18.98 8.06 32.04 84.10 6.1 3 HKIR HY/2011/03 2025-03-28 Mid-Ebb Sunny Sh108[N2] 13.29:17 6.4 Bottom 3 2 19.00 8.06 32.07 83.40 6.0 33 HKIR HY/2011/03 2025-03-28 Mid-Ebb Sunny CS2(A) 11:20:58 1.0 Surface 1 1 19.32 8.07 32.37 83.40 6.0 33 HKIR HY/2011/03 2025-03-28 Mid-Ebb Sunny CS2(A) 11:20:48 1.0 Midele 2 1 19.03 8.07 31.99 83.10 6.0 33 HKIR HY/2011/03 2025-03-28 Mid-Ebb Sunny CS2(A) 11:20:37 S.2 Bottom 3 1 19.09 8.07 32.35 82.40 6.0 33	$\begin{array}{cccccccccccccccccccccccccccccccccccc$
HKIR HY/2011/03 2025-03-28 Mid-Ebb Sunny CS2(A) 11:20:58 1.0 Surface 1 19:32 8.07 32.37 83.40 6.0 32 HKIR HY/2011/03 2025-03-28 Mid-Ebb Sunny CS2(A) 11:20:48 3.1 Middel 2 19:29 8.07 31:99 83:10 6.0 32 HKIR HY/2011/03 2025:03:28 Mid-Ebb Sunny CS2(A) 11:20:48 3.1 Middel 2 1 19:03 8.07 31:99 83:10 6.0 32 HKIR HY/2011/03 2025:03:28 Mid-Ebb Sunny CS2(A) 11:20:37 5.2 Bottom 3 1 19:09 8.07 32.47 82.40 6.0 3 HKIR HY/2011/03 2025:03:28 Mid-Ebb Sunny CS2(A) 11:20:37 5.2 Bottom 3 2 19:02 8.07 32.47 82.40 6.0 3 HKIR	2 2.7 3 3.5 3 2.7 2 3.8 3 4.2 2 2.8 1 2.6 1 2.8 2 3.0 1 2.8 1 2.8 1 3.1 2 3.0 1 3.4
HKR HY/2011/03 2025-03-28 Mid-Ebb Sunny CS2(A) 11:12:0-8 1.0 Surface 1 2 19:29 8.08 32:35 82:00 6.0 32 HKR HY/2011/03 2025-03-28 Mid-Ebb Sunny CS2(A) 11:20:48 3.1 Middle 2 1 19:03 8.07 31:98 82:06 6.0 32 HKR HY/2011/03 2025-03-28 Mid-Ebb Sunny CS2(A) 11:20:37 S.2 Bottom 3 1 19:09 8.07 32:49 82:40 6.0 32 HKR HY/2011/03 2025-03:28 Mid-Ebb Sunny CS2(A) 11:21:75 2.8 Bottom 3 2 19:02 8:07 32:35 82:30 6:0 32 HKR HY/2011/03 2025-03:28 Mid-Ebb Sunny CS(M)15 12:58:01 1.0 Surface 1 2 19:44 8:02 31:85 89:80 6:0 32 <	2 35 3 2.7 2 3.8 2 3.8 2 2.8 1 2.6 1 2.8 2 2.8 1 2.8 2 3.1 2 3.0 1 2.8 1 3.4
HKIR HY/2011/03 2025-03-28 Mid-Ebb Summy CSI/A 112/15 3.1 Middle 2 19.01 8.07 31.98 82.60 6.0 3 HKIR HY/2011/03 2025-03-28 Mid-Ebb Sumny CSI/A 11120:37 5.2 Bottom 3 1 19.09 8.07 32.45 82.40 6.0 3 HKIR HY/2011/03 2025-03.28 Mid-Ebb Sumny CSI/A 1121:07 5.2 Bottom 3 2 19.02 8.07 32.35 82.30 6.0 3 HKIR HY/2011/03 2025-03.28 Mid-Ebb Sumny CSI/M15 12.57:19 1.0 Surface 1 1 19.37 8.01 31.72 89.60 6.0 3 HKIR HY/2011/03 2025-03-28 Mid-Ebb Sumny CSI/M15 12.57:47 5.8 Middle 2 19.44 8.02 31.89 89.60 6.0 3 HKIR <	2 3.8 2 3.8 3 4.2 2 2.8 1 2.6 1 2.8 2 3.1 2 3.0 1 2.8 2 3.1 2 3.0 1 3.4
HKIR HY/2011/03 2025-03-28 Mid-Ebb Summy CSI/A) 112:107 5.2 Bottom 3 2 19:02 8.07 32.35 82.30 6.0 3 HKIR HY/2011/03 2025-03-28 Mid-Ebb Summy CSI/M15 12:57:19 1.0 Surface 1 19:02 8.07 32.35 82.30 6.0 3 HKIR HY/2011/03 2025-03-28 Mid-Ebb Summy CSI/M15 12:57:19 1.0 Surface 1 19:37 8.01 32.32 89:60 6.0 3 HKIR HY/2011/03 2025-03-28 Mid-Ebb Summy CSI/M15 12:57:74 5.8 Middle 2 1 19:17 8.01 32.32 89:20 6.0 3 HKIR HY/2011/03 2025-03-28 Mid-Ebb Summy CSI/M15 12:57:47 5.8 Middle 2 19:19 8.01 32.36 89:20 6.0 3 HKIR HY/2011/	3 4.2 2 2.8 1 2.6 1 2.8 2 2.6 1 2.8 2 3.1 2 3.0 1 2.8 1 2.8 2 3.1 2 3.0 1 2.8 1 3.4
HKIR HY/2011/03 2025-03-28 Mid-Ebb Sunny CS(M/I)5 12:58:01 1.0 Surface 1 2 19.44 8.02 31.85 89.09 6.0 3 HKIR HY/2011/03 2025-03-28 Mid-Ebb Sunny CS(MI)5 12:57:04 5.8 Middel 2 1 19.17 8.01 32:23 89.50 6.0 3 HKIR HY/2011/03 2025-03-28 Mid-Ebb Sunny CS(MI)5 12:57:74 5.8 Middel 2 1 19.17 8.01 32:23 89.50 6.0 3 HKIR HY/2011/03 2025-03-28 Mid-Ebb Sunny CS(MI)5 12:57:29 10.6 Bottom 3 1 19.15 8.01 32.26 89.20 6.0 3 HKIR HY/2011/03 2025-03-28 Mid-Ebo Sunny CS(MI)5 12:57:29 10.6 Bottom 3 2 19.16 8.01 32.26 89.20 6.0 3	1 2.6 1 2.8 2 2.6 1 2.8 2 3.1 2 3.0 1 2.8 1 3.4
HKIR HY/2011/03 2025-03-28 Mid-Ebb Summy CS(MP)5 12:57:47 5.8 Middle 2 19:19 8.01 32:33 89:20 6.0 3 HKIR HY/2011/03 2025-03-28 Mid-Ebb Summy CS(MP)5 12:56:47 10.6 Bottom 3 1 19:15 8.01 32:33 89:20 6.0 3 HKIR HY/2011/03 2025-03:28 Mid-Ebb Summy CS(MP)5 12:57:29 10.6 Bottom 3 2 19:16 8.01 32:31 88:80 5.9 3 HKIR HY/2011/03 2025-03:28 Mid-Flood Cloudy 155 06:42:32 1.0 Surface 1 1 19:29 8.02 31.57 93:80 6.3 3 HKIR HY/2011/03 2025-03:28 Mid-Flood Cloudy 155 06:43:38 1.0 Surface 1 1 19:29 8.02 31.57 93:80 6.3 3	2 2.6 1 2.8 2 3.1 2 3.0 1 2.8 1 3.4
HKR HY/2011/03 2025-03-28 Mid-Bod Sunny CS(Mf)5 12:57:29 10.6 Bottom 3 2 19:16 8.01 3:23:1 8.80 5.9 3 HKIR HY/2011/03 2025-03-28 Mid-Flood Cloudy 155 06:42:52 1.0 Surface 1 19:29 8.02 31.57 93:80 6.3 3 HKIR HY/2011/03 2025-03-28 Mid-Flood Cloudy 155 06:42:52 1.0 Surface 1 1 19:29 8.02 31.57 93:80 6.3 3 HKIR HY/2011/03 2025-03-28 Mid-Flood Cloudy 155 06:43:38 1.0 Surface 1 2 19.41 8.03 31.57 93:80 6.3 3	2 3.1 2 3.0 1 2.8 1 3.4
HKLR HY/2011/03 2025-03-28 Mid-Flood Cloudy IS5 06:43:38 1.0 Surface 1 2 19.41 8.03 31.71 94.20 6.3 33	1 2.8 1 3.4
HV/D HV/2011/02 2025-02-29 Mid-Elood Cloudy ICE 06:42:22 4.2 Mid-Blood 2 40.42 0.02 22.46 0.02 22.46 0.02 22.46	
	.3 2.7
HKLR HY/2011/03 2025-03-28 Mid-Flood Cloudy ISS 06:42:15 7.6 Bottom 3 1 19:15 8.02 32:21 92:30 6.2 33	
HKLR HY/2011/03 2025-03-28 Mid-Flood Cloudy IS(Mf)6 06:32:56 1.0 Surface 1 19.31 8.06 31.65 91.30 6.1 33	1 3.1 2 3.1
	1 2.6
HKLR HY/2011/03 2025-03-28 Mid-Flood Cloudy 157 06:22:12 1.0 Surface 1 1 1 19.37 8.04 31.55 91.20 6.1 3	.2 2.9
HKLR HY/2011/03 2025-03-28 Mid-Flood Cloudy IS7 06:21:47 2.0 Bottom 3 1 19:17 8.03 31.75 91.10 6.1 3	2 3.4 2 3.6
HKLR HY/2011/03 2025-03-28 Mid-Flood Cloudy IS8(N) 05:53:25 1.0 Surface 1 1 19.49 8.02 31.60 91.10 6.1 33	2 3.1 2 3.7
	2 3.3 2 3.5
HKLR HY/2011/03 2025-03-28 Mid-Flood Cloudy IS(Mf)9 06:12:16 1.0 Surface 1 19.40 8.06 31.57 91.70 6.2 33	3 3.7 3 2.6
HKLR HY/2011/03 2025-03-28 Mid-Flood Cloudy IS(MF)9 06:12:39 1.0 Surface 1 2 19.42 8.06 31.56 91.70 6.2 3	3 3.1 3 2.8
HKLR HY/2011/03 2025-03-28 Mid-Flood Cloudy IS(Mf)9 06:12:28 2.6 Bottom 3 2 19.35 8.06 31.84 91.60 6.2 33	3 2.2 1 3.2
HKLR HY/2011/03 2025-03-28 Mid-Flood Cloudy IS10(N) 06:13:48 1.0 Surface 1 2 19:30 8.08 32:53 84.10 6.1 33	2 2.9 2 3.2
HKLR HY/2011/03 2025-03-28 Mid-Flood Cloudy I510(N) 06:13:37 4.5 Middle 2 2 19.33 8.07 32.50 83.90 6.1 33	2 3.2 1 3.8 2 2.7
HKLR HY/2011/03 2025-03-28 Mid-Flood Cloudy IS10(N) 06:13:26 8.0 Bottom 3 2 19:30 8.07 32.05 84:30 6.1 3	.1 2.9
HKLR HY/2011/03 2025-03-28 Mid-Flood Cloudy SR3(N) 06:56:01 1.0 Surface 1 2 19.17 8.02 31.63 92.30 6.2 33	2 3.2 3 2.6
HKLR HY/2011/03 2025-03-28 Mid-Flood Cloudy SR3(N) 06:55:42 2.2 Bottom 3 2 19.36 8.03 31.78 91.60 6.1 3	2 3.4 3 3.9
	2 2.7 2 3.8
	3 2.4 3 2.9
HKLR HY/2011/03 2025-03-28 Mid-Flood Cloudy SR5(N) 06:22:36 1 Surface 1 19.24 8.08 32.51 83.80 6.1 33	2 3.7 2 2.5
HKLR HY/2011/03 2025-03-28 Mid-Flood Cloudy SR5(N) 06:22:25 4.5 Middle 2 1 19.01 8.07 32.44 83.40 6.1 33	3 2.8 3 4.1
HKLR HY/2011/03 2025-03-28 Mid-Flood Cloudy SR5(N) 06:22:15 8.0 Bottom 3 1 19.03 8.07 31.99 83.40 6.1 3	3 3.9 3 4.6
HKLR HY/2011/03 2025-03-28 Mid-Flood Cloudy SR10A(N) 05:21:56 1 Surface 1 19.28 8.08 32.38 84.00 6.1 33	.2 3.6
HKLR HY/2011/03 2025-03-28 Mid-Flood Cloudy SR10A(N) 05:21:44 5.7 Middle 2 1 19:28 8.07 31.99 83.70 6.1 33	3 3.6 3 3.5
HKLR HY/2011/03 2025-03-28 Mid-Flood Cloudy SR10A(N) 05:21:33 10.4 Bottom 3 1 19.24 8.08 32.47 83.30 6.0 33	3 4.2 2 5.1
HKLR HY/2011/03 2025-03-28 Mid-Flood Cloudy SR10B(N2) 05:11:11 1.0 Surface 1 19.32 8.07 31.92 84.20 6.1 33	3 4.4 3 4.0
HKR HY/2011/03 2025-03-28 Mid-Flood Cloudy SR108[N2] 05:11:51 1.0 Surface 1 2 19:33 8.06 31:91 8.370 6.1 32 HKR HY/2011/03 2025-03-28 Mid-Flood Cloudy SR108[N2] 05:10:59 3.8 Middle 2 1 19:32 8.06 32.42 8.380 6.1 32	4 4.7 3 3.8
HKLR HY/2011/03 2025-03-28 Mid-Flood Cloudy SR10B(N2) 05:11:41 3.8 Middle 2 2 19.33 8.06 32.36 82.50 6.0 33	4 4.1 3 3.2
HKLR HY/2011/03 2025-03-28 Mid-Flood Cloudy SR10B(N2) 05:11:24 6.6 Bottom 3 2 19.26 8.06 32.33 82.50 6.0 33	4 3.4 2 3.7
HKLR HY/2011/03 2025-03-28 Mid-Flood Cloudy CS2(A) 07:11:38 1 Surface 1 2 19:30 8.08 31.98 83.80 6.1 33	2 4.2 2 4.3
HKLR HY/2011/03 2025-03-28 Mid-Flood Cloudy CS2(A) 07:11:26 3.1 Middle 2 2 19:30 8.07 32.45 83:40 6.1 33	.2 4.0
HKLR HY/2011/03 2025-03-28 Mid-Flood Cloudy CS2(A) 07:11:19 5.2 Bottom 3 2 19.29 8.08 32.49 83.30 6.1 3	2 4.6 3 4.6
HKLR HY/2011/03 2025-03-28 Mid-Flood Cloudy CS(Mf)5 05:16:26 1.0 Surface 1 19:36 8.05 31:57 92:50 6.2 33 HKLR HY/2011/03 2025-03-28 Mid-Flood Cloudy CS(Mf)5 05:16:26 1.0 Surface 1 1 19:36 8.05 31:57 92:50 6.2 33 HKLR HY/2011/03 2025-03-28 Mid-Flood Cloudy CS(Mf)5 05:17:23 1.0 Surface 1 2 19:19 8.08 31:52 94:10 6.3 33	3 3.5
HKLR HV/2011/03 2025-03-28 Mid-Flood Cloudy CS(Mf)5 05:16:56 5.9 Middle 2 2 1 19.32 8.06 32.22 93.60 6.2 3	3 2.8 3 3.0
HKLR HY/2011/03 2025-03-28 Mid-Flood Cloudy CS(Mf)5 05:16:43 10.8 Bottom 3 2 19.09 8.05 32.24 92.30 6.2 33	3 2.8 3 2.7
HKLR HY/2011/03 2025-03-31 Mid-Ebb Sunny IS5 13:00:58 1.0 Surface 1 1 19:39 8.00 32:64 91:30 6.1 33 HKLR HY/2011/03 2025-03-31 Mid-Ebb Sunny IS5 13:01:45 1.0 Surface 1 2 19:39 8.00 32:71 90:70 6.1 33	2 3.3 2 2.6
HKLR HY/2011/03 2025-03-31 Mid-Ebb Sunny IS5 13:00:47 4.1 Middle 2 1 19:36 7.99 33:15 91:00 6.1 33	2 2.4 2 3.2
HKLR HY/2011/03 2025-03-31 Mid-Ebb Sunny IS5 13:00:31 7.2 Bottom 3 1 19.41 8.00 33.14 91.00 6.1 3	2 2.4 2.5
HKLR HY/2011/03 2025-03-31 Mid-Ebb Sunny IS[Mf]6 13:11:34 1.0 Surface 1 19.35 8.00 32.63 92.00 6.2 33	.0 2.2
HKLR HY/2011/03 2025-03-31 Mid-Ebb Sunny IS(Mf)6 13:11:17 2.0 Bottom 3 1 19.32 8.00 32.78 91.90 6.2 3	0 2.3 0 2.8 1 3.6
HKLR HY/2011/03 2025-03-31 Mid-Ebb Sunny 157 13:23:24 1.0 Surface 1 1 1 19:41 8.04 32.74 91:30 6.1 3	.3 1.6
	3 2.1
HKLR HY/2011/03 2025-03-31 Mid-Ebb Sunny IS8(N) 13:53:19 1.0 Surface 1 1 1 19.35 8.00 32.71 91.70 6.2 3	3 1.7 0 5.0
	0 4.3
HKLR HY/2011/03 2025-03-31 Mid-Ebb Sunny IS8(N) 13:53:31 2.6 Bottom 3 2 19.25 8.00 32.94 91.80 6.2 33 HKLR HY/2011/03 2025-03-31 Mid-Ebb Sunny IS(Mfj9 13:32:08 1.0 Surface 1 1 19.39 8.00 32:59 92.10 6.2 33	0 3.6 1 2.9
HKLR HY/2011/03 2025-03-31 Mid-Ebb Sunny IS(Mf)9 13:32:47 1.0 Surface 1 2 19.38 8.00 32.64 91.90 6.2 33	2 3.8 1 3.8
HKLR HY/2011/03 2025-03-31 Mid-Ebb Sunny IS(Mf)9 13:32:23 2.6 Bottom 3 2 19:33 7.99 32.80 91.80 6.2 3	2 3.5 0 2.6
HKLR HY/2011/03 2025-03-31 Mid-Ebb Sunny IS10(N) 13:47:00 1.0 Surface 1 2 19:13 8.04 33.42 85.10 6.1 3	0 3.5
HKLR HY/2011/03 2025-03-31 Mid-Ebb Sunny IS10(N) 13:46:45 4.4 Middle 2 2 18.87 8.04 33:36 84:90 6.1 33	.0 3.4
HKLR HY/2011/03 2025-03-31 Mid-Ebb Sunny IS10(N) 13:46:37 7.8 Bottom 3 2 18.95 8.04 32:73 84.50 6.1 3	
HKLR HY/2011/03 2025-03-31 Mid-Ebb Sunny SR3(N) 12:51:36 1.0 Surface 1 2 19.09 8.01 32.50 91.90 6.2 33	3 2.0 2 3.0
HKLR HY/2011/03 2025-03-31 Mid-Ebb Sunny SR3(N) 12:51:21 2.2 Bottom 3 2 19.28 8.02 32.65 91.20 6.1 3	
HKLR HY/2011/03 2025-03-31 Mid-Ebb Sunny SR4(N3) 13:44:26 1.0 Surface 1 2 19:31 7.97 32:58 91:00 6.1 3	2 3.0 1 2.4
HKLR HY/2011/03 2025-03-31 Mid-Ebb Sunny SR4[N3] 13:43:35 2.6 Bottom 3 1 19.17 7.97 32.82 90.60 6.1 3	1 2.2 1 2.1
	.9 3.2
HKLR HY/2011/03 2025-03-31 Mid-Ebb Sunny SR5(N) 13:36:07 4.4 Middle 2 1 19:09 8.04 33:42 84:60 6.1 2	9 2.7 0 2.8
	9 1.4

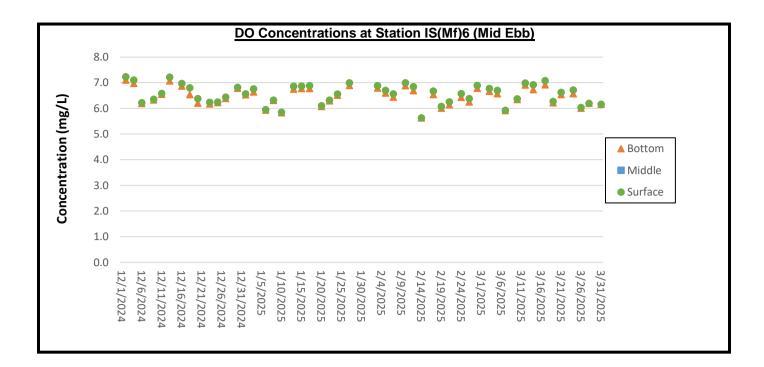
Mat Mat <th>Destant</th> <th>144-14-</th> <th></th> <th>71.4.</th> <th>Marchen Condition</th> <th>Ca-41</th> <th>T1</th> <th>Denth m</th> <th>1</th> <th></th> <th>Deallaste</th> <th>T *C</th> <th></th> <th>C-II-II-II-II-II-II-II-II-II-II-II-II-II</th> <th>DO //</th> <th>D0 //</th> <th>Toold diam AtT 1</th> <th><u> </u></th>	Destant	144-14-		71.4.	Marchen Condition	Ca-41	T 1	Denth m	1		Deallaste	T *C		C-II-II-II-II-II-II-II-II-II-II-II-II-II	DO //	D0 //	Toold diam AtT 1	<u> </u>
mix symple Symple Symple Symple	HKIR	HY/2011/03	Date (yyyy-mm-dd) 2025-03-31	Mid-Ebb	Weather Condition	SR5(N)	Time 13:36:24	Depth, m	Level	Level_Code	Replicate 2	Temperature, °C	pH 8.03	Salinity, ppt	DO, %	DO, mg/L 6.1	Turbidity, NTU	SS, mg/L
mode mode <t< td=""><td></td><td></td><td></td><td></td><td></td><td></td><td></td><td></td><td></td><td></td><td></td><td></td><td></td><td></td><td></td><td></td><td></td><td></td></t<>																		
								1.0		1	2							
100 10000	HKLR	HY/2011/03	2025-03-31	Mid-Ebb		SR10A(N)	14:38:33	5.5	Middle	2	1	18.72	8.03	33.41	84.50	6.1	2.9	1.8
mode Control Contro Contro Contro Contro Contro <																		
Image Subble Subble<							2							02.00				
image box box box </td <td></td> <td></td> <td></td> <td></td> <td></td> <td></td> <td></td> <td></td> <td></td> <td>,</td> <td>-</td> <td></td> <td></td> <td></td> <td></td> <td></td> <td></td> <td></td>										,	-							
me											1							
min mix Max Max <td></td> <td>1</td> <td></td> <td></td> <td></td> <td></td> <td></td> <td></td> <td></td>											1							
min min <thmin< th=""> <thmin< th=""> <thmin< th=""></thmin<></thmin<></thmin<>																		
····································	HKLR	HY/2011/03	2025-03-31	Mid-Ebb		SR10B(N2)	14:48:33	6.6	Bottom	3	1	18.75	8.08	33.32	83.70	6.0	3.0	1.9
••••••••••••••••••••••••••••••••••••		HY/2011/03		Mid-Ebb	Sunny			6.6		3	2							
mod mod <td></td> <td>HY/2011/03</td> <td></td> <td></td> <td>Sunny</td> <td>CS2(A)</td> <td>12:41:49</td> <td>1.0</td> <td>Surface</td> <td></td> <td></td> <td></td> <td></td> <td></td> <td></td> <td></td> <td></td> <td></td>		HY/2011/03			Sunny	CS2(A)	12:41:49	1.0	Surface									
mi mi bis bis bis bis bis <td></td> <td></td> <td></td> <td></td> <td></td> <td>CS2(A)</td> <td></td> <td></td> <td></td> <td>-</td> <td></td> <td></td> <td></td> <td></td> <td></td> <td></td> <td></td> <td></td>						CS2(A)				-								
mi mym Norm No																		
mm													8.04			6.1		2.2
im mean bord													8.04					
No.1 No.2 No.2 <thno.2< th=""> No.2 No.2 <thn< td=""><td></td><td></td><td></td><td></td><td></td><td></td><td></td><td></td><td></td><td></td><td></td><td></td><td></td><td></td><td></td><td></td><td></td><td></td></thn<></thno.2<>																		
max max <td></td> <td></td> <td></td> <td></td> <td></td> <td></td> <td></td> <td></td> <td></td> <td>-</td> <td>-</td> <td></td> <td></td> <td></td> <td></td> <td></td> <td></td> <td></td>										-	-							
maxmaxmaxMatch											-							
mail mail <th< td=""><td></td><td>HY/2011/03</td><td>2025-03-31</td><td>Mid-Ebb</td><td></td><td>CS(Mf)5</td><td></td><td>5.7</td><td>Middle</td><td>2</td><td>2</td><td></td><td></td><td></td><td></td><td></td><td></td><td></td></th<>		HY/2011/03	2025-03-31	Mid-Ebb		CS(Mf)5		5.7	Middle	2	2							
NAM PORE POR POR <td>HKLR</td> <td>HY/2011/03</td> <td>2025-03-31</td> <td>Mid-Ebb</td> <td></td> <td>CS(Mf)5</td> <td>14:40:45</td> <td>10.4</td> <td>Bottom</td> <td>3</td> <td>1</td> <td>19.10</td> <td>8.00</td> <td>33.18</td> <td>88.40</td> <td>5.9</td> <td>3.0</td> <td>2.1</td>	HKLR	HY/2011/03	2025-03-31	Mid-Ebb		CS(Mf)5	14:40:45	10.4	Bottom	3	1	19.10	8.00	33.18	88.40	5.9	3.0	2.1
me me< m				Mid-Ebb		CS(Mf)5		10.4	Bottom	3	2		8.00					
NMA NMA <td></td> <td></td> <td></td> <td></td> <td></td> <td></td> <td></td> <td></td> <td></td> <td>1</td> <td>1</td> <td></td> <td></td> <td></td> <td></td> <td></td> <td></td> <td></td>										1	1							
NEM PRODUCT PROPER PROP PROPER PROPER PROPER PROPER										-	-							
NBM PROBLING Description Solution 1 Normal 1 1 100 30.80 90.80 6.0 10.0										2	1					6.2	3.0	
NME NVELLION 2000000 1000000 1000000000000000000000000000000000000										2	2							
NML PMPUID 202-09-31. MAFEGE Free Suffee 1 1 198-05 4.00 3.24 9.07 6.1 1.31 3.55 NULL PV21102 202-031. MAFEGE Free 60.07 6.1 1.31 1.55 NULL PV21102 202-031. MAFEGE Free 6.0 1.2 1.20<										3	2							
NHX NY23129 2025033 Mefrag Frag SMM Gall J SA J SA J SA J SA J SA SA SA	-									1	1							
NEU POSE 000 Defend Defend <thdefend< th=""> Defend <thdefend< th=""> <thdefend< th=""> <thdefend< th=""></thdefend<></thdefend<></thdefend<></thdefend<>										-	-							
NEX PAYZALAG Description Description <thdescription< th=""> <thdescription< th=""> <thdescrip< td=""><td></td><td></td><td></td><td>Mid-Flood</td><td>Fine</td><td></td><td></td><td>2.2</td><td></td><td>-</td><td>-</td><td>19.34</td><td>7.99</td><td>32.79</td><td>89.90</td><td></td><td></td><td>2.6</td></thdescrip<></thdescription<></thdescription<>				Mid-Flood	Fine			2.2		-	-	19.34	7.99	32.79	89.90			2.6
NHX NY/31103 2025031 MeFma Fma 07 06/232 1.0 Safes 1.0 9.323 8.65 8.25 8.05 8.10 8.11 <				Mid-Flood					Bottom									
NRA NY201103 S250-331 MedRed Free To 0213 2.0 8100 3 2.0 81.00 <td></td> <td></td> <td></td> <td></td> <td>Fine</td> <td></td>					Fine													
HERE WORDLOW WORDSON 2000 Marked Free BP Description BAD																		
NUM. NY/201/03 2052-031 MefAdod Friee BRNI 073327 1.0 Surface 1 1.944 8.02 1.250 1.90 6.2 3.00 1.29 MRA MY/201/03 2052-03.1 MefAdod Friee 0.80 0.7332 1.0 Setter 1 1.914 8.01 1.238 9.10 6.2 3.00 3.0 3.00 3.00 3.00 6.1 3.00 6.1 3.00 6.2 3.00 6.1 3.00 6.2 3.00 6.1 3.00 6.2 3.00 6.1 3.00 6.2 3.00 6.1 3.00 6.2 3.00 6.1 3.00 6.1 3.00 6.0 3.00 6.0 3.00 6.0 3.00 6.0 3.00 6.0 3.00 6.0 3.00 6.0 3.00 6.0 3.00 6.0 3.00 6.0 3.00 6.0 3.00 6.0 3.00 6.0 3.00 6.0 3.00 6																		
HKB HY72L1/B 2058-33. Me4/ex Fire SB(N) 07:33.8 1.0 Series 1 2 1.9.7 8.0 1.2.8 9.10 6.2 3.0 3.0 HKB HY72L1/D 2055-31.1 Me4/ex Fire 5.00 1.0 Series 1.0										•	-							
NR.B VY2D1/03 205-03.1 MeHedo Fine SBN 0733.7 3.0 Betton 3 1 1937 8.0 12.83 9.20 6.1 3.1 2.1 MR.B MY201/03 2025 0.31 MeHedo Fine SMN 0.310 1.0 Series 1 1.0			2025-03-31															
HRAB HY72D1/D 202549-31 MdFree Fine SNM 673.3 A.D Better J.2 Better B.2 B.2<																		
HER. PMC011/00 2025-03-11 MeHood Free SIMMP 60:13 Sorface 1 1 12.92 6.00 22.42 6.00 6.11 3.11 2.42 HKR. MY/2011/0 2025-03.11 MeFrod Free SIMMP 611.3 1.0 Sorface 1 1.0 1.00 8.00 8.00 8.01 8.01 8.00 6.01 8.11 8.11 2.1 MER MY/2011/03 2025-03.11 MeFrod Free S1010 821.31 1.0 Sorface 1.0 2.1 1.80 8.00 8.33 8.50 6.1 3.1 2.1 HKR MY/2011/03 2025-03.11 MeFrod Free S1010 821.28 4.5 Medre 2.0 1.83.01 6.00 3.31.1 8.50 6.1 3.1 2.1 HKR MY/2011/03 2025-03.11 MeFrod Free S3010 821.2 8.00 8.01 8.01 8.01 8.01 8.01 </td <td></td>																		
HRA HY/2011/03 2022-00-31 MeHod Free 6.0MF9 00:11 2.6 Bottom 3 1 10:00 8.02 3.2.22 90:70 6.1 3.1 2.9 MRX MY/2011/03 2022-00-31 MeHod Free GLMP 00:11 2.5 Bottom 3 2 10:00 6.02 3.2.48 9.50 6.1 3.1 3.1 MRX MY/2011/03 2022-00-31 MeHod Free S10/10 82.00 4.5 Medde 2 1 18.80 8.03 33.31 83.00 6.0 3.1 2.1 MRX MY/2011/03 2022-05-31 MeHodo Free S10/10 00.211 10.0 6.00 6.01 3.1 2.1 13.0 2.1 14.0 14.00 2.00 3.1 14.0 14.00 2.0 13.0 2.1 14.0 14.0 14.0 14.0 14.0 14.0 14.0 14.0 14.0 14.0 14.0											1							
HRA HY/2011/03 2022-00-31 MeHod Free 6.0MF9 00:11 2.6 Bottom 3 1 10:00 8.02 3.2.22 90:70 6.1 3.1 2.9 MRX MY/2011/03 2022-00-31 MeHod Free GLMP 00:11 2.5 Bottom 3 2 10:00 6.02 3.2.48 9.50 6.1 3.1 3.1 MRX MY/2011/03 2022-00-31 MeHod Free S10/10 82.00 4.5 Medde 2 1 18.80 8.03 33.31 83.00 6.0 3.1 2.1 MRX MY/2011/03 2022-05-31 MeHodo Free S10/10 00.211 10.0 6.00 6.01 3.1 2.1 13.0 2.1 14.0 14.00 2.00 3.1 14.0 14.00 2.0 13.0 2.1 14.0 14.0 14.0 14.0 14.0 14.0 14.0 14.0 14.0 14.0 14.0	HKLR	HY/2011/03	2025-03-31	Mid-Flood	Fine	IS(Mf)9	08:13:23		Surface	1	2				90.70	6.1	3.1	2.4
NKB WY201103 JO250-331 Mid-Flood Fine B1010 Surface 1 1 10.30 8.04 33.00 8.40 6.11 3.0 3.1 NKB WY201103 2025-03.31 Mid-Flood Fine 610(N) 062:128 4.0 Modes 2 1 8.80 8.03 33.31 85.00 6.1 3.1 2.1 NRA WY201103 2025-03.31 Mid-Flood Fine 610(N) 082:127 4.0 Modes 2 1.88.0 6.03 3.3.1 8.3.0 6.01 3.1.1 2.1 1.0 1.0 1.0 1.0 2.0 1.0 1.0 1.0 3.0 2.1 1.0 3.0 1.0 3.0 1.0 3.0 1.0 3.0 1.0 3.0 1.0 3.0 3.0 3.0 3.0 3.0 3.0 3.0 3.0 3.0 3.0 3.0 3.0 3.0 3.0 3.0 3.0 3.0 3.0 3				Mid-Flood														
NKB WY201/03 D025 03-31 Mid-Food Fine B1010 B62:138 1 2 18.88 6.03 33.40 84.00 6.11 3.1 2.11 NRA WY201/03 2025:03.11 Mid-Food Fine 651001 062:128 4.5 Midde 2 1 8.80 6.03 33.31 8.30 6.0 3.1 2.1 NRA WY201/03 2025:03.11 Mid-Food Fine 651001 0.6 610 3 2 1.828 6.01 3.228 8.40 6.0 1.1 3.6 MRA WY201/03 2025:03.11 Mid-Food Fine 58101 0.65314 0.0 Surface 1 1 1.923 6.00 3.257 8.90 6.0 3.2 2.2 P Nick																		
HKR. HY/2011/03 2025-03-11 Mide Pioc Fine S10(N) 0.82/20 4.5 Midde 2 1 18.80 8.03 15.33 85/0 6.1 3.1.1 2.1 NKR HY/2011/03 2025-03.31 Mid-Rod Fine S10(N) 82.20 8.0 80.30 3.33 85/0 6.0 3.1 2.1 NKR HY/2011/03 2025-03.31 Mid-Rod Fine S81(N) 0.82117 8.0 Botom 3.2 1.88.2 8.03 3.23.8 8.00 6.0 3.1 2.1 NKR HY/2011/03 2025-03.31 Mid-Flood Fine S81(N) 0.853.41 1.0 Suffee 1 1 1.930 6.0 3.21.7 8.0 6.0 3.1 2.1 NKR HY/2011/03 2025-03.31 Mid-Flood Fine S84(N) 0.852.15 2.6 Botom 3 1 1.932 8.04 3.24.4 9.10 6.2 3.0 6.1										-	-							
NKB W/2011/03 2023-03-31 Mid-Flood Fine B10(N) 082/128 4.5 Midde 2 2 18.78 8.03 13.31 83.70 6.0 31.1 2.1 HKLR HY/2011/03 2025-03-31 Mid-Flood Fine B10(N) 082:11 10. Sufface 1 11.										-	-							
INLR IV/201103 2025-03-31 Mid-Flood Fine S10/N 0.82117 0.80 0.80 1.88.1 8.03 32.88 8.00 0.51 3.1 NKR IV/201103 2025-05.31 Mid-Flood Fine S10/N 0.82117 1.00 Sufface 1.1 1.930 8.01 3.25 8.70 6.00 3.11 3.10 NKR IV/201103 2025-05.31 Mid-Flood Fine S81N 0.831.31 1.00 Sufface 1.1 1.912.0 8.00 3.21.7 8.00 3.21.7 8.00 3.21.7 8.00 3.21.7 8.00 3.21.7 8.00 3.21.7 8.00 3.21.7 8.00 3.21.7 8.00 3.21.7 8.00 3.21.7 8.00 9.00 6.0.1 3.0.1 2.2.2 8.00 3.0.1 2.2.2 8.00 3.0.1 2.2.2 8.00 3.0.1 3.2.2 8.00 3.0.1 3.0.1 3.0.1 3.0.1 3.0.1 3.0.1 3.0.1 3.0.1																6.0	3.1	
HKR HV/201103 2025-03-31 Mid-Flood Fine S10(M) 08/311 10. Sufface 1 19.30 8.01 32.50 87.0 6.0 3.1 2.7 MKR HV/201103 2025-03-31 Mid-Flood Fine S81(N 08/314 1.0 Sufface 1 1.9 30.0 32.57 87.0 6.0 3.1 2.2 MKR HV/201103 2025-03-31 Mid-Flood Fine S81(N 08/32.4 2.2 Bottom 3 1.1 2.3 8.00 32.8 9.30 6.0 3.1 3.1 3.1 3.2 8.00 3.2 8.00 6.0 3.2 3.00 6.0 3.1 <										1	-				84.60			
HKR HY/201/03 2025-03-31 Mid-Flood Fine SR1N 0.853.43 1.0 Surface 1 1 1.93.0 8.01 32.57 87.0 6.0 3.1 2.4 HKR HY/201/03 2025-03-31 Mid-Flood Fine SR1N 0.853.43 1.0 Surface 1 1.9.33 8.00 32.74 8.93.0 6.0 3.1 3.1 HKR HY/201/03 2025-03-31 Mid-Flood Fine SR4N(19 0.853.24 2.2 Bottom 3 1 1.9.32 8.04 3.244 9.13.0 6.2 3.0 2.2 HKR HY/201/03 2025-03.31 Mid-Flood Fine SR4N(19 0.80.13 2.6 Bottom 3 1 1.9.13 8.04 3.2.7 0.9.0 6.1 3.1 2.2 1.0 1.0 1.0 1.0 1.0 1.0 1.0 1.0 1.0 1.0 1.0 3.1 2.2 3.0 6.0 3.1 <			2025-03-31		Fine							18.81	8.03		83.70			
HKB HV/201/03 2025:03:31 Mid-Hood Fine \$\$83,10 055:242 22 Botton 3 1 19:23 8.00 32.74 83.30 6.00 31 31 HKB HV/201/03 2025:03:31 Mid-Hood Fine \$										1	1		8.01					
HKB HV/201/03 2025-03-11 Md-Hood Fine SR4(N) 06:32:4 22.2 Blotm 3 2 19:27 8.01 22:43 90:30 6.0 3.2 2.2 HKB HV/201/03 2025-03-31 Md-Hood Fine SR4(N) 08:02:57 1.0 Surface 1 1.9 8.04 32:44 91:30 6.2 3.0 2.4 HKB HV/201/03 2025-03-31 Md-Hood Fine SR4(N) 08:02:57 1.0 Surface 1 1.9 1.9 8.04 32:76 90:0 6.1 3.1 2.4 HKR HV/201/03 2025-03:31 Md-Hood Fine SR4(N) 08:32:0 1 Surface 1 1.9 1.8 6.0 1.3 1.2 2.4 HKR HV/201/03 2025-03:31 Md-Hood Fine SR5(N) 08:31:5 4.4 Mode 2 1 1.911 8.04 33:1 8.40 6.1 3.2	HKLR	HY/2011/03	2025-03-31	Mid-Flood	Fine	SR3(N)	08:53:43	1.0	Surface	1	2	19.30	8.01	32.57	89.70	6.0	3.2	2.7
HKR HY/201/03 2025-03-31 Mid-Fieod Fine SR4(N3) 08:02:37 1.0 Surface 1 1.0 1.02 8.04 3.2.4 91.30 6.2 3.0 2.4 HKR HY/201/03 2025-03-31 Mid-Fiood Fine SR4(N3) 08:02:15 2.6 Bottom 3 1 19.23 8.03 3.2.76 90.90 6.1 3.11 2.4 HKR HY/201/03 2025-03-31 Mid-Fiood Fine SR5(N) 08:31:28 1.5 Surface 1 1.1 19.11 8.05 3.28.1 8.00 6.1 3.2 2.4 HKR HY/201/03 2025-03-31 Mid-Fiood Fine SR5(N) 08:31:6 4.4 Middle 2 1.0 1.0 1.0 1.0 1.0 1.0 1.0 1.0 1.0 3.1 3.1 3.1 3.1 3.1 3.1 3.1 3.1 3.1 3.1 3.1 3.1 3.1 3.1				Mid-Flood														
HKR. HY/201/03 2025-03-31 Mid-Food Fine SP4(N3) 0.802:57 1.0 Surface 1 2 19.34 8.04 32.43 91.30 6.2 3.0 2.76 HKR. HY/2011/03 2025-03-31 Mid-Food Fine SP4(N3) 0.802:33 2.6 Bottom 3 1 19.23 8.03 32.76 90.30 6.1 3.1 2.4 HKR. HY/2011/03 2025-03-31 Mid-Food Fine SP5(N) 0.831.22 1 Surface 1 2 19.12 8.05 32.81 85.00 6.1 3.2 2.4 HKR. HY/2011/03 2025-03-31 Mid-Food Fine SP5(N) 0.831.51 4.4 Middle 2 1 19.13 8.04 6.1 3.2 2.7 HKR. HY/2011/03 2025-03-31 Mid-Food Fine SP5(N) 0.831.39 7.8 0.60 3 1 19.05 8.05 33.21 84.00 6.1 3.2 1.0 1 1.1 19.33 8.050 6.1 <td< td=""><td></td><td></td><td></td><td></td><td></td><td></td><td></td><td></td><td></td><td></td><td></td><td></td><td></td><td></td><td></td><td></td><td></td><td></td></td<>																		
HKLR HY/2011/03 2025-03-31 Mid-Flood Fine SR4(N3) 08:02:15 2.6 Bottom 3 1 19:23 8.03 32.76 90:30 6.1 3.1 2.9 HKLR HY/2011/03 2025-03-31 Mid-Flood Fine SR5(N) 08:31:28 1 Suffere 1 19:12 8.05 32:20 85:00 6.1 3.1 2.2 2.4 HKLR HY/2011/03 2025-03-31 Mid-Flood Fine SR5(N) 08:31:51 4.4 Middle 2 1 19:11 8.04 33:31 84:00 6.11 3.1 2.7 HKLR HY/2011/03 2025-09:31 Mid-Flood Fine SR5(N) 08:31:93 7.8 Bottom 3 1 10:05 8:05 33:22 8:4:06 6.11 2.2 1:05 8:05 33:22 8:4:06 6.11 2.2 1:05 8:05 33:24 8:5:0 6.11 2.2 1:05 Ristisisisisisisisisisisisisisisisisi																		
HKR.R HY/2011/03 2025:03:31 Mid-Flood Fine S84(N3) 08:02:39 2.6 Bottom 3 2 19:27 8.04 32:71 91:20 6.1 3.1 2.0 HKR.R HY/2011/03 2025:03:31 Mid-Flood Fine SR5(N) 08:31:26 1 Street 1 19:11 8.04 33:31 84:20 6.1 3.1 2.0 MKR HY/2011/03 2025:03:31 Mid-Flood Fine SR5(N) 08:31:51 4.4 Middle 2 1 19:11 8.04 33:31 84:10 6.1 3.1 2.2 14 HKR HY/2011/03 2025:03:31 Mid-Flood Fine SR5(N) 08:31:51 4.4 Middle 2 2 1.3 10:05 8:05 33:23 8:4:0 6.1 3.1 1.9 2:02:03:1 Mid-Flood Fine SR10(N) 07:2:07 1 Surface 1 1.9:03 8:05 3:4:1 8:0:0 6.1																		
HWIR HWIZ HWIZ <th< td=""><td></td><td></td><td></td><td></td><td></td><td></td><td></td><td></td><td></td><td></td><td></td><td></td><td></td><td></td><td></td><td></td><td></td><td></td></th<>																		
HKR HY/2011/03 2025-03-11 Mid-Flood Fine SR5(N) 03.32:02 1 Surface 1 2 19.12 8.05 32.80 85.00 6.1 3.2 2.4 HKR HY/2011/03 2025-03-31 Mid-Flood Fine SR5(N) 083:116 4.4 Middle 2 2 19.12 8.04 33.31 84.00 6.1 3.2 2.1 HKR HY/2011/03 2025-03.31 Mid-Flood Fine SR10(N) 083:106 7.8 Bottom 3 1 19.05 8.05 33.24 84.50 6.1 3.2 1.6 MKR HY/2011/03 2025-03.31 Mid-Flood Fine SR10/N(N) 77.195.6 6.0 33.42 85.30 6.1 3.0 1.4 HKR HY/2011/03 2025-03.31 Mid-Flood Fine SR10/N(N) 77.195.5 5.6 Middle 2 1 19.08 8.04 3.39 8.510 6.1 3.0 1.4 <td></td> <td></td> <td></td> <td></td> <td></td> <td></td> <td>00.02.00</td> <td></td> <td></td> <td>•</td> <td></td> <td></td> <td></td> <td></td> <td>0 0</td> <td></td> <td></td> <td></td>							00.02.00			•					0 0			
HKIR HY/2011/03 2025-03-31 Mid-Flood Fine SR5(N) 08.3116 4.4 Midele 2 1 19.11 8.04 33.11 84.20 6.1 3.1 2.7 HKIR HY/2011/03 2025-03-31 Mid-Flood Fine SR5(N) 08.31161 4.4 Midele 2 19.12 8.04 33.25 8.460 6.1 3.1 19 HKIR HY/2011/03 2025-03-31 MideFlood Fine SR10N 0.72:045 1 19.05 8.05 33.41 85.20 6.1 2.2 16 HKIR HY/2011/03 2025-03-31 MideFlood Fine SR10AN 0.72:045 1 Surface 1 19.08 8.04 33.36 84.80 6.1 3.0 1.4 HKIR HY/2011/03 2025-03.31 MideFlood Fine SR10AN 0.710:23 5.6 Middfloot 2 19.12 8.04 33.29 84.50 6.1 2.9 1.6																	3.2	
HKLR HY/2011/03 2025-03-31 MideFlood Fine SR5(N) 03:31:06 7.8 Bottom 3 1 19.02 8.04 33.23 8.40 6.1 3.12 1.1 HKLR HY/2011/03 2025-03-31 MideFlood Fine SR10M(N) 072:007 1 surface 1 1 19.33 8.05 33.24 8.50 6.1 3.2 1.6 HKLR HY/2011/03 2025-03-31 MideFlood Fine SR10M(N) 072:007 1.5 Surface 1 1 19.33 8.05 33.44 85.0 6.1 2.0 2.7 HKLR HY/2011/03 2025-03-31 MideFlood Fine SR10A(N) 07:19-48 5.6 Middle 2 2 19.11 8.04 33.36 8.80 6.1 2.02 1.6 HKLR HY/2011/03 2025-03-31 MideFlood Fine SR10A(N) 07:19:4 10.2 Bottom 3 1 19.02 8.04																6.1		
HKIR HY/2011/03 2025:03:1 Mid-Flood Fine \$\$\$\$100 7.7 Bottom 3 2 19.05 8.05 33.22 8450 6.1 3.2 1.6 MKIR HY/2011/03 2025:03:1 Mid-Flood Fine \$				Mid-Flood		SR5(N)	08:31:51	4.4										
HKLR HY/201/03 2025-03-31 Mid-Flood Fine SR10A(N) 07:2047 1 Surface 1 1 19.33 8.05 33.41 85.20 6.1 2.9 2.7 HKLR HY/201/03 2025-03-31 Mid-Flood Fine SR10A(N) 07:2045 1 Surface 1 2 19.08 8.05 33.42 85.20 6.1 3.0 1.4 HKLR HY/201/03 2025-03-31 Mid-Flood Fine SR10A(N) 07:20-35 5.6 Middle 2 19.12 8.04 33.39 85.0 6.1 2.9 1.9 HKLR HY/201/03 2025-03-31 Mid-Flood Fine SR10A(N) 07:20:2 1.0 Surface 1 1 19.07 8.04 32.94 8.50 6.1 3.0 2.4 HKLR HY/201/03 2025-03-31 Mid-Flood Fine SR10B(N) 07:10:2 1.0 Surface 1 1 19.07 8.04 32.84<														00.00				
HKIR HY/2011/03 2025-03-31 Mid-Flood Fine SR10A(N) O7:20-45 1 Surface 1 2 19.09 8.05 33.42 85.30 6.1 3.0 1.8 HKIR HY/2011/03 2025-03-31 Mid-Flood Fine SR10A(N) 07:20-35 5.6 Middle 2 1 19.08 8.04 33.36 8.400 6.1 2.9 19 HKIR HY/2011/03 2025-03-31 Mid-Flood Fine SR10A(N) 07:20-31 6.0 3.0 1.7 HKIR HY/2011/03 2025-03-31 Mid-Flood Fine SR10A(N) 07:10-21 1.0 Surface 1 1 19.07 8.04 32.94 85.20 6.1 3.0 2.4 HKIR HY/2011/03 2025-03-31 Mid-Flood Fine SR10B(N) 07:10:10 1.0 Surface 1 1.90.07 8.04 32.94 8.50 6.1 3.1 2.3 HKIR HY/201/03										•	-				84.50			
HKLR HY/2011/03 2025-03-31 MideFlood Fine SR10A(N) 07:19:58 5.6 Middle 2 1 19.08 8.04 3.33 84.00 6.1 3.0 1.4 HKLR HY/2011/03 2025-03-31 MideFlood Fine SR10A(N) 07:19:48 5.6 Middle 2 19.12 8.04 33.39 85.0 6.1 2.0 1.7 HKLR HY/2011/03 2025-03-31 MideFlood Fine SR10A(N) 07:19:24 10.2 Bottom 3 1 19.07 8.04 32.94 85.0 6.1 3.0 2.4 HKLR HY/2011/03 2025-03-31 MideFlood Fine SR10B(N) 07:10:2 1.0 Surface 1 1 19.07 8.04 2.28 8.450 6.1 3.1 2.3 HKLR HY/2011/03 2025-03-31 MideFlood Fine SR10B(N) 07:10:52 3.8 Middfloot 1 19.07 8.04 3.2.6				Mid-Flood														
HKLR HY/2011/03 2025-03-31 MideFlood Fine SR10A(N) 07-20-35 5 Mide 2 2 19.12 8.04 33.39 85.10 6.1 2.9 19 HKR HY/2011/03 2025-03-31 MideFlood Fine SR10A(N) 07:19:44 10.2 Bottom 3 1 19.06 8.04 32.99 8.64 32.99 8.64 32.99 8.64 32.94 8.5:0 6.1 2.9 2.6 HKLR HY/2011/03 2025-03-31 MideFlood Fine SR100R(N) 07:10:22 1.0 Surface 1 1 19.07 8.05 33.20 8.5:0 6.1 3.1 2.4 HKLR HY/2011/03 2025-03-31 MideFlood Fine SR100R(N) 07:10:22 3.8 Middle 2 1 19.07 8.04 32.84 8.450 6.1 3.1 2.3 HKLR HY/2011/03 2025-03-31 MideFlood Fine SR100R(N)																		
HKR HY/2011/03 2025-03-31 MideFlood Fine SR10A(N) 07:19:44 10.2 Bottom 3 1 19.08 8.04 3.2.99 8.450 6.0 3.0 1.7 HKR HY/2011/03 2025-03-31 MideFlood Fine SR10A(N) 07:20:18 10.2 Bottom 3 2 19.09 8.04 32.94 85:00 6.1 3.0 2.4 HKR HY/2011/03 2025-03.31 MideFlood Fine SR10B(N) 07:10:22 1.0 Surface 1 19.07 8.04 32.28 8.8:0 6.1 3.1 2.3 HKR HY/2011/03 2025-03.31 MideFlood Fine SR10B(N) 07:10:52 3.8 Middle 2 1 19.07 8.04 32.28 8.4:00 6.1 3.1 2.3 HKR HY/2011/03 2025-03.31 MideFlood Fine SR10B(N) 07:05:42 6.6 Bottom 3 1 19.03 8.05																		
HKIR HY/2011/03 2025-03-31 Mid-Flood Fine SR108(N) 07:20:12 10.2 Bottom 3 2 19.09 8.04 32.94 8.50 6.1 2.9 2.6 HKIR HY/2011/03 2025-03-31 Mid-Flood Fine SR108(N) 07:10:22 1.0 Surface 1 1 19.07 8.05 33.30 85.20 6.1 3.1 2.4 HKIR HY/2011/03 2025-03-31 Mid-Flood Fine SR108(N2) 07:10:22 3.8 Middle 2 1 19.07 8.04 32.24 8.450 6.1 3.1 2.3 HKIR HY/2011/03 2025-03-31 Mid-Flood Fine SR108(N2) 07:0452 3.8 Middle 2 19.07 8.04 32.48 8.450 6.1 3.1 2.6 HKIR HY/2011/03 2025-03-31 Mid-Flood Fine SR108(N2) 07:03-24 6.6 Bottom 3 1 19.03 8.05																		
HKLR HY/2011/03 2025-03-31 Mid-Flood Fine SR10B(N2) 07:10:22 1.0 Surface 1 1 19.07 8.05 33.27 8.20 6.1 3.00 2.4 HKLR HY/2011/03 2025-03-31 Mid-Flood Fine SR10B(N2) 07:10:12 1.0 Surface 1 2 19.07 8.05 6.1 3.10 2.24 HKLR HY/2011/03 2025-03-31 Mid-Flood Fine SR10B(N2) 07:10:52 3.8 Middle 2 2 19.07 8.04 3.28 8.400 6.1 3.1 2.25 HKLR HY/2011/03 2025-03-31 Mid-Flood Fine SR10B(N2) 07:10:24 3.8 Middle 1 19.03 8.05 3.33 8.450 6.1 3.1 2.26 HKLR HY/2011/03 2025-03-31 Mid-Flood Fine CS1(A) 0925:24 1.1 Surface 1 1.8.01 8.04 3.2.6 8.400 6.0 <td></td> <td>, ====, ==</td> <td>2025-03-31</td> <td></td> <td></td> <td></td> <td></td> <td></td> <td></td> <td>•</td> <td></td> <td></td> <td></td> <td></td> <td></td> <td></td> <td></td> <td></td>		, ====, ==	2025-03-31							•								
HKIR HY/201/03 2025-03-31 Mid-Flood Fine SR10B(N2) 07:11:02 1.0 Surface 1 2 19:10 8.05 33:30 85:30 6.1 3.1 2.4 HKIR HY/201/03 2025-03:31 Mid-Flood Fine SR10B(N2) 07:10:10 3.8 Middle 2 1 19:07 8.04 32.88 84:00 6.1 3.1 2.6 HKIR HY/201/03 2025-03:31 Mid-Flood Fine SR10B(N2) 07:03:4 6.6 Bortom 3 1 19:03 8.05 33:35 83:30 6.0 3.1 2.5 HKIR HY/201/03 2025-03:31 Mid-Flood Fine SR10B(N2) 07:03:4 6.6 Bortom 3 1 19:03 8.05 33:56 84:50 6.1 3.0 2.7 HKIR HY/201/03 2025-03:31 Mid-Flood Fine SZ(A) 09:25:49 1 Surface 1 19:11 8.04 3			2025-03-31							1	1		8.05					
HKLR HY/2011/03 2025-03-31 Mid-Flood Fine SR10B(R) 07:10:10 3.8 Middle 2 1 19.07 8.04 3.28 8.490 6.1 3.1 2.3 HKLR HY/2011/03 2025-03-31 Mid-Flood Fine SR10B(R) 07:04:52 3.8 Middle 2 2 19.07 8.04 3.28.4 8.450 6.1 3.1 2.3 HKLR HY/2011/03 2025-03-31 Mid-Flood Fine SR10B(R) 07:04:24 6.6 Bottom 3 1 19.03 8.05 33.35 8.450 6.1 3.0 2.9 HKLR HY/2011/03 2025-03-31 Mid-Flood Fine C52(A) 0925:43 1 Surface 1 19.11 8.04 3.26 84.60 6.1 3.0 2.7 HKLR HY/2011/03 2025-03-31 Mid-Flood Fine C52(A) 0925:43 3.1 Middle 2 1 18.82 8.04 3.2	HKLR		2025-03-31		Fine	SR10B(N2)		1.0		1	2	19.10	8.05	33.30	85.30	6.1	3.1	2.4
HKIR HY/2011/03 2025-03-31 Mid-Flood Fine SR10B(N2) 07:09:42 6.6 Bottom 3 1 19:03 8.05 33.36 84.50 6.1 3.0 2.9 HKIR HY/2011/03 2025-03-31 Mid-Flood Fine SR10B(N2) 07:10:34 6.6 Bottom 3 2 19:03 8.05 33.35 84.50 6.1 3.0 2.9 HKIR HY/2011/03 2025-03.31 Mid-Flood Fine CS1(A) 09:25:24 1 Surface 1 19:11 8.04 33.26 84.60 6.0 3.0 3.4 HKIR HY/2011/03 2025-03:31 Mid-Flood Fine CS2(A) 09:25:43 3.1 Middle 2 1 18:82 8.04 3.26 8.40 6.0 3.0 3.4 HKIR HY/2011/03 2025-03:31 Mid-Flood Fine CS2(A) 09:25:26 5.2 Bottom 3 1 18:88 8.04 3.	HKLR	HY/2011/03	2025-03-31	Mid-Flood	Fine	SR10B(N2)	07:10:10			-	-	19.07	8.04	32.88	84.90			
HKIR HY/2011/03 2025-03-31 Mid-Flood Fine SK108(N2) 07:10:34 6.6 Bottom 3 2 19.03 80.5 33.35 83.90 6.0 3.1 2.5 HKIR HY/2011/03 2025-03-31 Mid-Flood Fine CS2(A) 09:25:54 1 Surface 1 19.11 8.04 33.26 84.60 6.0 3.0 2.7 HKLR HY/2011/03 2025-03-31 Mid-Flood Fine CS2(A) 09:25:29 1 Surface 1 1 19.11 8.04 33.26 84.60 6.0 3.0 3.4 HKLR HY/2011/03 2025-03-31 Mid-Flood Fine CS2(A) 09:25:49 3.1 Middle 2 1 18.82 8.04 32.87 83.80 6.0 3.0 2.1 HKLR HY/2011/03 2025-03-31 Mid-Flood Fine CS2(A) 09:25:26 5.2 Bottom 3 1 18.88 8.04 33.3																6.1	3.1	
HKLR HY/2011/03 2025-03-31 Mid-Flood Fine CS2(A) 09:25:54 1 Surface 1 1 19:11 8.04 33.26 84.60 6.1 3.0 2.7 HKLR HY/2011/03 2025-03-31 Mid-Flood Fine CS2(A) 09:25:54 1 Surface 1 2 19:08 8.05 33.24 84.00 6.0 3.0 2.7 HKLR HY/2011/03 2025:03-31 Mid-Flood Fine CS2(A) 09:25:49 1 Surface 1 1 18.82 8.04 32.68 84.30 6.0 3.0 2.1 HKLR HY/2011/03 2025:03:31 Mid-Flood Fine CS2(A) 09:25:61 5.2 Bottom 3 1 18.88 8.04 33:26 8.60 3.1 2.2 HKLR HY/2011/03 2025:03:31 Mid-Flood Fine CS2(A) 09:25:61 5.2 Bottom 3 2 18.81 8.04 33:24				Mid-Flood						,	-					6.1		
HKLR HY/2011/03 2025-03-31 Mid-Flood Fine CS2(A) 09-26:39 3.1 Middle 2 19.08 8.05 33.24 84.10 6.0 3.0 3.4 HKLR HY/2011/03 2025-03-31 Mid-Flood Fine CS2(A) 09-26:39 3.1 Middle 2 1 18.82 8.04 32.88 8.40 6.0 3.0 3.4 HKLR HY/2011/03 2025-03-31 Mid-Flood Fine CS2(A) 09-25:45 5.2 Bottom 1 18.88 8.04 32.87 83.80 6.0 3.0 2.2 HKLR HY/2011/03 2025-03-31 Mid-Flood Fine CS2(A) 09-25:26 5.2 Bottom 3 1 18.88 8.04 33.26 83.60 6.0 3.1 2.2 HKLR HY/2011/03 2025-03-31 Mid-Flood Fine CS2(M) 0.0 Surface 1 19.32 8.06 3.3.0 6.0 3.1 2.4<				Mid-Flood				6.6		3	2							
HKIR HY/2011/03 2025-03-31 Mid-Flood Fine CS2(A) 09-25:43 3.1 Middle 2 1 18.82 8.04 3.28 84.30 6.0 3.1 3.0 HKIR HY/2011/03 2025-03-31 Mid-Flood Fine CS2(A) 09-26:19 3.1 Middle 2 2 18.80 8.04 3.287 8.380 6.0 3.0 2.5 HKIR HY/2011/03 2025-03-31 Mid-Flood Fine CS2(A) 09-25:26 5.2 Bottom 3 1 18.88 8.04 3.36 8.360 6.0 3.0 2.5 HKIR HY/2011/03 2025-03-31 Mid-Flood Fine CS2(A) 09-25:26 5.2 Bottom 3 2 18.81 8.04 3.32.4 83.0 6.0 3.1 2.2 HKIR HY/2011/03 2025-03-31 Mid-Flood Fine CS(M)5 07:07:45 1.0 Surface 1 1 19:22 8.06			2025-03-31	Mid-Flood		CS2(A)		1		1	1			33.26		6.1		
HKLR HY/2011/03 2025-03-31 Mid-Flood Fine CS2(A) 09-26:19 3.1 Middle 2 2 18.80 8.04 32.87 83.80 6.0 3.0 2.1 HKLR HY/2011/03 2025-03-31 Mid-Flood Fine CS2(A) 09-26:19 3.1 Middle 2 2 18.80 8.04 33.26 83.60 6.0 3.0 2.1 HKLR HY/2011/03 2025-03-31 Mid-Flood Fine CS2(A) 09-26:10 5.2 Bottom 3 1 18.88 8.04 33.26 83.60 6.0 3.0 2.5 HKLR HY/2011/03 2025-03-31 Mid-Flood Fine CS(MI)5 07:06:48 1.0 Surface 1 19.32 8.06 32.24 39.70 6.3 3.1 2.4 HKLR HY/2011/03 2025-03-31 Mid-Flood Fine CS(MI)5 07:06:32 5.8 Middle 2 1 19.04 8.04 33																		
HKIR HY/2011/03 2025-03-31 Mid-Flood Fine C52(A) 0925:26 5.2 Bottom 3 1 18.88 8.04 33.36 83.60 6.0 3.0 2.5 HKLR HY/2011/03 2025-03-31 Mid-Flood Fine C52(A) 0925:26 5.2 Bottom 3 1 18.88 8.04 33.36 83.60 6.0 3.1 2.2 HKLR HY/2011/03 2025-03-31 Mid-Flood Fine C52(A) 092-5:10 5.2 Bottom 3 2 18.81 8.04 33.24 83.50 6.0 3.1 2.2 HKLR HY/2011/03 2025-03-31 Mid-Flood Fine C5(M)5 07:07:45 1.0 Surface 1 19.12 8.03 32.44 93.70 6.3 3.1 2.5 HKLR HY/2011/03 2025-03-31 Mid-Flood Fine C5(M)5 07:07:63 5.8 Middle 2 19.04 8.04 3.30 9.1										-	-							
HKIR HY/2011/03 2025-03-31 Mid-Flood Fine CS2(Å) 09-26:10 5.2 Bottom 3 2 18.81 8.04 33.24 83.50 6.0 3.1 2.2 HKLR HY/2011/03 2025-03-31 Mid-Flood Fine CS(M)5 07-06:48 1.0 Surface 1 1 19.32 8.06 32.39 92.10 6.1 3.1 2.4 HKLR HY/2011/03 2025-03-31 Mid-Flood Fine CS(M)5 07-06:48 1.0 Surface 1 1 19.32 8.06 32.39 92.10 6.1 3.1 2.4 HKLR HY/2011/03 2025-03-31 Mid-Flood Fine CS(M)5 07-06:34 5.8 Middle 2 1 19.04 8.04 33.09 9.10 6.1 3.1 2.7 HKLR HY/2011/03 2025-03-31 Mid-Flood Fine CS(M)5 07-07:18 5.8 Middle 2 19.28 8.01 33.0											-							
HKIR HY/2011/03 2025-03-31 Mid-Flood Fine CS(MI)5 07:06:48 1.0 Surface 1 19:32 8.06 32.39 9:210 6.1 3.1 2.4 HKLR HY/2011/03 2025-03-31 Mid-Flood Fine CS(MI)5 07:07:45 1.0 Surface 1 19:32 8.06 32.39 9:210 6.1 3.1 2.4 HKLR HY/2011/03 2025-03:31 Mid-Flood Fine CS(MI)5 07:07:45 1.0 Surface 1 19:04 8.04 33:09 9:100 6.1 3.1 2.5 HKLR HY/2011/03 2025-03:31 Mid-Flood Fine CS(MI)5 07:07:82 5.8 Middle 2 1 19:04 8.04 33:09 9:100 6.1 3.1 2.7 HKLR HY/2011/03 2025-03:31 Mid-Flood Fine CS(MI)5 07:07:18 5.8 Middle 2 2 19:28 8.01 33:01 9:320																		
HKIR HY/2011/03 2025-03-31 Mid-Flood Fine CS(MI)5 07:07:45 1.0 Surface 1 2 19:15 8.03 32.44 93.70 6.3 3.1 2.5 HKLR HY/2011/03 2025-03-31 Mid-Flood Fine CS(MI)5 07:06:32 5.8 Middle 2 1 19.04 8.04 33.09 91.90 6.1 3.1 2.7 HKLR HY/2011/03 2025-03-31 Mid-Flood Fine CS(MI)5 07:07:18 5.8 Middle 2 2 19.28 8.01 33.09 91.09 6.1 3.1 2.7 HKLR HY/2011/03 2025-03-31 Mid-Flood Fine CS(MI)5 07:07:18 5.8 Middle 2 19.28 8.01 33.09 91.09 6.1 3.1 2.7 HKLR HY/2011/03 2025-03-31 Mid-Flood Fine CS(MI)5 07:06:11 10.6 Bottom 3 1 19:03 8.33 <t< td=""><td></td><td></td><td></td><td>Mid-Flood</td><td></td><td></td><td></td><td></td><td></td><td></td><td></td><td></td><td></td><td></td><td></td><td></td><td></td><td></td></t<>				Mid-Flood														
HKLR HY/2011/03 2025-03-31 Mid-Flood Fine CS(Mf)5 07:06:32 5.8 Middle 2 1 19:04 8.04 33.09 91:90 6.1 3.1 2.7 HKLR HY/2011/03 2025-03-31 Mid-Flood Fine CS(Mf)5 07:07:38 5.8 Middle 2 1 19:04 8.04 33.05 93:20 6.2 3.1 2.5 HKLR HY/2011/03 2025:03-31 Mid-Flood Fine CS(Mf)5 07:06:01 10.6 Bottom 3 1 19:03 8.03 33:11 91:10 6.1 3.1 1.6				Mid-Flood						1								
HKLR HY/2011/03 2025-03-31 Mid-Flood Fine CS(M/F) 07:06:01 10.6 Bottom 3 1 19:03 8:03 33.11 91:0 6.1 3.1 1.6				Mid-Flood													3.1	
							0	0.0		-	-							
HKLR HY/2011/03 2025-03-31 Mid-Flood Fine CS(Mf)5 07:07:05 10.6 Bottom 3 2 19.05 8.01 33.06 91.90 6.1 3.1 2.2																		
	HKLR	HY/2011/03	2025-03-31	Mid-Flood	Fine	CS(Mf)5	07:07:05	10.6	Bottom	3	2	19.05	8.01	33.06	91.90	6.1	3.1	2.2



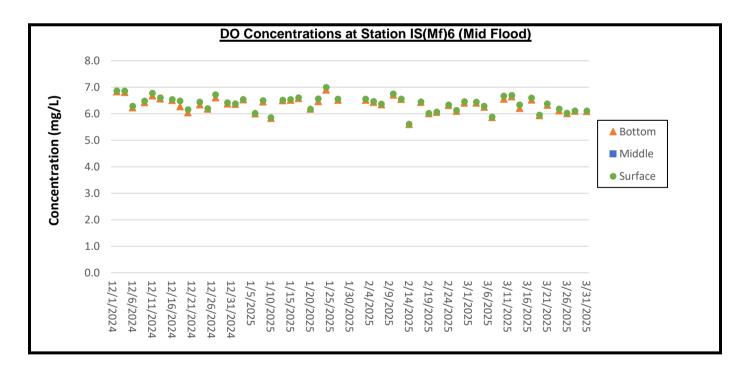
1. As confirmed by the Contractor, the construction site of the Contract No. 2011/03 was closed and no works was conducted during the Lunar New Year public holiday on 29 - 31 January 2025. No water quality monitoring was scheduled on 29 and 31 January 2025.



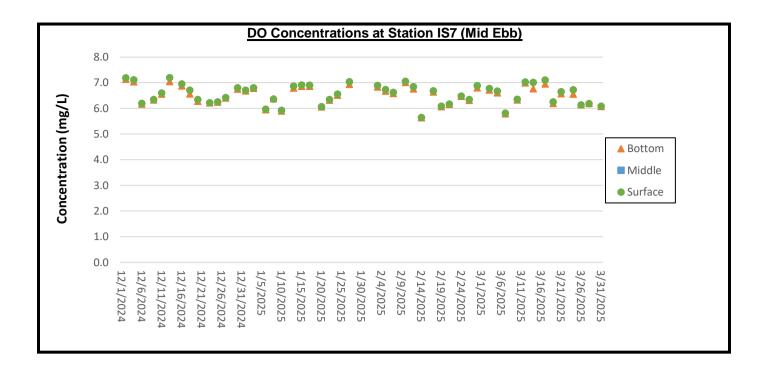
Remarks:



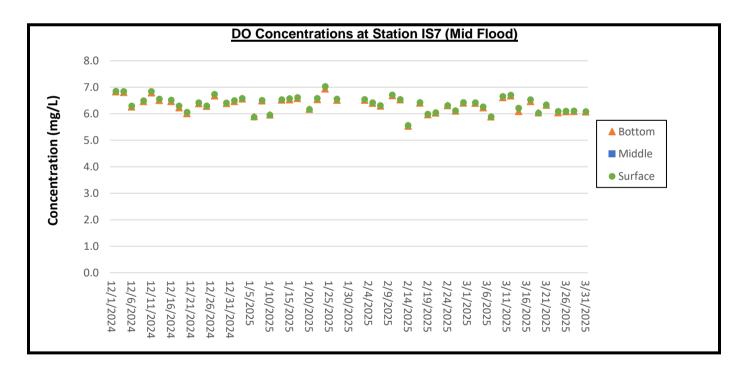
1. As confirmed by the Contractor, the construction site of the Contract No. 2011/03 was closed and no works was conducted during the Lunar New Year public holiday on 29 - 31 January 2025. No water quality monitoring was scheduled on 29 and 31 January 2025.



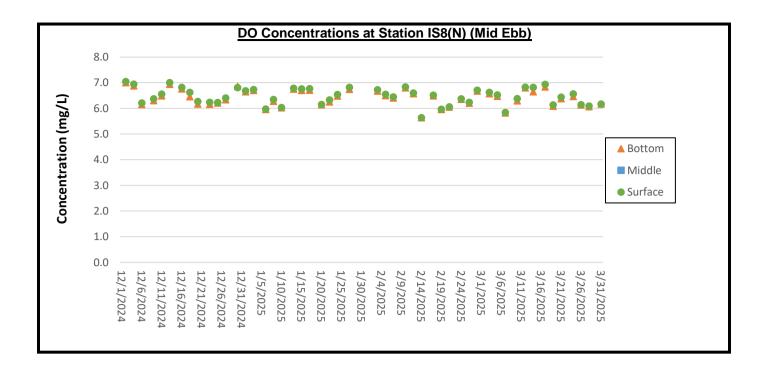
Remarks:



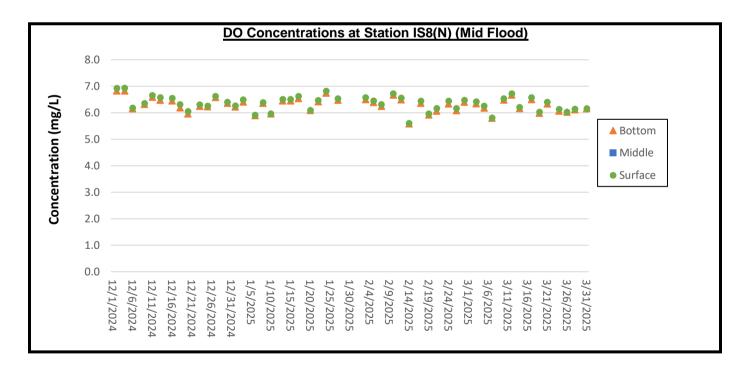
1. As confirmed by the Contractor, the construction site of the Contract No. 2011/03 was closed and no works was conducted during the Lunar New Year public holiday on 29 - 31 January 2025. No water quality monitoring was scheduled on 29 and 31 January 2025.



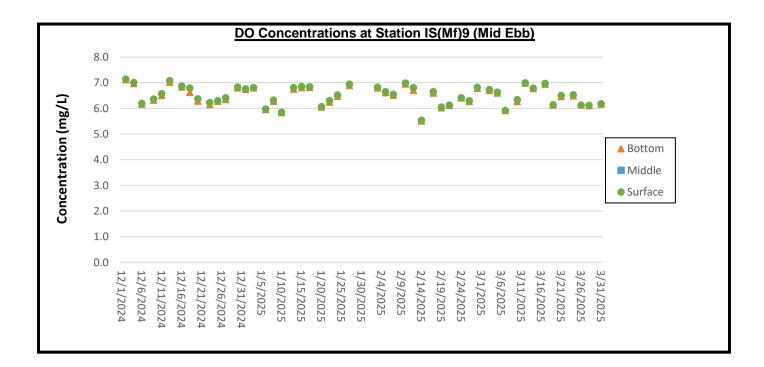
Remarks:



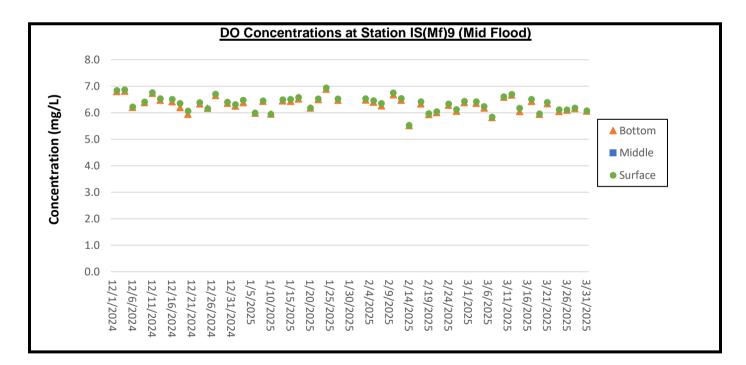
1. As confirmed by the Contractor, the construction site of the Contract No. 2011/03 was closed and no works was conducted during the Lunar New Year public holiday on 29 - 31 January 2025. No water quality monitoring was scheduled on 29 and 31 January 2025.



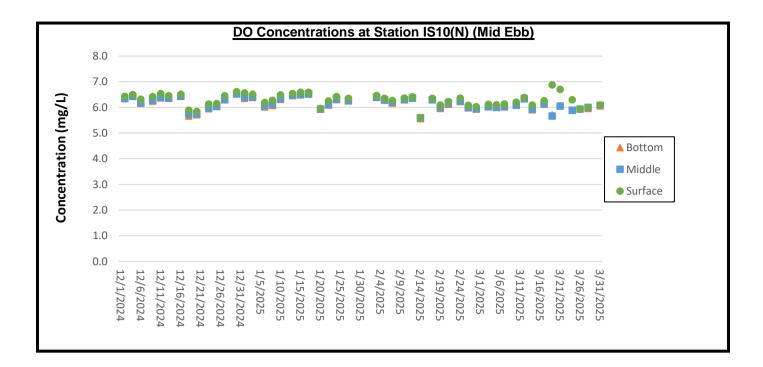
Remarks:



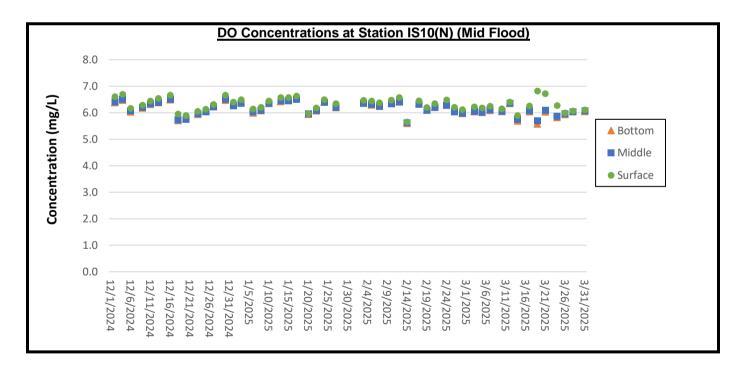
1. As confirmed by the Contractor, the construction site of the Contract No. 2011/03 was closed and no works was conducted during the Lunar New Year public holiday on 29 - 31 January 2025. No water quality monitoring was scheduled on 29 and 31 January 2025.



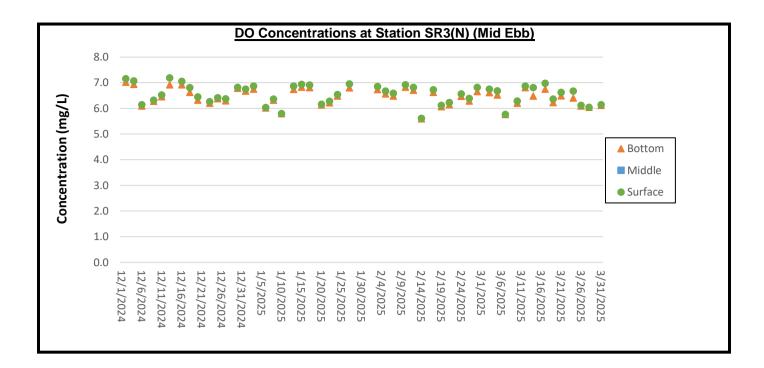
Remarks:



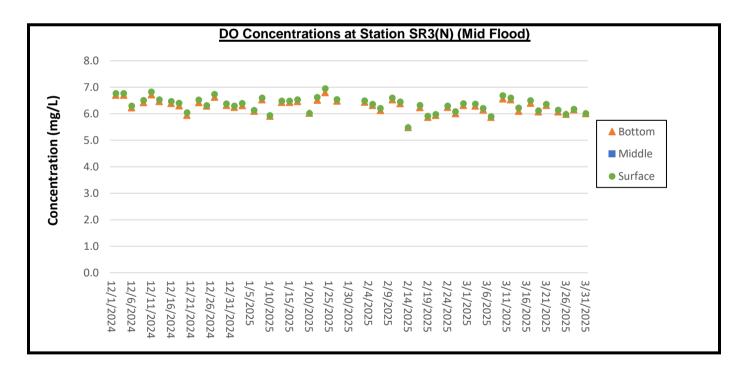
1. As confirmed by the Contractor, the construction site of the Contract No. 2011/03 was closed and no works was conducted during the Lunar New Year public holiday on 29 - 31 January 2025. No water quality monitoring was scheduled on 29 and 31 January 2025.



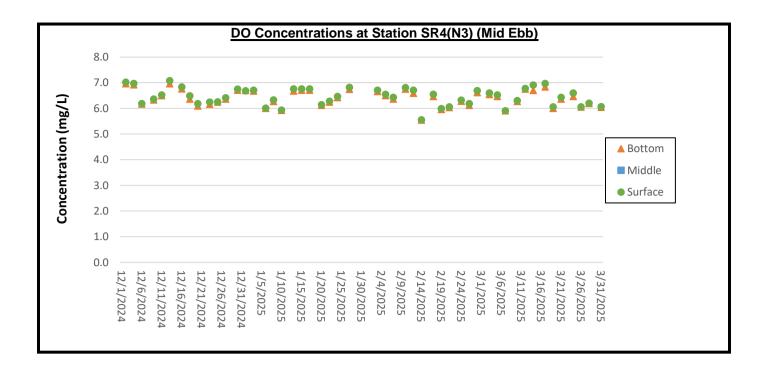
Remarks:



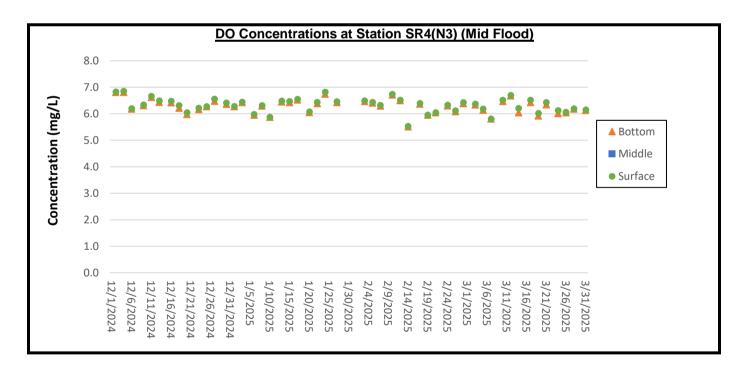
1. As confirmed by the Contractor, the construction site of the Contract No. 2011/03 was closed and no works was conducted during the Lunar New Year public holiday on 29 - 31 January 2025. No water quality monitoring was scheduled on 29 and 31 January 2025.



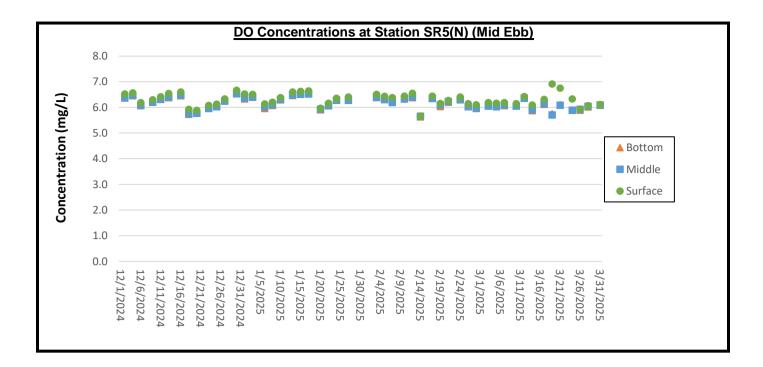
Remarks:



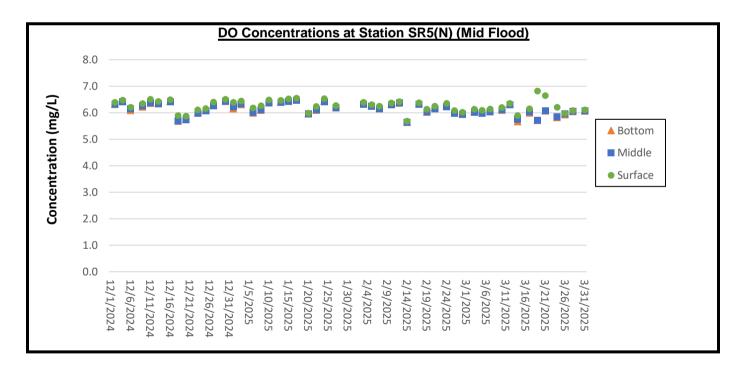
1. As confirmed by the Contractor, the construction site of the Contract No. 2011/03 was closed and no works was conducted during the Lunar New Year public holiday on 29 - 31 January 2025. No water quality monitoring was scheduled on 29 and 31 January 2025.



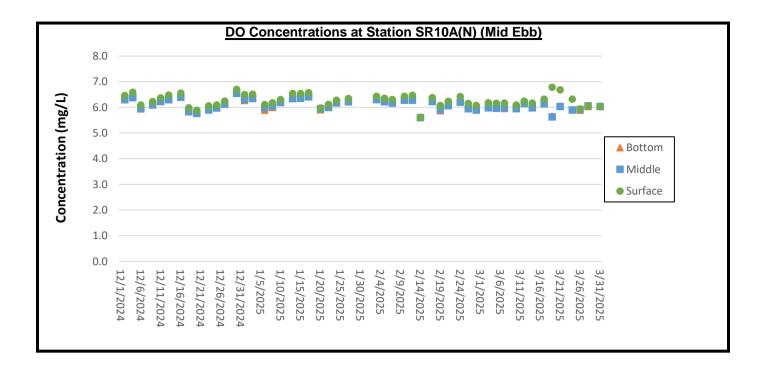
Remarks:



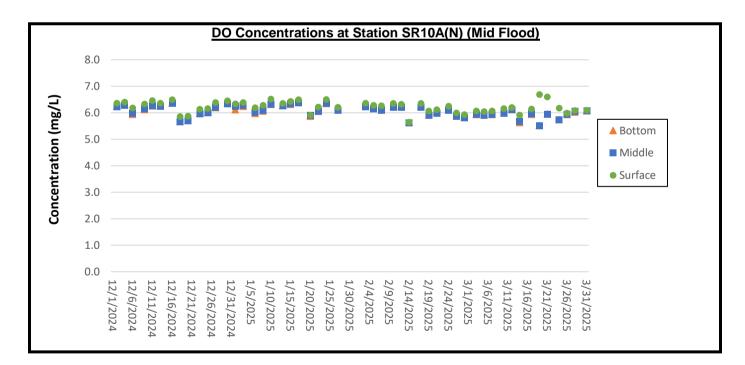
1. As confirmed by the Contractor, the construction site of the Contract No. 2011/03 was closed and no works was conducted during the Lunar New Year public holiday on 29 - 31 January 2025. No water quality monitoring was scheduled on 29 and 31 January 2025.



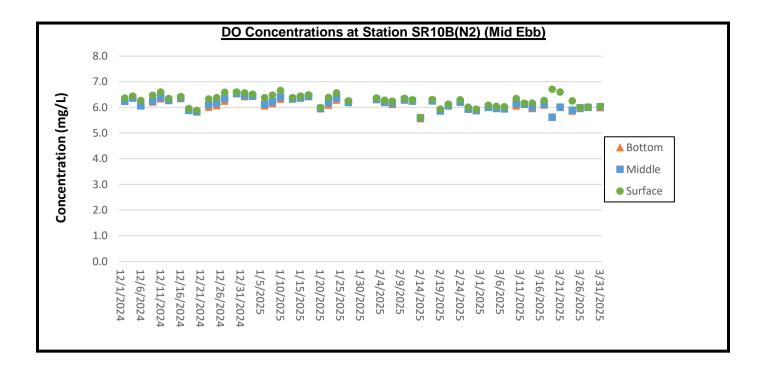
Remarks:



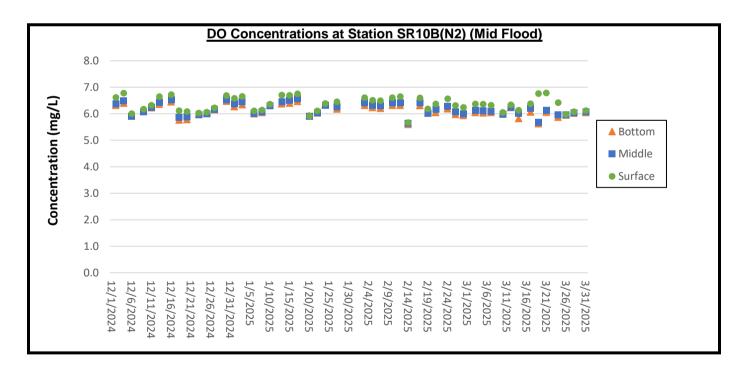
1. As confirmed by the Contractor, the construction site of the Contract No. 2011/03 was closed and no works was conducted during the Lunar New Year public holiday on 29 - 31 January 2025. No water quality monitoring was scheduled on 29 and 31 January 2025.



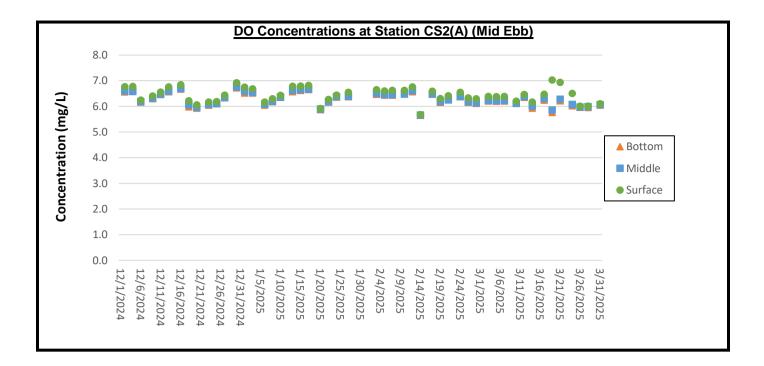
Remarks:



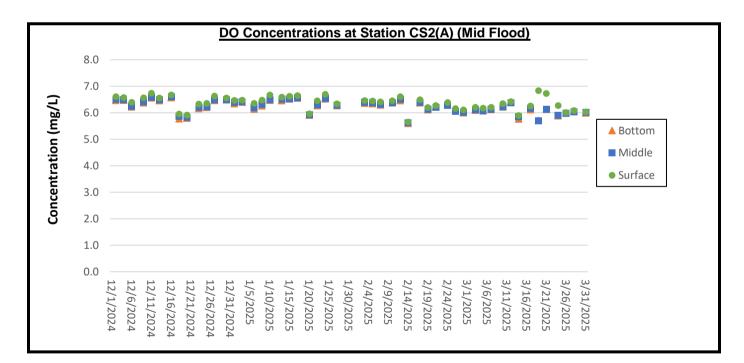
1. As confirmed by the Contractor, the construction site of the Contract No. 2011/03 was closed and no works was conducted during the Lunar New Year public holiday on 29 - 31 January 2025. No water quality monitoring was scheduled on 29 and 31 January 2025.



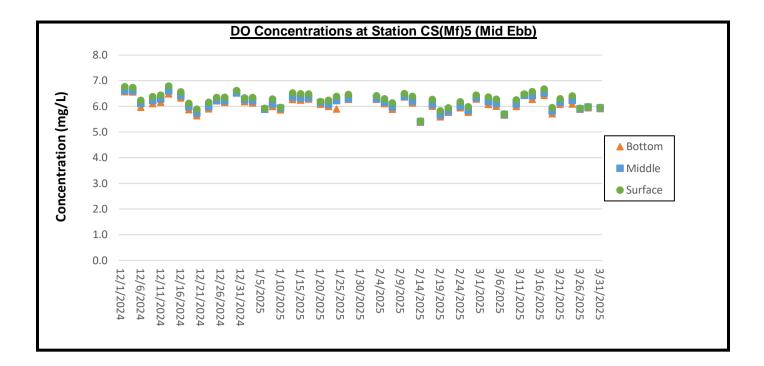
Remarks:



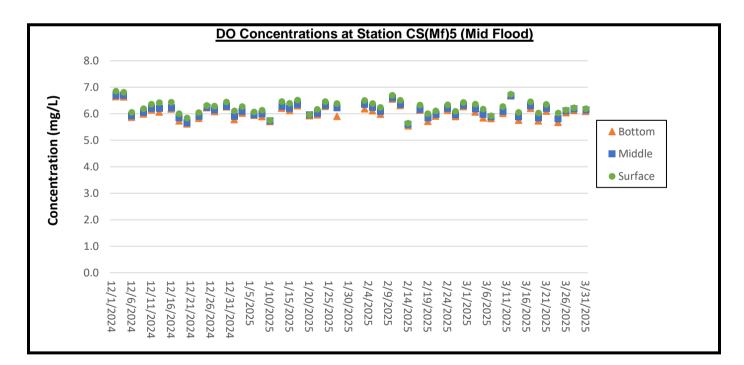
1. As confirmed by the Contractor, the construction site of the Contract No. 2011/03 was closed and no works was conducted during the Lunar New Year public holiday on 29 - 31 January 2025. No water quality monitoring was scheduled on 29 and 31 January 2025.



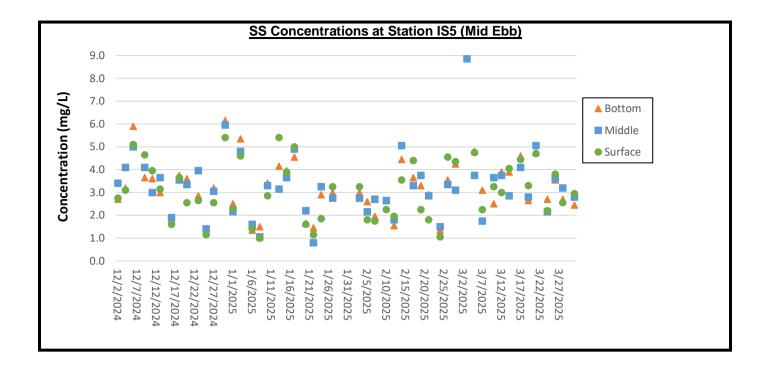
Remarks:



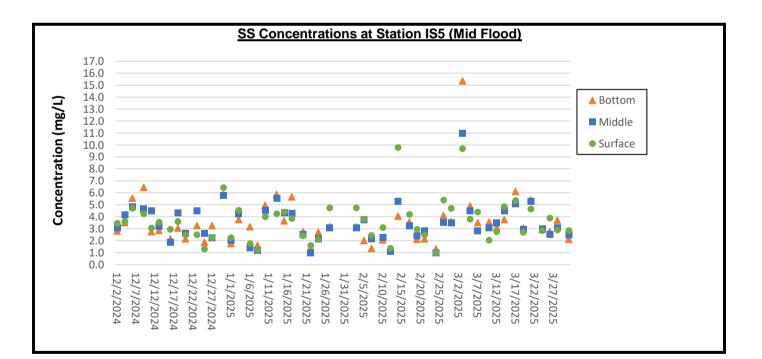
1. As confirmed by the Contractor, the construction site of the Contract No. 2011/03 was closed and no works was conducted during the Lunar New Year public holiday on 29 - 31 January 2025. No water quality monitoring was scheduled on 29 and 31 January 2025.



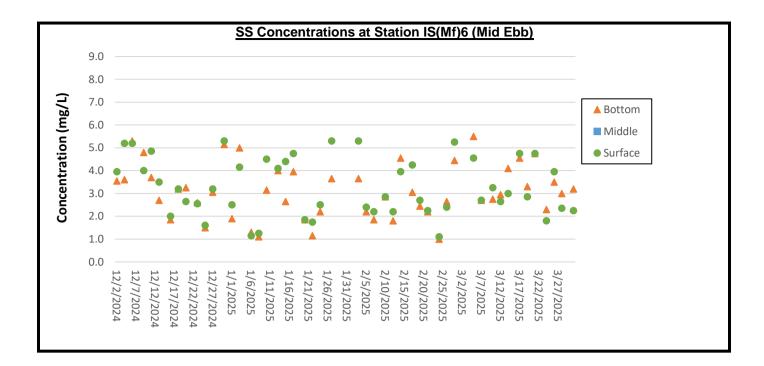
Remarks:



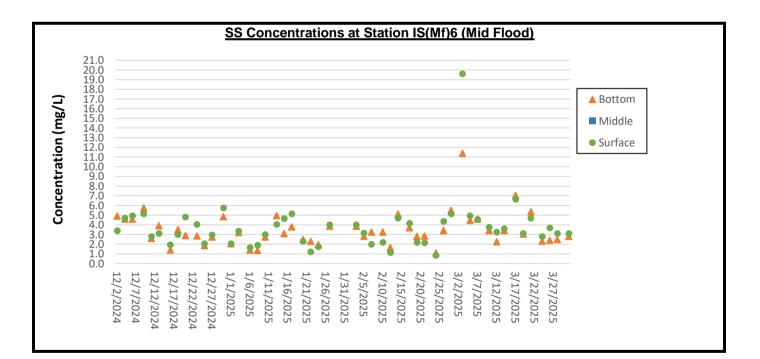
1. As confirmed by the Contractor, the construction site of the Contract No. 2011/03 was closed and no works was conducted during the Lunar New Year public holiday on 29 - 31 January 2025. No water quality monitoring was scheduled on 29 and 31 January 2025.



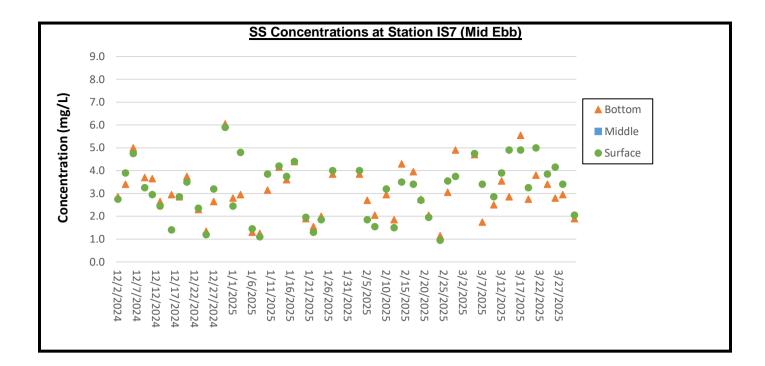
Remarks:



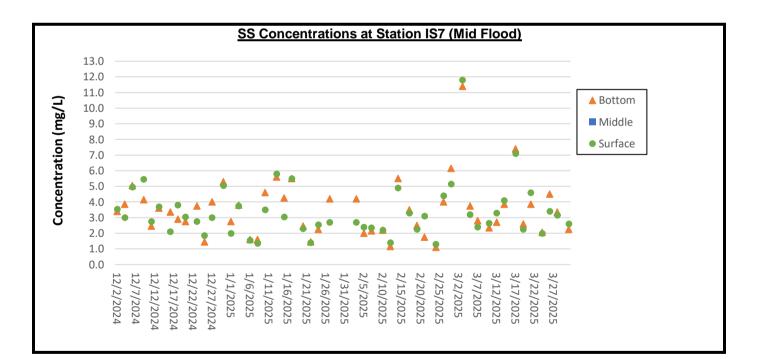
1. As confirmed by the Contractor, the construction site of the Contract No. 2011/03 was closed and no works was conducted during the Lunar New Year public holiday on 29 - 31 January 2025. No water quality monitoring was scheduled on 29 and 31 January 2025.



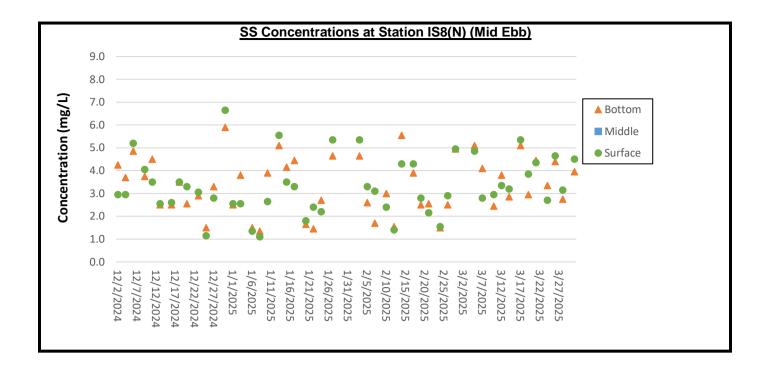
Remarks:



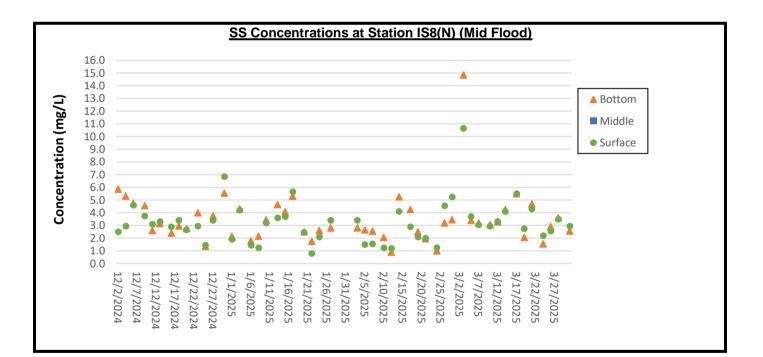
1. As confirmed by the Contractor, the construction site of the Contract No. 2011/03 was closed and no works was conducted during the Lunar New Year public holiday on 29 - 31 January 2025. No water quality monitoring was scheduled on 29 and 31 January 2025.



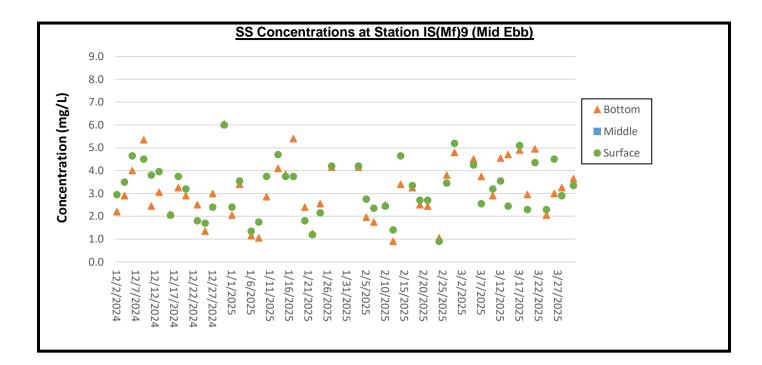
Remarks:



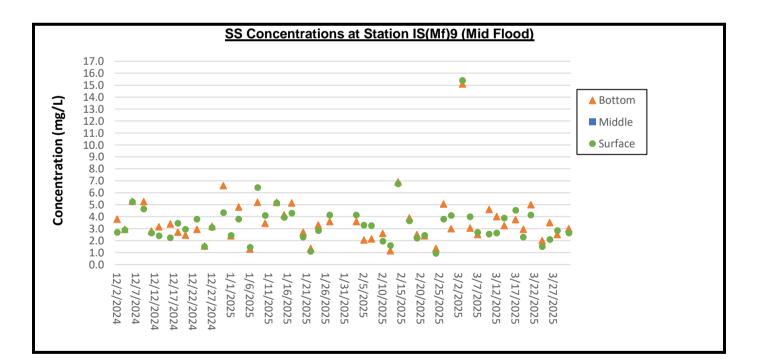
1. As confirmed by the Contractor, the construction site of the Contract No. 2011/03 was closed and no works was conducted during the Lunar New Year public holiday on 29 - 31 January 2025. No water quality monitoring was scheduled on 29 and 31 January 2025.



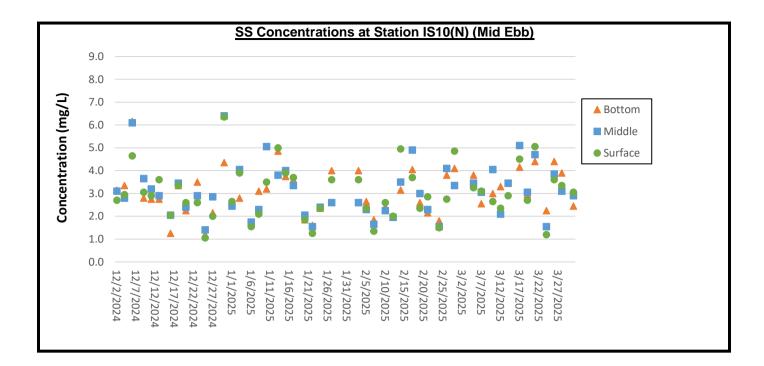
Remarks:



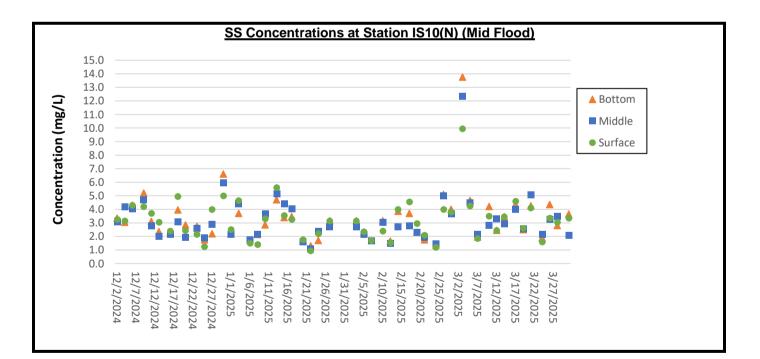
1. As confirmed by the Contractor, the construction site of the Contract No. 2011/03 was closed and no works was conducted during the Lunar New Year public holiday on 29 - 31 January 2025. No water quality monitoring was scheduled on 29 and 31 January 2025.



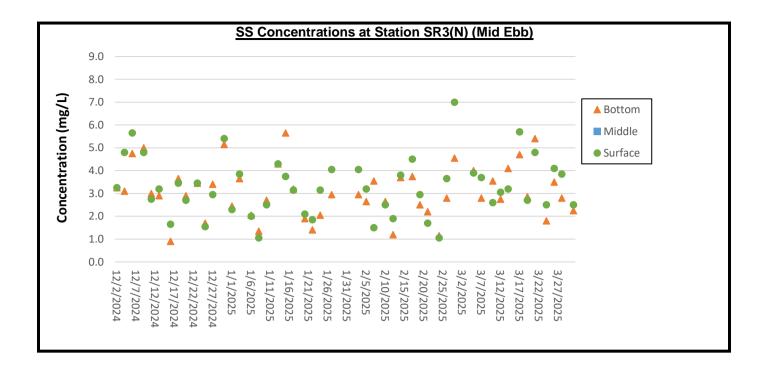
Remarks:



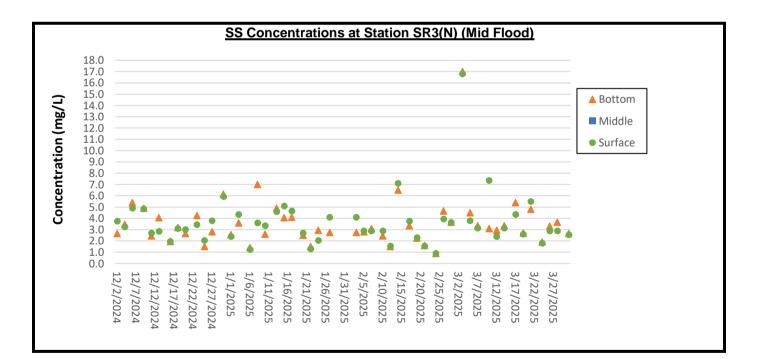
1. As confirmed by the Contractor, the construction site of the Contract No. 2011/03 was closed and no works was conducted during the Lunar New Year public holiday on 29 - 31 January 2025. No water quality monitoring was scheduled on 29 and 31 January 2025.



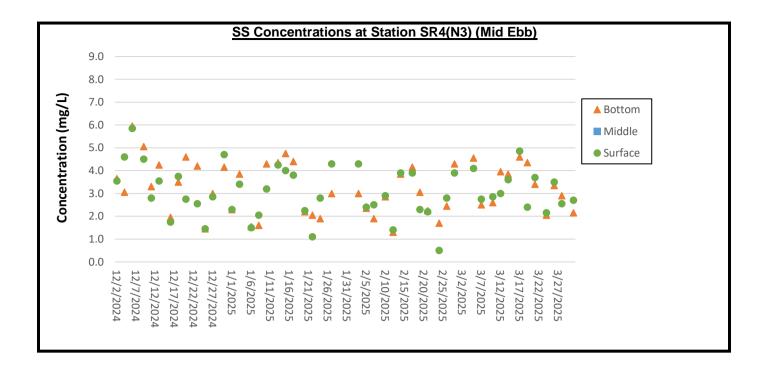
Remarks:



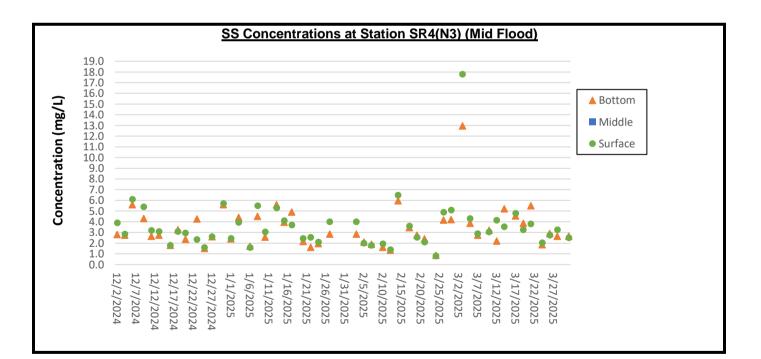
1. As confirmed by the Contractor, the construction site of the Contract No. 2011/03 was closed and no works was conducted during the Lunar New Year public holiday on 29 - 31 January 2025. No water quality monitoring was scheduled on 29 and 31 January 2025.



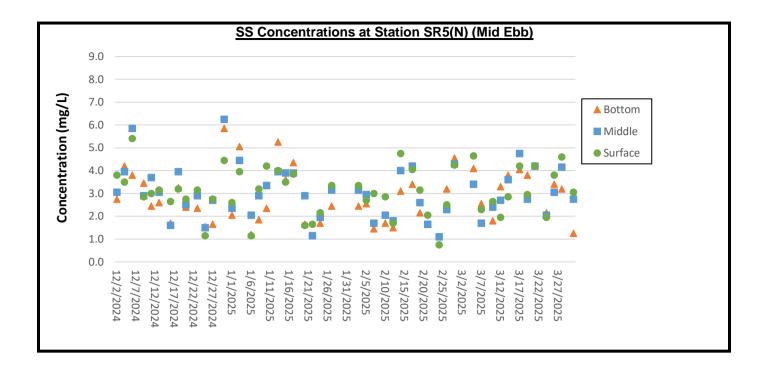
Remarks:



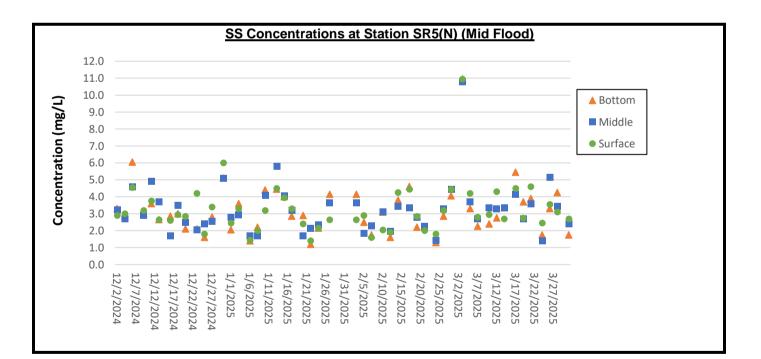
1. As confirmed by the Contractor, the construction site of the Contract No. 2011/03 was closed and no works was conducted during the Lunar New Year public holiday on 29 - 31 January 2025. No water quality monitoring was scheduled on 29 and 31 January 2025.



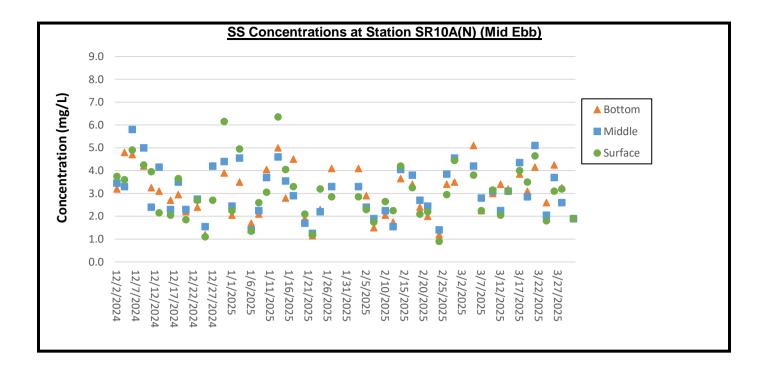
Remarks:



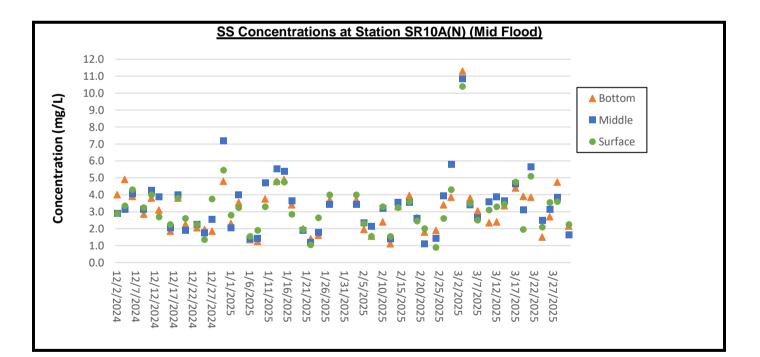
1. As confirmed by the Contractor, the construction site of the Contract No. 2011/03 was closed and no works was conducted during the Lunar New Year public holiday on 29 - 31 January 2025. No water quality monitoring was scheduled on 29 and 31 January 2025.



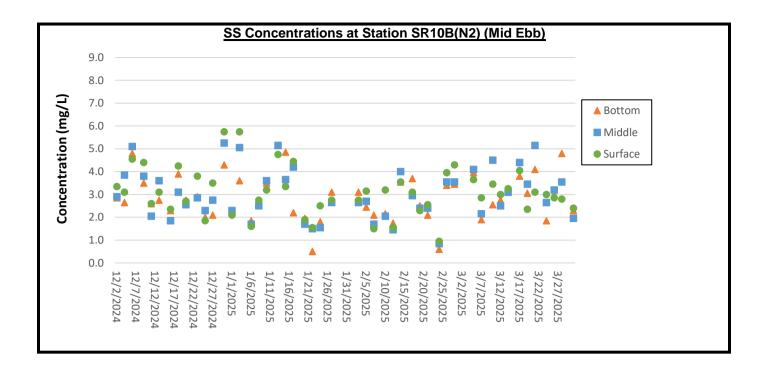
Remarks:



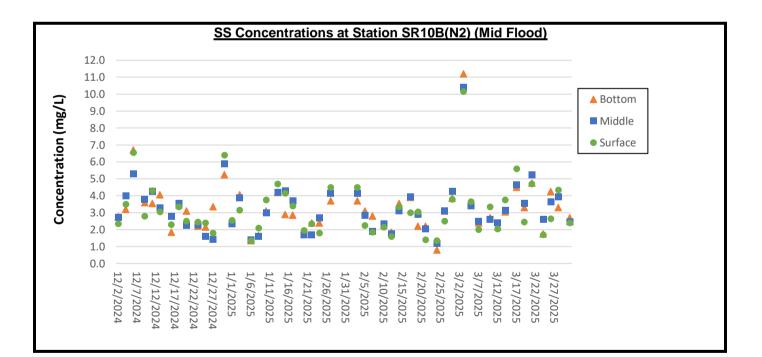
1. As confirmed by the Contractor, the construction site of the Contract No. 2011/03 was closed and no works was conducted during the Lunar New Year public holiday on 29 - 31 January 2025. No water quality monitoring was scheduled on 29 and 31 January 2025.



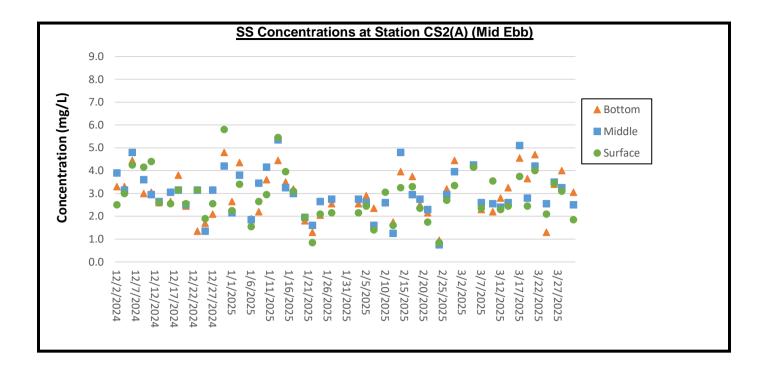
Remarks:



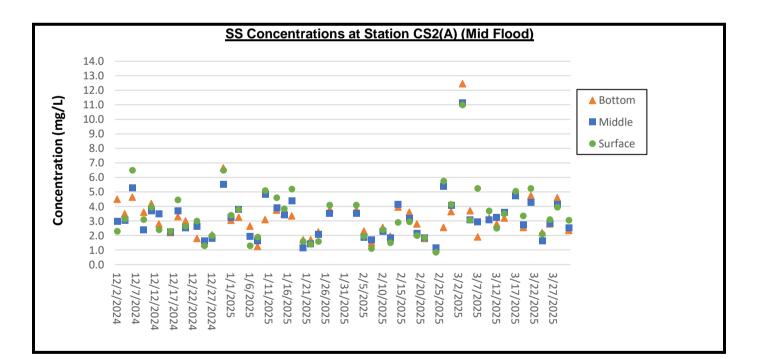
1. As confirmed by the Contractor, the construction site of the Contract No. 2011/03 was closed and no works was conducted during the Lunar New Year public holiday on 29 - 31 January 2025. No water quality monitoring was scheduled on 29 and 31 January 2025.



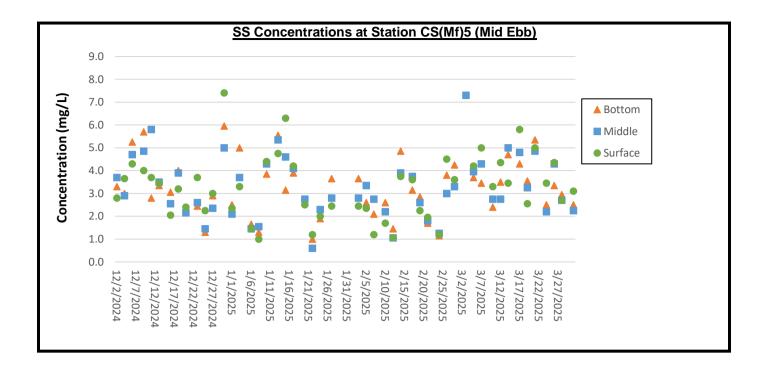
Remarks:



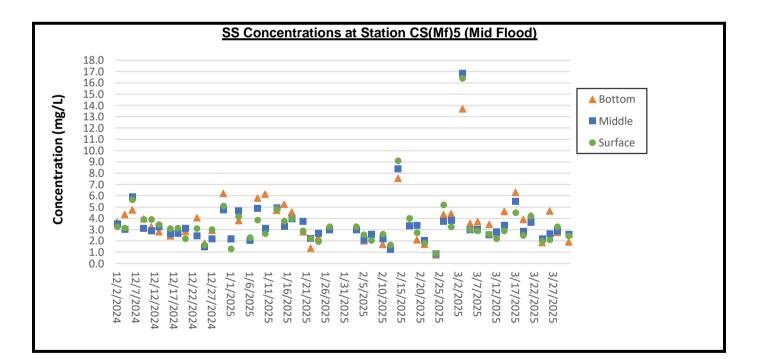
1. As confirmed by the Contractor, the construction site of the Contract No. 2011/03 was closed and no works was conducted during the Lunar New Year public holiday on 29 - 31 January 2025. No water quality monitoring was scheduled on 29 and 31 January 2025.



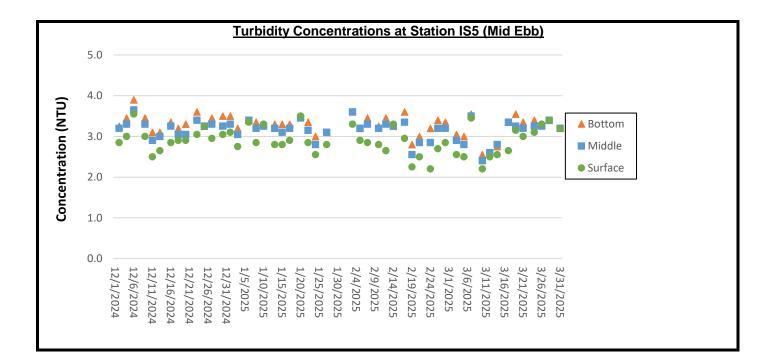
Remarks:



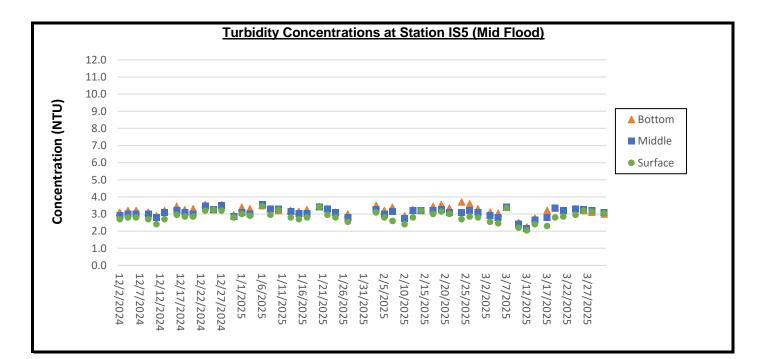
1. As confirmed by the Contractor, the construction site of the Contract No. 2011/03 was closed and no works was conducted during the Lunar New Year public holiday on 29 - 31 January 2025. No water quality monitoring was scheduled on 29 and 31 January 2025.



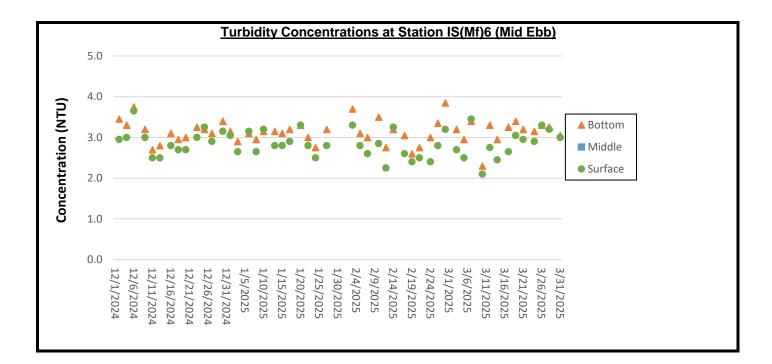
Remarks:



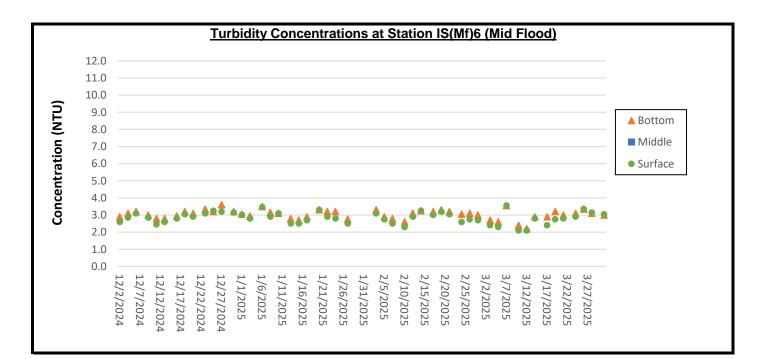
1. As confirmed by the Contractor, the construction site of the Contract No. 2011/03 was closed and no works was conducted during the Lunar New Year public holiday on 29 - 31 January 2025. No water quality monitoring was scheduled on 29 and 31 January 2025.



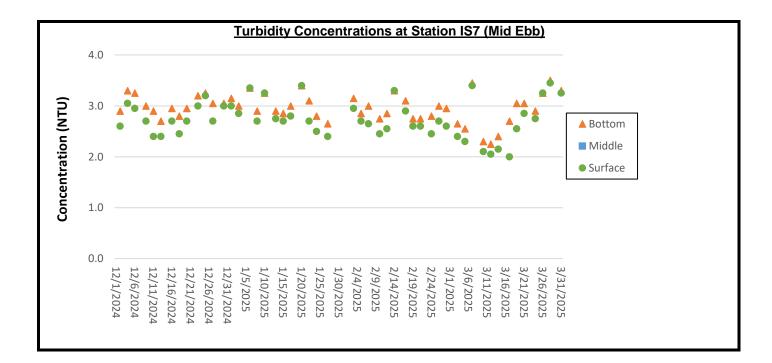
Remarks:



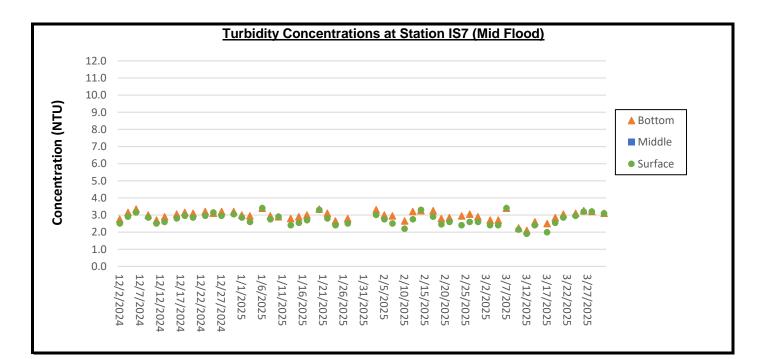
1. As confirmed by the Contractor, the construction site of the Contract No. 2011/03 was closed and no works was conducted during the Lunar New Year public holiday on 29 - 31 January 2025. No water quality monitoring was scheduled on 29 and 31 January 2025.



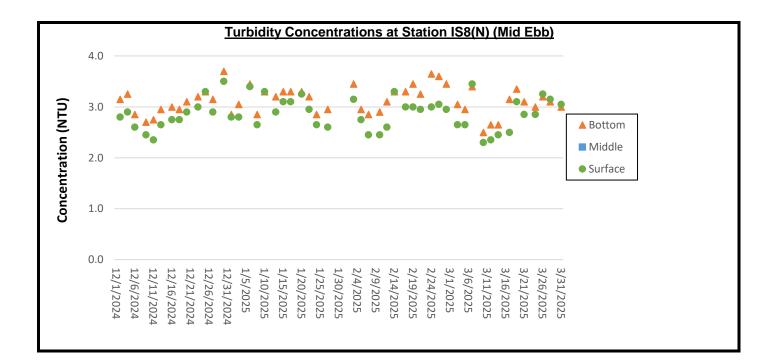
Remarks:



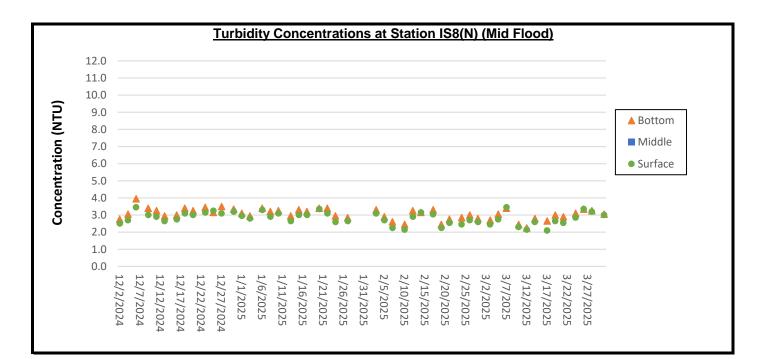
1. As confirmed by the Contractor, the construction site of the Contract No. 2011/03 was closed and no works was conducted during the Lunar New Year public holiday on 29 - 31 January 2025. No water quality monitoring was scheduled on 29 and 31 January 2025.



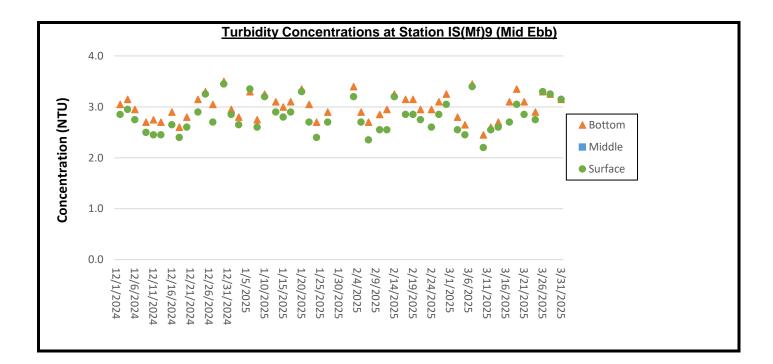
Remarks:



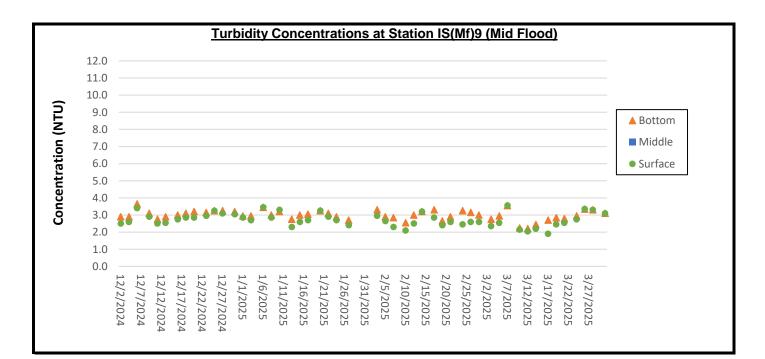
1. As confirmed by the Contractor, the construction site of the Contract No. 2011/03 was closed and no works was conducted during the Lunar New Year public holiday on 29 - 31 January 2025. No water quality monitoring was scheduled on 29 and 31 January 2025.



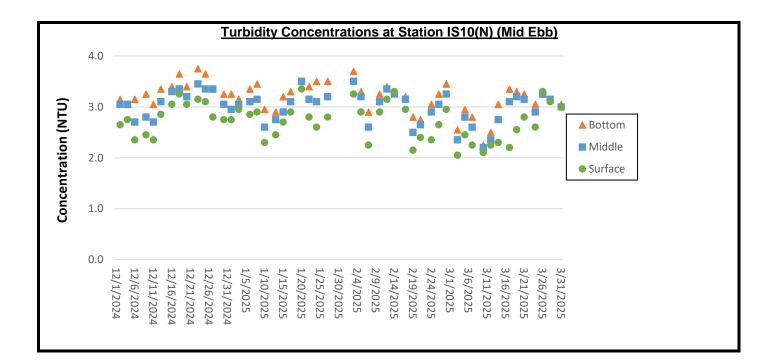
Remarks:



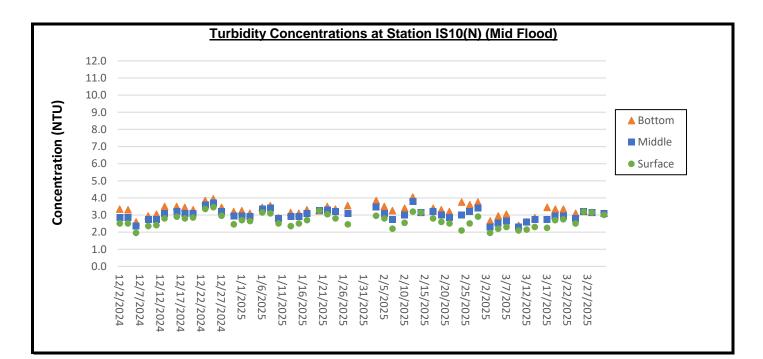
1. As confirmed by the Contractor, the construction site of the Contract No. 2011/03 was closed and no works was conducted during the Lunar New Year public holiday on 29 - 31 January 2025. No water quality monitoring was scheduled on 29 and 31 January 2025.



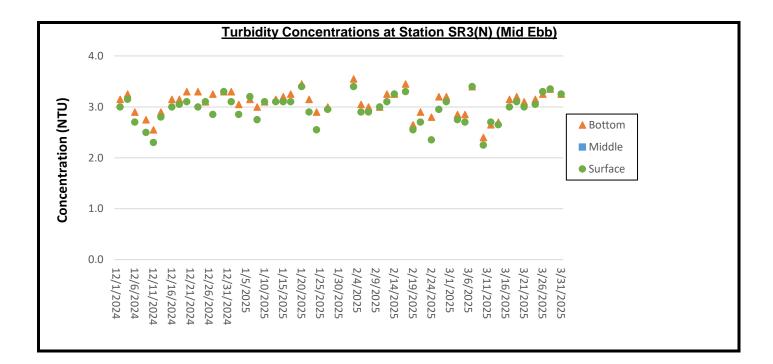
Remarks:



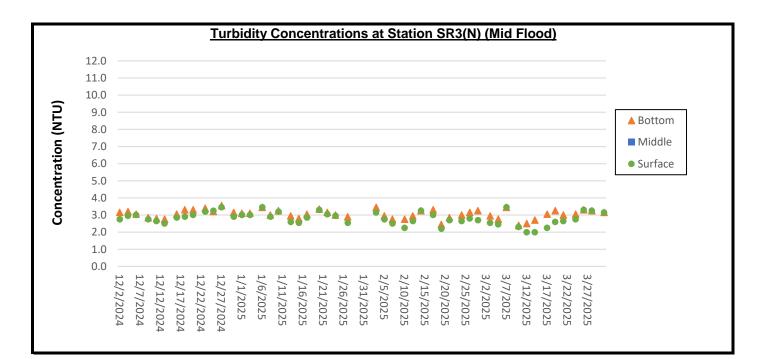
1. As confirmed by the Contractor, the construction site of the Contract No. 2011/03 was closed and no works was conducted during the Lunar New Year public holiday on 29 - 31 January 2025. No water quality monitoring was scheduled on 29 and 31 January 2025.



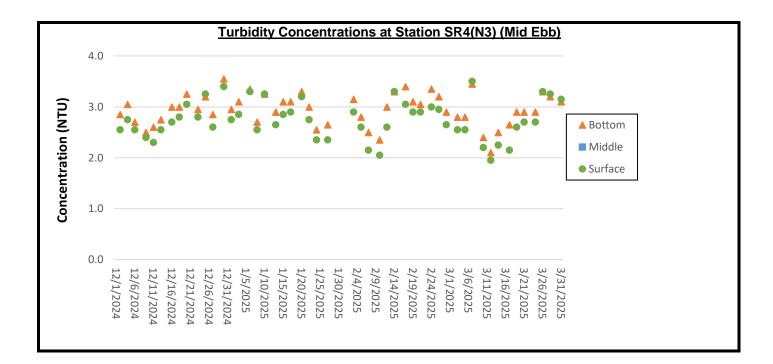
Remarks:



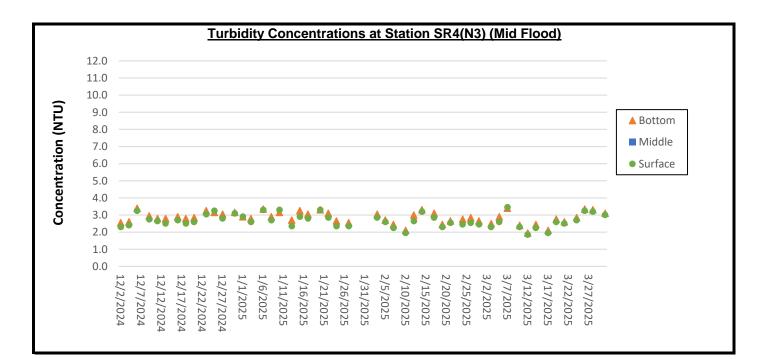
1. As confirmed by the Contractor, the construction site of the Contract No. 2011/03 was closed and no works was conducted during the Lunar New Year public holiday on 29 - 31 January 2025. No water quality monitoring was scheduled on 29 and 31 January 2025.



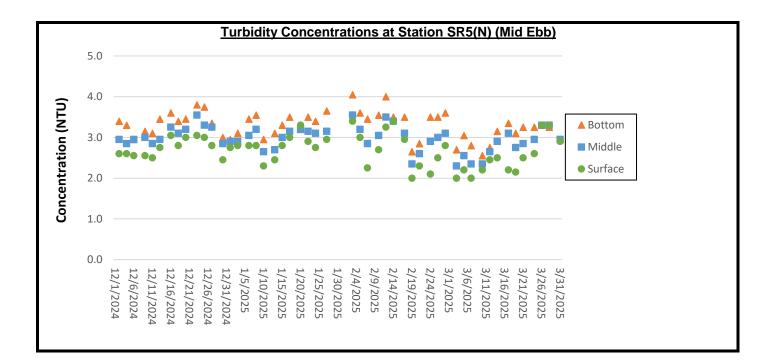
Remarks:



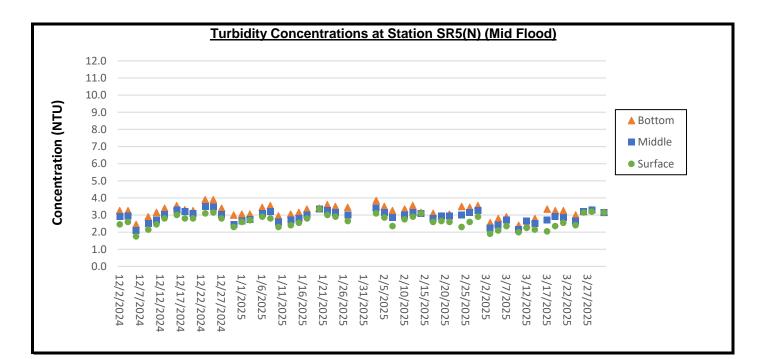
1. As confirmed by the Contractor, the construction site of the Contract No. 2011/03 was closed and no works was conducted during the Lunar New Year public holiday on 29 - 31 January 2025. No water quality monitoring was scheduled on 29 and 31 January 2025.



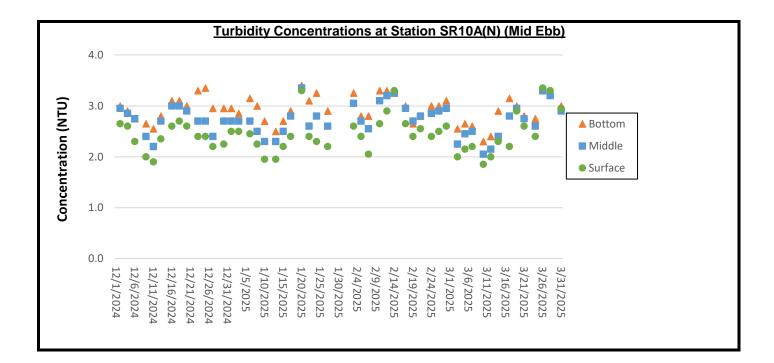
Remarks:



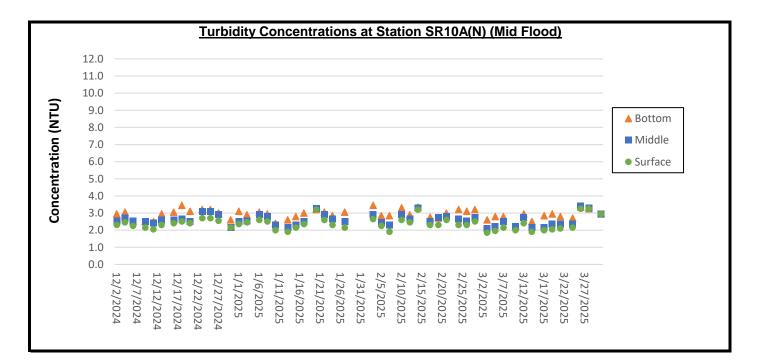
1. As confirmed by the Contractor, the construction site of the Contract No. 2011/03 was closed and no works was conducted during the Lunar New Year public holiday on 29 - 31 January 2025. No water quality monitoring was scheduled on 29 and 31 January 2025.



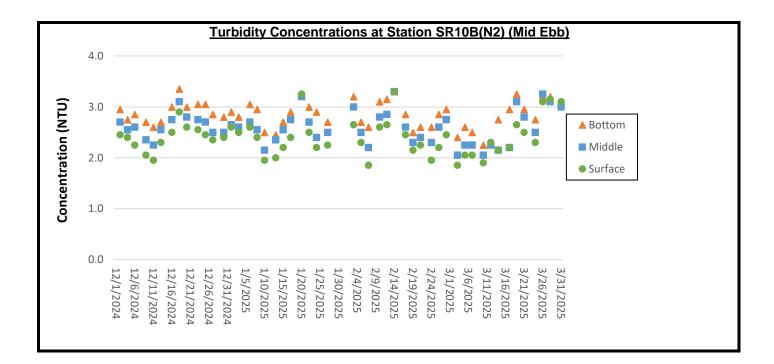
Remarks:



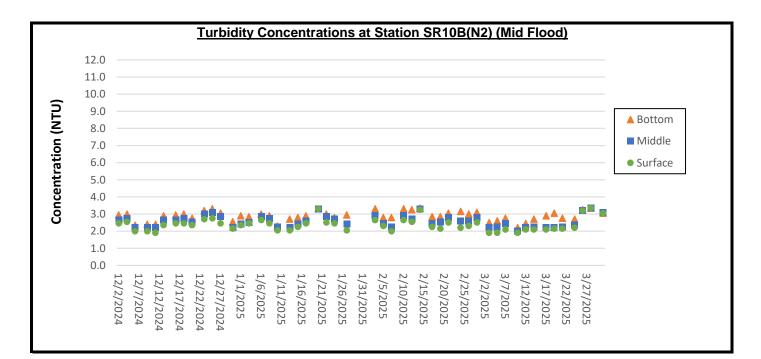
1. As confirmed by the Contractor, the construction site of the Contract No. 2011/03 was closed and no works was conducted during the Lunar New Year public holiday on 29 - 31 January 2025. No water quality monitoring was scheduled on 29 and 31 January 2025.



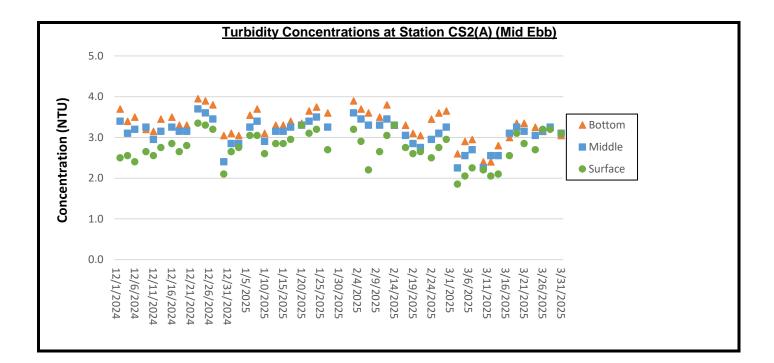
Remarks:



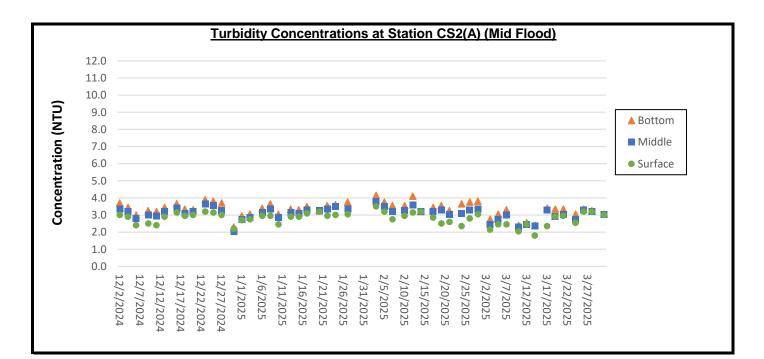
1. As confirmed by the Contractor, the construction site of the Contract No. 2011/03 was closed and no works was conducted during the Lunar New Year public holiday on 29 - 31 January 2025. No water quality monitoring was scheduled on 29 and 31 January 2025.



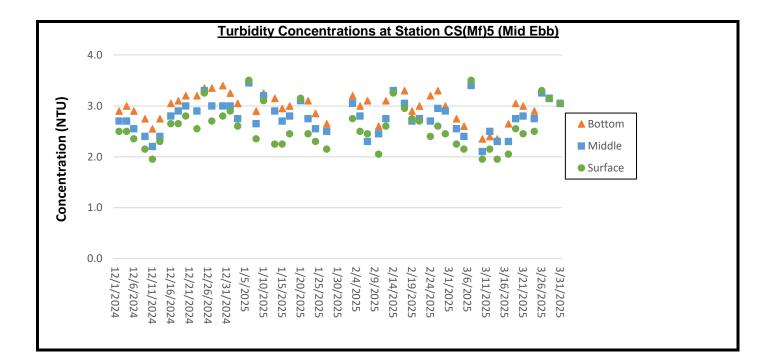
Remarks:



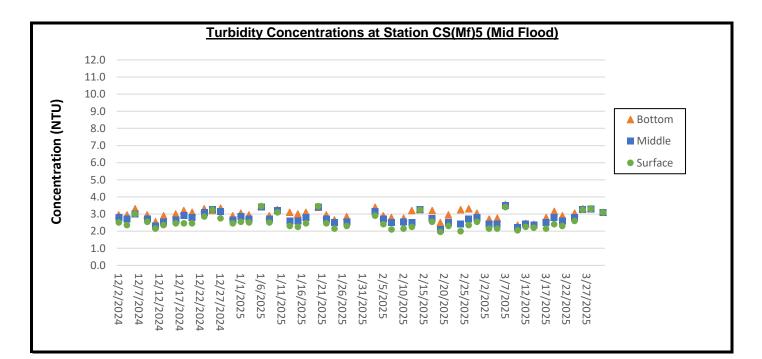
1. As confirmed by the Contractor, the construction site of the Contract No. 2011/03 was closed and no works was conducted during the Lunar New Year public holiday on 29 - 31 January 2025. No water quality monitoring was scheduled on 29 and 31 January 2025.



Remarks:



1. As confirmed by the Contractor, the construction site of the Contract No. 2011/03 was closed and no works was conducted during the Lunar New Year public holiday on 29 - 31 January 2025. No water quality monitoring was scheduled on 29 and 31 January 2025.



Remarks:



APPENDIX F

Event and Action Plan



Event		Actio	n	
	ET	IEC	SO	Contractor
Exceedance of Action Level for one sample	 Identify source, investigate the causes of exceedance and propose remedial measures; Inform IEC and SO; Repeat measurement to confirm finding; Increase monitoring frequency to daily. 	 Check monitoring data submitted by ET; Check Contractor's working method. 	1. Notify Contractor.	 Rectify any unacceptable practice; Amend working methods if appropriate.
Exceedance of Action Level for two or more consecutive samples	 Identify source; Inform IEC and SO; Advise the SO on the effectiveness of the proposed remedial measures; Repeat measurements to confirm findings; Increase monitoring frequency to daily; Discuss with IEC and Contractor on remedial actions required; If exceedance continues, arrange meeting with IEC and SO; If exceedance stops, cease additional monitoring. 	 Check monitoring data submitted by ET; Check Contractor's working method; Discuss with ET and Contractor on possible remedial measures; Advise the ET on the effectiveness of the proposed remedial measures; Supervise Implementation of remedial measures. 	 Confirm receipt of notification of failure in writing; Notify Contractor; 	 Submit proposals for remedial to SO within 3 working days of notification; Implement the agreed proposals; Amend proposal if appropriate.

Event and Action Plan for Air Quality

Event	Action			
	ET	IEC	SO	Contractor
Exceedance of Limit Level for one sample	 Identify source, investigate the causes of exceedance and propose remedial measures; Inform SO, Contractor and EPD; Repeat measurement to confirm finding; Increase monitoring frequency to daily; Assess effectiveness of Contractor's remedial actions and keep IEC, EPD and SO informed of the results. 	 Check monitoring data submitted by ET; Check Contractor's working method; Discuss with ET and Contractor on possible remedial measures; Advise the SO on the effectiveness of the proposed remedial measures; Supervise implementation of remedial measures. 	 Confirm receipt of notification of failure in writing; Notify Contractor; Ensure remedial measures properly implemented. 	 Take immediate action to avoid further exceedance; Submit proposals for remedial actions to IEC within 3 working days of notification; Implement the agreed proposals; Amend proposal if appropriate.
Exceedance of Limit Level for two or more consecutive samples	 Notify IEC, SO, Contractor and EPD; Identify source; Repeat measurement to confirm findings; Increase monitoring frequency to daily; Carry out analysis of Contractor's working procedures to determine possible mitigation to be implemented; Arrange meeting with IEC and SO to discuss the remedial actions to be taken; Assess effectiveness of Contractor's remedial actions and keep IEC, EPD and SO informed of the results; If exceedance stops, cease additional monitoring. 	 Discuss amongst SO, ET, and Contractor on the potential remedial actions; Review Contractor's remedial actions whenever necessary to assure their effectiveness and advise the SO accordingly; Supervise the implementation of remedial measures. 	 Confirm receipt of notification of failure in writing; Notify Contractor; In consultation with the IEC, agree with the Contractor on the remedial measures to be implemented; Ensure remedial measures properly implemented; If exceedance continues, consider what portion of the work is responsible and instruct the Contractor to stop that portion of work until the exceedance is abated. 	 Take immediate action to avoid further exceedance; Submit proposals for remedial actions to IEC within 3 working days of notification; Implement the agreed proposals; Resubmit proposals if problem still not under control; Stop the relevant portion of works as determined by the SO until the exceedance is abated.

Event	and	Action	Plan	for	Noise

Event	Action			
	ET	IEC	SO	Contractor
Exceedance of Action Level	 Identify source, investigate the causes of exceedance and propose remedial measures; Notify IEC and Contractor; Report the results of investigation to the IEC, SO and Contractor; Discuss with the Contractor and formulate remedial measures; Increase monitoring frequency to check mitigation effectiveness. 	 Review the analysed results submitted by the ET; Review the proposed remedial measures by the Contractor and advise the SO accordingly; Supervise the implementation of remedial measures. 	 Confirm receipt of notification of failure in writing; Notify Contractor; Require Contractor to propose remedial measures for the analysed noise problem; Ensure remedial measures are properly implemented 	 Submit noise mitigation proposals to IEC; Implement noise mitigation proposals.
Exceedance of Limit Level	 Identify source; Inform IEC, SO, EPD and Contractor; Repeat measurements to confirm findings; Increase monitoring frequency; Carry out analysis of Contractor's working procedures to determine possible mitigation to be implemented; Inform IEC, SO and EPD the causes and actions taken for the exceedances; Assess effectiveness of Contractor's remedial actions and keep IEC, EPD and SO informed of the results; If exceedance stops, cease additional monitoring. 	 Discuss amongst SO, ET, and Contractor on the potential remedial actions; Review Contractors remedial actions whenever necessary to assure their effectiveness and advise the SO accordingly; Supervise the implementation of remedial measures. 	 Confirm receipt of notification of failure in writing; Notify Contractor; Require Contractor to propose remedial measures for the analysed noise problem; Ensure remedial measures properly implemented; If exceedance continues, consider what portion of the work is responsible and instruct the Contractor to stop that portion of work until the exceedance is abated. 	 Take immediate action to avoid further exceedance; Submit proposals for remedial actions to IEC within 3 working days of notification; Implement the agreed proposals; Resubmit proposals if problem still not under control; Stop the relevant portion of works as determined by the SO until the exceedance is abated.

Event and	Action				
Event	ET Leader	IEC	SO	Contractor	
Action level being exceeded by one sampling day	 Repeat in situ measurement on next day of exceedance to confirm findings; Identify source(s) of impact; Inform IEC, contractor and SO; Check monitoring data, all plant, equipment and Contractor's working methods. 	 Check monitoring data submitted by ET and Contractor's working methods. 	 Confirm receipt of notification of non- compliance in writing; Notify Contractor. 	confirm notification of	
being exceeded by	 Repeat measurement on next day of exceedance to confirm findings; Identify source(s) of impact; Inform IEC, contractor, SO and EPD; Check monitoring data, all plant, equipment and Contractor's working methods; Ensure mitigation measures are implemented; Increase the monitoring frequency to daily until no exceedance of Action level. 	 submitted by ET and Contractor's working method; Discuss with ET and Contractor on possible remedial actions; Review the proposed 	the proposed mitigation measures;	 confirm notification of the non-compliance in writing; 2. Rectify unacceptable practice; 3. Check all plant and equipment and consider changes of working 	
Limit level being exceeded by one sampling day	 Repeat measurement on next day of exceedance to confirm findings; Identify source(s) of impact; Inform IEC, contractor, SO and EPD; Check monitoring data, all plant, equipment and Contractor's working methods; Discuss mitigation measures with IEC, SO and Contractor; 	 submitted by ET and Contractor's working method; Discuss with ET and Contractor on possible remedial actions; Review the proposed 	notification of failure in writing; 2. Discuss with IEC,	 confirm notification of the non-compliance in writing; 2. Rectify unacceptable practice; 3. Check all plant and equipment and consider changes of working 	

Event and Action Plan for Water Quality

Event	Action					
Event	ET Leader	IEC	SO	Contractor		
Limit level being exceeded by two or more consecutive sampling days	 Repeat measurement on next day of exceedance to confirm findings; Identify source(s) of impact; Inform IEC, contractor, SO and EPD; Check monitoring data, all plant, equipment and Contractor's working methods; Discuss mitigation measures with IEC, SO and Contractor; Ensure mitigation measures are implemented; 	 submitted by ET and Contractor's working method; 2. Discuss with ET and Contractor on possible remedial actions; 3. Review the Contractor's mitigation 	 ET and Contractor on the proposed mitigation measures; Request Contractor to critically review the working methods; Make agreement on the mitigation measures to be implemented; Ensure mitigation measures are 	 to avoid further exceedance; 2. Submit proposal of mitigation measures to SO within 3 working days of notification and discuss with ET, IEC and SO; 3. Implement the agreed mitigation measures; 4. Resubmit proposals of mitigation measures if problem still not under control; 5. As directed by the Engineer, to slow down or to stop all or part of the construction activities until no 		

Event and Action Plan for Dolphin Monitoring

Event	ET Leader	IEC	ER / SOR	Contractor
Action Level	 Repeat statistical data analysis to confirm findings; Review all available and relevant data, including raw data and statistical analysis results of other parameters covered in the EM&A, to ascertain if differences are as a result of natural variation or previously observed seasonal differences; Identify source(s) of impact; Inform the IEC, ER/SOR and Contractor; Check monitoring data. Review to ensure all the dolphin protective measures are fully and properly implemented and advise on additional measures if necessary. 	 Check monitoring data submitted by ET and Contractor; Discuss monitoring results and findings with the ET and the Contractor. 	 Discuss monitoring with the IEC and any other measures proposed by the ET; If ER/SOR is satisfied with the proposal of any other measures, ER/SOR to signify the agreement in writing on the measures to be implemented. 	 Inform the ER/SOR and confirm notification of the non- compliance in writing; Discuss with the ET and the IEC and propose measures to the IEC and the ER/SOR; Implement the agreed measures.
Limit Level	 Repeat statistical data analysis to confirm findings; Review all available and relevant data, including raw data and statistical analysis results of other parameters covered in the EM&A, to ascertain if differences are as a result of natural variation or previously observed seasonal differences; Identify source(s) of impact; Inform the IEC, ER/SOR and Contractor of findings; Check monitoring data; Repeat review to ensure all the dolphin protective measures are fully and properly implemented and advise on additional measures if necessary; 	 Check monitoring data submitted by ET and Contractor; Discuss monitoring results and findings with the ET and the Contractor; Attend the meeting to discuss with ET, ER/SOR and Contractor the necessity of additional dolphin monitoring and any other potential mitigation measures; Review proposals for additional monitoring and any other mitigation measures submitted by ET and Contractor and advise ER/SOR of the results and findings accordingly; Supervise / Audit the 	 Attend the meeting to discuss with ET, IEC and Contractor the necessity of additional dolphin monitoring and any other potential mitigation measures; If ER/SOR is satisfied with the proposals for additional dolphin monitoring and/or any other mitigation measures submitted by ET and Contractor and verified by IEC, ER/SOR to signify the agreement in writing on such proposals and any other mitigation measures; Supervise the implementation of additional monitoring 	 Inform the ER/SOR and confirm notification of the non- compliance in writing; Attend the meeting to discuss with ET, IEC and ER/SOR the necessity of additional dolphin monitoring and any other potential mitigation measures; Jointly submit with ET to IEC a proposal of additional dolphin monitoring and/or any other mitigation measures when necessary; Implement the agreed additional dolphin monitoring and/or any other mitigation measures.

Event	ET Leader	IEC	ER / SOR	Contractor
	7. If ET proves that the source of impact is caused by any of the construction activity by the works contract, ET to arrange a meeting to discuss with IEC, ER/SOR and Contractor the necessity of additional dolphin monitoring and/or any other potential mitigation measures (e.g., consider to modify the perimeter silt curtain or consider to control/temporarily stop relevant construction activity etc.) and submit to IEC a proposal of additional dolphin monitoring and/or mitigation measures where necessary.	implementation of additional monitoring and/or any other mitigation measures and advise ER/SOR the results and findings accordingly.	and/or any other mitigation measures.	

Event and Action Plan for Mudflat Monitoring

Event	ET Leader	IEC	SO	Contractor
Density or the distribution pattern of horseshoe crab, seagrass or intertidal soft shore communities recorded in the impact or post- construction monitoring are significantly lower than or different from those recorded in the baseline monitoring.	Review historical data to ensure differences are as a result of natural variation or previously observed seasonal differences; Identify source(s) of impact; Inform the IEC, SO and Contractor; Check monitoring data; Discuss additional monitoring and any other measures, with the IEC and Contractor.	Discuss monitoring with the ET and the Contractor; Review proposals for additional monitoring and any other measures submitted by the Contractor and advise the SO accordingly.	Discuss with the IEC additional monitoring requirements and any other measures proposed by the ET; Make agreement on the measures to be implemented.	Inform the SO and in writing; Discuss with the ET and the IEC and propose measures to the IEC and the ER; Implement the agreed measures.

Action Plan for Landscape Works

Event	ACTION			
	ET Leader	IEC	SO	Contractor
Conflicts occur	 Check Contractor's proposed remedial design conforms to the requirements of EP and prepare checking report(s) 	 Check and endorse ET's report(s). Check and certify Contractor's proposed remedial design 	• Supervise the Contractor to carry out the proposed remediation work	 Propose remedial design and carry out the proposed work

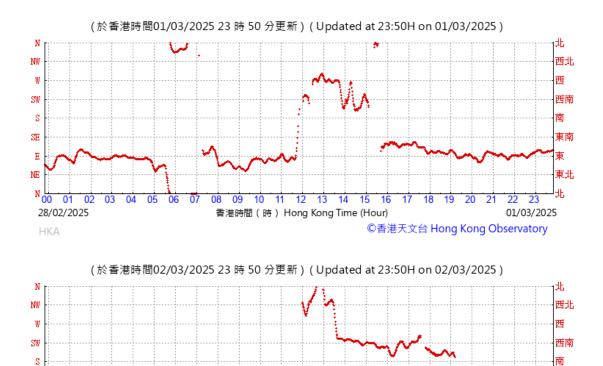


APPENDIX G

Wind Data





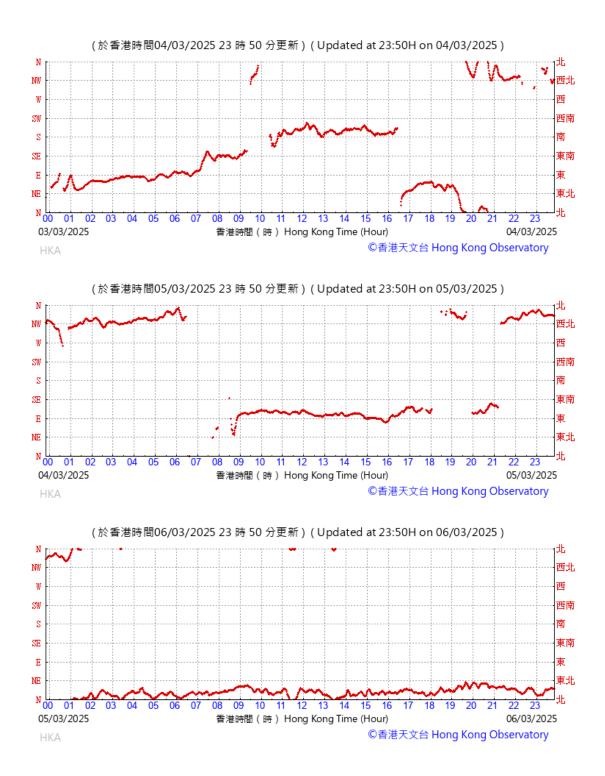


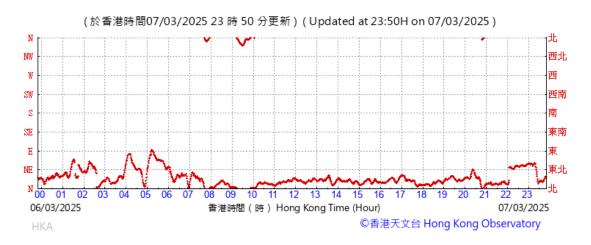
SE E

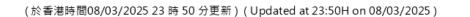


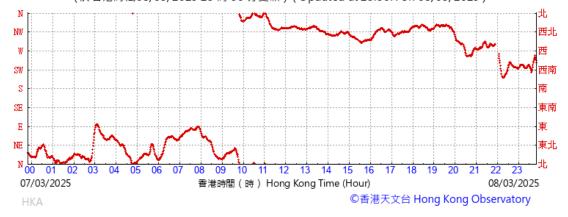
東南

東

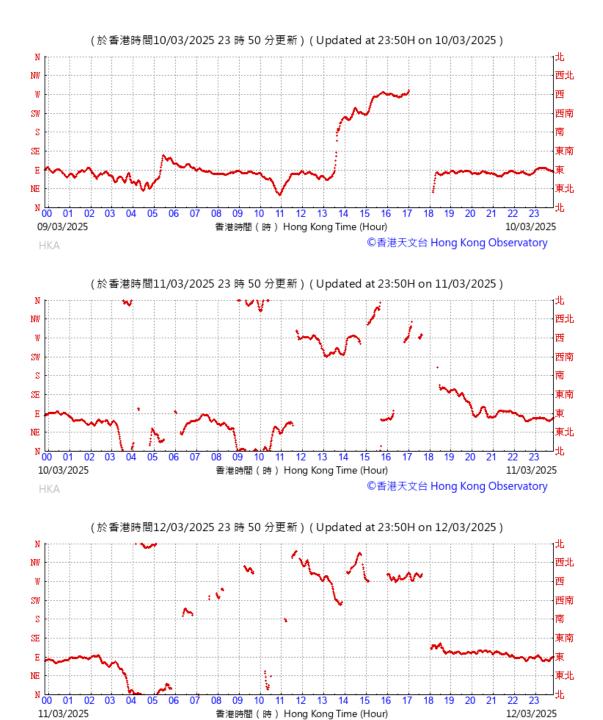






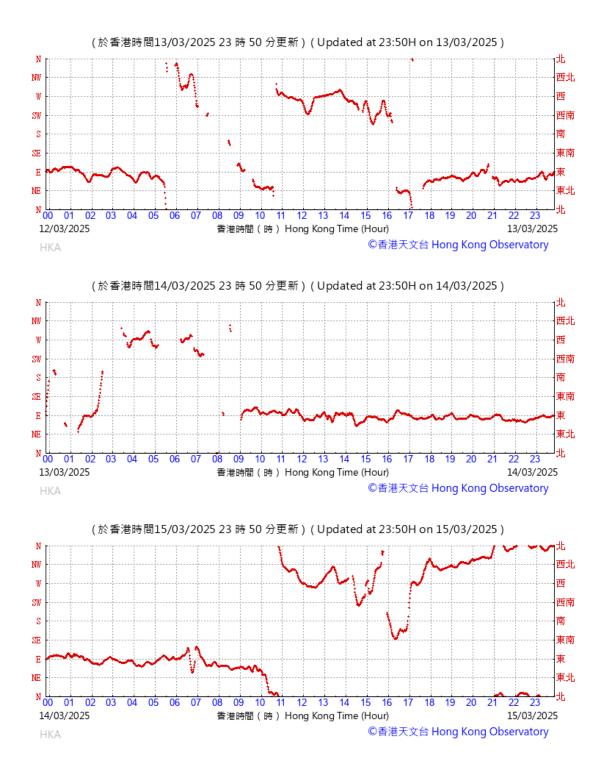


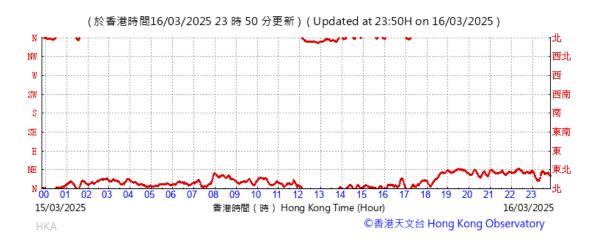


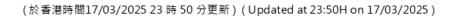


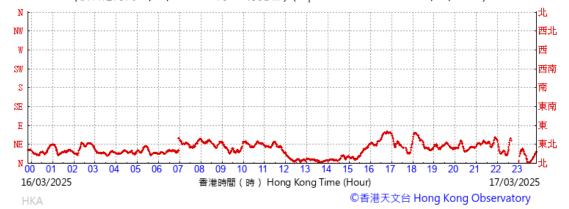
НКА

©香港天文台 Hong Kong Observatory

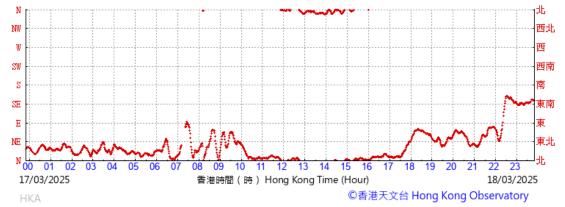




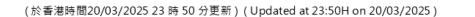


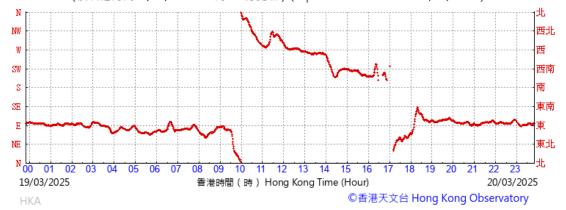




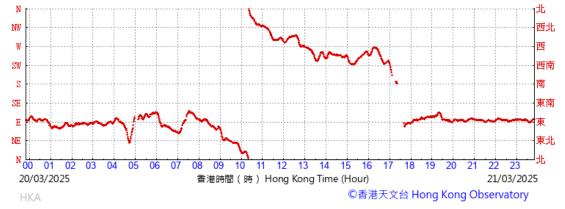




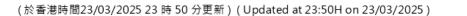


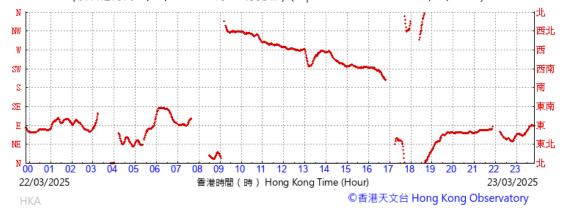




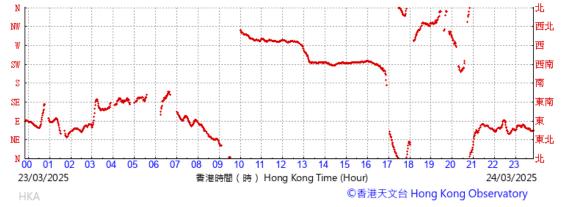


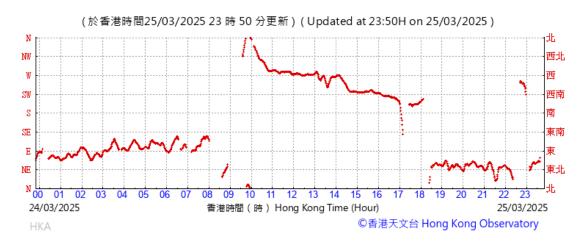


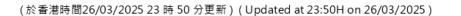


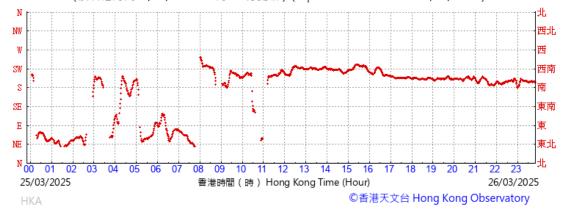




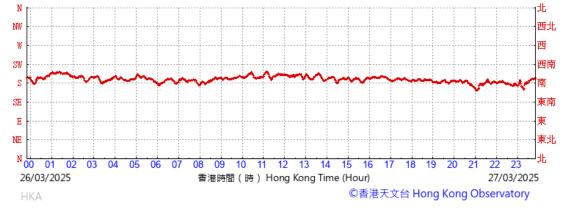


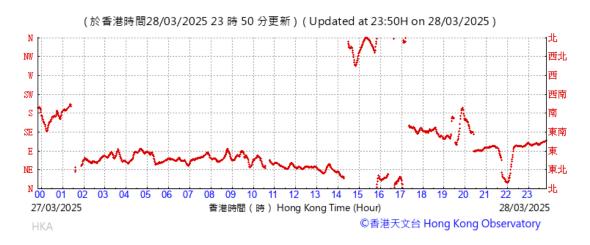


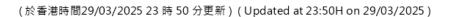


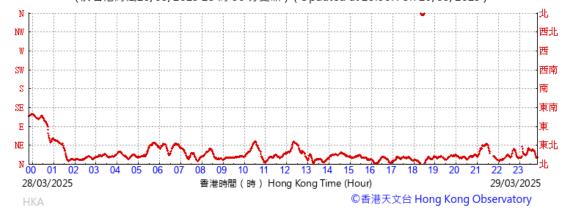




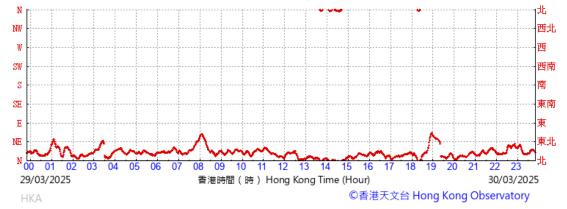


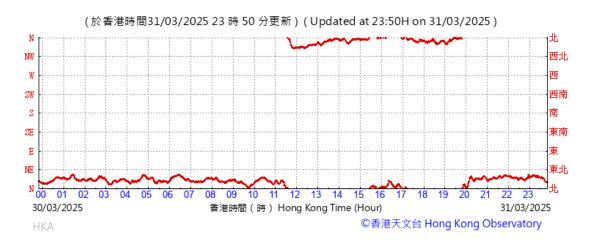


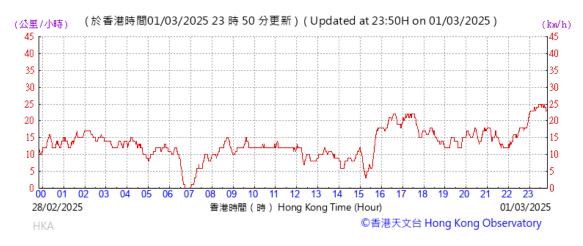












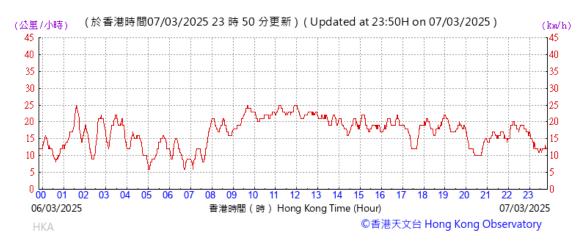




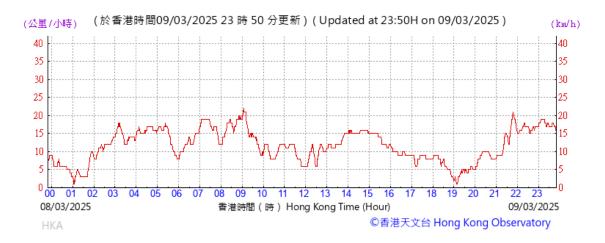








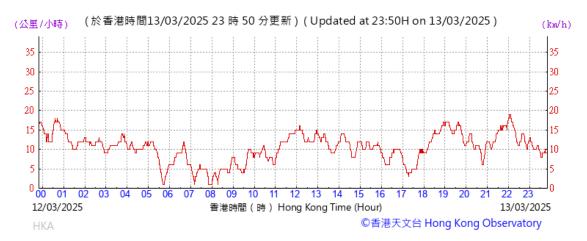






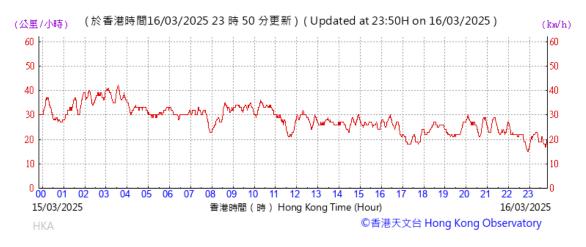






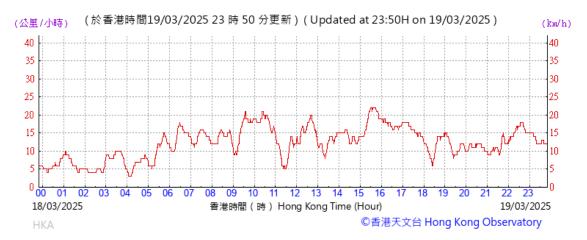












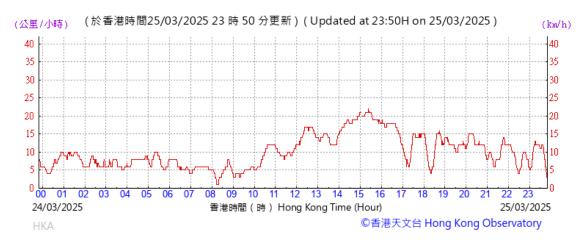










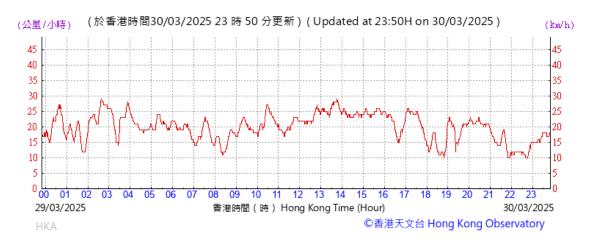
















APPENDIX H

Dolphin Monitoring Results



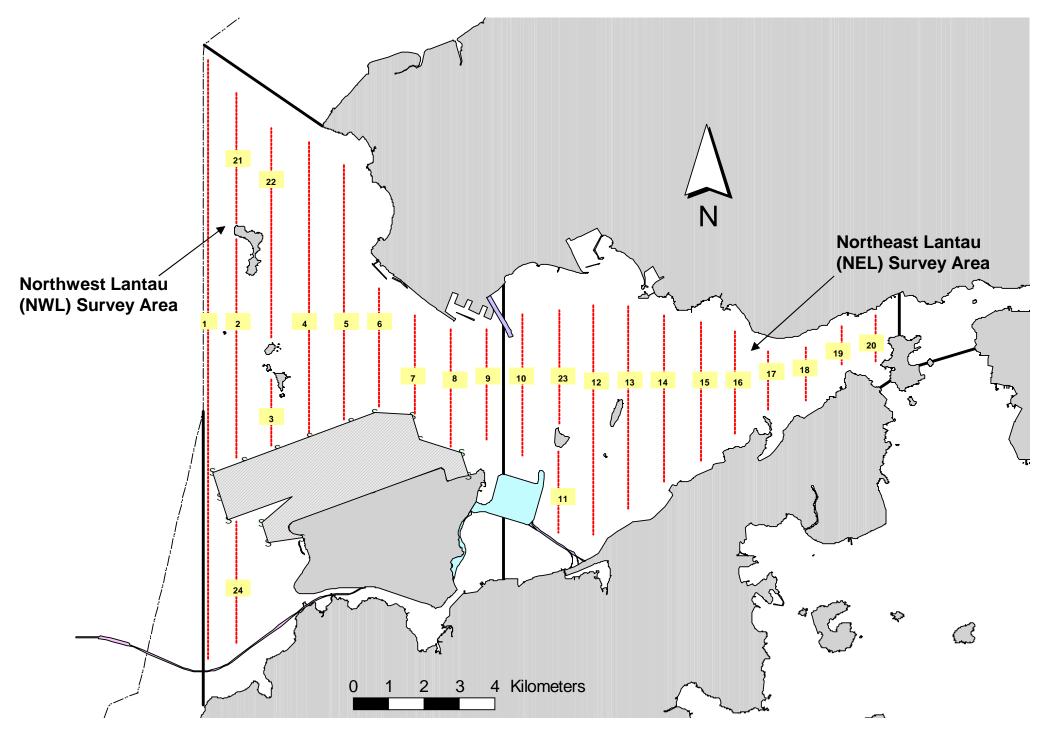


Figure 1. Transect Line Layout in Northwest and Northeast Lantau Survey Areas

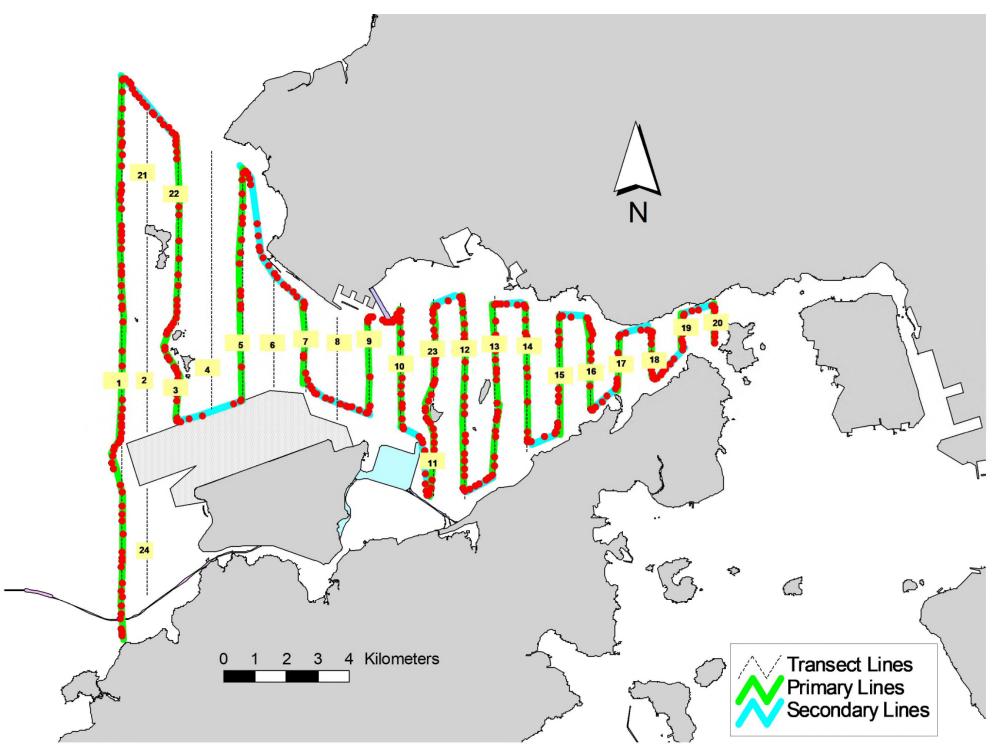


Figure 2. Survey Route on March 11th, 2025

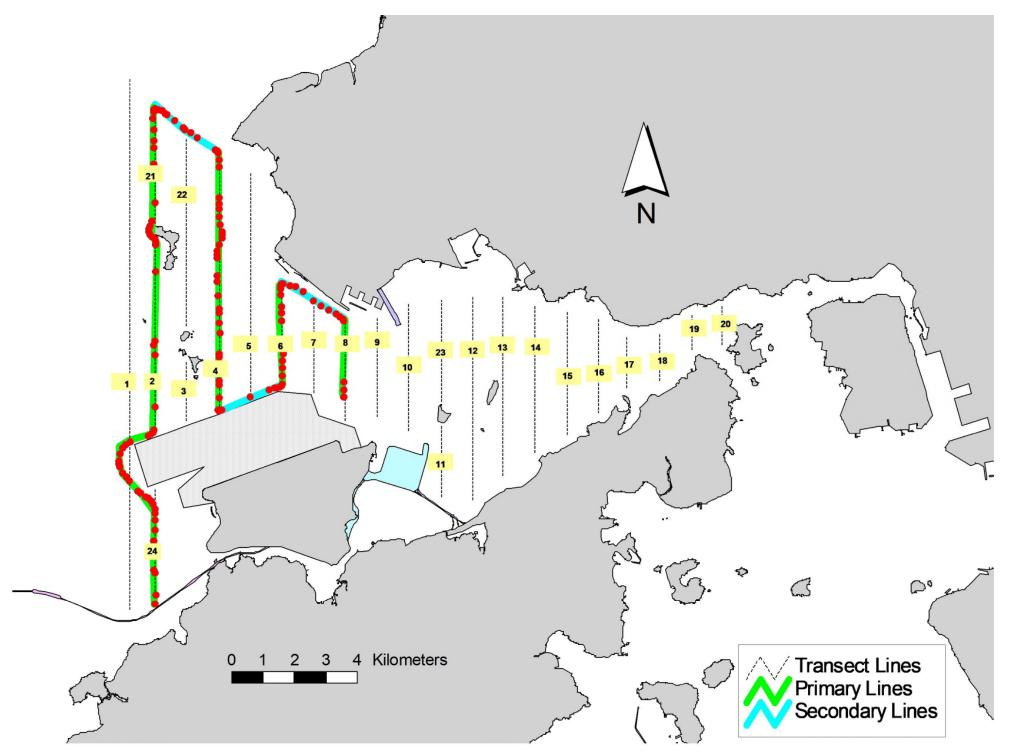


Figure 3. Survey Route on March 12th, 2025

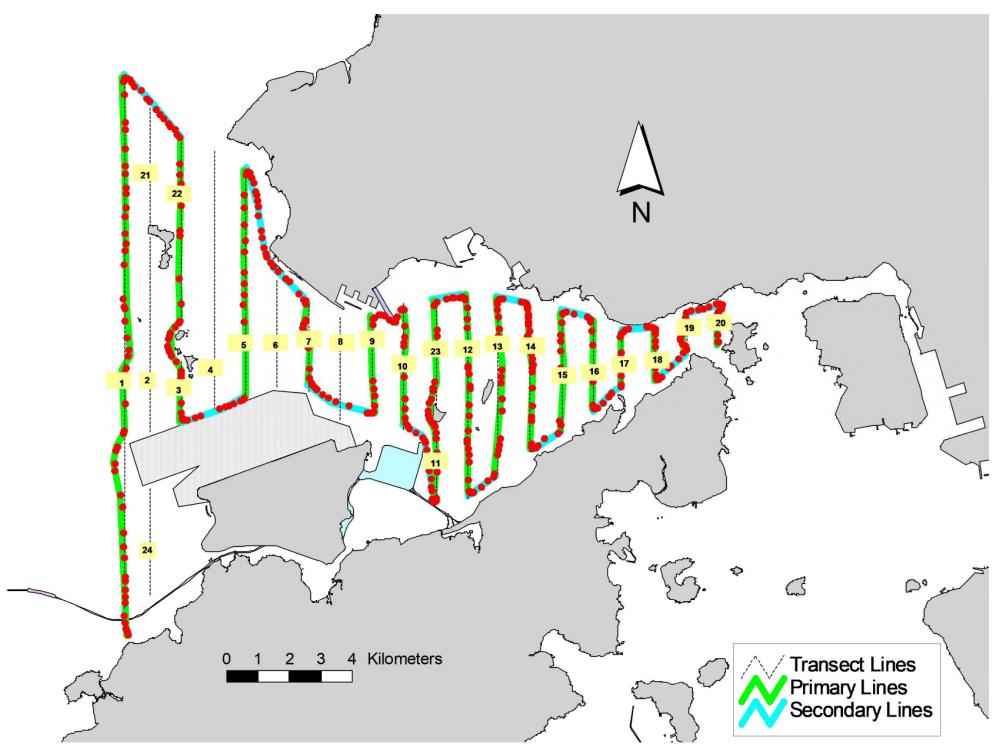


Figure 4. Survey Route on March 14th, 2025

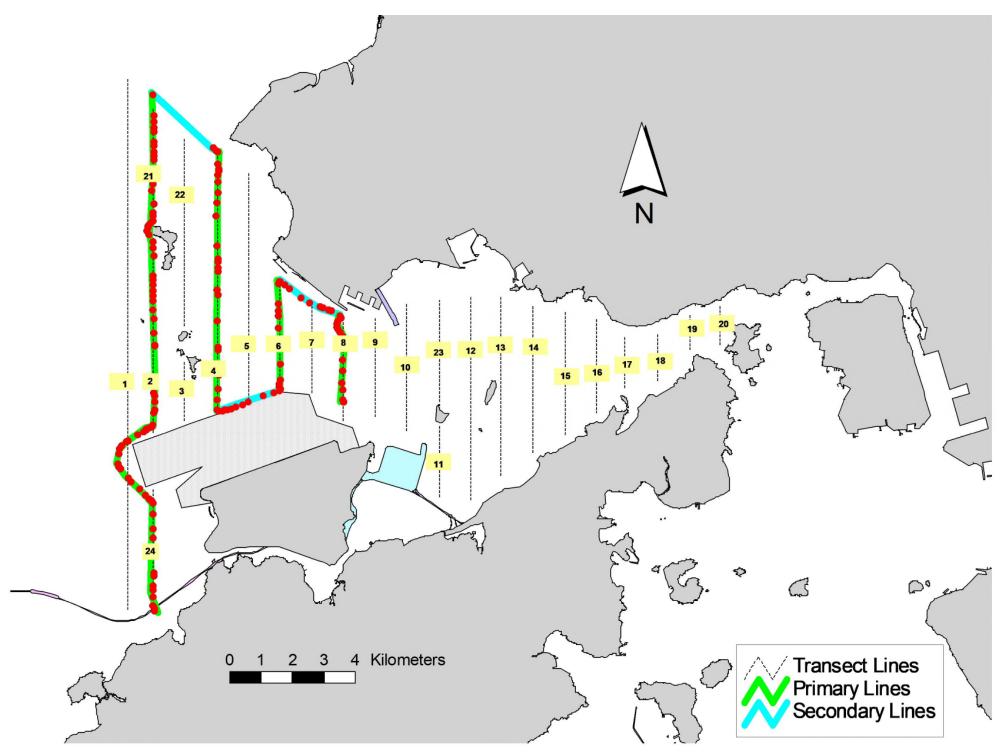


Figure 5. Survey Route on March 18th, 2025

Annex I. HKLR03 Survey Effort Database (March 2025)

(Abbreviations: BEAU = Beaufort Sea State; P = Primary Line Effort; S = Secondary Line Effort)

DATE	AREA	BEAU	EFFORT	SEASON	VESSEL	TYPE	P/S
11-Mar-25	NW LANTAU	2	34.97	SPRING	STANDARD36826	HKLR	Р
11-Mar-25	NW LANTAU	2	14.53	SPRING	STANDARD36826	HKLR	S
11-Mar-25	NE LANTAU	2	34.82	SPRING	STANDARD36826	HKLR	Р
11-Mar-25	NE LANTAU	2	12.58	SPRING	STANDARD36826	HKLR	S
12-Mar-25	NW LANTAU	1	12.27	SPRING	STANDARD36826	HKLR	Р
12-Mar-25	NW LANTAU	2	13.20	SPRING	STANDARD36826	HKLR	Р
12-Mar-25	NW LANTAU	1	2.91	SPRING	STANDARD36826	HKLR	S
12-Mar-25	NW LANTAU	2	8.02	SPRING	STANDARD36826	HKLR	S
14-Mar-25	NW LANTAU	2	9.10	SPRING	STANDARD36826	HKLR	Р
14-Mar-25	NW LANTAU	3	27.50	SPRING	STANDARD36826	HKLR	Р
14-Mar-25	NW LANTAU	2	2.40	SPRING	STANDARD36826	HKLR	S
14-Mar-25	NW LANTAU	3	10.50	SPRING	STANDARD36826	HKLR	S
14-Mar-25	NE LANTAU	2	6.32	SPRING	STANDARD36826	HKLR	Р
14-Mar-25	NE LANTAU	3	29.34	SPRING	STANDARD36826	HKLR	Р
14-Mar-25	NE LANTAU	2	4.10	SPRING	STANDARD36826	HKLR	S
14-Mar-25	NE LANTAU	3	9.64	SPRING	STANDARD36826	HKLR	S
18-Mar-25	NW LANTAU	2	2.60	SPRING	STANDARD36826	HKLR	Р
18-Mar-25	NW LANTAU	3	23.76	SPRING	STANDARD36826	HKLR	Р
18-Mar-25	NW LANTAU	2	2.30	SPRING	STANDARD36826	HKLR	S
18-Mar-25	NW LANTAU	3	6.14	SPRING	STANDARD36826	HKLR	S



APPENDIX I

Mudflat Monitoring Results







Figure 2.1. Locations of sampling zones. The study site was divided into three sampling zones (TC1, TC2, TC3) in Tung Chung Bay and one zone in San Tau (ST) (map generated from Google Map).





TC3





Figure 2.2 *Photographic record of the environment in every sampling zone. (March 2025)*







TC1

TC3



Boat wreckage



Trash gill net



Trash gill net





A tangled horseshoe crab on a trash net

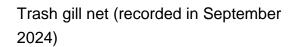
ST

Trash gill net and hand trolley

(record in June 2017) Figure 2.3 Examples of photographic record of the big trash found on the mudflat.







Trash nets deposited at ST for several years, where horseshoe crab occasionally tangled on them (record in September 2024)



Trash gill net (recorded in December

2024)

Trash nets deposited at Tc3, where a

Trash nets deposited at Tc3, where a horseshoe crab was tangled on it (record in December 2024)

Figure 2.3 (Continued) *Examples of photographic record of the big trash found on the mudflat.*







Trash gill net at TC3 (March 2025)

Trash at ST (March 2025)

Figure 2.3 (Continued) *Examples of photographic record of the big trash found on the mudflat.*



ST Carcinoscorpius rotundicauda



ST Tachypleus tridentatus



Sep. 2023

Figure 3.1 Examples of photographic records of horseshoe crab Carcinoscorpius rotundicauda (Mar 2023), Tachypleus tridentatus (September 2023).





Photo taken in March 2024



Photo taken in September 2024



Photo taken in December 2024



Photographic records of horseshoe crabs, Tachypleus tridentatus in March 2025)

Figure 3.1 (Cont'd) Examples of photographic records of horseshoe crabs.



	TC1	TC2	TC3	ST
Search duration (hr)	2	2	3	3
Carcinoscorpius				
rotundicauda				
No. of individuals	0	0	0	0
Mean prosomal width (mm)	١	١	\	١
Max. prosomal width (mm)	١	١	\	١
Min. prosomal width (mm)	١	١	٨	\
Search record (ind. hr-1 person-	0	0	0	0
1)				
Tachypleus tridentatus				
No. of individuals	0	0	1	3
Mean prosomal width (mm)	١	١	44	54
Max. prosomal width (mm)	١	١	44	62
Min. prosomal width (mm)	١	١	44	46
Search record (ind. hr-1 person-	0	0	0.33	1.0
1)				

Table 3.1. Summary of horseshoe crab survey in December 2024



March 2015 - ST



June 2017 – TC2





(Female) **June 2017 – TC3** (Male)



Figure 3.2 Photographic records of mating pairs of horseshoe crab



December 2017 – TC3



June 2018 - TC3



(Female) (Male)Figure 3.2(Cont'd) Photographic records of mating pair of horseshoe crabs



March 2019 – TC2

June 2019 – TC3



March 2020 – TC1

June 2022 – TC3



Figure 3.2 (Cont'd). Photographic records of mating pairs of horseshoe crabs





Figure 3.3 Photographic records of newly hatched individuals of horseshoe crab (September 2018)

TC2

TC1



Carcinoscorpius rotundicauda June 2017



December 2017



December 2018




March 2019



Figure 3.4 Photographic records of large individuals (>100 mm) of horseshoe crabs were excluded from data analysis



Tachypleus tridentatus September 2017



June 2019



March 2020



June 2022



September 2022



September 2023



Figure 3.4 (Cont'd) Photographic records of large individuals (>100 mm) of horseshoe crabs records were excluded from data analysis



Carcinoscorpius rotundicauda December 2024

Dead horseshoe specimen March 2025



Figure 3.4 (Cont'd) Photographic records of large individuals (>100 mm) of horseshoe crabs records were excluded from data analysis



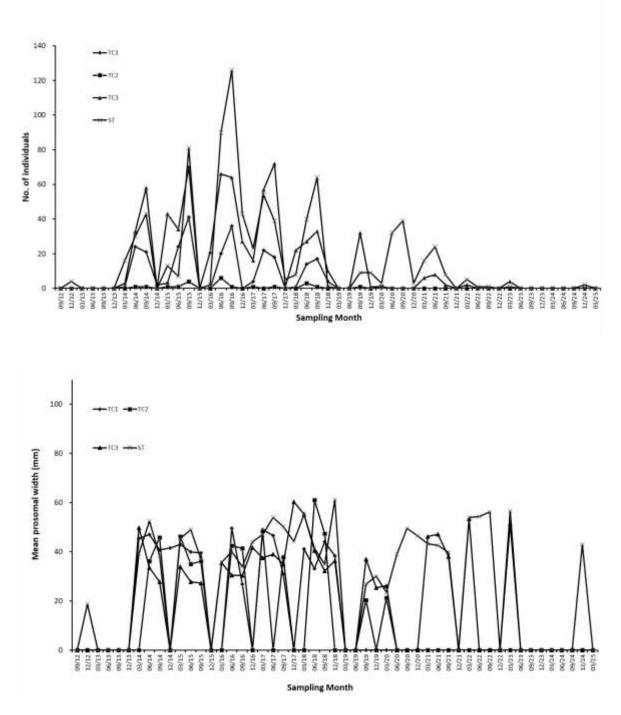


Figure 3.5 Changes of number of individuals mean prosomal width and search record of horseshoe crab Carcinoscorpius rotundicauda in every sampling zone along the sampling months



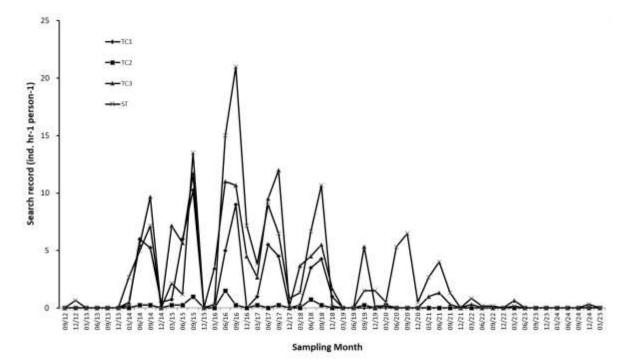


Figure 3.5 (Cont'd) Changes of number of individuals mean prosomal width and search record of horseshoe crab Carcinoscorpius rotundicauda in every sampling zone along the sampling months



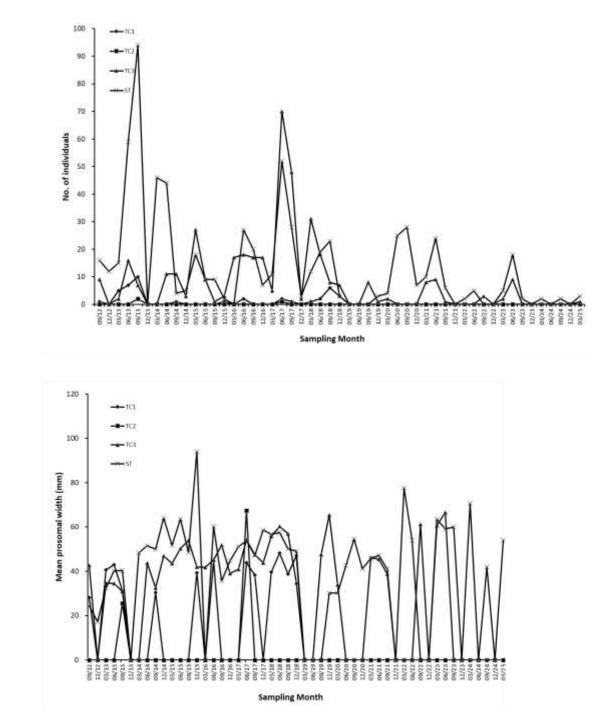


Figure 3.6 Changes of number of individuals mean prosomal width and search record of horseshoe crab Tachypleus tridentatus in every sampling zone along the sampling months



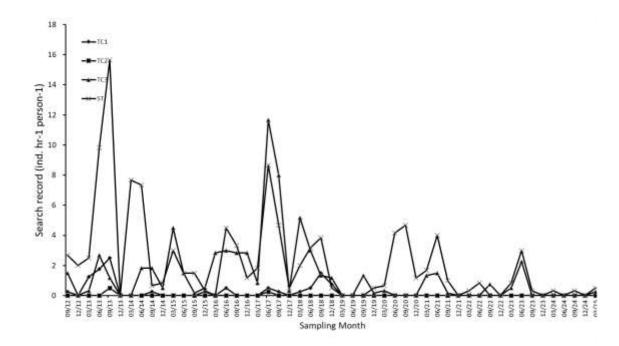


Figure 3.6 (Cont'd) Changes of number of individuals mean prosomal width and search record of horseshoe crab Tachypleus tridentatus in every sampling zone along the sampling months



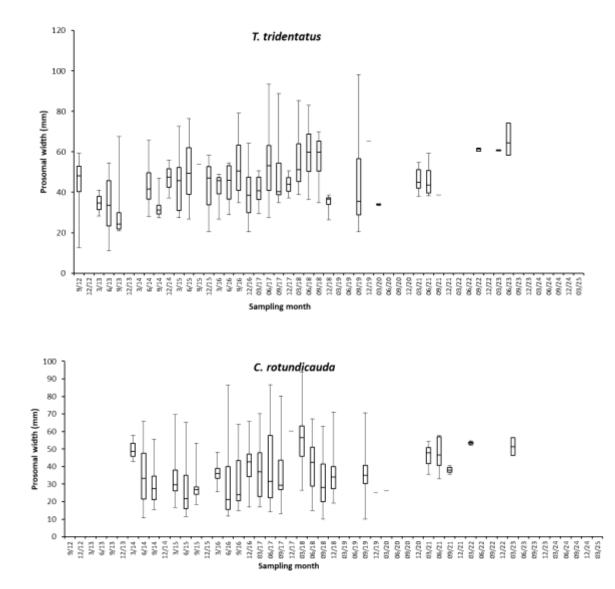


Figure 3.7 Box plot of prosomal width of horseshoe crab in the sampling zone TC3 along the sampling months. (The box represents 50% of the sample (upper to lower quartile) with a middle line showing the median value. The upper whisker and lower whisker showed the 25% of sample above upper quartile and below the lower quartile respectively)



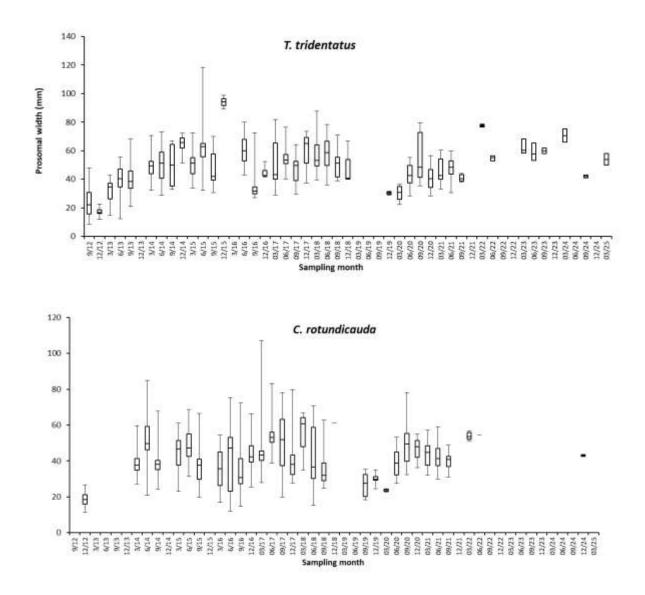


Figure 3.8 Box plot of prosomal width of horseshoe crab in the sampling zone ST along the sampling months. (The box represents 50% of the sample (upper to lower quartile) with a middle line showing the median value. The upper whisker and lower whisker showed the 25% of sample above upper quartile and below the lower quartile respectively.)



Photos below: Brown filamentous algae bloom at ST, March 2022



Photos below: Brown filamentous algae at seagrass bed at ST disappeared, June 2022

Halophila ovalis covered large area of mudflat



Figure 3.9 Examples of Photographic record of seagrass beds.



Halophila ovalis (left) and Zostera japonica (right) in ST June 2024



Halophila ovalis in TC3, September 2024



Seagrass bed (Zostera japonica) at ST, March 2025



Figure 3.10 Photographic records of seagrass beds in 2024 and 2025 survey.



Halophila ovalis (below left) and Zostera japonica (below right) in ST September 2024



Photo shown disappearance of seagrass bed in December 2024



Photo shown seagrass bed, Zostera japonica, in March 2025



Figure 3.10 (Cont'd) Photographic records of seagrass beds in 2024 and 2025 survey



Table 3.2. Summary of seagrass beds survey

Sampling zone	TC3	ST	ST
	Halophila ovalis	Halophila ovalis	Zostera japonica
Number of patches	0	0	1
Total area (m ²)	0	0	25
Average area (m ²)	0	0	25



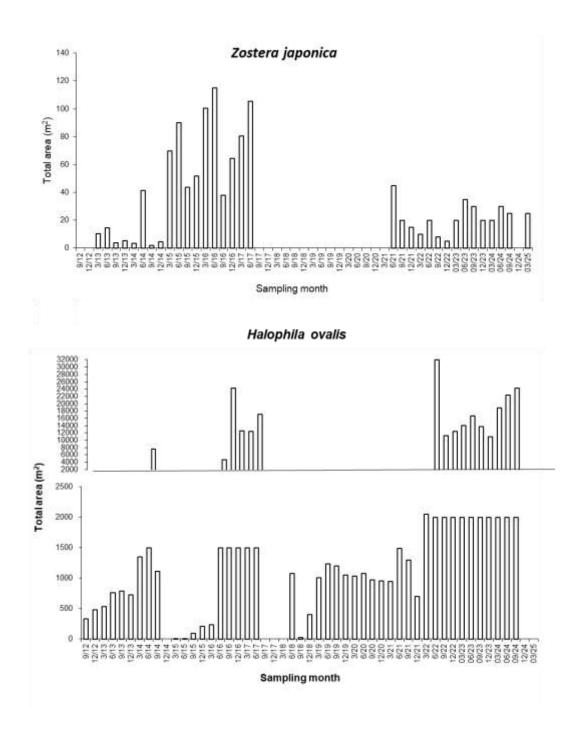


Figure 3.11 Temporal changes of estimated total area of seagrass beds in ST.



June 2014



December 2014 (no seagrass)



September 2015



September 2017-March 2018 (no seagrass)





September 2018





Figure 3.12 Comparison of pictures taken in different sampling months shows the successive disappearance and recolonization of seagrass beds in ST. The picture of December 2018 was lacking due to night-dawn survey time.



March 2019



September 2019



March 2020

File: 876-R51-250325-TC mudflat-EM-A-Eco M R





December 2019



June 2020



Figure 3.12 (Cont'd) Comparison of pictures taken in different sampling months shows the successive disappearance and recolonization of seagrass beds in ST.



September 2020

March 2021







June 2021





September 2021

December 2021



Figure 3.12 (Cont'd) Comparison of pictures taken in different sampling months shows the successive disappearance and recolonization of seagrass beds in ST.



March 2022

June 2022



September 2022

December 2022





March 2023

June 2023



Figure 3.12 (Cont'd) Comparison of pictures taken in different sampling months shows the successive disappearance and recolonization of seagrass beds in ST.



September 2023



December 2023



March 2024



September 2024



December 2024 (no seagrass)



Figure 3.12 (Cont'd) Comparison of pictures taken in different sampling months shows the successive disappearance and recolonization of seagrass beds in ST. All seagrasses disappeared at both ST and CT3 in December 2024.



Newly re-generated seagrass, March 2025 March 2025 (no seagrass)



Figure 3.12 (Cont'd) Comparison of pictures taken in different sampling months shows the successive disappearance and recolonization of seagrass beds in ST. All seagrasses disappeared at both ST and CT3 in December 2024, it is partially regenerated at ST in March 2025.




Percentage					
Sampling zone	Tidal level	Gravels and Boulders	Sands	Soft mud	
TC4		00	20	0	
TC1	Н	80	20	0	
	Μ	10	85	5	
	L	0	10	90	
TC2	н	85	15	0	
	М	10	85	5	
	L	0	5	95	
TC3	н	90	5	5	
	М	10	10	80	
	L	0	5	95	
ST	н	90	10	0	
	М	10	85	5	
	L	2	8	90	

Table 3.3. Relative distribution (%) of types of substratum along the horizontal transectat every tidal level and in every sampling zone.


H: 2.0 m above C.D.; M: 1.5 m above C.D.; L: 1.0 m above C.D.



Figure 3.13 Examples of photographic records of quadrat for intertidal soft shore community survey in March 2025 (H: 2.0 m above C.D.; M: 1.5 m above C.D.; L: 1.0 m above C.D.)









Phylum	Total Abundance	%	Density (ind. m ⁻²)	Number of Taxon
<u>Mar 2025</u>				
Mollusca	6485	87.6	216	32
Arthropoda	519	7.0	17	6
Annelida	98	1.3	3	3
Sipuncula	173	2.3	6	2
Nemertea	46	0.6	2	1
Cnidaria	65	0.9	2	1
Platyhelminthes	15	0.2	1	1
Total	7401			

Table 3.4 Total abundance, density and number of taxon of every phylum

0.0 %: Total abundance of the phylum is less than 0.1% of relative abundance.

0 ind. m^{-2} : Density of the phylum is less than 1 ind. m^{-2} .



Table 3.5 The number of individuals, relative abundance (percentage) and density of each phylum in every sampling zone

		D	ensity		D	ensity		D	ensity		D	ensity
Phylum	TC1	% (ind. m [.]	TC2	% (i	nd. m [.]	тС3	% (i	nd. m [.]	ST	% (i	ind. m [.]
			²)			²)			²)			²)
Mollusca	1577	88.2	210	1496	84.4	199	1755	89.6	234	1657	88.0	221
Arthropoda	124	6.9	17	208	11.7	28	85	4.3	11	102	5.4	14
Annelida	38	2.1	5	0	0.0	0	40	2.0	5	20	1.1	3
Sipuncula	27	1.5	4	23	1.3	3	58	3.0	8	65	3.5	9
Nemertea	0	0.0	0	13	0.7	2	6	0.3	1	27	1.4	4
Cnidaria	21	1.2	3	32	1.8	4	0	0.0	0	12	0.6	2
Platyhelminthes	0	0.0	0	0	0.0	0	15	0.8	2	0	0.0	0
Sub-total	1787			1772			1959			1883		

0.0 %: Total abundance of the phylum is less than 0.1% of relative abundance of the sampling zone.

0 ind. m⁻²: Density of the phylum is less than 1 ind. m⁻² of the sampling zone.



Table 3.6 The abundant species (relative abundance >10%) in every sampling zone

Sampling zone TC1	Group	Species	Mean density (ind. m ⁻²)	Relative abundance (%)	Cumulative relative abundance (%)
High	Bi	Saccostrea cucullata	106	39	39
	G	Monodonta labio	56	21	60
Mid	Bi	Saccostrea cucullata	79	32	32
	G	Monodonta labio	48	19	51
	G	Batillaria zonalis	32	13	64
Lev.	0	Datillaria multifarmia	44	01	24
Low	G	Batillaria multiformis	41	21	21
	G	Nodilittorina radiata	38	19	40
	Bi	Barbatia virescens	36	18	58

Bi = Bivalve, G =



Table 3.6(Cont'd) The abundant species (relative abundance >10%) in every sampling zone

Sampling zone TC2	Group	Species	Mean density (ind. m ⁻²)	Relative abundance (%)	Cumulative relative abundance (%)
High	Bi	Saccostrea cucullata	97	35	35
	G	Monodonta labio	57	21	56
	G	Batillaria multiformis	40	141	197
Mid	Bi	Saccostrea cucullata	76	33	33
	G	Monodonta labio	40	16	49
	G	Batillaria zonalis	34	14	63
Low	Bi	Barbatia virescens	44	23	23
	G	Batillaria multiformis	31	16	39

Bi = Bivalve, G =



Table 3.6(Cont'd) The abundant species (relative abundance >10%) in every sampling zone

Sampling zone TC3	Group	Species	Mean density (ind. m ⁻²)	Relative abundance (%)	Cumulative relative abundance (%)
High	Bi	Saccostrea cucullata	112	40	40
	G	Monodonta labio	58	21	61
Mid	Bi	Saccostrea cucullata	102	39	39
	G	Monodonta labio	51	19	58
Low	Bi	Barbatia virescens	58	25	25
	G	Lunella granulata	33	14	39
	G	Batillaria multiformis	34	14	53

Bi = Bivalve, G =



Table 3.6(Cont'd) The abundant species (relative abundance >10%) in every sampling zone

Sampling zone ST	Group	Species	Mean density (ind. m ⁻²)	Relative abundance (%)	Cumulative relative abundance (%)
High	Bi	Saccostrea cucullata	96	32	32
	G	Monodonta labio	52	17	49
Mid	Bi	Saccostrea cucullata	84	34	34
	G	Monodonta labio	45	18	52
Low	G	Batillaria zonalis	55	27	27
	G	Lunella granulata	38	18	45

Bi = Bivalve, G =



Table 3.7 Mean values of species number, density, Shannon-Weaver Diversity Index (H') and Pielou's Species Evenness (J) at every tidal level and in every sampling zone

Samling	Tidal	Mean species number	Mean species number	Mean density	Mean density	Maan L!	Mean H' across	Mean J	Mean J across
zone	Tidal	(spp. 0.25m-2)	across tidal levels	(ind. m-2)	across tidal levels	Mean H'	tidal levels		tidal levels
TC1	Н	16	16	253	227	2.1	2.17	0.8	0.83
	М	15		235		2.1		0.8	
	L	16		194		2.3		0.9	
TC2	Н	16	16	273	226	2.1	2.20	0.7	0.80
	М	16		230		2.2		0.8	
	L	15		175		2.3		0.9	
ТСЗ	Н	16	17	285	243	1.9	2.17	0.7	0.77
	М	18		226		2.3		0.8	
	L	16		217		2.3		0.8	
ST	Н	16	16	264	258	2.1	2.17	0.8	0.77
	М	17		293		2.1		0.7	
	L	16		216		2.3		0.8	



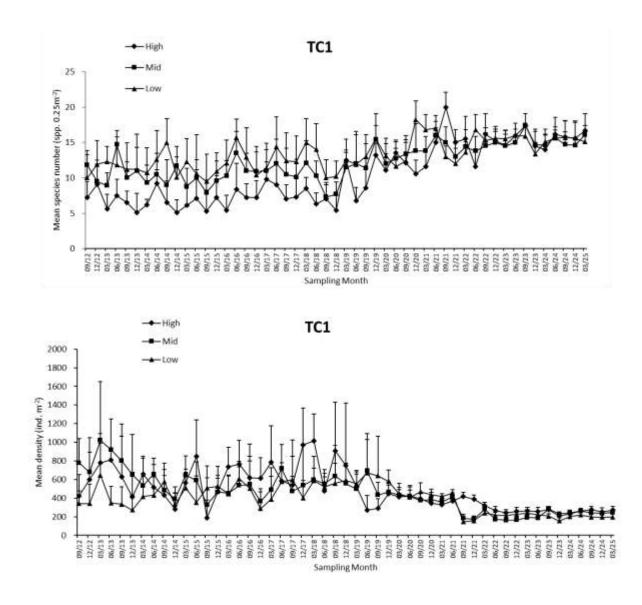


Figure 3.14 Temporal changes of mean number of species, mean density, Shannon-Weaver Diversity Index (H') and Pielou's Species Evenness (J) (mean + SD)at every tidal level in sampling zone TC1



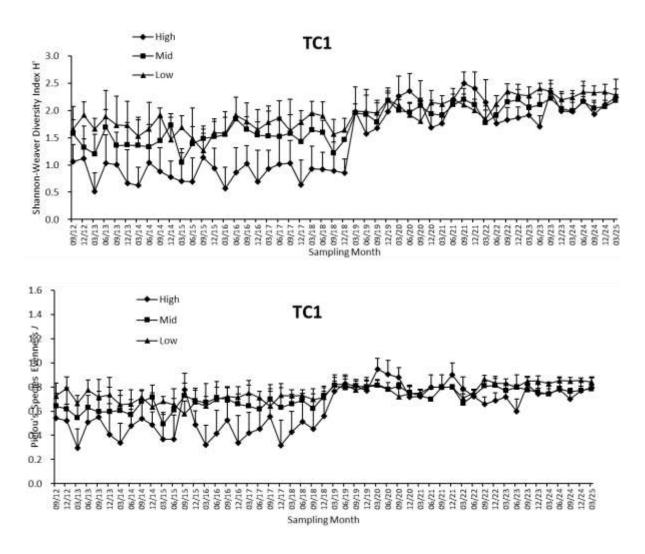
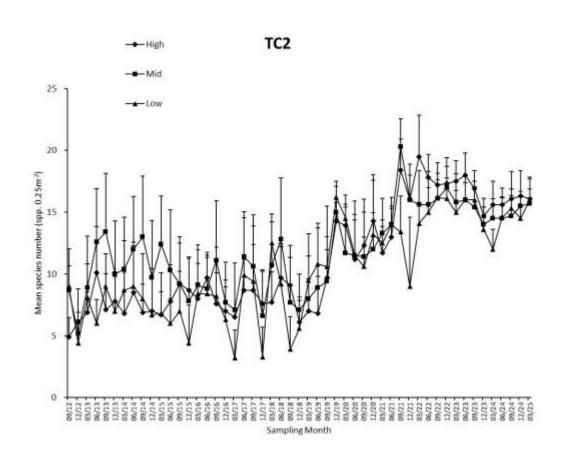


Figure 3.14(Cont'd) Temporal changes of mean number of species, mean density, Shannon-Weaver Diversity Index (H') and Pielou's Species Evenness (J) (mean + SD)at every tidal level in sampling zone TC1





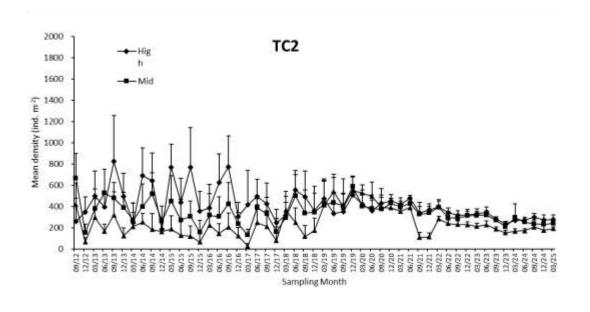


Figure 3.15 Temporal changes of mean number of species, mean density, Shannon-Weaver Diversity Index (H') and Pielou's Species Evenness (J) (mean + SD) at every tidal level in sampling zone TC2.



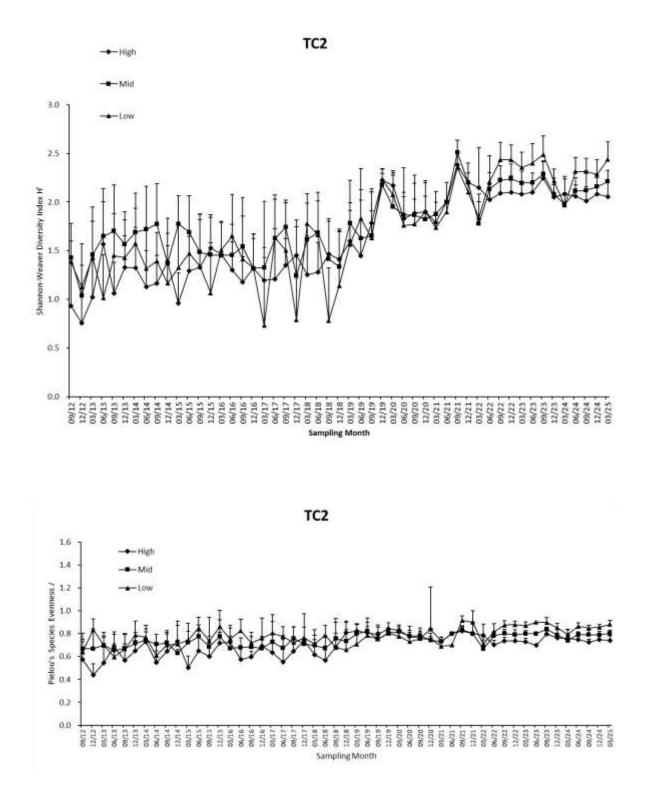
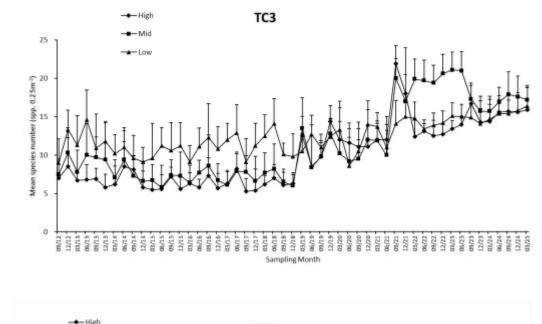


Figure3.15 (Cont'd) Temporal changes of mean number of species, mean density, Shannon-Weaver Diversity Index (H') and Pielou's Species Evenness (J) (mean + SD) at every tidal level in sampling zone TC2.





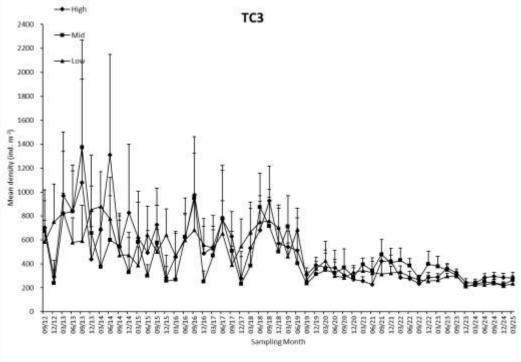


Figure 3.16 Temporal changes of mean number of species, mean density, Shannon-Weaver Diversity Index (H') and Pielou's Species Evenness (J) (mean + SD) at every tidal level in sampling zone TC3.



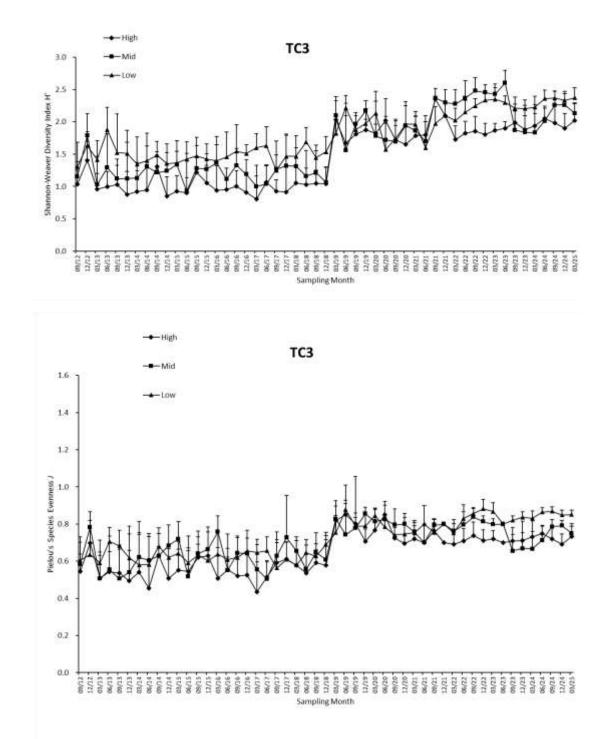
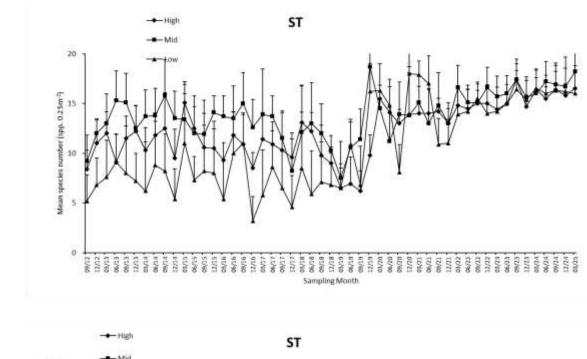


Figure 3.16 (Cont'd) Temporal changes of mean number of species, mean density, Shannon-Weaver Diversity Index (H') and Pielou's Species Evenness (J) (mean + SD) at every tidal level in sampling zone TC3.





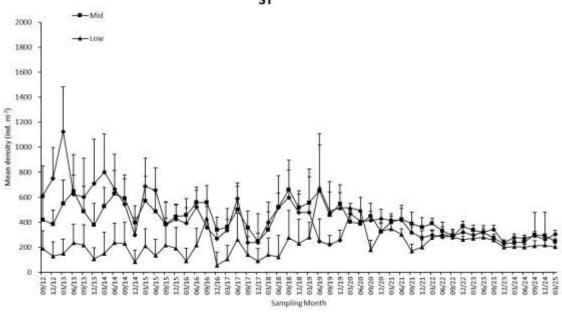
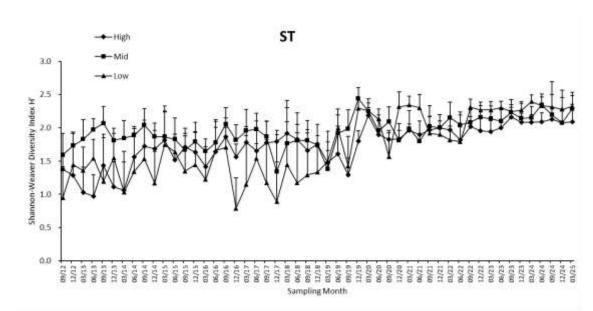


Figure 3.17 Temporal changes of mean number of species, mean density, Shannon-Weaver Diversity Index (H') and Pielou's Species Evenness (J) (mean + SD) at every tidal level in sampling zone ST.





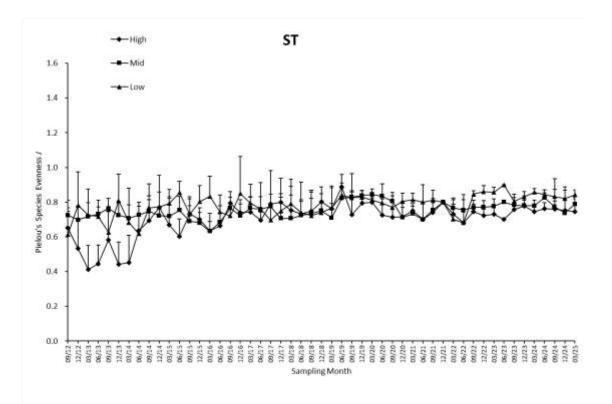


Figure 3.17(Cont'd) Temporal changes of mean number of species, mean density, Shannon-Weaver Diversity Index (H') and Pielou's Species Evenness (J) (mean + SD) at every tidal level in sampling zone ST.



4 **REFERENCES**

AFCD, 2018. Potamidid Snails in Hong Kong Mangrove. Agriculture, Fisheries and Conservation Department Newsletter - Hong Kong Biodiversity Issue #25, 2-11.

Chan, K.K., Caley, K.J., 2003. Sandy Shores, Hong Kong Field Guides 4. The Department of Ecology & Biodiversity, The University of Hong Kong. pp 117.

Dai, A.Y., Yang, S.L., 1991. Crabs of the China Seas. China Ocean Press. Beijing.

Dong, Y.M., 1991. Fauna of Zhe Jiang Crustacea. Zhejiang Science and Technology Publishing House. Zhejiang.

EPD, 1997.Technical Memorandum on Environmental Impact Assessment Process (1st edition). Environmental Protection Department, HKSAR Government.

Fauchald, K., 1977. The polychaete worms. Definitions and keys to the orders, families and genera. Natural History Museum of Los Angeles County, Science Series 28. Los Angeles, U.S.A.

Fong, C.W., 1998. Distribution of Hong Kong seagrasses. In: *Porcupine!* No. 18. The School of Biological Sciences, The University of Hong Kong, in collaboration with Kadoorie Farm & Botanic Garden Fauna Conservation Department, p10-12.

Li, H.Y., 2008. The Conservation of Horseshoe Crabs in Hong Kong. MPhil Thesis, City University of Hong Kong, pp 277.

Longstaff, B.J., Dennison, W.C., 1999. Seagrass survival during pulsed turbidity events: the effects of light deprivation on the seagrasses *Halodule pinifolia* and *Halophila ovalis*. Aquatic Botany 65 (1-4), 105-121.

Longstaff, B.J., Loneragan, N.R., O'Donohue, M.J., Dennison, W.C., 1999. Effects of light deprivation on the survival and recovery of the seagrass *Halophila ovalis* (R. Br.) Hook. Journal of Experimental Marine Biology and Ecology 234 (1), 1-27.

Nakaoka, M., Aioi, K., 1999.Growth of seagrass *Halophila ovalis* at dugong trails compared to existing within-patch variation in a Thailand intertidal flat. Marine Ecology Progress Series 184, 97-103.



Pielou, E.C., 1966. Shannon's formula as a measure of species diversity: its use and misuse. American Naturalist 100, 463-465.

Qi, Z.Y., 2004. Seashells of China. China Ocean Press. Beijing, China.

Qin, H., Chiu, H., Morton, B., 1998. Nursery beaches for Horseshoe Crabs in Hong Kong. In: *Porcupine!* No. 18. The School of Biological Sciences, The University of Hong Kong, in collaboration with Kadoorie Farm & Botanic Garden Fauna Conservation Department, p9-10.

Shannon, C.E., Weaver, W., 1963. The Mathematical Theory of Communication. Urbana: University of Illinois Press, USA.

Shin, P.K.S., Li, H.Y., Cheung, S.G., 2009.Horseshoe Crabs in Hong Kong: Current Population Status and Human Exploitation. Biology and Conservation of Horseshoe Crabs (part 2), 347-360.

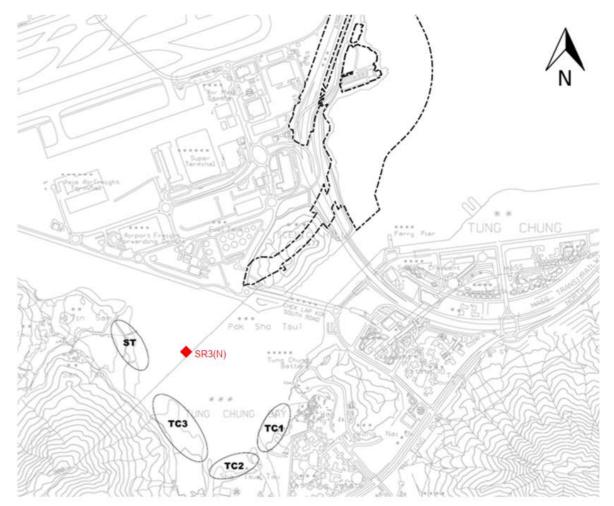
Supanwanid, C., 1996. Recovery of the seagrass *Halophila ovalis* after grazing by dugong. In: Kuo, J., Philips, R.C., Walker, D.I., Kirkman, H. (eds), Seagrass biology: Proc Int workshop, Rottenest Island, Western Australia. Faculty of Science, The University of Western Australia, Nedlands, 315-318.

Vermaat, J.E., Agawin, N.S.R., Duarte, C.M., Fortes, M.D., Marba. N., Uri, J.S., 1995. Meadow maintenance, growth and productivity of a mixed Philippine seagrass bed. Marine Ecology Progress Series 124, 215-225.

Yang, D.J, Sun, R.P., 1988. Polychaetous annelids commonly seen from the Chinese waters (Chinese version). China Agriculture Press, China.



Annex I. Location of sampling zones (map from ATKINS China Ltd.)





Annex II Record of horseshoe crab survey in every sample	plina zone.
--	-------------

No. Sub. GPS coordinate	Ind. # / Prosomal width (mm)	nd. # & Prosomal width (mm)
Sampling site TC1 (Search hour = 2 hrs)	Carcinoscorpius rotundicauda	Tachypleus tridentatus
No record		
No. of ind.		
Sampling site TC2 (Search hour = 2 hrs)	Carcinoscorpius rotundicauda	Tachypleus tridentatus
No record		
No. of ind.		
Sampling site TC3 (Search hour = 3 hrs)	Carcinoscorpius rotundicauda	Tachypleus tridentatus
1 M 22°17'00.3"N 113°55'42.4"E	0	1 44
No. of ind.	0	1
Sampling site ST (Search hour = 3 hrs)	Carcinoscorpius rotundicauda	Tachypleus tridentatus
1 M 22°17'13.9"N 113°55'33.4"E	0	1 62
2 M 22°17'12.8"N 113°55'33.4"E	0	1 46
3 M 22°17'12.8"N 113°55'33.4"E		1 54
No. of ind.	0	3

Remark: Ind. #: number of Individuals (individuals in a group are shown in the same row)

<u>Underlined</u>: size of mating pair or large individual (excluded from data analysis)

Sub.: Substratum type; G = Gravel and Boulders, M = Soft mud, S = Sand



Estimated	Estimated		
area (m²)	coverage (%)	GPS coordinate	Remark
TC1& TC2	(search hour = 2 hrs)		
No record			
TC3 Haloph	nila ovalis (search hou	r = 3 hrs)	
Disappeare	d / No record		
ST Zostera	Japonica (search hou	r = 3 hrs)	
25	40-60	22°17'010"N 113°55'032"E	A horizontal strand of seagrass bed nearby the seaward side of mangrove
area at tidal	l level 2.0 m above C.D).	

Annex III Record of seagrass beds survey in every sampling zone.

ST Halophila ovalis (search hour = 3 hrs)

Disappeared / No record



Appendix IV. Taxonomic resolution of every recorded species of intertidal soft shore community survey.

Kingdom	Phylum	Class	Order	Family	Species
Animalia	Annelida	Polycheata	Phyllodocida	Nereididae	Nereididae spp.
Animalia	Annelida	Polycheata	Sabellida	Sabellidae	Sabellidae imbricatus
Animalia	Arthropoda	Malacostraca	Decapoda	Grapsidae	Gaetice depressus
Animalia	Arthropoda	Malacostraca	Decapoda	Grapsidae	Metopograpsus latifrons
Animalia	Arthropoda	Malacostraca	Decapoda	Grapsidae	Metopograpsus quadridentatus
Animalia	Arthropoda	Malacostraca	Decapoda	Paguridae	Pagurus dubius
Animalia	Arthropoda	Malacostraca	Decapoda	Varuniae	Hemigrapsus penicillatus
Animalia	Arthropoda	Maxillopoda	Sessilia	Balanidae	Balanus amphitrite
Animalia	Cnidaria	Anthozoa	Actiniaria	Diadumenidae	Diadumene lineata
Animalia	Mollusca	Bivalvia	Arcoida	Arcidae	Barbatia virescens
Animalia	Mollusca	Bivalvia	Mytioida	Mytilidae	Brachidontes variabilis
Animalia	Mollusca	Bivalvia	Mytioida	Mytilidae	Xenostrobus atratus
Animalia	Mollusca	Bivalvia	Ostreoida	Ostreidae	Saccostrea cucullata
Animalia	Mollusca	Bivalvia	Venerida	Veneridae	Ruditapes philippinarum
Animalia	Mollusca	Bivalvia	Venerida	Glauconomidae	Glauconome chinensis
Animalia	Mollusca	Bivalvia	Venerida	Veneridae	Anomalocardia squamosa
Animalia	Mollusca	Gastropoda	Archaeogastropoda	Trochidae	Monodonta labio
Animalia	Mollusca	Gastropoda	Archaeogastropoda	Turbinidae	Lunella coronata
Animalia	Mollusca	Gastropoda	Archaeogastropoda	Turbinidae	Lunella granulata
Animalia	Mollusca	Gastropoda	Caenogastropoda	Batillariidae	Batillaria multiformis
Animalia	Mollusca	Gastropoda	Caenogastropoda	Batillariidae	Batillaria zonalis
Animalia	Mollusca	Gastropoda	Caenogastropoda	Potamididae	Pirenella asiatica
Animalia	Mollusca	Gastropoda	Caenogastropoda	Potamididae	Pirenella incisa
Animalia	Mollusca	Gastropoda	Cycloneritimorpha	Neritidae	Clithon faba
Animalia	Mollusca	Gastropoda	Cycloneritimorpha	Neritidae	Clithon retropictus
Animalia	Mollusca	Gastropoda	Cycloneritimorpha	Neritidae	Nerita chamaeleon
Animalia	Mollusca	Gastropoda	Cycloneritimorpha	Neritidae	Nerita lineata
Animalia	Mollusca	Gastropoda	Cycloneritimorpha	Neritidae	Nerita polita
Animalia	Mollusca	Gastropoda	Cycloneritimorpha	Neritidae	Nerita squamulata
Animalia	Mollusca	Gastropoda	Littorinimorpha	Littorinidae	Littoraria articulata
Animalia	Mollusca	Gastropoda	Neogastropoda	Muricidae	Thais clavigera
Animalia	Mollusca	Gastropoda	Neotaenioglossa	Littorinidae	Nodilittorina radiata



Animalia	Mollusca	Gastropoda	Patellogastropoda	Lottiidae	Lottia dorsuosa
Animalia	Mollusca	Gastropoda	Patellogastropoda	Lottiidae	Lottia luchuana
Animalia	Mollusca	Gastropoda	Patellogastropoda	Lottiidae	Nipponacmea concinna
Animalia	Mollusca	Gastropoda	Trochida	Tegulidae	Chlorostoma argyrostomum
Animalia	Mollusca	Gastropoda		Lottiidae	Patelloida pygmaea
Animalia	Mollusca	Polyplacophora	Chitonida	Ischnochitonidae	Lepidozona spp.
Animalia	Nemertea				Nemertea spp.
Animalia	Platyhelminthes				Platyhelminthes sp.
Animalia	Sipuncula	Sipunculidae	Golfingiida	Sipunculidae	Siphonosoma sp.
Animalia	Sipuncula	Sipunculidae	Golfingiida	Sipunculidae	Sipunculus nudus



Annex V. List of recorded fauna of intertidal soft shore community survey in every sampling zone

time

Mar 2025	Sampling Zone TC1
11101 2020	

High tidal level (2.0 m above C.D.)

		1		2		3		4		5		6		7		8		9		10		
Gp	Taxon	Q	С	Q	С	Q	С	Q	С	Q	С	Q	С	Q	С	Q	С	Q	С	Q	С	Sub- total
Ba	Balanus amphitrite			3		2						1	1			1		1		0		9
Bi	Barbatia virescens	0				2	1	0	1	2		0		1		3	1					11
Bi	Brachidontes variabilis	1		0		1	1					2						0		2		7
Bi	Glauconome chinensis	0				2		0		0		2		1	1	1				0		7
Bi	Saccostrea cucullata	2		3		2		3		2		2		2		26		33		23		265
И	Saccosirea cucunata	4		0		4		0		8		6		1		20		33		23		200
Bi	Xenostrobus atratus	0						0		2	1	1		2		2				1		9
2	Gaetice depressus	1				3	1	2		2		2		0		1				2		14
2	Metopograpsus latifrons	1				3				2		3	1	0		3				0		13
2	Pagurus dubius	3		0		0				3		1		1		0		0				8
3	Batillaria multiformis			1		2		3				2		3		2		3		0		16
3	Batillaria zonalis	1		3	1	1		2				0				2	1	1	1	1		14
Cn	Diadumene lineata	1		0				1						3		3		0		1	1	10
3	Cellana toreuma			2					1	2		3	1	2				1		0		12
3	Chlorostoma argyrostomum	0		3		1		0		4				1	1	2		1	1	0		14
G	Clithon faba	1		1		2		1		3	1	0		2		0		1		1	1	14

Ecological impact mudflat monitoring (Quarterly) at Tung Chung 2025/03



																			Tota	681
Sp	Siphonosoma sp.	1							0		0		1					1		3
Po	Lepidozona spp.	2		1	2		2				1	1	2		0		2	0		13
Ρ	Sabellidae imbricatus			0		1			1				0		1		0	0	1	4
G	Pirenella asiatica	2	1	0	4			1	1		0		0		2		0	0		11
Р	Nereididae spp.	0					2		2		2				0	1				7
G	Patelloida pygmaea	2		1									2		2		2			9
G	Nodilittorina radiata	1		1			2		1	1			0				1	0		7
G	Nipponacmea concinna	2		2	1	1	2	1	0		3		1		1		3	2		19
G	Monodonta labio	1		1	7		4		9		3		2		13		14	16		140
0	Manadanta Jahia	1		1	1		1		1		1		1		10		11	16		140
G	Lunella granulata	1		1			1		0		0		1		0		1			5
G	Lunella coronata			1	0			1	3		1		0		3	1	2	0		12
G	Lottia luchuana	1		1	1		3		1						1	1	1	1	1	12
G	Lottia dorsuosa	0					0		0	1	2	1	0		1			0		5
G	Littoraria articulata	0			2		0		2		2		1	1	2	1		0		11

Key for faunal groups (Gp):

Ba: Barnacle, Bi: Bivalve, C: Crab, Cn: Cnidarin, Eh: Echiuran, F: Fish, G: Gastropod, Hc: Hermit crab, Ne: Nemertean, OI: Oligochaete,

P: Polychaete, PI: Platyhelminthes, Po: Polyplacophores, S: Shrimp, Sc: Scaphopods, Sp: Sipunculan



Annex V (Cont'd). List of recorded fauna of intertidal soft shore community survey in every sampling zone

Mar 2025	Sampling Zone TC1	Mid	tida	ıl leve	el (1	.5 m	abov	ve C.	.D.)													
		1		2		3		4		5		6		7		8		9		10		
Gp	Taxon	Q	С	Q	С	Q	С	Q	С	Q	С	Q	С	Q	С	Q	С	Q	С	Q	С	Sub- total
Ba	Balanus amphitrite	0		1		1		1		0		1		1		1		0		0		6
Bi	Barbatia virescens		1	0		0		0				0				0						1
Bi	Brachidontes variabilis	0		1		1		1		0	1	1				2		0		0	1	8
Bi	Glauconome chinensis					2		2		0		2		1		1						8
Bi	Saccostrea cucullata	14		26		15		19		23		23		17		26		18		16		197
Bi	Xenostrobus atratus	1								1								0		1		3
С	Gaetice depressus	1	2	2	1	2		2		1		1		1		2	1	1		2		19
С	Hemigrapsus penicillatus	0		1	2		1	1	2	0		1	1	0		1				0		10
С	Metopograpsus latifrons	1		0		0		0		2		1		1		0		2		0		7
G	Batillaria multiformis	0			1					0								0	1	3		5
G	Batillaria zonalis	5		7		11		11		10	1	11		6		7		4		7		80
G	Chlorostoma argyrostomum	2	1							2		1		0				1		0	1	8
G	Clithon faba	1		1		0	1	0	1	1		0	1			1	1	2		2		12
G	Clithon retropictus	1				1		1		2	1					3		2				11
G	Littoraria articulata			2		0		0						2		2				0		6
G	Lottia dorsuosa	0				1		1		0	1	2		1		2		2		1	1	12
G	Lunella coronata	0		3			1	1		0	1	2	1	1		1		1		2		14

Ecological impact mudflat monitoring (Quarterly) at Tung Chung 2025/03



														Total	613	
Sp	Sipunculus nudus	1	1 1	1	1	1	1		1	1		1		1 1	12	
Sp	Siphonosoma sp.	0	0	0	0	0	3			0		2		2	7	
Po	Lepidozona spp.		2	0	0			0		0		1	1	0	4	
Р	Nereididae spp.	1			1	12	2 1	0			1	0		2	11	
G	Pirenella asiatica		2				0	2				1		1	6	
G	Patelloida pygmaea	1		1	1	2		1	1	3		1	1		12	
G	Nodilittorina radiata		2	0	0		3			0					5	
G	Nipponacmea concinna	6	0	2	0	5	0			0				2	15	
G	Nerita squamulata	0	0	0	0	0	2	3		0					5	
G	Monodonta labio	7	11	15	13	15	14	12		10		10		12	119	
G	Lunella granulata	2	0	3	0	3	0			0		1		1	10	

Key for faunal groups (Gp):

Ba: Barnacle, Bi: Bivalve, C: Crab, Cn: Cnidarin, Eh: Echiuran, F: Fish, G: Gastropod, Hc: Hermit crab, Ne: Nemertean, OI: Oligochaete,

P: Polychaete, PI: Platyhelminthes, Po: Polyplacophores, S: Shrimp, Sc: Scaphopods, Sp: Sipunculan



Annex V (Cont'd). List of recorded fauna of intertidal soft shore community survey in every sampling zone

Mar 2025	Sampling Zone TC1	Lov	<i>w</i> tid	al lev	/el (0).5 m	abo	ove C	.D.)													
		1		2		3		4		5		6		7		8		9		10		
Gp	Taxon	Q	С	Q	С	Q	С	Q	С	Q	С	Q	С	Q	С	Q	С	Q	С	Q	С	Sub- total
Ва	Balanus amphitrite			0		1				2		0		2		1		2		1		9
Bi	Barbatia virescens	1 1		1 2	1	3		1 0	1	1 3		7		8		12		9		4		91
Bi	Anomalocardiasquamosa	0		3		2		0		1	2	2		1		1		1				13
Bi	Brachidontes variabilis			0		2										0						2
Bi	Glauconome chinensis	2				1						2										5
Bi	Saccostrea cucullata					0				1	2	2		1				3		1	1	11
Bi	Xenostrobus atratus			2				1								1		1				5
С	Gaetice depressus			3		1				0				0		1		0				5
С	Hemigrapsus penicillatus	0	2			0				0		1		0		1		0		2		6
С	Metopograpsus latifrons					1		1														2
С	Pagurus dubius	2		2		2	1	2		1	1	0		1		3		1		0		16
Cn	Diadumene lineata			3		0		0		2		1		2		0		2		1		11
G	Batillaria multiformis	1 1		1 4		1 1		1 1		1 0		6		1 0		11		11		8		103
G	Batillaria zonalis											1				1				1		3
G	Chlorostoma argyrostomum	1		0	2	1		1	2	0		2		0				0		3		12

Ecological impact mudflat monitoring (Quarterly) at Tung Chung 2025/03



																			Tota	al	493
Sp	Sipunculus nudus	0		0				0				0				0			0		0
Sp	Siphonosoma sp.			1	1	0		1	1	0		0				1			0		5
Ро	Lepidozona spp.	1		0		0		0		0		0		1		0		1	1		4
Р	Sabellidae imbricatus	2				1				1		2		0		2		0	2		10
Р	Nereididae spp.	0		1		2		1		2		0				0			0		6
G	Nodilittorina radiata	8		1 1	1	9		1 1	1	9		7		8		11		11	7		94
G	Nipponacmea concinna					1				1				0		1	1	1			5
G	Nerita squamulata	0	1	2		1		2		1		1		2		1		1	2		14
G	Nerita polita	2		0				0													2
G	Nerita lineata	1		1		0		1		0				1		0					4
G	Monodonta labio			2	2	1		2	2	1				0		0		0			10
G	Lunella granulata	0		1	1			1	1				1	1				1		1	8
G	Lunella coronata	2		3		1	2	3		1	2										14
G	Lottia luchuana	1		0				0						4				2			7
G	Lottia dorsuosa											0				0			0		0
G	Littoraria articulata	3				1				1		4									9
G	Clithon retropictus					0		1		1				1	1	2		1			7

Key for faunal groups (Gp):

Ba: Barnacle, Bi: Bivalve, C: Crab, Cn: Cnidarin, Eh: Echiuran, F: Fish, G: Gastropod, Hc: Hermit crab, Ne: Nemertean, Ol: Oligochaete, P: Polychaete, Pl: Platyhelminthes, Po: Polyplacophores, S: Shrimp, Sc: Scaphopods, Sp: Sipunculan



Annex V (Cont'd). List of recorded fauna of intertidal soft shore community survey in every sampling zone

Mar 2025	Sampling Zone TC2	Hig	h tida	al lev	vel (2	2.0 m	abc	ove C	:.D.)													
		1		2		3		4		5		6		7		8		9		10		
Gp	Taxon	Q	С	Q	С	Q	С	Q	С	Q	С	Q	С	Q	С	Q	С	Q	С	Q	С	Sub- total
Ва	Balanus amphitrite									0				0				0		1		1
Bi	Barbatia virescens		1						1	1				1								4
Bi	Brachidontes variabilis		1			2														2		5
Bi	Glauconome chinensis	0		0		1		1		2		2		2		0		2		1		11
Bi	Saccostrea cucullata	28		31		26		30		28		21		22		24		17		15		242
Bi	Xenostrobus atratus	3		1		1		3	1	1		1		1	1	3		2		2		20
С	Gaetice depressus	0		2	1	0										0				0		3
С	Hemigrapsus penicillatus	2	1			0						1		1		1			1	2		9
С	Metopograpsus latifrons	1						1			1		1	2								6
С	Metopograpsus quadridentatus			1		0		2		3		0		3			2	1		0		12
Cn	Diadumene lineata	1		3		0						0			1	3				1		9
G	Batillaria multiformis	13		14	0	5		15		13	1	9		10		7		7		5	1	100
G	Batillaria zonalis					0		2		2		1		2				0		0		7
G	Chlorostoma argyrostomum	1		0				3		1			1			1		1				8
G	Clithon retropictus	0		1		0		2		3		0			1	0	1	1		0		9
G	Littoraria articulata					1			1	2		1		2				2		1		10
G	Lottia dorsuosa	0			1			1		2				0		0		1				5



																	Total	690
Sp	Siphonosoma sp.	1		1		1			1	1			1	1	1		1	9
Po	Lepidozona spp.			0		1						1			3	2	1	8
Ne	Nemertea sp.	1	2	1	1	0				0	1	0		0	1		0	7
G	Pirenella incisa			3						2		0		0	3			8
G	Pirenella asiatica	1					1			0	3	1		2	1		2	11
G	Patelloida pygmaea					3		1							0		0	4
G	Nodilittorina radiata	1		2		1								2	2		1	9
G	Nipponacmea concinna			1										3	2			6
G	Nerita squamulata	1				0			1	1		1		1	3	1	0	9
G	Monodonta labio	23		11		15		12		14		17		13	11	13	14	143
G	Lunella granulata			0		1		1				1					1	4
G	Lunella coronata			3		2		1				2				1	2	11

Key for faunal groups (Gp):

Ba: Barnacle, Bi: Bivalve, C: Crab, Cn: Cnidarin, Eh: Echiuran, F: Fish, G: Gastropod, Hc: Hermit crab, Ne: Nemertean, Ol: Oligochaete,



Annex V (Cont'd). List of recorded fauna of intertidal soft shore community survey in every sampling zone

Mar 2025	Sampling Zone TC2	Mic	l tida	al leve	el (1.	.5 m a	abov	e C.I	D.)													
		1		2		3		4		5		6		7		8		9		10		
Gp	Taxon	Q	С	Q	С	Q	С	Q	С	Q	С	Q	С	Q	С	Q	С	Q	С	Q	С	Sub- total
Ва	Balanus amphitrite	1		3				0		0				2						0		6
Bi	Barbatia virescens			2		1		2		2		1		2		2		1				13
Bi	Brachidontes variabilis	3	1	1		2		1				2		3		2		3				18
Bi	Glauconome chinensis			3		1		0	1		1	1		0		1		2		2		12
Bi	Saccostrea cucullata	20		21	1	20		25		16		14		14		16		21		22		190
Bi	Xenostrobus atratus	0	1			2		2				1		2		2		2		0		12
С	Gaetice depressus	2		1		1				2		1		1	1	1	1	0		2		13
С	Metopograpsus latifrons			1		2		3	2	0				0								8
С	Pagurus dubius			0		0				0			1					0				1
Cn	Diadumene lineata	1		0		0		1		1				1				0		1		5
G	Batillaria multiformis	1		2		5		2		8		1		3		1		6		1		30
G	Batillaria zonalis	11		6		7		7		8		10		5		8		10		11	1	84
G	Clithon faba	2		1		2		2		0		0		1		5		2		2		17
G	Clithon retropictus	1		1		0		0		2		1				2		3		1		11
G	Littoraria articulata	3								1		0		1		0		1		3		9
G	Lottia dorsuosa	0		3		3				1		1				1		0		0		9



•	-															
Sp	Sipunculus nudus	0	0		0	2						1		0	0	3
Po	Lepidozona spp.	1				0		0		0		1	0	0	1	3
Ne	Nemertea spp.		1		2	2		0		0			0	1		6
G	Pirenella incisa	2				1	1	3	1	1		1	0		2	12
G	Patelloida pygmaea		1		1	0				1		0	2	1		6
G	Nodilittorina radiata		2	1	3			1		1		3	1		5	17
G	Nipponacmea concinna	0	0		0	2		2		2	1	0	2	0	0	9
G	Monodonta labio	12	16		8	8	1	7		7		9	14	15	10 1	99
G	Lunella granulata	0	1					1		1			1	0	0	4
G	Lunella coronata	1			1	1						2		2	1	8

Key for faunal groups (Gp):

Ba: Barnacle, Bi: Bivalve, C: Crab, Cn: Cnidarin, Eh: Echiuran, F: Fish, G: Gastropod, Hc: Hermit crab, Ne: Nemertean, OI: Oligochaete,

P: Polychaete, PI: Platyhelminthes, Po: Polyplacophores, S: Shrimp, Sc: Scaphopods, Sp: Sipunculan

File: 876-R51-250325-TC mudflat-EM-A-Eco M R



Annex V (Cont'd). List of recorded fauna of intertidal soft shore community survey in every sampling zone

Mar 2025	Sampling Zone TC2	Low	/ tida	al lev	/el (().5 r	n ab	ove	C.D.)												
		1		2		3		4		5		6		7		8		9		10		
Gp	Taxon	Q	С	Q	С	Q	С	Q	С	Q	С	Q	С	Q	С	Q	С	Q	С	Q	С	Sub- total
Ва	Balanus amphitrite	0		2		1		0		2		2		0				0		3		10
Bi	Anomalocardia squamosa	1						2	1					2	1			1				8
Bi	Barbatia virescens	16		8		9		11	2	12		10		12	1	9		10		9		109
Bi	Brachidontes variabilis	0		2								0		2					1			5
Bi	Glauconome chinensis	3		3		0	1					3		1		1				1		13
Bi	lsognomon isognomum			1		2		3		1						3		0		3		13
Bi	Saccostrea cucullata	1						0				1		2		0				0		4
Bi	Xenostrobus atratus	3	1	0		2	1	1		0		1	1			2		1		2		15
С	Gaetice depressus			2				2		2				1					1			8
С	Hemigrapsus penicillatus				1	1		2						0			2	2	1	1		10
С	Metopograpsus latifrons			3		0				2								1				6
С	Pagurus dubius	3		0		2			1	0		3	1	1		1	1	2		2		17
Cn	Diadumene lineata	0		2				1		2		0		0	1							6
G	Batillaria multiformis	10		6		8		7		8		10		10		5		6		8		78
G	Batillaria zonalis	6		4		3		1		3		1				5				5		28
G	Clithon retropictus			0		2		0		2		0		0		2		2		2		10



											То	tal	477
Sp	Sipunculus nudus	1	0	1	0	1		1	1	1	0		6
Sp	Siphonosoma sp.			0	2	0	0	1	1			1	5
Po	Lepidozona spp.	2	0				2	0	1	1	0		6
G	Pirenella incisa	1	1	2	1	2	2	1		0	1		11
G	Patelloida pygmaea		1	3		3		0	1				8
G	Nodilittorina radiata	1	3		3		3		2	2			14
G	Nipponacmea concinna	0		0	0	0	1	0	0	0	2		3
G	Monodonta labio		2				0	3	1			1	7
G	Lunella granulata	2	1	6	5	16		2	1	1 8	5		38
G	Lunella coronata		3	0	1	0	0	3	1		2		10
G	Lottia dorsuosa		1	3	2	3	2	0	1		1	1	14
G	Littoraria articulata	1	1	3	0	3	0	1 1	2	1	2		15

Key for faunal groups (Gp):

Ba: Barnacle, Bi: Bivalve, C: Crab, Cn: Cnidarin, Eh: Echiuran, F: Fish, G: Gastropod, Hc: Hermit crab, Ne: Nemertean, OI: Oligochaete,



Annex V (Cont'd). List of recorded fauna of intertidal soft shore community survey in every

sampling zone

Mar 2025	Sampling Zone TC3	Hig	h tid	lal lev	vel (2	2.0 m	abo	ove C	C.D.)													
		1		2		3		4		5		6		7		8		9		10		
Gp	Taxon	Q	С	Q	С	Q	С	Q	С	Q	С	Q	С	Q	С	Q	С	Q	С	Q	С	Sub- total
Bi	Barbatia virescens			2		0				3		3				3		0		3		12
Bi	Brachidontes variabilis	0						0								2				2		3
Ві	Glauconome chinensis	0		1		1		0		1		1				1		1		3		11
Bi	Saccostrea cucullata	33		30	2	25		26		25		27		31		31		20		29	2	277
Bi	Xenostrobus atratus	0		2		2		3		0		3		3		1		0		1		14
С	Gaetice depressus	0	1	2	2	1		2		0		2		1		1		0		2	1	10
С	Metopograpsus latifrons			5	1					3						2		1				12
С	Pagurus dubius	0		2				0				0				1		3				4
G	Batillaria multiformis	1		2		0	1	2		2		2		0			1	0	1	2		13
G	Batillaria zonalis	0	1	0	2					3						0					2	6
G	Clithon oualaniensis	1						1				1								3		6
G	Clithon retropictus	1		1						3		2						0				10
G	Littoraria articulata	1		1		3	2	1	1	1		3		3			1	2	1	2		20
G	Lunella coronata	1		5		1				2				1		3		3		2		18



														Tot	al	718
PI	Platyhelminthes	3	0	1		3	0	0	1	3	3			0	1	13
Р	Sabellidae imbricatus	1	0		2	1	0	0		0	1		1	0		13
Р	Perinereis sp.		0				3	0		3				2		13
Р	Nereididae spp.				2					1		2	2	2		13
G	Thais clavigera				1		0						1			3
G	Pirenella incisa	4	3		0	4	3	1		3	4		0	4		17
G	Patelloida pygmaea			1			1			1				3		7
G	Nodilittorina radiata	1	1			1	1	1		1	2			2		14
G	Nipponacmea concinna						2				2		2			8
G	Nerita squamulata						2	2			1		4	3		17
G	Nerita polita		2		4	2		3		3	2			3		15
G	Nerita chamaeleon		0			0	3	0			0					4
G	Monodonta labio	26	11	1	12	9	14	11		15	17		14	16		155
G	Lunella granulata	1	1		2	1		1		2						10

Key for faunal groups (Gp):

Ba: Barnacle, Bi: Bivalve, C: Crab, Cn: Cnidarin, Eh: Echiuran, F: Fish, G: Gastropod, Hc: Hermit crab, Ne: Nemertean, OI: Oligochaete,



Annex V (Cont'd). List of recorded fauna of intertidal soft shore community survey in every sampling zone

Mar 2025 Sampling Zone TC3 Mid tidal level (1.5 m above C.D.) Sub-Gp Q Q С Q С Q Q С Q C Taxon Q С Q С С С С Q С Q total Balanus amphitrite Ba Barbatia virescens Bi Bi Brachidontes variabilis Bi Glauconome chinensis Saccostrea cucullata Bi Bi Xenostrobus atratus С Gaetice depressus С Metopograpsus latifrons G Batillaria multiformis Batillaria zonalis G G Clithon faba G Clithon oualaniense Clithon retropictus G G Littoraria articulata G Lottia dorsuosa



											Total	664
Sp	Sipunculus nudus	2		3	1		2	2		3	2	15
Sp	Siphonosoma sp.		1		1				1 1		2	6
Po	Lepidozona spp.		3	1	0	0	1	2	1 3	1		12
Р	Sabellidae imbricatus				0	0	1	0				1
Ne	Nemertea spp.		1	1		0		0	1	3		6
G	Pirenella incisa	0	1	0	0	2	1 1		1	0	2	8
G	Pirenella asiatica	1		0 2	2 1	1	0			0		5
G	Patelloida pygmaea		3		1	0		0	3		3	10
G	Nodilittorina radiata	1	1	3	1	1	1	2	2	1	2	15
G	Nipponacmea concinna	2	1		2	0		1	0		0	6
G	Nerita squamulata		1	2				1	1	3	2	10
G	Nerita polita			1	1	2				1 1	0	6
G	Nerita lineata	0	1		0		2	2	1 1		2	9
G	Nerita chamaeleon		1	1	0	2		1	1	2	1	9
G	Monodonta labio	20	5	15	7	11	14 ⁻	15	12	14	13	127
G	Lunella granulata	1	4	1	5	1			4	1	3	20
G	Lunella coronata	1	0	1	0	2	0	1	0	1		6

Key for faunal groups (Gp):

Ba: Barnacle, Bi: Bivalve, C: Crab, Cn: Cnidarin, Eh: Echiuran, F: Fish, G: Gastropod, Hc: Hermit crab, Ne: Nemertean, OI: Oligochaete,



Annex V (Cont'd). List of recorded fauna of intertidal soft shore community survey in every sampling zone

Mar 2025	Sampling Zone TC3	Low tio	dal lev	vel (().5 m	abc	ove C	.D.)													
		1	2		3		4		5		6		7		8		9		10		
Gp	Taxon	Q C	Q	С	Q	С	Q	С	Q	С	Q	С	Q	С	Q	С	Q	С	Q	С	Sub- total
Ва	Balanus amphitrite	0	1				0				1		0		2				3		7
Bi	Barbatia virescens	12	11		15		11		10		13		15		17		19		22		145
Bi	Anomalocardia squamosa	0			1		1		0				3		0		1		0		6
Bi	Ruditapes philippinarum	2	0		2		2		2		0										8
Bi	Brachidontes variabilis		1		3		3				0		0		0				0		7
Bi	Glauconome chinensis	0	1	1	0		0		0		3		2				0				7
Bi	Saccostrea cucullata		1		1		1				2				0		0		0		5
Bi	Xenostrobus atratus	0			1		1		0		2		2		0		1		0		7
С	Gaetice depressus	1	0		1	1	1		1		0		0		2		1		1		9
С	Metopograpsus latifrons	0	0		1		1		2	1	0		1		1	1	1		0		9
С	Pagurus dubius	8	6		6		5		12		6		12		11		10		6		82
G	Batillaria multiformis	7	5		2		2		7		5		2		3		4		4		41
G	Batillaria zonalis	0	2		0		0		0		2				0		1		0	1	6
G	Clithon oualaniensis		1		3		3						2		1				3		13
G	Littoraria articulata	1	1		2	1	2		1		1		2				2		0		13
G	Lottia dorsuosa	0	2	1	0		0		0		1		0		0		3		1		8



																			Total	588
Sp	Sipunculus nudus	1		3		2		1	1	2		3	1	1	2		3		2	22
Sp	Siphonosoma sp.	1				0	1	1		0	1	3	1		0	1	3		3	15
Р	Sabellidae imbricatus	0		0		1		0		1		0	2		1		0			5
Ρ	Nereididae spp.			2		0				2	1	2	0		0	1	2		1	11
G	Pirenella incisa	2				0	1	2		0					0		1			6
G	Patelloida pygmaea	1		1		2		1		2		2			2				2	13
G	Nipponacmea concinna	1		3				1				3	0				1			9
G	Monodonta labio	1		2		0	1	1		0	2	0			0		0		3	10
G	Lunella granulata	1	1	1		1		4		8		5	2	1	4		4	1	6	39
G	Lunella coronata	6		11	1	10		10		9		12	6		6		9		5	85

Key for faunal groups (Gp):

Ba: Barnacle, Bi: Bivalve, C: Crab, Cn: Cnidarin, Eh: Echiuran, F: Fish, G: Gastropod, Hc: Hermit crab, Ne: Nemertean, OI: Oligochaete,



Annex V (Cont'd). List of recorded fauna of intertidal soft shore community survey in every

sampling zone

Mar 2025	Sampling Zone ST	-	h tida ve C.		el (2.	0 m																
		1		2		3		4		5		6		7		8		9		10		
Gp	Taxon	Q	С	Q	С	Q	С	Q	С	Q	С	Q	С	Q	С	Q	С	Q	С	Q	С	Sub- total
Ва	Balanus amphitrite	1		0		1		0		1		0		1		1		0				5
Bi	Barbatia virescens			2			1	1		1		1				1				0		7
Bi	Brachidontes variabilis			0						1										0		1
Bi	Glauconome chinensis	2		1		3		1				1		3		2		2		1		16
Bi	Saccostrea cucullata	27		33		25		28		32		25		25		26		0		18		239
Bi	Xenostrobus atratus	2		0		0		0		0		2		0		0		27		0		31
С	Gaetice depressus	0		0		0		0		3				0		3		2		2		10
С	Metopograpsus latifrons			0			1		1	2				0			1			2		7
С	Pagurus dubius			2		3		3		1				1				0		2		12
Cn	Diadumene lineata	2		1		0		0				2	1	1		2		1		1		11
G	Batillaria multiformis	11		14		8		9		9		3		8		11		9		14		96
G	Batillaria zonalis	2				0		0		3		3				0						8
G	Cellana toreuma			2		3		1		2				2		2				2		14
G	Clithon faba	0				0		0		0		1		1		2		0		2		6



													Т	otal	758
Sp	Siphonosoma sp.	0	3		0		1	2	1	3	1	1	3		15
Sp	Sipunculus nudus		3				0	2	0	3	3	3	3		17
Po	Lepidozona spp.		0				0		0	0	2	2	0		4
Р	Sabellidae imbricatus	2	2		2		1	0	1		0	0			8
G	Pirenella incisa	0	0		2		2	1	0		2	2	3		12
G	Patelloida pygmaea				2		2	1			3	3			11
G	Nodilittorina radiata	1	1	1	1	1	1		0	2			2		10
G	Nipponacmea concinna	3	3		2		2	0	0	2	2	2	2		18
G	Nerita polita	1	1	1	2		2	2		3	0	0	2		14
G	Nerita chamaeleon	0	0		0		0		2	2	1	11	2		18
G	Monodonta labio	14	1	7	9		11	15	16	14	13		2	1	130
G	Lunella granulata		2		0		0	0	0			1			3
G	Lunella coronata	2			3		3	2	3				2		15
G	Lottia dorsuosa	1	1		2	1	2					1		1	9
G	Littoraria articulata		1		0		0			1	0		3		5
G	Clithon retropictus		0		0		0		3	0 1		1	1 0		6

Key for faunal groups (Gp):

Ba: Barnacle, Bi: Bivalve, C: Crab, Cn: Cnidarin, Eh: Echiuran, F: Fish, G: Gastropod, Hc: Hermit crab, Ne: Nemertean, OI: Oligochaete,



Annex V (Cont'd). List of recorded fauna of intertidal soft shore community survey in every

sampling zone

Mar 2025	Sampling Zone ST	Mic	d tida	l lev	el (1	.5 m	abo	ve C	D.)													
		1		2		3		4		5		6		7		8		9		10		
Gp	Taxon	Q	С	Q	С	Q	С	Q	С	Q	С	Q	С	Q	С	Q	С	Q	С	Q	С	Sub- total
Bi	Barbatia virescens	2				1		1		1		1		2				1		2		11
Bi	Glauconome chinensis	0				0	1	0		1		0						0		2		4
Bi	Brachidontes variabilis	0		3		2				3		2				3		2		0		15
Bi	Saccostrea cucullata	1 8	1	2 5		2 3		2 1		2 1		18		17		24		21		22		211
Bi	Xenostrobus atratus	0	1	3	1	0		2		1		0		1		3		0		0		12
С	Gaetice depressus	2		1		2		4		2		2				1		1		2		17
С	Metopograpsus latifrons	2				1						2						2				7
С	Pagurus dubius	3				3		2				3			1		1			1		14
G	Batillaria multiformis		1	2						2		3		7		1				1		17
G	Batillaria zonalis			0		1						1				0		2		2		6
G	Chlorostoma argyrostomum	0		2	1	0		1		1	1	3		3	1	2		0		0	2	17
G	Clithon faba	0		1		2		2		0		1				2		0		0		8
G	Clithon oualaniense				1			1	1	2		2										7
G	Clithon retropictus	1		0		1		1		1		0		1		0		2		0		7
G	Littoraria articulata	3				3		2		2		0		2				0		0		12



G Ne P Po Sp	Nemertea spp. Sabellidae imbricatus Lepidozona spp. Siphonosoma sp. Sipunculus nudus	3 2 3 1 0	1	1 1 2 0		2 2 0	2	1 2 0 2 2 1	2	1 1 1 2 0	1 3 0 2 1		1 1 1 3 3	4 2 2 2 0	2	2 0	2 2 1 0	14 19 8 9 15 5
G Ne P <i>P</i> o	Nemertea spp. Sabellidae imbricatus Lepidozona spp.	2	1	1 1 2			2	0 2	2	1 1 1 2	0 0		1 1 1 3	2 2	2	_		19 8 9
G Ne P	Nemertea spp. Sabellidae imbricatus	2	1	1 1			2	0	2	1 1 1	0		1 1 1	2	2	_		19 8
G Ne	Nemertea spp.	2	1	1 1		2	2	_	2	1 1 1			1	-	2	2		19
G		-	1	1		2	2	1 2	2	1 1	1 3		1	4	2	2		
	Pirenella incisa	3	1			2		1		1	1		1		2		2	14
G	Pirenella incisa	3																1 /
	Patelloida pygmaea												2	3				5
G	Nodilittorina radiata	3			1	1		1		1				2			3	12
G	Nipponacmea concinna		1	1		2							1	1		2		8
G	Nerita squamulata	1											1				1	3
G	Nerita lineata	2				2		1			2	1	0			2	1	11
G	Nerita chamaeleon	0		0	1	0	2	0		1	0		0	0	2	0	2	8
G	Monodonta labio	1 5		8		1 4		1 1		1 2	7		10	6		11	18	112
G	Lunella granulata	3				3					1		3			1	2	13
G	Lunella coronata							3		2			1				0	6
G	Lottia dorsuosa	1		1		1					1			1		1	1	7

Key for faunal groups (Gp):

Ba: Barnacle, Bi: Bivalve, C: Crab, Cn: Cnidarin, Eh: Echiuran, F: Fish, G: Gastropod, Hc: Hermit crab, Ne: Nemertean, OI: Oligochaete,



Annex V (Cont'd). List of recorded fauna of intertidal soft shore community survey in every sampling

zone

Mar 2025	Sampling Zone ST	Low t	dal le	vel (0).5 m	abo	ve C	.D.)													
		1	2		3		4		5		6		7		8		9		10		
Gp	Taxon	Q	C Q	С	Q	С	Q	С	Q	С	Q	С	Q	С	Q	С	Q	С	Q	С	Sub- total
Ва	Balanus amphitrite	1	1		1						1		2				1		1		8
Bi	Anomalocardia squamosa	3	1		0		2		0		2						1		3		12
Bi	Barbatia virescens	7	1						7		7		7				4		7		40
Bi	Brachidontes variabilis				1		1		2						1		2				7
Bi	Glauconome chinensis	0	1		3				1		0		1				1		0		7
Bi	Saccostrea cucullata	2	3		1		1		0	1	4		2				4		2		20
Bi	Xenostrobus atratus		0		0		0		2				1				0				3
С	Gaetice depressus	1							1		0				0		1		1		4
С	Hemigrapsus penicillatus	0	0			1					2		2		2			1	0		8
С	Metopograpsus latifrons		1		1		2		2				0								6
С	Metopograpsus quadridentatus	0	3				1				0				0				0		4
Cn	Diadumene lineata	0	2		2		2		1		1				0				0		8
G	Batillaria multiformis		2				3				1				1		2				9
G	Batillaria zonalis	14	11		16		16		14		13		11		14		14		14		137
G	Chlorostoma argyrostomum				1		1		0		2		1		2	1	1				9



												Total	512
Sp	Sipunculus nudus	0	0	0	0	1	0	3	0	1		0	5
Sp	Siphonosoma sp.				2	3		1	2	0			8
Ро	Lepidozona spp.				1	0		3					4
Р	Sabellidae imbricatus						3	0		1			4
Ne	Nemertea spp.	2			0	2	2		0			2	8
G	Pirenella incisa	1	0	0		0	1			1		1	4
G	Patelloida pygmaea	1					1			1		1 1	5
G	Nodilittorina radiata		1	1	1			4					7
G	Nipponacmea concinna	2			1		2					2	7
G	Nerita squamulata		3	3	0	0		2	0				8
G	Nerita lineata	3	3	3	0	3	3	1	0			3	19
G	Monodonta labio	12	8	11	1 8	7	9	14	5	7		12	94
G	Lunella granulata	2	2	1	2	1	1	1	1	4	2	5	22
G	Lunella coronata	0	2	1	1	2	2 1	2	2	0		0	13
G	Lottia dorsuosa					1	1	2					4
G	Clithon faba	3		3	3	3	2	0	1	0		3	18

Key for faunal groups (Gp):

Ba: Barnacle, Bi: Bivalve, C: Crab, Cn: Cnidarin, Eh: Echiuran, F: Fish, G: Gastropod, Hc: Hermit crab, Ne: Nemertean, OI: Oligochaete,

P: Polychaete, PI: Platyhelminthes, Po: Polyplacophores, S: Shrimp, Sc: Scaphopods, Sp: Sipunculan

End of the report



APPENDIX J

Waste Flow Table



	Actu	al Quantities	of Inert C&	D Materials G	enerated Mo	nthly	Actual	Quantities of C	&D Wastes	Generated M	Ionthly
Month	Total Quantity Generated	Hard Rock and Large Broken Concrete	Reused in the Contract <i>(Note 8)</i>	Reused in Other Projects (Note 8)	Disposed as Public Fill (Note 6)	Imported Fill (Note 6)	Metals	Paper / Cardboard Packaging	Plastics (Note 3)	Chemical Waste	Others, e.g. general refuse (Note 8)
	(in '000m ³)	(in '000m ³)	(in '000m ³)	(in '000m ³)	(in '000m ³)	(in '000m ³)	(in '000kg)	(in '000kg)	(in '000kg)	(in '000kg)	(in '000m ³)
Jan	7.890	0.000	0.000	7.890	0.000	0.000	0.000	0.000	0.000	0.000	0.020
Feb	9.063	0.000	0.000	9.063	0.000	0.000	0.000	0.000	0.000	0.000	0.007
Mar	11.782	0.000	0.000	11.782	0.000	0.000	0.000	0.000	0.000	0.000	0.013
Apr	0.000	0.000	0.000	0.000	0.000	0.000	0.000	0.000	0.000	0.000	0.000
May	0.000	0.000	0.000	0.000	0.000	0.000	0.000	0.000	0.000	0.000	0.000
Jun	0.000	0.000	0.000	0.000	0.000	0.000	0.000	0.000	0.000	0.000	0.000
Sub-total	28.735	0.000	0.000	28.735	0.000	0.000	0.000	0.000	0.000	0.000	0.039
Jul	0.000	0.000	0.000	0.000	0.000	0.000	0.000	0.000	0.000	0.000	0.000
Aug	0.000	0.000	0.000	0.000	0.000	0.000	0.000	0.000	0.000	0.000	0.000
Sep	0.000	0.000	0.000	0.000	0.000	0.000	0.000	0.000	0.000	0.000	0.000
Oct	0.000	0.000	0.000	0.000	0.000	0.000	0.000	0.000	0.000	0.000	0.000
Nov	0.000	0.000	0.000	0.000	0.000	0.000	0.000	0.000	0.000	0.000	0.000
Dec	0.000	0.000	0.000	0.000	0.000	0.000	0.000	0.000	0.000	0.000	0.000
Sub- total	0.000	0.000	0.000	0.000	0.000	0.000	0.000	0.000	0.000	0.000	0.000
Total	28.735	0.000	0.000	28.735	0.000	0.000	0.000	0.000	0.000	0.000	0.039

Monthly Summary Waste Flow Table for 2025

		Forecas	t of Total Qu	antities of C	&D Materials	to be Gener	ated from the	Contract*		
Total Quantity Generated	Hard Rock and Large Broken Concrete	Reused	Reused in Other Projects	Disposed as Public Fill	Imported Fill	Metals	Paper / Cardboard Packaging	Plastics (see Note 3)	Chemical Waste	Others, e.g. general refuse
(in '000m ³)	(in '000m ³)	(in '000m ³)	(in '000m ³)	(in '000m ³)	(in '000m ³)	(in '000kg)	(in '000kg)	(in '000kg)	(in '000kg)	(in '000m ³)
310.805	21.788	224.130	40.265	24.622	1362.000	10.000	4.600	0.500	3.400	2.350

Notes: (1) The performance target are given in ER Appendix 8J Clause 14

(2) The waste flow table shall also include C&D materials that are not specified in the Contract to be imported for use at the Site

(3) Plastics refer to plastic bottles/containers, plastic sheets/foam from packaging material

(4) The Contractor shall also submit the latest forecast of the amount of C&D materials expected to be generated from the Works, together with a break down of the nature where the total amount of C&D materials expected to be generated from the Works is equal to or exceeding 50,000m³.

(5) All recyclable materials, including metals, paper / cardboard packaging, plastics, etc. will be collected by registered collector for

(6) Conversion factors for reporting purpose:

excavated (bulk): rock = 2.0 tonnes/m³; soil = 1.8 tonnes/m³, sand=1.9tonnes/m³ Metal=7.85tonnes/m3

(7) Numbers are rounded off to the nearest three decimal places

(8) 30T dump truck carries C&D waste of 8.0m³; 24T dump truck carries C&D waste of 6.5m³



APPENDIX K

Cumulative Statistics on Complaints



HyD Contract No.HY/2011/03 Hong Kong - Zhuhai - Macao Bridge Hong Kong Link Road Section between Scenic Hill and Hong Kong Boundary Crossing Facilities

Complaint Register

Complaint No.	Received Date	Received Time	Source	Category	Complaint Details	Location	Improvement Measures Taken	Status	Remarks
COM-2012-008	22-Oct-2012	16:41		vironmental ater Pollution)	X先生投新來源機場對出港珠濃大概地變,有污水排到海中(懷疑是治污),污染環境,要求跟進及回覆。 (Photos attached). The "phenomenon" was observed over the past week. The photos attached were taken on 19.10.2012, 22.10.2012 and 23.10.2012	Portion X	The pelican barge as shown in the photos provided on 24 October 2012 did not belong to the Contractor.	Closed	-
COM-2012-009	05-Nov-2012	-		vironmental bise and light)	The citizen complained about noise and light pollution from the barges working on the Zhuhai Macau Bridge project. Barge machinery working to about 10pm at hight and sometimes can be heard intermittently through the night. The noise is more audible because the machinery is sited on/over the water.	Portion X	The Contractor has adjusted the emission angle of the lights on working vessels with a view to minimizing the glaring effect to the adjoining residential areas	Closed	-
COM-2012-009(2)	11-Nov-2012	-	391341859 (Noi	vironmental bise, water ality & air quality)	The complainant noted that the barges are still working on a Sunday, up until 10pm at night, very noisy, causing pollution of the water and at times expelling black smoke from their engines. A photograph taken at 10.40am on Sunday 11 November 2012 was attached.	Portion X	-	Closed	-
COM-2012-009(3)	14-Nov-2012	-		vironmental vise)	The complainant did not accept the reply. He further said that "All staff has to do is come out either at night or a Sunday to check, so easy. If this continues I will have no choice to call the police out."	Portion X	The Contractor has taken the following further miligation measures for the reclamation works: (a) Miligation Measures for Noise Nusance: Improvement of noise covers onto the generators / motors on barges; and Increase frequency of applying lubricant to all moving parts and gear wheels of the working barges. (b) Miligation Measures for Smoke Emission: Increase frequency of maintenance and checking of engines on barges that may emit smoke; and Increase frequency of maintenance and checking of engines on barges that may emit smoke; and Increase frequency of maintenance and checking of engines on barges that may emit smoke; and Increase frequency of maintenance and checking of engines on barges that may emit smoke; and Increase frequency of maintenance and checking of engines on barges that may emit smoke; and Increase frequency of maintenance and checking of engines on barges that may emit smoke; and Increase frequency of maintenance and checking of engines on barges that may emit smoke; and Increase frequency of maintenance and checking of engines on barges that may emit smoke; and Increase frequency of maintenance and checking of engines on barges that may emit smoke; and Increase frequency of maintenance and checking of engines on barges that may emit smoke; and Increase the supersistion device such as all filter, at engines where necessary.	Closed	-
COM-2012-010(1)	06-Nov-2012	-	dhambanquiry@hyd.g Env ov.hk>		The complainant stated that lately work has started opposite Le Blau Deux estate using barges. The work in process is generated high level of nois from powered tools used on those barges. Even if the noise was acceptable on weekdaps during daylme, it is definitely creating nuisance to local resident at night (past 7pm) and on Sunday. Basically as 5 November 12 evening, he could not leave his window open as the elevel of noise prevent his baby to sleep and he could not even hear the TV in his flat, the noise coming from the site is higher then the sound's form my TV. He would like to know what measure you are planning to put in place to address this issue. He did not think that the current level of noise are acceptable past 7pm and on Sunday.	Portion X	-	Closed	-
COM-2012-010(2)	15-Nov-2012	-	<hzmbenquiry@hyd.g env<br="">ov.hk></hzmbenquiry@hyd.g>		The noise can be very amoying, on days depending of the wind direction, you are making more noise than the plane table of (I measured in travel), to give you in idea of the disturbance you are creating again. I would also fike to bring an other topic baside the noise. Since the beginning of the filing operation, very strong smell of excluse type gas can be smell in the residential area and I think this is a huge health concern for the local population. On certain days when the wind is biowing towards the residential areas. I have the feeling that there is a diesel engine running in my living room! I would like to know how you are planning to address this?	Portion X	-	Closed	-

COM-2012-010(3)	15-Nov-2012	-	EPD	Environmental (Noise, water quality & air quality)	The complainant has copied his reply from HyD dated 15 Nov 2012 to EPD and Health Department and he further complained on the following issues: • Noise nuisance generated by diesel engine; • Smel of exhaust pipe gas in his residence; and • Suspected marine water pollution (see enclosed photo). The complainant also requested EPD to install noise and air quality monitoring at Le Bleu Deux estate.	WA6 Portion X	Noise from blowing horn from vessels and barges and Metallic Parts thrown on Ground - Reminded the Contractor to request the captains of the vessels and barges not blowing the horn except in case of emergency or prevention of ship collisions/services addery matters; - The supervision teams would enhance their tight control on the vessels and barges working at that location, and monitor the situation and take corresponding actions; and - To enhance the work force of RSS to supervise each step of construction activities and the use of hand tools until the completion of the site office erection. Noise from Engines and Cranes of the Barges during Marine Operation - Installation of noise covers not the enerators / motors on all working barges:	Closed -
COM-2012-010(4)	19-Nov-2012	22:25 hrs.	EPD	Environmental (Air quality and Noise)	The complainant filed again a complaint for the strong exhaust pipe fumes smell coming for the construction site in Tung Chung tonight as well as the extremely high level of noise as at at 10:30 pm (19/11/12).	WA6	Increase frequency of applying lubricant to all moving parts and gear wheels of the working barges to avoid generation of abnormal sound; and Review of working hours for the reclamation works and switching off all unnecessary machinery and plants at night time and Sundays.	
COM-2012-010(6)	24-Nov-2012 25-Nov-2012	13:42 hrs. 13:49 hrs 22:02 hrs. 22:06 hrs.	ЕРО (сс tо HyO) ЕРО (сс tо HyO)	Environmental (Air quality and Noise)	The noise is coming for the following sources: - power generator - engines from the barges used for marine operation - noise from the barges used for marine operation - noise from the barges used to transport staff in and out - boats blowing their horn late in the evening and at night Gas emissions: - marine operation The complianment file again a complaint against the strong exhaust pipe emission flowing towards le Bleu Deux estate this afternoon 24/11/10 at 1347. I can assure you that is it not "not that bad" whatever that means for you. And again strong noise of metalling parts being thrown on the ground. I thought you have already sorted out that problem according to your multiple reples to my complaints since July???" A pictures taken this morning (25/11/12) around 9:30am-10am showing the water pollution in different area outside the floating barriers. At 21:56 hrs., boat used by the Highway Department against blew their horn repetitively at close proximity from the residential estate.	WA6 Portion X	Noise from power generators - All generators situlated in front of Le Bieu Deux estate will be sutched off at 19:00 hrs, except two generators will be kept running cup to 22:00hrs and one generator will be kept running compily for maintaining minimum power requirement; and - Arrangement with CLP Power HK Ltd (CLP) for the permanent power supply to the site offices has been chased in a matter of urgency. The use of power generators will be terminated in phase starting from 6 December 2012. Exhaust Fune Emission - Closely monitor the frequency on engine cleansing and replacement of dust filter. Change of Sae Water in Yallow - The Contractor was reminded to move their vessels and barges at areas with adequate water depth as practically as possible.	
COM-2012-012(1)	13-Nov-2012	22:27 hrs.	НуD	Environmental (Noise)	Once again your site continues to work late. The attached photo was taken at 10.15pm on Tuesday 13 Nov. The machinery used on the barges is very noisy. Why do you continue to work III 10pm and why do you work on a Sunday. Surely this is classified as a construction site for which you are in breach of various ordinances. An early reply is appreciated.	Portion X	The following further mitigation measures during the course of the reclamation works will be taken: Installation of noise covers onto the generators / motors on all working barges; Increase frequency of applying lubricant to all moving parts and gear wheels of the working barges to avoid generation of abnormal sound; and Review of working hours for the reclamation works and switching off all unnecessary machinery and plants at nighttime and Sundays.	Closed -
COM-2013-015	17-Jan-2013	-	EPD	Environmental (Air)	The complainant raised that construction dust was arising from construction site of China State Contruction Engineering (Hong Kong) Ltd near Siu Ho Wan Sewage Treatment Works due to insufficient dust suppression and inadequate wheel washing.	WA3	The Contractor of HY/2011/03 would take the following actions with immediate effect. To ensure no loosed earth material exposed at the edges of eth stockpiled earth materials i.e. to prevent erosion by wind and water ; To cover the stockpiled earth material by adequate trapalitin; To anhance the frequency of watering (3 times per day) onto existing haul road and other area as appropriate; and To install a water spinkler system to enhance the existing dust suppression measures once the water point is ready for water supply by WSD.	Closed

COM-2013-016	18-Jan-2013	-	EPD	Environmental (Water)	The complainant advised that turbid water and concrete/cement has been arising from the Hong Kong-Zhuhai-Macao Bridge Hong Kong Projects to marine water. The complainant did not specify the soure of the turbid water and concrete/cement.	N/A	-	Closed	-
COM-2013-018	02-Mar-2013	-	HyD	Environmental (Noise)	The complainant advised that "It seems that the Contractor's cranes operating on the barges are again in need of bit of lubricant, as this evening i.e. 2 March 2013, the cranes are again polluting the neighborhood with inclorable noise." The complainant requested Mr. Ng from EPD to take note of this complaint and expected a detailed report.	Portion X	The Contractor has been reminded to continue the process of applying lubricant/ grease to all barges which are to be worked in the site area near Le Bleu Deux.	Closed	-
COM-2013-018 (2)	04-Mar-2013	-	EPD	Environmental (Noise)	The complainant complained that the cranes operating on the barges for the HZMB HK project generating squeak noise in the evening of 1 March 2013 causing an annoyance to him/her.	Portion X	The Contractor implemented the following measures :	Closed	-
COM-2013-018 (3)	13-Mar-2013	-	HyD	Environmental (Noise)	The complainant asked what noise mitigation the Contractor was taking. The complainant pointed out that the noise in question was so strong that it woke up his baby gif.	Portion X	-	Closed	-
COM-2013-018 (4)	22-Mar-2013	14:19 hrs	HyD	Environmental (Noise)	The complainant complained that "the lifting appliance was operated gently and softly to keep the noise emission as low as possible" but the noise still woke up his baby. "Lubricant was regularly applied to smoothen all moving parts and gear wheels of the working barges" that did not seem to be the case at all	Portion X	The Contractor will keep on closely monitoring the situation and carry out the necessary noise mitigation measures while barges are working in the site area nearby residential area.	Closed	-
	24-Mar-2013	10:28 hrs							
COM-2013-018 (5)	31-Mar-2013	10:25 hrs	HyD	Environmental (Noise)	The complainant complained that noise emitted from a crane at 10:19 hrs. The complainant further complained that noise was generated from a barge at 07:30 hrs.	Portion Y	-	Closed	-
	1-Apr-2013	10:32 hrs							
COM-2013-018 (6), (7) & (9)	15-Apr-2013	15:41 hrs	EPD	Environmental (Noise)	The complainant complained that machinery noise generated from the construction site near Tung Chung Development Pier operating for the Hong Kong-Zhuhai-Macao Bridge Hong Kong during the normal working hours on 6 April 2013 and 13 April 2013 and the late evening of 10 April 2013 causing nuisance to public.	Portion X	The Contractor has been reminded to comply with CNP conditions for construction works undertaken during restricted hours. To minimize the potential noise impact during restricted hours and non-restricted hours, the Contractor has implemented the following additional measures: - Briefing given to the operator of the barges for proper operation of marine vessels; - Operating barges by experienced operators only; - Keeping adequate routine maintenance for barges e.g. application of lubricants into moving parts in order to minimize squeak noise; - Install noise covers onto noise quipment where practicable. - Remind subcontractor only well-maintained plant should be operated on-site. - Minimized the quantiles of plant used after 7 ma s far as practicable; - Speed up of construction works in order to shorten the duration (days) of potential noise impact/nuisance to the surrounding environment; and - Regular review of working hours for night time works and switch off all unnecessary machinery and plants at night time.	Closed	-

COM-2013-018 (11)	28-Apr-2013	15:44	EPD	Environmental	The complainant complained that machinery noise generated from the reclamation site near Tung Chung Development Pier	Portion X	The Contractor has been reminded to comply with CNP conditions for construction works undertaken during restricted hours.	Closed	
com-2013/018 (11)	2079-2010			(Noise)	at around 22:00 of 28 April 2013 causing nuisance to public.		To minimize the potential noise impact during restricted hours, the Contractor has implemented the following additional measures: = briefing given to the operator of the barges for proper operation of marine vessels; = Operating barge by experienced operators only; = Aperating barge by experienced operators only; = Aperating barge by experienced operators only; = Install noise corers onto noisy equipment where practicable. = Neamind subcontractor only well-maintained plant should be operated on-site. = Speed up of construction works in order to shorten the duration (days) of potential noise impact/nuisance to the surrounding environment; and = Regular review of working hours for night time works and switch off all unnecessary machinery and plants at night time.	unaat	
COM-2013-022	08-Apr-2013	-	EPD	Environmental (Water)	The complaint alleged that oil was dumped from various vessels operating for HZMB HK projects near Tung Chung Development Pier over the past few months. Photos were provided by the complainant.	Portion X	The Contractor has checked the photos provided by the complianant and confirmed that the vessels and boats shown in the photos do not belong to Contract No. HY201103.As this compliant is not related to this Contract, no. HY201103.As this compliant is not related to this Contract, no. HY201103.As this compliant is not related to this Contract, no. HY201103.As this compliant is not related to this Contract, no. HY201103.As this compliant is not related to this Contract, no. HY201103.As this compliant is not related to this Contract, no follow up actions is required. The Contractor has reminded their subcontractors to implement the measures recommended in the Spill Response Plan (SRP) in case of accidental release of oils from vessel.	Closed	-
COM-2013-022(2)	23-May-2013	09:15 hrs	EPD	Environmental (Water)	This complaint was a follow-up of a previous complaint received by EPD on 8 April 2013 regarding oil slicks caused by vessels. It was alleged that oil was still being dumped from various vessels operating for HZMB HK projects near Tung Chung Development Fier over the past few months. On the other hand, the complainant would also like to know whether the owners of the vessels could present engine oil disposal records for the vessels which supported the HZMB project.	Portion X	The Contractor has reminded their subcontractors to implement the measures recommended in the Spill Response Plan in case of accidental release of oils from vessel and handle the chemical waste (waste oil) in accordance with the requirements provided in the EM&A Manual.	Closed	-
COM-2013-023	02-May-2013	-	HyD	Environmental (Noise)	The complainant alleged that there were metal parts dropped on the ground creating noise at 12:58 on 1 May 2013	WA6	If there are metal handling works, the Contractor will not carry out the metal handling works in early morning in order to minimize potential noise disturbance as far as practicable in future.	Closed	-
COM-2013-024	23-May-2013	09:50 hrs	EPD	Environmental (Noise)	A complaint was received on 23 May 2013 regarding noise generated from dropping metal parts on numerous occasion on the pier opposite Le Blau Deux at around 08:45 to 10:00 hrs of 18 May 2013 and leading/unloading activities creating noise disturbance by the contractor of HY/2011/03.	WA6	If there are metal handling works, the Contractor will not carry out the metal handling works in early morning in order to minimize potential noise disturbance as far as practicable in future.	Closed	-
COM-2013-027	29-Jun-2013	10:02 hrs	RSS	Environmental (Noise)	A complaint was received on 29 June 2013 regarding noise generated from the works area near the site office (WA6) around 10:00 hrs on 29 June 2013	WA6	The Contractor was recommended to minimize the potential noise impacts generated from the construction sites as far as practicable in future.	Closed	-
COM-2013-033	13-Sep-2013	Around 22:00 hrs	RSS	Environmental (Noise)	A complaint was received regarding the noise nuisance from barge at about 22:20 hrs on 13 September 2013 and 02:30 hrs on 14 September 2013.	Portion X	The Contractor has been reminded to comply with CNP conditions for construction works undertaken during restricted hours. To minimize the potential noise impact during restricted hours, the Contractor has implemented the following additional measures: - Minimized the quantities of plant used after 7pm as far as practicable; and - Regular review of working hours for night time works and switch off all unnecessary machinery and plants at night time.	Closed	-
COM-2013-034	17-Sep-2013	-	HyD	Environmental (Noise)	A complaint was received on 17 September 2013 regarding the noise nuisance from tree transplanting activities in the morning of 14 September 2013.	Portion Y	The Contractor has been reminded to comply with CNP conditions for construction works undertaken during restricted hours. To minimize the potential noise impact during restricted hours, the Contractor has implemented the following additional measures: Minimized the quantities of plant used after 7pm as far as practicable; and Pender and/en under hours (in plant used after 7pm as gate and with off after and under participation and plants at sight time.	Closed	-
COM-2013-037	8-Oct-2013 9- Oct-2013 16- Oct-2013	-	Supervising Officer's Representative	Environmental (Noise)	The complainant complained the noise from barge operation from 21:30 to 22:30 hrs on 4 October 2013. The complainant complained that several loud bargs were heard starting from 21:00 hrs on 7 October 2013. The complainant complained that it was very noisy at the noon of 14 October 2013.	Portion X	The Contractor has been reminded to comply with CNP conditions for construction works undertaken during restricted hours. To minimize the potential noise impact during restricted hours, the Contractor has implemented the following additional measures: minimize the quantities of plant used during restricted hours as far as practicable; and -regular review of working duration for restricted hours works and switch off all unnecessary machinery and plants during restricted hours.	Closed	-
	1		1	1					1

COM-2013-041	31-Oct-2013	21:52 hrs	EPD	Environmental (Noise)	A complaint was received on 31 October 2013 regarding the noise generated from a barge being moved by a tug boat in the morning of 31 October 2013 (around 05:55).	N/A	The Contractor has been reminded to comply with CNP conditions for construction works undertaken during restricted hours. To minimize the potential noise impact during restricted hours, the Contractor has implemented the following additional measures: - minimize the quantities of plant used during restricted hours as practicable; and - regular review of working duration for restricted hours works and switch off all unnecessary machinery and plants during the night- time and early morning period (7pm to 7am).	Closed	-
COM-2013-043	11-Nov-2013		EPD	Environmental (Noise)	A complaint was received on 11 November 2013 regarding a barge moving through the southern channel of HyD's construction site after 23:00 hrs on 8 November 2013.	Portion X	The Contractor has been reminded to comply with CNP conditions for construction works undertaken during restricted hours. To mimize the potential noise impact during restricted hours, the Contractor has implemented the following additional measures: - mimize the quantities of plant used during restricted hours as far as practicable; and - regular review of working duration for restricted hours works and switch off all unnecessary machinery and plants during restricted hours.	Closed	-
COM-2013-045	27-Dec-2013	-	HyD	Environmental (Noise)	A complaint was received on 27 December 2013 regarding barges operating at the south channel of Portion X in the afternoon of 26 December 2013.	Portion X	The Contractor has been reminded to comply with CNP conditions for construction works undertaken during restricted hours. To minimize the potential noise impact during restricted hours, the Contractor has implemented the following additional measures: - minimize the quantities of plant used during restricted hours as practicable; and - regular review of working duration for restricted hours works and switch off all unnecessary machinery and plants during restricted hours.	Closed	-
COM-2014-046	16-Jan-2014	17:22 hrs	HyD	Environmental (Air Quality)	A complaint was received on 16 January 2014 regarding heavy exhausts generated at around 8 a.m. and 10 a.m. over past few months and or even midnight.	N/A	The Contractor has implemented the following measure to minimize exhaust fumes generated from machinery: - Maintenance for the all machinery regularly.	Closed	-
COM-2014-048	18-Jan-2014	-	EPD	Environmental (Other: Blackish mud)	A complaint was received on 18 January 2014 regarding blackish mud along the edge of the construction site of Hong Kong- Zhuhai-Macao Bridge Hong Kong Project near the airport in the morning of 18 January 2014.	Portion X	Based on the investigation results, it is considered that the blackish mud raised in the complaint was not related to HKLR03 Contract. In this case, no follow up action is required.	Closed	-
COM-2014-050	24-Mar-2014		EPD	Environmental (Other: Dredged Marine Sediment)	A complaint was received by EPD on 24 March 2014. The complainant advised that there was dredged material found being mixed with soil in the construction site of Hong Kong-Zhuhai-Macao Bridge Hong Kong Link Road Project in the vicinity of CAD headquarters and transported out of the site. The complainant suspected that there was improper disposal of dredged marine sediment.		Based on the investigation results, it is considered that the complaint is invalid. In this case, no follow up action is required.	Closed	-
COM-2014-051	29-Apr-2014	-	SOR	Environmental	A complaint was received on 29 April 2014 regarding loud bang coming from the site at 21:37 hrs on 28 April 2014.	Portion X	Based on the Contractor's site dairy and our investigation, no non-compliance was identified.	Closed	-
COM-2014-053	02-May-2014		EPD	(Noise) Environmental (Noise)	A complaint was received by EPD on 1 May 2014. The complainant advised that there was noise nuisance arising during the evening of 1 May 2014.	Portion X	The Contractor has been reminded to comply with CNP conditions for construction works undertaken during restricted hours. To minimize the potential noise impact during restricted hours, the Contractor has implemented the following additional measures: - minimize the quantities of plant used during restricted hours as practicable; and - regular review of working duration for restricted hours works and switch off all unnecessary machinery and plant during restricted hours.	Closed	-
COM-2014-063	03-Dec-14		Arup	Environmental (Noise)	According to Anup's email to CSCE and DCVJV on 3 December 2014, "A resident living in Le Bleu Duex addressed a complaint to CE of HyD at about 20.04 hrs last night. He complained about the noise nuisance coming from site diffice since 19.30 hrs last night, epetitively metal parts had been dropped on the ground by people who seem to be loading or unloading a boat at the pier. Noise was still going on right now at 20.04."	WA6	Based on the investigation results, it is found that the noise complaint is not related to Contract No. HY/2011/03. In this case, no follow up action is required.	Closed	-

COM-2014-065	24-Dec-14	Nil	EPD	Environmental (Water Qulity)	A complaint was received on 24 December 2014 regarding the increase of marine refuse (water bottles and debris) along the shore from Yat Tung to Tai O, where the complainant considered might be in relation to the HZMB project(s).	Portion X	Based on the investigation results, it is considered that the complaint is unlikely related to HKLR03 Contract. Nevertheless, the Contractor is reminded to implement all recommended mitigation measures for waste management and avoid dumping rubbish into the sea.	Closed	-
COM-2015-066	08-Apr-15	Nil	EPD (An email forwarded by Arup)	Environmental (Dust)	According to Arup's email to CSCE on 8 April 2015, the ET was informed that a complaint had been received by EPD at about 18:29 hrs on 2 Apr 2015 regarding construction dust from construction site (\$15) at Kwo Lo Wan Road, Tung Chung.*	S15	Based on the Contractor's information and our investigation, no non-compliance was identified. The Contractor is reminded to continuously implement the dust suppression measures to minimize potential dust impact.	Closed	-
COM-2015-068	10-Apr-15	Nil	EPD (An email forwarded by Arup)	Environmental (Noise)	According to Arup's email to CSCE on 10 April 2015, it is noted that EPD received a noise complaint from a resident of Caribbean Coast. According to the complainant, he was disturbed by noise from construction activities of the HZMB Project during weekends and holidays. The complainant was referring to those activities carried out between Scenic Hill and HKBCF because the complainant mentioned the contractor was China State.	N/A	Based on the information provided and our investigation, the Contractor had complied with the conditions laid down in Construction Noise Permit (CNP) Nos. GW-RS0113-15 and GW-RS036F15. Hence, no non-compliance was identified. The Contractor has been reminded to comply with CNP conditions for construction works undertaken during restricted hours and recommended to implement the following measures to minimize the potential noise impact during restricted hours: minimize the quantiles of plant used during restricted hours as far as practicable, and regular review of working during nestricted hours and so witch off all unnecessary	Closed	-
COM-2015-074	16-Jul-15	Nil	EPD	Environmental (Wastewater)	According to EPD's email to Highways Department, ET, SOR and ENPO, a complaint was received on 16 July 2015 regarding wastewater splashing from vehicles to pedestrian at Tung Fai Road. The complainant complained that wastewater was splashed to people waiting at the bus stop near Civil Aviation Department Headquarters Office Building when vehicles leaving the HZMB site to Tung Fai Road.	Tung Fai Road	mediation and data drained before the second that the complaint is unlikely related to HKLR03 Contract. The Contractor has been reminded to slow down their vehicles when leaving the concerned construction site.	Closed	-
COM-2015-076	17-Jul-15	Nil	EPD (An email forwarded by ENPO)	Environmental (Noise)	According to EPD's email to ENPO on 17 July 2015, it is noted that EPD received a noise complaint from public. The complainant said that he/she was disturbed by the noise generated from construction sites of the HZMB Project during the daytime period of past few Sundays. Attenvands, EPD contacted the complainant and confirmed that the noise was generated from construction sites along Kwo Lo Wan Road and signs of "China State Construction Engineering (HK) Ltd" were noted.	Kwo Lo War Road	Based on the information provided and our investigation, the Contractor compiled with the conditions laid down in Construction Noise Permit (CXPP) Nos. GW-R50733-15 and GW-R50740-15 and no noncompliance was found. The Contractor has been reminded to comply with CXPP conditions for construction works undertaken during restricted hours and recommended to implement the following measures to minimize the potential noise impact during restricted hours: - minimize the quantities of plant used during restricted hours are a practicable; and - regular review of working duration for restricted hours works and switch off all unnecessary machinery and plant during restricted hours.	Closed	-
COM-2015-079	07-Dec-15	Nil	ENPO (EPD referred the email from Complainant to ENPO)	Environmental (Water Quality)	According to ENPO's email to SOR and ET on 7 December 2015, a complaint was received by EPD on 2 December 2015 regarding water quality near HKLR work site. The complainant mentioned that 'I moved for Tung Chung since July and it was the second time I saw similar situation polluting the sea. Last time it was even versors in red colour. Please look into this matter and let me know what was being dropped into the sea and whether it was hexardous to the sea.' EPD has contactled the complianent and obtained the additional information from the complianant. EPD suspected that the incident happened in the afternoon on 28 November 2015.		According to the information provided by the Contractor; the derick barge belongs to Contract No. HV/2011/03. The concerned sediment plume was likely to be caused by stirring up of much in the seabed by the derick barge sailed at the navigation channel situated at shallow water zone where the water depth ranging from 325m – 375m. Public fill materials were placed on the derick barge. The barge was in good conditions with no materials being duringed into the sea. The Contractor has been implementing the mitigation measure as specified in the implementation Schedule of Evinormental Miligation Measures that is all vessels to be sized such that adequate clearance is maintained between vessels and the sea bed at all states of the lide to ensure that undue turbidity is not generated by turbulence from vessel movement or propeller wash. The Contractor is recommended to arrange vessels to move out of the site area during high tide to avoid the disturbance to the seabed as far as practicable and deploy marine vessels effectively in order to minimize the number of trips and disturbance to soabed in shallow waters.	Closed	-
COM-2016-087	28-Jun-16	Nil	EPD	Environmental (Water Quality)		N/A	The Contractor has designated competent persons to operate, check and maintain individual wastewater treatment plant as an existing control measures. In case of breakdown of wastewater treatment plants, no discharge of wastewater will be allowed until repair is completed to resume the normal operation of the treatment plant. Specific toolkov, /refershment training trainings have been providing for the staff and workers for each of the wastewater treatment plants. The Contractor has been reminded to implement the above control measures and ensure no untreated wastewater will be discharged into open channel.	Closed	-
COM-2016-098	11-Nov-16	16:33	ENPO (EPD referred the email from Complainant to ENPO)	Environmental (Water Quality)	According to ENPO's email to the Environmental Team, Supervising Officer's Representative and Contractor on 11 November 2016, it is noted that EDP rotexived a compliant logided by a member of the public regarding sediment plume generated by a vessel named "Reisting Officer's Representative and "Reisting from construction site of Hong Kong-Zhuhai- Macso Bridge near Scenic Hill to Tung Chung New Development Ferry Pier.	Portion X	The Contractor has been reminded to schedule the vessel to move in / out of the construction site during higher tide and minimize number of trips to avoid the stirring up of the sealer duri with the vessel travelling in yor shallow water areas as much as practicable. Also, the Contractor was reminded to implement environmental mitigation measures in accordance with Environmental Mitigation Implementation Schedule (EMIS).	Closed	-
COM-2016-099	02-Dec-16	Nil	ENPO (EPD referred the email from Complainant to ENPO)	Environmental (Other: Slurry on public road)		East Coast Road	During the weekly site inspection undertaken on 7 December 2016, no slurry was observed at the section of East Coast Road adjoining the site boundary of Contract No. HY201103. The Contractor has constructed wheel washing facilities at lite site accesses, including the one near the site access of China Harbour Engineering Company limited next to the Marriot Hotel (which is believed to be the hotel mentioned by the complainant), to wash and clean all vehicles before allowing them to leave the construction site to ensure that no mud or other debris would be trought to the public area. In addition, regular watering is conducted by water truck at least twice per day at the section of East Coast Road adjoining the site boundary of Contract No. HY/201103. Notwithstanding that, the Contractor has been reminded to clean wheels and body of vehicles as usual before allowing them to leave to construction site.	Closed	-
COM-2016-100	14-Dec-16	Nil	ENPO (Contract No. HY/2010/02 project team received an environmental complaint referred by Government's hotline (1822) on 2 December 2016. ENPO forwarded the Complaint to Contract No. HY/2011/03.)	Environmental (Other: mud/ derbris on public road)	It was noted from ENPO's email to the Environmental Team, Supervising Officer's Representative and Contractor on 14 December 2016 that EPD neceived a compliant lodged by a member of the public regarding muld/debris on public read. The complianted multi-whole sterkoh CB as Cloask Read & Tung Fai Read is truly disguisting. The stone debris big and small and the mud is a nuisance to those who use the read every day. When dry there is a lot of dust and when it rains or when the read washing trucks are out theoremes a muddy mess. Cars and pedestrins are covered in dust or mud, cars are hit by stones is a daily hazard. Washing of construction vehicles is inadequate as the sand and soil is carried out onto the read washing trucks are out the end cardiout by the Airport Authority. An alternative route should be created for the large number of construction vehicles as they drive fast.*.	East Coast Road and Tung Fai Road	During the ET's inspection on 7 December 2016 (weekly routine inspection) and 16 December 2016, no mud or debris was observed at the section of East Coast Road adjoining the site boundary of Contract No. HY/2011/03 as well as the section of Tup Fai Road leading to the site access of Contract No. HY/2011/03. The Contractor provided wheel washing facilities at all the site accesses, including the one accessing East Coast Road and the one accessing Tung Fai Road, to wash and clean all vehicles bere allowing them to leave the construction site to ensure that no mud or debris would be brought to the public area. It was observed that the areas of the wheel washing facilities and the respective road section between the wheel washing facilities and the site accesses of East Coastal Road and of Tung Fai Road were paved with concrete. High pressure jets were also provided at the wheel washing facilities for cleaning of whicles before the vehicles were allowed to leave the construction site. In addition, regular watering at the section of East Coast Road adjoing the site boundary of Contract No. HY/2011/03. Nevert Tubes conducted by water trucks at least twice per day to minimize dust emission. Based on our investigation result, it is considered that the complaint is unlikely related to Contract No. HY/201103. Nevthistanding that, the Contractor has been reminded to clean the wheels and body of vehicles as usual before allowing them to leave construction site.	Closed	
COM-2016-103	14-Dec-16	Nil	ENPO (EPD referred the email from Complainant to ENPO)	Environmental (Noise)	It was noted from ENPO's email to the Environmental Team, Supervising Officer's Representative and Contractor on 14 December 2016 that EPD received a noise complaint lodged by a member of public. The complaint was about hammening noise generated from construction lists at minicipli in the past month. The complain could not identify the source but suspected that the noise was generated from HZMB Project. It was also noted from ENPO's email on 21 December 2016 that EPD supplemented that the complainant lives in Seaviev Crescent. The complainant sometimes heard noise created by impacting metals or metal/ground, particularly in December 2016.	N/A	The Contractor confirmed that no hammering works was conducted and no impact noise was generated at midnight in November 2016 and December 2016. The Contractor complied with the conditions laid down CNP No. GW-RS740-16 and no non-compliance was found. Based on our investigation result, it is considered that the compliant is unlikely related to Contract No. HY201103. In this case, no follow up action is required. However, the Contractor has been reminded to comply with the conditions stipulated in the Construction Notes Permit for construction works undertaken during restricted hours and has been recommended to implement the following measures to minimize the potential noise impact during restricted hours and has been recommended to implement the following measures to minimize the potential noise impact during restricted hours as trans practicable; - regularly review the working duration for restricted hours works; and - switch off all unnecessary machinery and plant during restricted hours.	Closed	

COM-2017-104	09-Jan-17	Nil	IEC (EPD referred the email from Complainant to IEC)	(Other: Cleanlines problem at East Coast Road and Tung Fai Road)		East Coast Road and Tung Fai Road	During the ET's inspection on 10 January 2017, it was observed that the Contractor provided wheel washing facilities at the site accesses, including the one accessing East Coast Road and the one accessing Tung Fal Road, to wash and clean all vehicles before allowing them to leave the construction site to ensure that no mud or debris would be brought to the public area. No mud was observed at the section of Tung Fal Road leaves the the site access of Contract No. HY201103. However, some mud was observed at the section of Tung Fal Road leaves the the site access of Contract No. HY201103. However, some mud was observed at the section of Tung Fal Road leaves the the site access of Contract No. HY201103. However, some mud was observed at the section of Tung Fal Road leaves the compliant is related to Contract No. HY201103. However, some mud was observed at the section of Tung Fal Road leaves the compliant is related to Contract No. HY201103. However, some mud was observed at the section of Tung Fal Road leaves the compliant is related to Contract No. HY201103. However, we construction site. Road severe will be reminded to clean the wheels and body of whicks as usual before allowing them to leave construction site. Road severe will be facilitate the road-washing water to be drained away from the carriageway. It should be of note that the ortical Head to Contract No. HY201103. However, we have a construction site of HY201103 and the set of HY201103 receives undirectional flow of surface numerities that the affect and the set of the Contract No. HY201103 receives undirectional flow of surface will be implemented to enhance dust suppression: 1. Stockpile along East Coast Road will be reduced in height and compacted as far as practicable 2. Haur road will be demarcated to prevent vehicles from grain into non-vetted surface. 3. Site access S16 will be thoroughly cleaned and all vehicles will be stopped for second washing after being washed in the wheel washing hay.	Closed	
COM-2017-108	23 February 2017 and 2 March 2017	Nil	Airport Authority Hong Kong (AAHK) via SOR / Referred to ENPO by HyD	Environmental (Air quality, Wate quality and Other Cleanliness problem at East Coast Road)	AHIK stated in their email to SOR on 25 February 2017 that there was sand/muddy water accumulating along the water barriers at East Coast Road Southbound. AAHIK also lodged a complaint to HyO, which HyO referred to ENPO on 1 March 2017 (received by ET on 2 March 2017). AHIK reported that the deatilines of East Coast Road remained unsatisfactory with dust all over the water barriers/traffic aids, and sands accumulating along the carriageway.	East Coast Road	During ET's observation on 3 and 13 March 2017, properly functioning wheel washing facilities were provided to wash the whicels prior to leaving the site. The section of road between the wheel washing facilities and the site access (S25) was hard paved and no mund' sit was observed at the concerned road section and the site access. As the ground level of site boundary of HY/2011/03. adjoining the East Coast Road is lower than that of East Coast Road, the possibility of muddy water seepage from 325 to East Coast Road is low. Based on our investigation result, the compliant is unikely to be related to Contrat No. HY/2011/03. Nevertheless, the Contractor has been reminded to strictly upkeep the proper practice of washing all vehicles leaving the site access (S25). Also, the Contractor has read of the university of the temporary traffic signs to a higher level to avoid muddy water splashing on them. Also, the temporary traffic signs will be cleaned regularly.	Closed	
COM-2017-112	27 March 2017	Nil	ENPO (EPD referred the email from Complement to ENPO)	Environmental (Noise and Water quality)	It was noted from ENPO's small to the Enricommental Team. Supervising Officer's Representative and Contractor on 28 March 2017 that EDP rotacida et a noise complaint lodged by a resident of Century Link on 27 March 2017. The complaint Advance 2017 that EDP rotacida et al. The noise complaint lodged by a resident of Century Link on 27 March 2017. The complaint Advance 2017 that States and States (La 25 March 2017). In the rous intermittent very load voice counside. According to desarrantion, the noise should be from the Hong Kong-Zhuhai-Maccao Bridge project near the artificial Island, the noise lasted until late at night. In this morning, there was a plume of pollution found on the sea (see photo). These should be caused by the bridge project.*.	Nil	Based on the information provided by the Contractor and our investigation, it was concluded that the Contractor had complied with the conditions laid down in CNPs No. (SVI-95-1155-146 and CVI-RS00175-17 and that in non-compliance on water quality was found. It is considered that the compliant is unikely related to Contract No. HV201 100. In this case, no follow up action is reputied with the constructions studied in the Construction holes Permit for construction holes Permit for construction works undertaken during restricted hours and has been recommended to implement the following measures to minimize the potential noise impact during restricted hours and has been recommended to implement the following measures to minimize the potential noise impact during restricted hours and has been recommended to implement the following measures to minimize the potential regularly review the working during for restricted hours as far as practicable; - regularly review the working during for restricted hours. Works, and - switch off all unnecessary machinery and plant during restricted hours. The Contractor was also reminded to schedule, according to the predicted tides of the Hong Kong Observatory, their working vessels to travel to and from work site at high tide in order to reduce the sediment plume at shallow water areas.	Closed	-
COM-2017-113	20-Apr-17	Nil	ENPO (EPD referred the email from Complainant to ENPO)	Environmental (Water quality)	It was noted from ENPO's email to the Environmental Team, Supervising Officer's Representative and Contractor on 20 April 2017 that EPD notived a complaint on 19 April 2017 logdo by green group. The complaint was about *本會XXX投訴理除漢大極承戀商於 2 0 1 5 年級置隔泥網的方向不當。產生污染。而圖片是由路設署提供,是真範圖片 - 本會前就環係署調直圖片中的情況,並對承餘商作出醫告,以及要求承戀商準確設置現時的隔記前,確保其雙重設計是 有效。*	Portion X	Based on the information provided by the Contractor and ET's investigation, It was suspected that the concerned sit glume may be caused by sea current. There was no evidence that the concerned sit glume was caused by any activities arising from the Contract. The Contractor was reminded none again to implement the mitigation measure as specified in the implementation Schedule of Environmental Mitigation Neasures. The Contractor is also recommended to fully and properly maintain the sit curtain throughout the works in accordance with the requirements in the Updated EN&A Manual through undertaking monthly measurement on the overlapping and separation openings for vessels access for prompt rectification.	Closed	
COM-2016-095(3)	27-May-17	Nil	SOR (HyD referred the email from Complainant to SOR)	Environmental (Noise)	It was noted from SOR's email to the Environmental Team and Contractor on 26 May 2017 that HyD received a complaint on 12 May 2017 lodged by a member of public. The complaint was about "We'd like to follow up on this case. Pis help take pictures & point out ou swhere your noise barriers are located. If those seen in the attached pics are so-called noise barriers, then we believe the contractor needs a lot of improvement in helping to reduce this noise pollution".	Near Dragonair / CNAC (Group) Building (HKIA)	Upon the receipt of the complaint in May 2017, the Contractor had been instructed to immediately install additional noise barriers at the appropriate location and cover the breaker tip with accustic materials as noise mitigation measure against the noise emission associated with the afforsaid construction activities. Moreover, the noise barriers have been located as close as possible to the noise source (rock breaking work). Also, gaps and openings at joints in the barrier material have been minimized. The rock breaking work was completed on 31 May 2017 and the rock breaking machine had been demobilized off site. According to information from Contractor, removal C&D materials will be carried out at the site near CAD and CNAC buildings in the luture. As such, noise nuisance generated from a site will be minimized. Notwithstanding that, the Contractor has been reminded to implement noise migation measures on the site to minimize any potential nuisance to the public. Based on our investigation result, it is considered that the complaint is likely related to Contract No. HY/2011/03. The Contractor has implemented the following measures to minimize the potential noise impact: - Noise barriers have been nected in the active working area to further mitigate the associated noise emissions as far as practicable: - Ower the breaker tip with accustic material. - Noise barriers have been located as close as possible to the noise source. Also, gaps and openings at joints in the barriers material have been minimized. - Payed up of construction works in order to shorten the duration noise impact/nuisance to the surrounding. - Hintize the quantities of noisy plant as far as practicable. - Regular review of working duration and switch off all unnecessary machinery and plant.	Closed	
COM-2016-085(4)	15-Aug-17	Nil	Нур	Environmental (Noise)	HyD received a complaint concerning the rock breaking works near CNAC Buildings, as described below. "I am writing to let you know re-captioned works interrupted seriously our staff daily office works. Understand the rock encountered was much stronger than the original expected, the rock threaking works near CNAC Tower has been never ending. Recently a buildozer is working nearby and no noise barriers/sound prods were set up. Please take corrective action asap. Kindly advise us when this buildozing work is scheduled to complete."	Near Dragonair / CNAC (Group) Building (HKIA)	The major rock breaking works near CNAC Tower were substantially completed on 31 May 2017. However, survey record revealed that minor rock breaking timming work was required at the formation level for the construction of box culvent no. PFL4. Hence, the Contractor used a hydraulic breaking timming work in the attemption on 15 August 2017. According to the photos provided by the complianant, movable noise barriers were not located near the noise source (rock breaking) timming work. As a structure of the noise barriers. According to the photos provided by the complianant, movable on work was not efficiently screened by the noise barriers. According to the Contractor's records and the photos provided by the complianant, no buildozer was used at PR14 on 15 August 2017. In addition, no buildozing work is scheduid at PFL4 in near future.	Closed	-

			1	r				
COM-2017-122	03-Oct-17	Nil	1823 Integrated Call Centre received a complaint Idoged by a member of the public on 30 September 2017. SOR referred the complaint details from 1823 - Hy0 to ET on 3 Oct 2017	Environmental (Other: Cleanliness problem at Tung Fai Road)	1823 Thegrated Call Centre received a complaint lodged by a member of the public regarding deanliness problem at Tung Fai Road, as described below: "投訴大機山赤鐵角東輝路 11 载港最次庫對出: 巴士达附近,是港珠港大橋地盤其中一個出入口,經常有大量重型工程車輛進出地盤。每逢有巴士或 重型車輛經過時,所面沙意應思引起"沙應票"。每候巴士的來客便遵狭,以前有漏水車磌水減低沙塵,現在漏水車都沒有 出現, 要求部門改善沙應問題。"	S16	During the ET's inspection on 3 October 2017, it was observed that the Contractor did provide wheel washing facility with high pressure jets at the site access 2516 at Tung Fia Read to wash and clean all whiches before allowing them to leave the construction site to ensure that no mud or debris would be brought to the public area. It was also observed that the Contractor did provide water boxers to thorcoughly clean Tung Fia Read. No mut was observed at the section 4 Tung Fia Read leasing to the site access 516 of Contract No. HY/2011/03. Another inspection was conducted on 12 October 2017, the section of the road between the wheel washing facility and the site access 516 was hard paved and no mudsilit was observed at the concerned road section and the site access 516. Although Contract No. HY/2011/03 is the only construction site connecting to the Tung Fia Read and the mentioned bus stop, wheel washing facility with high pressure jets is provided at the sectores 516 to wash and clean all whicks before allowing them to leave the construction site. No mut of debris would be trought to the public area. Therefore, there is no direct evidence showing that the compaint is related to Contract No. HY/2011/03. Nevertheless, in order to enhance dust suppression measures, the Contractor will increase the frequency of road cleaning by water bowser from three times per days lotor times per days	Closed -
COM-2017-129	08-Jan-18	Nil	ENPO's email to the Supervising Officer's Representative and Contractor on 8 January 2018 that HyD received a complaint lodged by a member of the public regarding cleanliness problem at East Coast Road on 29 December 2017		HVD received a complaint lodged by a member of the public regarding deanliness problem at East Coast Road on 29 December 2017. The complaint details are described below: "站所人投訴於大領山東中語。因其非漢大權工程的沙塵問題,部門安排了有關洗街車及吸塵車處環有關沙塵問題。但有 類華輻氣上裡問題念確定成於水理想,经試人表示抗衛車在諸洗有關脫面時,只是问路面漏水。令原本的沙塵變紀泥漿 ,但卻沒有這理有關影麼,道路問題根本沒有根治 - 另外,有關吸塵車的居達亦未知理想。感覺車吸了他上的沙塵都所讓 出來的氣體佈滿沙塵,以致有關沙塵除了未被吸走外,更導致道路沙塵浪浪,要求部門監察有關承辦商,燒請部門跟進及 回覆。*	East Coast Road	relevant stakeholders in the vicinity. Based on our investigation result, there is no direct evidence showing that that the complaint is related to Contract No. HY/2011/03. The Contractor has been reminded to implement the following measures to minimize due timpact/ improve leaving the state access to remind drivers to wash the wheels thoroughly before leaving the site. • analual control by rope stopping vehicles entering public road without wheel washing. • provide training for drivers to ensure that they can use water truck and road sweeper property for road washing. • close monitor on the proper functioning of the road sweeper and water truck and provide maintenance to water truck and road sweeper property for road washing. • implement environmental mitigation measures in accordance with Environmental Mitigation Implementation Schedule as per the EM&Amual. ET will also step up the site inspections to ensure the cleanliness of the concerned section of East Coast Road is properly maintained.	Closed -
COM-2018-132	13, 14 February 2018	Nil	HyD (SOR referred the email from HyD to Contractor and ET) and EPD (ENPO referred the email from EPD to SOR, SOR sent the email to Contractor and ET)	Dust, Water Quality, Construction Waste, Noise and vibration	The complaint was received from the SOR's email on 13 February 2018 with the following details: "We have witnessed increased construction activities causing concerns such as nuisance, air and water pollution, construction waste landfill which may cause health and safety to the Nuisance – construction noise and vibration Air and Water Pollution – poor dust control causing air pollution Construction Waste Landfill Hill – increased height, size and degree of the slope of the construction waste landfill was Auger in size with steep slopes which may cause potential danger and hazardous to the surrounding area. It's appreciated that if you can investigate on the issue, and rectify the situation to a safe and healthy condition. Please confirm when and how the rectification will be completed." Another complaint to EPD was received from the SOR's email on 14 February 2018. The complaint was the same as the abovementioned with two figures showing the location of Dragonair & CNAC (Group) Building and Cathay Dragon House.	Near Dragonair / CNAC (Group) Building (HKIA)	Based on our investigation result, the complaint was related to Contract No. HY/2011/03. The Contractor has implemented Environmental Mitigation Implementation Schedule as per the EM&A Manual. Also, the Contractor was reminded to remove the concerned stockpile of the fill materials as soon as possible to minimize the potential nuisance caused to the nearby sensitive receivers.	Closed -
Follow-ups of Complaint No COM- 2016-132	16 March 2018 and 21 March 2018	Nil	HyD (SQPE referred the senal from HyD to the senal from HyD to TeT) and EPD (ENPO referred the email from EPD to SQPE, who sent the email to the Contractor and ET)	Duet and Construction Waste,	The complaint of 16 March 2018 was addressed to HyD and its details were as follows: 1) It was observed from daily photos that: a. Inadequate dust suppression measures implemented. b. Green tarp does not cover the entire pile of the waste land fill. C. Dry soil constantly being observed, and constantly picked-up by strong gusty winds within CLK area. d. Large boulders and steep slopes on waste landfill, with inadequate safety measures implemented. 2) It was noted that the open stochypiel or construction waste landfill will be removed by the end of March 2018. Please confirm the date of completion of the removal of the stockpile. 3) Please advise if the slope and stilling of the previous of earls complies within Building and other relevant Regulations. 4) The works on the site should be within a valid gazetted period, please confirm if the works are within a valid gazette period, within CLK tot No1 Land lease or otherwise." The complaint of 21 March 2018 was addressed to EPD and its details were as follows: Re: Large construction landfill waste addressed to EPD and its details were as follows: We have continued to observe the following: - Inadequate dus suppression measures implemented. 0 Green tarp does not cover the whole of the waste landfill. 0 Or yo all constantly observed, and constanthy inded-up storng gusty winds within CLK area Large boulders and steep slopes on waste landfill, with inadequate safety measures implemented Poor housekeeping of the construction size.	Near Dragonair. CNAC (Group) Building (HKIA)	Based and on our investigation recult, the complaint was related to Contract No. HY/2011(10). It was noted that no Action and Limit Level sceedances of 1-hr and 24-hr TSP were recorded at air monitoring station AMS6 - Dragonair Building during the proof from 1 watering on the stockylise was beserved understand information. The Contract No. Is been combustly implement Environmental Miligation Measures as per the EM&A Manual. The Contract No as been variable to properly implement Environmental Miligation Measures as per the EM&A Manual. The Contractor was also reminded to remove the concerned stockpille of the fill materials as soon as possible to minimize the potential nuisance caused to the nearby sensitive receivers.	Closed -
COM-2018-142	29 June 2018 & 6 July 2018	Nii	EPD (ENPO referred the email to SOR, Contractor and ET)	Noise	The complaint of 29 June 2018 was received from EPD and its details were as follows:- EPD have recently received a complaint regarding frequent noise from construction works next to Cathay Dragon House, facing Tung Chung direction. The complaint details are described as below: "We would like to raise your attention and forward a complaint regarding frequent noise from construction works next to our Cathay Dragon House, facing Tung Chung direction. From the video inits below, it seems like the noise is mainly from the breaking of rocks using powered mechanical equipment. https://www.dropbox.com/s/634f2p3og39s9i/IMG_3137.MOV/dl=0 Our colleagues at Cathay Dragon House has complaint that such disturbance has been going on for a week and works are carried out throughout the whole day. Please advise whether: 1. Such noisy works have been carried out with EPD or Highways' "Approved Permit"; 2. The noise elva bee been limited by your permit; 3. Any regular monitoring works or report have been sent to your department. 4. When will the work/noise stops; Furthermore, 5. Mr Lia mentioned in your previous email 18 April 2018 that the works should have completed end April 2018. Why is the works still going on? 6. Mr Lia mentioned in the letter dated 11 April 2018, you would conduct site inspections. Have you noticed any non- compliance?	Near Dragonair / CNAC (Group) Building (HKIA)	Based on our investigation result, the complaint was related to Contract No. HY/2011/03. The Contractor has implemented Environmental Mitigation Implementation Schedule as per the EM&A Manual, such as cover the breaker tip with multifer, minimize the quantities of noxip plant as far as practicable. Although the rock breaking works outside the Cathay Dragon House/ Dragonair & CNAC (Group) Building were completed on 9 July 2018, the Contractor has been continuously reminded to properly implement Environmental Mitigation Measures as per the EM&A Manual to minimize the potential noise nuisance caused to the public surrounding.	Closed -

					¹⁴ further complaint was received on 6 July 2018 from EPD and its details were as follows:- ¹⁵ further complaint was received on 6 July 2018 from EPD and its details were as follows:- ¹⁶ further to our previous complaints which are in vain, we would like to commune to put forward the complaint against the noise from the construction works next to Cathay Dragon House at CLK, which has never been caseed and been causing great disturbance to the accommodations (aviation control centre) and staff within our Cathay Dragon building and CNAC tower. Below is the time schedule our staff regarding the noise disturbance from the site which is frequent and continuous. Date Time 3 July 2018 8:30am - 11:30am, 1:30pm - 5:30pm 4 July 2018 8:30am - 11:30am, 1:30pm - 5:30pm Please advise what has been your action upon this matter. This has been intolerable for months. If there is nothing that your depts., can impose to stop the disturbance, we may need to seek other alternative complain channel. Your immediate action on this matter is highly appreciated." "We would like to get your urgent attention to the noise nuisance matters that is occurring outside Cathay Dragon House (ficaling seaside Tung Chung). There have been extreme noisy works conducted, without proper noise mitigation matter, with noise DB levels reaching 70-100dB, and is seriously affecting our company operations. Please urgently attend to the matter and advise further on the email below, and implement the proper noise reducing and mitigation procedures.				
OM-2018-158	24-Dec-18	10:17 AM	HyD (SOR referred the email from HyD to Contractor, ET and IEC/ENPO on 10:17 am, on 24 Dec 2018)	Other: Construction work on Sunday Morning	The details of the complaint were as follows: Email received by HyD on 23 Decomber 2018 at 10:49hrs. "How come someone is doing some construction work on sunday morning (23/12/18, 10:30am)??? Looks like your dristmas holidays I going to tum into an investigation holiday!!! Looking forwards to hearing from you? I am sure David will be more than happy to assist your existgation over the holidays!!" Email received by HyD or 23 Decomber 2018 at 11:11hrs. "by the way have you issue a "permit to annoy people" based on merit to operate a crare this aurday? If not I am looking forwards to know the action you will bake. Don't estate to contact. Chief Lam he will surely be very happy to proving any and almost one.	N.A.	Based on our investigation result, the concerned work activity complied with the valid CNP. In this case, no follow up action is required. However, the Contactor has been reminded to comply with the conditions stipulated in the Construction Noise Permit for construction works undertaken during restricted hours.	Closed	
'A	03-Apr-19	Nil	EPD (ENPO referred the email from EPD to HyD, SOR, Contractor and ET) through email	Dust	Email received by EPD on 3 April 2019 **投払人表示考虑提解對面內拒除決大情的地盤正進行工程,工程期間會揚起大量產士,引起污染,影響海堤灣畔居民, 要求部門閱進事宜,*	N.A.	Based on our investigation result, there is no observation of dust emissions arising from the Contract No. HY/2011/103. The Contractor has implemented the Environmental Miligation Implementation Schedules aper the EMAA Manual, the Contractor has been reminded to strictly maintain the dust mitigation measures during carrying out of their construction works to minimize the dust nuisances to nearby sensitive receivers.	Closed	-
OM-2019-163	30-Apr-19	Nil	SOR referred details of complaint to Contractor, ET and IEC/ENPO through email	Waste	The details of the complaint were as follows:- "rubbish and refuse pile up by the road near a bus stop breeding numerous files and pests. huge annoyance and hygiene problem to the public. pils clean up."	Near Dragonair / CNAC (Group) Building (HKIA)	Based on our investigation result, there was no checevation of works in the area of complaint on issue of general refuse arising from the Contract Ne. NEV/2011/03. The Contractor has implemented the Environmental Miligitain Implementation Schedule as per the EM&A Marual, the Contractor has been reminded to strictly maintain waste management procedures during their construction works to avoid the hygiene impacts to nearby sensitive receivers.	Closed	
OM-2020-165	18-Mar-20	Nil	Hotline "1823" (SOR referred details of complaint to Contractor, ET and IEC/ENPO through email)	Waste	The details of the complaint were as follows:- "Rubbish are found along the landscape area at Tung Yiu Road. Dear 1823 officer, Regarding the captioned case, I have previously made my complaint to the Airport Authority (AA) on the subject. "Ve, AA advises that the concerned area at Tung Yiu Road is not managed by the AA and suggests me to contact 1823 for follow up."	area at Tung	Based on our investigation result, there was no observation of works in the area of complaint on issue of general refuse arising from the Contract No. HY/2011/03. The Contractor has implemented the Environmental Mitigation Implementation Schedule as per the EM&A Manual, the Contractor has been reminded to strictly maintain waste management procedures during their construction works to avoid the hygiene impacts to nearby sensitive receivers.	Closed	
OM-2022-166	28-Jun-22	Nil	EPD (IEC/ENPO referred details of complaint to Contractor, ET and SOR through email)	Waste	The details of the complaint were as follows:- "有關東涌映漫園與藍天海岸對出海面垃圾問題" 1. 近東涌與赤鐵角機模指點的大橋附近,即赤鐵角南筋附近的海旁有實種辦公室建築材料、廢料及鐵架;及海面有大堆沙丘 被重置整年; 2. 近觀察山腿握旁之海面有大堆沙丘及不少漂浮物件被棄置數年。 上域位置(月附圖)的臨時沙丘及建築都終懷疑是國建港注意太橋時的建築材料,值現時澄珠澳大橋已於2018年寬成及通 單後,上は想及的建築材料及資料亦未有妥善處還,此學不能會造成環境污染,更有機會對紛隻新行造成危險。有見及此 ,我們希望 貴處可派員跟進上結佛況並不時作出監察,以遵先海上意外發生及造成污染。	S7 and PR10	Based on our investigatyion result, there was no observation of works in the area of complaint on issue of general refuse arising from the Contract No. HY/2011/03. The Contractor has implemented the Environmental Mitigation Implementation Schedule as per the EM&A Manual, the Contractor has been reminded to strictly maintain waste management procedures during their construction works to avoid the hygiene impacts to nearby sensitive receivers.	Closed	-



APPENDIX L

Environmental Licenses and Permits





Summary of Environmental Licences and Permits Application and Status

Environmental Permit

Date Application Submitted	tion Status Date EP Issued EP No.		EP No.	EP Holder	Expiry Date
04.12.2014	04.12.2014 VEP issued		EP-352/2009/D	Highways Department	N/A
24.03.2016	VEP Issued	11.04.2016	EP-353/2009/K	Highways Department	N/A

Notification of Carrying Out Notifiable Works under Air Pollution Control (Construction Dust) Regulation

Date Notification Submitted	Notification Ref. No.	Valid Since	Expiry Date	
25.05.2012	345690	01.06.2012	N/A	

Notification of Carrying Out Notifiable Works under Air Pollution Control (Construction Dust) Regulation Form NB

Date Notification Submitted	Notification Ref. No.	Valid Since	Expiry Date	
31.07.2015	391702	31.07.2015	N/A	

Billing Account for Disposal of Construction Waste

Date Application Submitted	Account No	Valid Since	Expiry Date	
01.06.2012	7015313	27.06.2012	N/A	

Chemical Waste Producer Registration

Date Registration Submitted	Waste Producer No.	Date Registration Issued	Major Waste Type	Expiry Date
20.06.2012	5213-950-C1169-43	12.07.2012	Spent lubricating oil, spent flammable liquid (diesel), surplus paint, spent organic solvent and their containers, spent batteries, soil containing mineral oil	N/A

Construction Noise Permit

Item No.	Date Application Submitted	Works Area Applied	Description	Status	CNP No.	Valid from	Until
1	22.11.2024	All Works Area	All Works	CNP issued on 06.12.2024	GW-RS1167-24	21.12.2024 1900	20.06.2025 2300



APPENDIX M

Implementation Schedule of Environmental Mitigation Measures



EIA Ref.	EM&A Log Ref.	Recommended Mitigation Measures	Objectives of the Recommended Measures & Main Concerns to address	Who to implement the measures?	Location of the Measures	When to implement the measures?	Implementation Status
Air Quality	,						•
S5.5.6.1	A1	1) The contractor shall follow the procedures and requirements given in the Air Pollution Control (Construction Dust) Regulation	Good construction site practices to control the dust impact at the nearby sensitive receivers to within the relevant criteria.	Contractor	All construction sites	Construction stage	V
S5.5.6.2	A2	 Proper watering of exposed spoil should be undertaken throughout the construction phase: Any excavated or stockpile of dusty material should be covered entirely by impervious sheeting or sprayed with water to maintain the entire surface wet and then removed or backfilled or reinstated where practicable within 24 hours of the excavation or unloading; Any dusty materials remaining after a stockpile is removed should be wetted with water and cleared from the surface of roads; A stockpile of dusty material should not be extended beyond the pedestrian barriers, fencing or traffic cones. The load of dusty materials on a vehicle leaving a construction site should be covered entirely by impervious sheeting to ensure that the dusty materials do not leak from the vehicle; Where practicable, vehicle washing facilities with high pressure water jet should be provided at every discernible or designated vehicle exit point. The area where vehicle washing takes place and the road section between the washing facilities and the exit point should be paved with concrete, bituminous materials or hardcores; 	Good construction site practices to control the dust impact at the nearby sensitive receivers to within the relevant criteria.	Contractor	All construction sites	Construction stage	V
S5.5.6.2	A2	 When there are open excavation and reinstatement works, hoarding of not less than 2.4m high should be provided as far as practicable along the site boundary with provision for public crossing. Good site practice shall also be adopted by the Contractor to ensure the conditions of the hoardings are properly maintained throughout the construction period; Any skip hoist for material transport should be totally enclosed by impervious sheeting; 	Good construction site practices to control the dust impact at the nearby sensitive receivers to within the relevant criteria.	Contractor	All construction sites	Construction stage	V

Implementation Schedule of Environmental Mitigation Measures

Implementation Schedule of Environmental Mitigation Measures

EIA Ref.	EM&A Log Ref.	Recommended Mitigation Measures	Objectives of the Recommended Measures & Main Concerns to address	Who to implement the measures?	Location of the Measures	When to implement the measures?	Implementation Status
S5.5.6.2	A2	 The portion of any road leading only to construction site that is within 30m of a vehicle entrance or exit should be kept clear of dusty materials; Surfaces where any pneumatic or power-driven drilling, cutting, polishing or other mechanical breaking operation takes place should be sprayed with water or a dust suppression chemical continuously; Any area that involves demolition activities should be sprayed with water or a dust suppression chemical immediately prior to, during and immediately after the activities so as to maintain the entire surface wet; Where a scaffolding is erected around the perimeter of a building under construction, effective dust screens, sheeting or netting should be provided to enclose the scaffolding from the ground floor level of the building, or a canopy should be provided from the first floor level up to the highest level of the scaffolding; Every stock of more than 20 bags of cement or dry pulverized fuel ash (PFA) should be covered entirely by impervious sheeting or placed in an area sheltered on the top and the 3 sides; 	Good construction site practices to control the dust impact at the nearby sensitive receivers to within the relevant criteria.	Contractor	All construction sites	Construction stage	V
S5.5.6.2	A2	 Cement or dry PFA delivered in bulk should be stored in a closed silo fitted with an audible high level alarm which is interlocked with the material filling line and no overfilling is allowed; Loading, unloading, transfer, handling or storage of bulk cement or dry PFA should be carried out in a totally enclosed system or facility, and any vent or exhaust should be fitted with an effective fabric filter or equivalent air pollution control system; and Exposed earth should be properly treated by compaction, turfing, hydroseeding, vegetation planting or sealing with latex, vinyl, bitumen, shotcrete or other suitable surface stabiliser within six months after the last construction activity on the construction site or part of the construction site where the exposed earth lies. 	Good construction site practices to control the dust impact at the nearby sensitive receivers to within the relevant criteria.	Contractor	All construction sites	Construction stage	\checkmark

EIA Ref.	EM&A Log Ref.	Recommended Mitigation Measures	Objectives of the Recommended Measures & Main Concerns to address	Who to implement the measures?	Location of the measures	When to implement the measures?	Implementation Status
S5.5.6.3	A3	3) The Contractor should undertake proper watering on all exposed spoil (with at least 8 times per day) throughout the construction phase.	Control construction dust	Contractor	All construction sites	Construction stage	~
S5.5.6 A	A5	5) Implement regular dust monitoring under EM&A programme during the construction stage.	Monitor the 24 hr and 1hr TSP levels at the representative dust monitoring stations to ensure compliance with relevant criteria Throughout the construction period	Contractor	Selected representative dust monitoring station	Construction stage	√
S5.5.71	A6	 The following mitigation measures should be adopted to prevent fugitive dust emissions for concrete batching plant: Loading, unloading, handling, transfer or storage of any dusty materials should be carried out in totally enclosed system; All dust-laden air or waste gas generated by the process operations should be properly extracted and vented to fabric filtering system to meet the emission limits for TSP; Vents for all silos and cement/ pulverised fuel ash (PFA) weighing scale should be fitted with fabric filtering system; The materials which may generate airborne dusty emissions should be wetted by water spray system; All receiving hoppers should be enclosed on three sides up to 3m above unloading point; All access and route roads within the premises should be paved and wetted; and Vehicle cleaning facilities should be provided and used by all concrete trucks before leaving the premises to wash off any dust on the wheels and/or body. 	Monitor the 24 hr and 1hr TSP levels at the representative dust monitoring stations to ensure compliance with relevant criteria Throughout the construction period	Contractor	Selected representative dust monitoring station	Construction stage	

EIA Ref.	EM&A Log Ref.	Recommended Mitigation Measures	Objectives of the Recommended Measures & Main Concerns to address	Who to implement the measures?	Location of the Measures	When to implement the measures?	Implementation Status
\$5.5.2.7	Α7	 The following mitigation measures should be adopted to prevent fugitive dust emissions at barging point: All road surface within the barging facilities will be paved; Dust enclosures will be provided for the loading ramp; Vehicles will be required to pass through designated wheels wash facilities; and Continuous water spray at the loading points. 	Control construction dust	Contractor	All construction sites	Construction stage	V
Noise						<u> </u>	I
S6.4.10	N1	 Use of good site practices to limit noise emissions by considering the following: only well-maintained plant should be operated on-site and plant should be serviced regularly during the construction programme; machines and plant (such as trucks, cranes) that may be in intermittent use should be shut down between work periods or should be throttled down to a minimum; plant known to emit noise strongly in one direction, where possible, be orientated so that the noise is directed away from nearby NSRs; silencers or mufflers on construction equipment should be properly fitted and maintained during the construction works mobile plant should be sited as far away from NSRs as possible and practicable; material stockpiles, mobile container site officer and other structures should be effectively utilised, where practicable, to screen noise from on-site construction activities. 	Control construction airborne noise by means of good site practices	Contractor	All construction sites	Construction stage	√

EIA Ref.	EM&A Log Ref.	Recommended Mitigation Measures	Objectives of the Recommended Measures & Main Concerns to address	Who to implement the measures?	Location of the measures	When to implement the measures?	Implementation Status
S6.4.11	N2	2) Install temporary hoarding located on the site boundaries between noisy construction activities and NSRs. The conditions of the hoardings shall be properly maintained throughout the construction period.	Reduce the construction noise levels at low-level zone of NSRs through partial screening.	Contractor	All construction sites	Construction stage	V
S6.4.12	N3	 Install movable noise barriers (typically density @ 14kg/m²), acoustic mat or full enclosure close to noisy plants including air compressor, generators, saw. 	Screen the noisy plant items to be used at all construction sites	Contractor	For plant items listed in Appendix 6D of the EIA report at all construction sites	Construction stage	√
S6.4.13	N4	4) Select "Quiet plants" which comply with the BS 5228 Part 1 or TM standards.	Reduce the noise levels of plant items	Contractor	For plant items listed in Appendix 6D of the EIA report at all construction sites	Construction stage	V
S6.4.14	N5	5) Sequencing operation of construction plants where practicable.	Operate sequentially within the same work site to reduce the construction airborne noise	Contractor	All construction sites where practicable	Construction stage	V
	N6	 6) Implement a noise monitoring under EM&A programme. 	Monitor the construction noise levels at the selected representative locations	Contractor	Selected representative noise monitoring station	Construction stage	V
Waste Man (Construct							
S8.3.8	WM1	 <u>Construction and Demolition Material</u> The following mitigation measures should be implemented in handling the waste: Maintain temporary stockpiles and reuse excavated fill material for backfilling and reinstatement; Carry out on-site sorting; Make provisions in the Contract documents to allow and promote the use of recycled aggregates where appropriate; Adopt 'Selective Demolition' technique to demolish the existing structures and facilities with a view to recovering broken concrete effectively for recycling purpose, where possible; 	Good site practice to minimize the waste generation and recycle the C&D materials as far as practicable so as to reduce the amount for final disposal	Contractor	All construction sites	Construction stage	√

EIA Ref.	EM&A Log Ref.	Recommended Mitigation Measures	Objectives of the Recommended Measures & Main Concerns to address	Who to implement the measures?	Location of the measures	When to implement the measures?	Implementation Status
		 Implement a trip-ticket system for each works contract to ensure that the disposal of C&D materials are properly documented and verified; and Implement an enhanced Waste Management Plan similar to ETWBTC (Works) No. 19/2005. Environmental Management on Construction Sites. to encourage on-site sorting of C&D materials and to minimize their generation during the course of construction. In addition, disposal of the C&D materials onto any sensitive locations such as agricultural lands, etc. should be avoided. The Contractor shall propose the final disposal sites to the Project Proponent and get its approval before implementation. 					
S8.3.9 - S8.3.11	WM2	 <u>C&D Waste</u> Standard formwork or pre-fabrication should be used as far as practicable in order to minimise the arising of C&D materials. The use of more durable formwork or plastic facing for the construction works should be considered. Use of wooden hoardings should not be used, as in other projects. Metal hoarding should be used to enhance the possibility of recycling. The purchasing of construction materials will be carefully planned in order to avoid over ordering and wastage. The Contractor should recycle as much of the C&D materials as possible on-site. Public fill and C&D waste should be segregated and stored in different containers or skips to enhance reuse or recycling of materials and their proper disposal. Where practicable, concrete and masonry can be crushed and used as fill. Steel reinforcement bar can be used by scrap steel mills. Different areas of the sites should be considered for such segregation and storage. 	Good site practice to minimize the waste generation and recycle the C&D materials as far as practicable so as to reduce the amount for final disposal	Contractor	All construction sites	Construction stage	~

EIA Ref.	EM&A Log Ref.	Recommended Mitigation Measures	Objectives of the Recommended Measures & Main Concerns to address	Who to implement the measures?	Location of the measures	When to implement the measures?	Implementation Status
\$8.2.12- \$8.3.15	WM3	 Chemical Waste Chemical waste that is produced, as defined by Schedule 1 of the Waste Disposal (Chemical Waste) (General) Regulation, should be handled in accordance with the Code of Practice on the Packaging, Labelling and Storage of Chemical Wastes. Containers used for the storage of chemical wastes should be suitable for the substance they are holding, resistant to corrosion, maintained in a good condition, and securely closed; have a capacity of less than 450 liters unless the specification has been approved by the EPD; and display a label in English and Chinese in accordance with instructions prescribed in Schedule 2 of the regulation. The storage area for chemical wastes should be clearly labeled and used solely for the storage of chemical waste; enclosed on at least 3 sides; have an impermeable floor and bunding of sufficient capacity to accommodate 110% of the volume of the largest container or 20 % of the total volume of waste stored in that area, whichever is the greatest; have adequate ventilation; covered to prevent rainfall entering; and arranged so that incompatible materials are adequately separated. Disposal of chemical waste should be via a licensed waste collector; be to a facility licensed to receive chemical waste, such as the Chemical Waste Treatment Centre which also offers a chemical waste collection service and can supply the necessary storage containers; or be to a reuser of the waste, under approval from the EPD. 	Control the chemical waste and ensure proper storage, handling and disposal.	Contractor	All construction sites	Construction stage	

EIA Ref.	EM&A Log Ref.	Recommended Mitigation Measures	Objectives of the Recommended Measures & Main Concerns to address	Who to implement the measures?	Location of the measures	When to implement the measures?	Implementation Status
S8.3.16	WM4	 <u>Sewage</u> Adequate numbers of portable toilets should be provided for the workers. The portable toilets should be maintained in a state, which will not deter the workers from utilizing these portable toilets. Night soil should be collected by licensed collectors regularly. 	Proper handling of sewage from worker to avoid odour, pest and litter impacts	Contractor	All construction sites	Construction stage	V
S8.3.17	WM5	 <u>General Refuse</u> General refuse generated on-site should be stored in enclosed bins or compaction units separately from construction and chemical wastes. A reputable waste collector should be employed by the Contractor to remove general refuse from the site, separately from construction and chemical wastes, on a daily basis to minimize odour, pest and litter impacts. Burning of refuse on construction sites is prohibited by law. Aluminium cans are often recovered from the waste stream by individual collectors if they are segregated and made easily accessible. Separate labelled bins for their deposit should be provided if feasible. Office wastes can be reduced through the recycling of paper if volumes are large enough to warrant collection. Participation in a local collection scheme should be considered by the Contractor. In addition, waste separation facilities for paper, aluminum cans, plastic bottles etc., should be provided. Training should be provided to workers about the concepts of site cleanliness and appropriate waste management procedure, including reduction, reuse and recycling of wastes. 	Minimize production of the general refuse and avoid odour, pest and litter impacts	Contractor	All construction sites	Construction stage	

EIA Ref.	EM&A Log Ref.	Recommended Mitigation Measures	Objectives of the Recommended Measures & Main Concerns to address	Who to implement the measures?	Location of the measures	When to implement the measures?	Implementation Status
Water qualit (Construction Phase)							
\$9.11.1- \$9.11.1.2	W1	 Mitigation during the marine works to reduce impacts to within acceptable levels have been recommended and will comprise a series of measures that restrict the method and sequencing of filling work, as well as protection measures. Details of the measures are provided below and summarised in the Environmental Mitigation Implementation Schedule in EM&A Manual. Construction of seawalls to be advanced by at least 100-200m before the filling can commence. It should be noted that the protection by advanced seawall is a dynamic process depending on the progress of the construction activities. The part of the works where such measures can be undertaken for the majority of the time includes the following locations: TMCLKL northern reclamation; TMCLKL southern reclamation (after formation of the nips); Reclamation filling for Portion 1 of HKLR. 	To control construction water quality	Contractor	During seawall filling	Construction stage	
S9.11.1- S9.11.1.2	W1	 Single layer silt curtains will be applied around all works; Silt curtain shall be fully maintained throughout the works. 	To control construction water quality	Contractor	During seawall filling	Construction stage	P

EIA Ref.	EM&A Log Ref.	Recommended Mitigation Measures	Objectives of the Recommended Measures & Main Concerns to address	Who to implement the measures?	Location of the measures	When to implement the measures?	Implementation Status
<u>S9.11.1-</u> <u>S9.11.1.2</u>	W1	 Mechanical grabs shall be designed and maintained to avoid spillage and should seal tightly while being lifted; barges shall have tight fitting seals to their bottom openings to prevent leakage of material; any pipe leakages shall be repaired quickly. Plant should not be operated with leaking pipes; loading of barges shall be controlled to prevent splashing of filling materials to the surrounding water. barges shall not be filled to a level which will cause overflow of materials or pollution of water during loading or transportation; adequate freeboard shall be maintained on barges to reduce the likelihood of decks being washed by wave action; all vessels shall be sized such that adequate clearance is maintained between vessels and the sea bed at all states of the tide to ensure that undue turbidity is not generated by turbulence from vessel movement or propeller wash; and the works shall not cause foam, oil, grease, litter or other objectionable matter to be present in the water within and adjacent to the works site. 	To control construction water quality	Contractor	During seawall filling	Construction stage	
S9.11.1.3	W2	 <u>Land Works</u> General construction activities on land should also be governed by standard good working practice. Specific measures to be written into the works contracts should include: wastewater from temporary site facilities should be controlled to prevent direct discharge to surface or marine waters; 	To control construction water quality	Contractor	During seawall filling	Construction stage	V

EIA Ref. EM&. Log Ref.	A	Recommended Mitigation Measures	Objectives of the Recommended Measures & Main Concerns to address	Who to implement the measures?	Location of the measures	When to implement the measures?	Implementation Status
S9.11.1.3 W2		 sewage effluent and discharges from on-site kitchen facilities shall be directed to Government sewer in accordance with the requirements of the WPCO or collected for disposal offsite. The use of soakaways shall be avoided; storm drainage shall be directed to storm drains via adequately designed sand/silt removal facilities such as sand traps, silt traps and sediment basins. Channels, earth bunds or sand bag barriers should be provided on site to properly direct stormwater to such silt removal facilities. Catchpits and perimeter channels should be constructed in advance of site formation works and earthworks; silt removal facilities, channels and manholes shall be maintained and any deposited silt and grit shall be removed regularly, including specifically at the onset of and after each rainstorm; temporary access roads should be surfaced with crushed stone or gravel; rainwater pumped out from trenches or foundation excavations should be discharged into storm drains via silt removal facilities; measures should be taken to prevent the washout of construction materials, soil, silt or debris into any drainage system; open stockpiles of construction materials (e.g. aggregates and sand) on site should be covered with tarpaulin or similar fabric during rainstorms; manholes (including any newly constructed ones) should always be adequately covered and temporarily sealed so as to prevent silt, construction materials or debris from getting into foul sewers; discharges of surface run-off into foul sewers must always be prevented in order not to unduly overload the foul sewerage system; 	To control construction water quality	Contractor	During seawall filling	Construction stage	

EIA Ref.	EM&A Log Ref.	Recommended Mitigation Measures	Objectives of the Recommended Measures & Main Concerns to address	Who to implement the measures?	Location of the measures	When to implement the measures?	Implementation Status
S9.11.1.3	W2	 all vehicles and plant should be cleaned before they leave the construction site to ensure that no earth, mud or debris is deposited by them on roads. A wheel washing bay should be provided at every site exit; wheel wash overflow shall be directed to silt removal facilities before being discharged to the storm drain; the section of construction road between the wheel washing bay and the public road should be surfaced with crushed stone or coarse gravel; wastewater generated from concreting, plastering, internal decoration, cleaning work and other similar activities, shall be screened to remove large objects; vehicle and plant servicing areas, vehicle wash bays and lubrication facilities shall be located under roofed areas. The drainage in these covered areas shall be connected to foul sewers via a petrol interceptor in accordance with the requirements of the WPCO or collected for off site disposal; the contractors shall prepare an oil / chemical cleanup plan and ensure that leakages or spillages are contained and cleaned up immediately; waste oil should be collected and stored for recycling or disposal, in accordance with the Waste Disposal Ordinance; all fuel tanks and chemical storage areas should be provided with locks and be sited on sealed areas. The storage areas should be surrounded by bunds with a capacity equal to 110% of the storage capacity of the largest tank; and surface run-off from bunded areas should pass through oil/ grease traps prior to discharge to the stormwater system. 	To control construction water quality	Contractor	During seawall filling	Construction stage	
S9.14	W3	Implement a water quality monitoring programme	Control water quality	Contractor	At identified monitoring location	During construction	V

EIA Ref. **Recommended Mitigation Measures** EM&A Implementation Objectives of the Who to implement the Location of the When to Log Recommended measures? measures implement the Status Ref. Measures & Main measures? Concerns to address Ecology (Construction Phase) S10.7 E1 Good site practices to avoid runoff entering Avoid potential Designer; Scenic Hill During • $\sqrt{}$ woodland habitats in Scenic Hill; disturbance on habitat of construction Contractor Reinstate works areas in Scenic Hill; ٠ Romer.s Tree Frog in Avoid stream modification in Scenic Hill. Scenic Hill ٠ S10.7 E2 Install silt curtain during the construction; Minimise marine water Contractor Seawall. Durina ٠ Ρ Construct seawall prior to reclamation filling where quality impacts reclamation construction ٠ area practicable: Good site practices; ٠ • Site runoff control; ٠ Spill response plan. S10.7 E4 Contractor ٠ Watering to reduce dust generation; prevention of Prevent Sedimentation Land-based works During $\sqrt{}$ siltation of freshwater habitats; Site runoff should from Land-based works areas construction be desilted, to reduce the potential for suspended areas sediments, organics and other contaminants to enter streams and standing freshwater. S10.7 E5 Contractor ٠ Good site practices, including strictly following the Prevent disturbance to Land-based works During $\sqrt{}$ permitted works hours, using quieter machines terrestrial fauna and areas construction habitats where practicable, and avoiding excessive lightings during night time. S10.7 E6 Dolphin Exclusion Zone; ٠ Minimize temporary Contractor Marine works During marine $\sqrt{}$ Dolphin watching plan. marine habitat loss works • impact to dolphins S10.7 E7 Decouple compressors and other equipment on Contractor ٠ Minimize temporary Marine works During marine $\sqrt{}$ working vessels; marine habitat loss works Avoidance of percussive piling; impact to dolphins Marine underwater noise monitoring; ٠ Temporal suspension of drilling bored pile casing • in rock during peak dolphin calving season in May and June: Handling with care for the installation of sheet piling ٠ for reclamation site.

EIA Ref.	EM&A Log Ref.	Recommended Mitigation Measures	Objectives of the Recommended Measures & Main Concerns to address	Who to implement the measures?	Location of the measures	When to implement the measures?	Implementation Status
S10.7	E8	 Control vessel speed; Skipper training; Predefined and regular routes for working vessels; avoid Brothers Islands. 	Minimise marine traffic disturbance on dolphins	Contractor	Marine traffic	During marine works	V
S10.10	E9	Dolphin vessel monitoring;	Minimise marine traffic disturbance on dolphins	Contractor	North Lantau and West Lantau	Prior to construction, during construction, and 1 year after operation	√ See Note 1
Ecology (C	Operation Pl	Mudflat ecological monitoring. hase)					
S10.7	E10	Preconstruction dive survey for corals	Minimise impacts on marine ecology	Contractor	The marine pier sites nearest to intertidal zone and along the shore of the HKLR reclamation site	Prior to marine construction works in these locations	~
Fisheries							
S11.7	F2	Reduce re-suspension of sedimentsGood site practicesSpill response plan	Minimise marine water quality impacts	Contractor	Seawall, reclamation area	During construction	√
S11.7	F3	 Install silt-grease trap in the drainage system collecting surface runoff 	Minimise impacts on marine water quality impacts	Designer	Reclamation area	During construction	√
S11.7	F4	 Maritime Oil Spill Response Plan (MOSRP); Contingency plan. 	Minimise impacts on marine water quality impacts	Management	HKLR	During operation stage	√

Note: 1) The mudflat ecological monitoring will be conducted quarterly during the construction period. The mudflat ecological monitoring was not conducted during the reporting month.

EIA Ref.	EM&A Log Ref.	Recommended Mitigation Measures	Objectives of the Recommended Measures & Main Concerns to address	Who to implement the measures?	Location of the measures	When to implement the measures?	Implementation Status
Landscape & (Detailed De		e)		·			
S14.3.3.1	LV1	 General design measures include: Roadside planting and planting along the edge of the reclamation is proposed; Transplanting of mature trees in good health and amenity value where appropriate and reinstatement of areas disturbed during construction by compensatory hydro-seeding and planting; Protection measures for the trees to be retained during construction activities; Optimizing the sizes and spacing of the bridge columns; Fine-tuning the location of the bridge columns to avoid visually sensitive locations; Aesthetic design of the bridge form and its structural elements for HKLR, e.g. parapet, soffit, columns, lightings and so on; Considering the decorative urban design elements for HKLR, e.g. decorative road lightings; Maximizing new tree, shrub and other vegetation planting to compensate tree felled and vegetation removed; Providing planting area around peripheral of HKLR for tree planting screening effect. Providing salt-tolerant native trees along the planter strip at affected seawall and newly reclaimed coastline. For HKLR, providing aesthetic design on the viaduct, tunnel portals, at-grade roads and reclamation (e.g. subtle colour tone and slim form for viaduct to minimize the bulkiness of the structure and to blend the viaduct better with the background environment, featured form of tunnel portals, roadside planting along at-grade roads and landscape berm on & planting along edge of reclamation area) to beautify the HKLR alignment (refer to Figure 14.4.3). 	Minimise visual & landscape impact	Detailed designer	HKLR	Design stage	N/A

EIA Ref.	EM&A Log Ref.	Recommended Mitigation Measures	Objectives of the Recommended Measures & Main Concerns to address	Who to implement the measures?	Location of the measures	When to implement the measures?	Implementation Status
Landscape	& Visual (Construction Phase)	ı	I			
S14.3.3.3	LV2	 Mitigate both Landscape and Visual Impacts G1. Grass-hydroseed bare soil surface and stock pile areas. G2. Add planting strip and automatic irrigation system if appropriate at some portions of bridge or footbridge to screen bridge and traffic. G3. For HKLR, providing aesthetic design on the viaduct, tunnel portals, at-grade roads and reclamation (e.g. subtle colour tone and slim form for viaduct, featured form of tunnel portals, roadside planting along at-grade roads and landscape berm on & planting along edge of reclamation area) to beautify the HKLR alignment. G4. Not Applicable. G5 Vegetation reinstatement and upgrading to disturbed areas. G6. Maximize new tree, shrub and other vegetation planting to compensate tree felled and vegetation removed. G7. Provide planting area around peripheral of and within HKLR for tree screening buffer effect. G8. Plant salt tolerant native tree and shrubs etc along the planter strip at affected seawall. G9. Reserve of loose natural granite rocks for re-use. Provide new coastline to adopt .natural-look. by means of using armour rocks in the form of natural rock materials and planting strip area accommodating screen buffer to enhance .natural-look. of the new coastline (see Figure 14.4.2 for example). 		Contractor	HKLR	Construction stage	
S14.3.3.3	LV3	Mitigate Visual Impacts V1.Minimize time for construction activities during construction period. V2.Provide screen hoarding at the portion of the project site / works areas / storage areas near VSRs who have close low-level views to the Project during HKLR construction.					

EIA Ref.	EM&A Log Ref.	Recommended Mitigation Measures	Objectives of the Recommended Measures & Main Concerns to address	Who to implement the measures?	Location of the measures	When to implement the measures?	Implementation Status
EM&A							
S15.5 - S15.6	EM2	 An Environmental Team needs to be employed as per the EM&A Manual. Prepare a systematic Environmental Management Plan to ensure effective implementation of the mitigation measures. An environmental impact monitoring needs to be implementing by the Environmental Team to ensure all the requirements given in the EM&A Manual are fully complied with. 	Perform environmental monitoring & auditing	Contractor	All construction sites	Construction stage	√

Legends: √ Implemented X Not Implemented P Partially Implemented N/A Not Applicable



APPENDIX N

Record of "Notification of Summons and Prosecutions



Total No. of Notifications of Summons / Prosecutions Received	No. of Notifications of Summons / Prosecutions Received during Reporting Period	Status of Notifications of Summons / Prosecutions
0	0	N/A

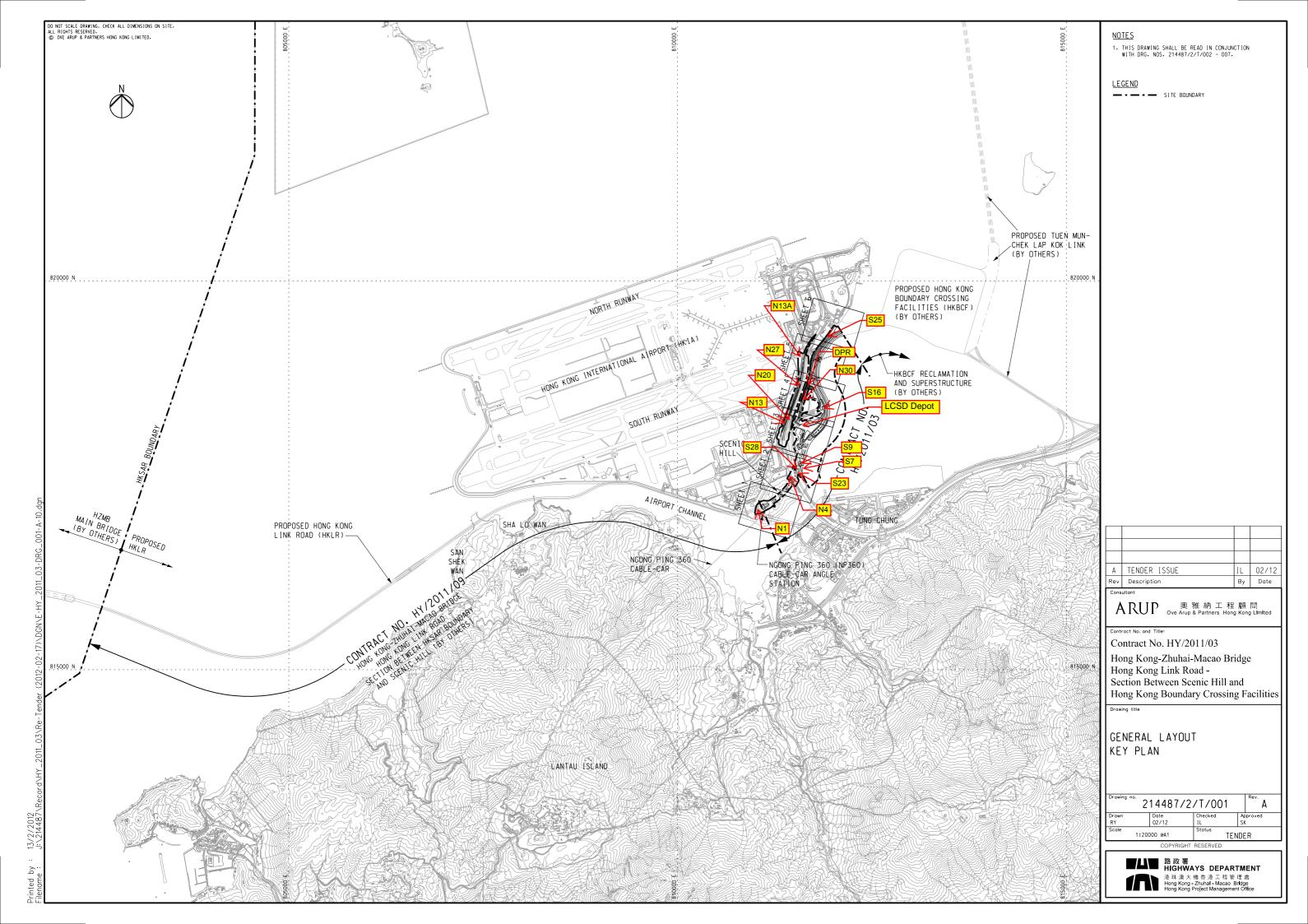
Summary of Notifications of Summons and Prosecutions

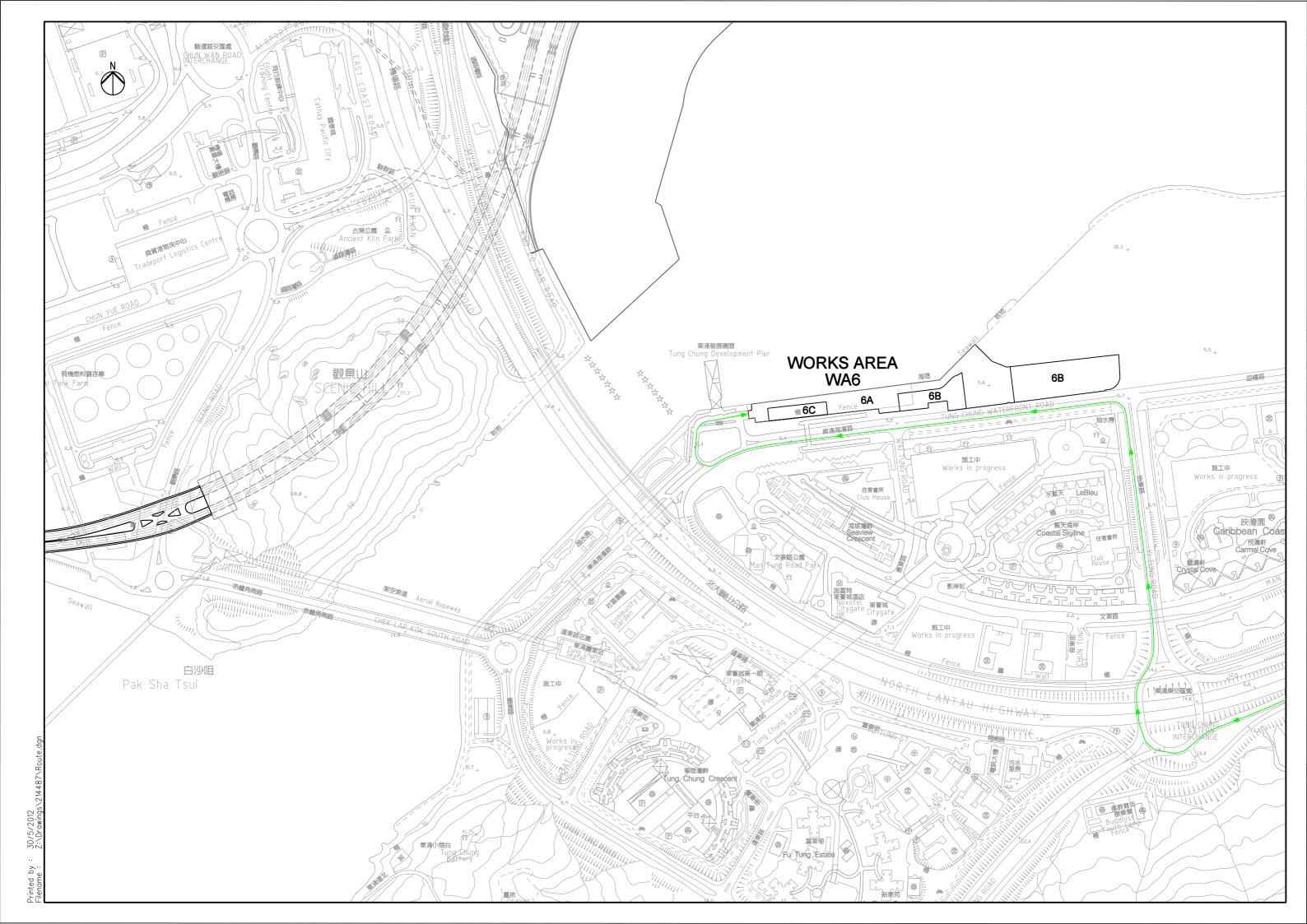


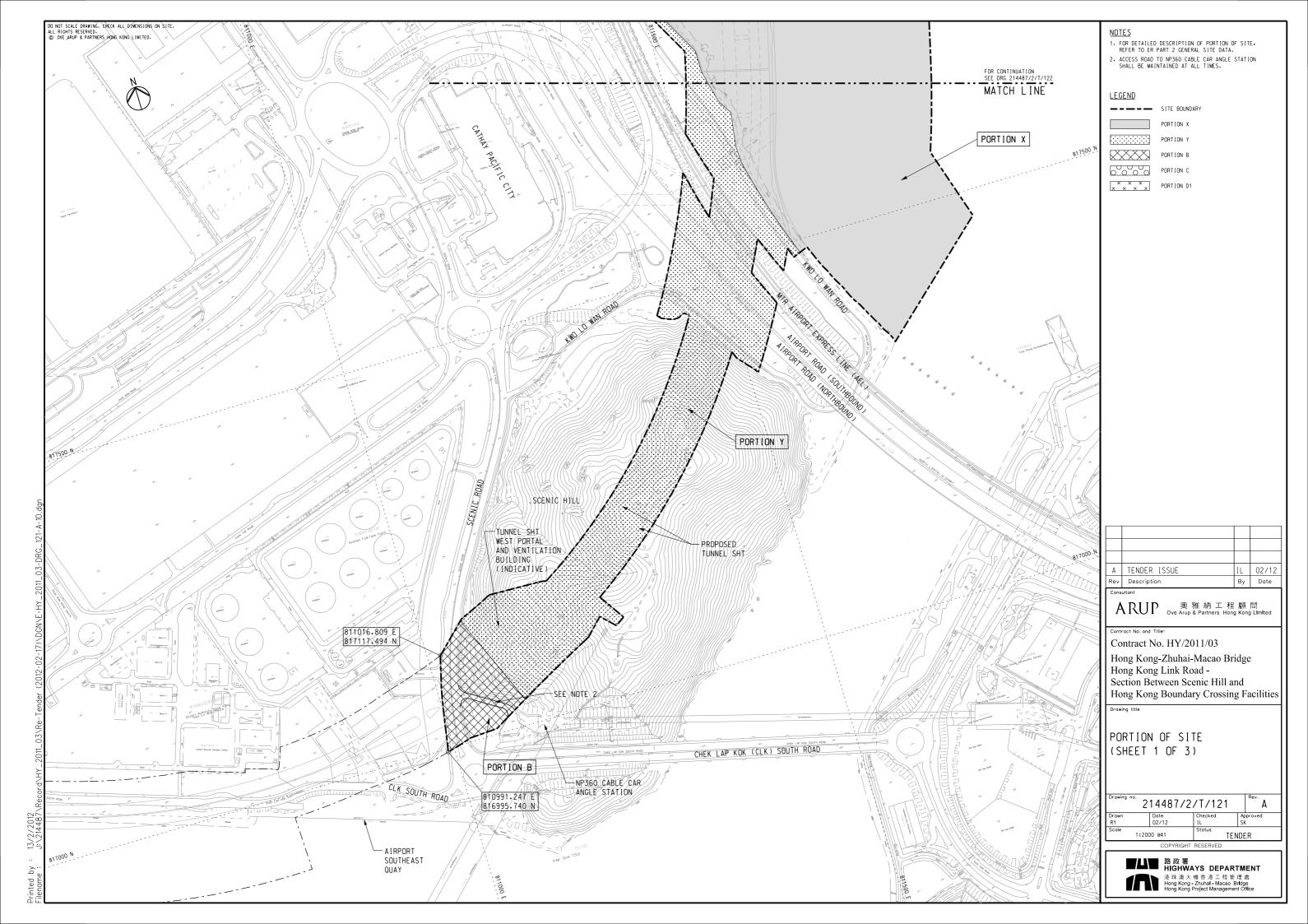


Location of Works Areas



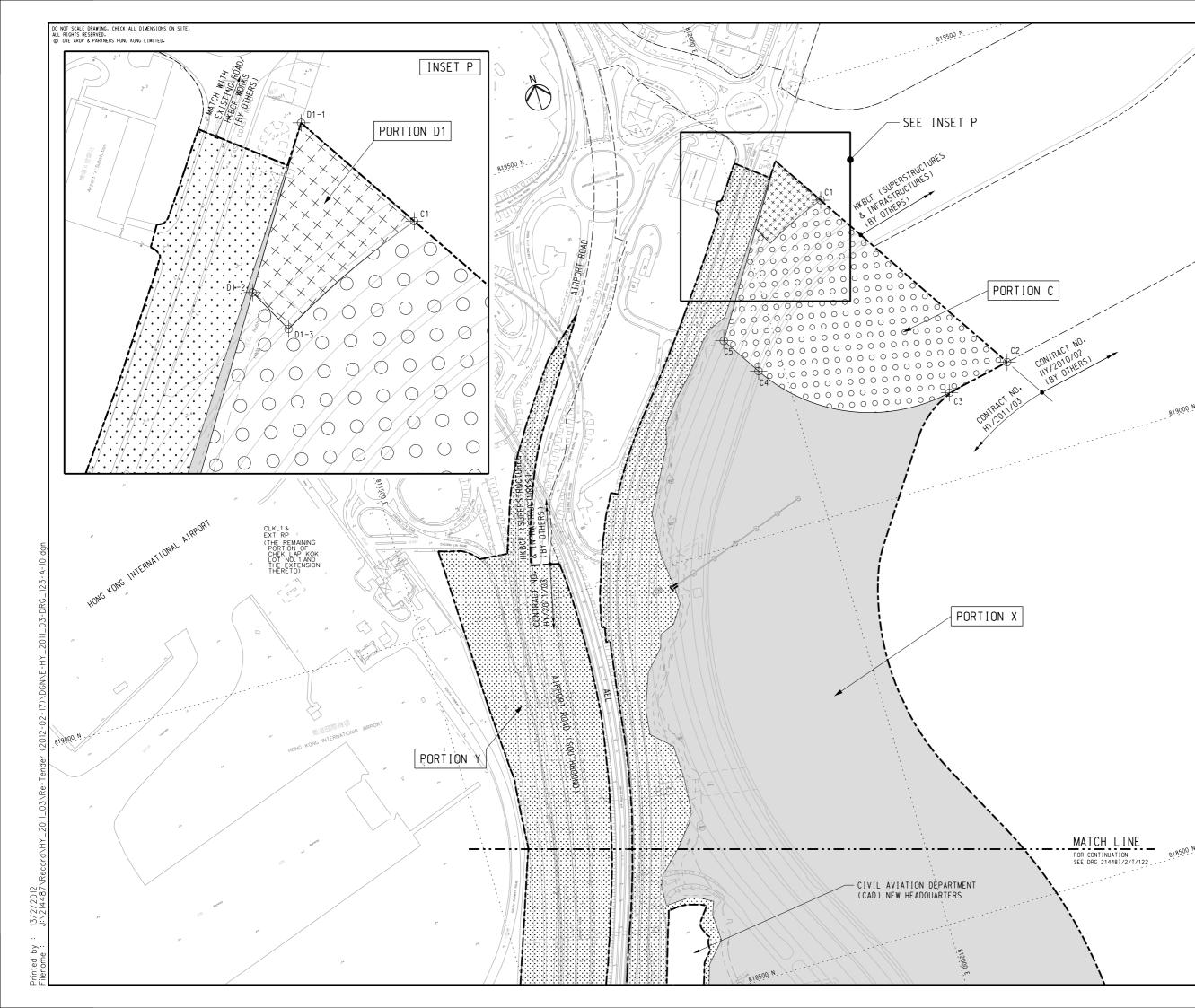








	NOTES		
	 FOR GENERAL NOTES AND LEGEND, REFER T DRG, NO. 214487/2/T/121. 	Ō	
FOR CONTINUATION SEE DRG 214487/2/T/123			
MATCH LINE 818500 N.			
i			
!			
/			
818000 N.			
/			
$F_{\rm c}$	A TENDER ISSUE	ΙL	02/12
	Rev Description Consultant	By	Date
PORTION X	ARUP 奥雅納工程 Ove Arup & Partners Hong	顧	問
	Ove Arup & Partners Hong	g Kong	g Limited
	Contract No. and Title:		
	Contract No. HY/2011/03 Hong Kong-Zhuhai-Macao Br	idee	
5 5 5	Hong Kong Link Road -	uge	´
N N N	Section Between Scenic Hill a		
, , ,	Hong Kong Boundary Crossin	g Fa	acilities
	Drawing title		
	PORTION OF SITE		
	(SHEET 2 OF 3)		
5 5 5			
х х х			
	Drawing no. 214487/2/T/122	F	Rev.
ATCH LINE	Drawn Date Checked		A
EE DRG 214487/2/T/121	RY 02/12 IL Scale 1:2000 @A1 Status	SK	
· · · · · · · · · · · · · · · · · · ·	COPYRIGHT RESERVED	NDEF	
		T.M.C	
90218	HIGHWAYS DEPAR 港珠澳大橋香港工程管 Hong Kong - Zhuhal - Macao	理處	
90 .	Hong Kong - Zhuhal - Macao Hong Kong Project Manageme	ent Offic	ce .



<u>NOTES</u> 1. FOR GENERAL NOTES AND LEGEND, REFER TO DRG. NO. 214487/2/T/121.

SETTING OUT CO-ORDINATES OF SITE PORTION C

POINT	CO-ORD INATES					
FUINI	EASTING	NORTHING				
C1	812097.481	819361.966				
C2	812254.199	819116.562				
C3	812178.695	819101.208				
C4	811970.282	819189.551				
C5	811941.125	819235.206				

SETTING OUT CO-ORDINATES OF SITE PORTION D1

⁸¹⁹⁰⁰⁰ N

POINT	CO-ORD INATES			
FUINI	EASTING	NORTHING		
D1-1	812059.460	819421.497		
D1-2	812014.853	819351.273		
D1-3	812026.200	819329.938		

Α	TENDER ISSUE	ΙL	02/12	
Rev	Description	By	Date	
Consultant				

ARUP 奥雅納工程顧問

Contract No. HY/2011/03

Hong Kong-Zhuhai-Macao Bridge Hong Kong Link Road -Section Between Scenic Hill and Hong Kong Boundary Crossing Facilities Drawing title

PORTION OF SITE (SHEET 3 OF 3)

Drawing no. 214487/2/T/123 Rev. A					
Drawn	Date	Checked	Ap	proved	
RY	02/12	IL	SK	C	
Scole 1:2000 @A1 Status TENDER			R		
COPYRIGHT RESERVED					

